

LPP Extensions Specification

Candidate Version 1.0 – 29 Sep 2011

Open Mobile Alliance OMA-TS-LPPe-V1_0-20110929-C

Use of this document is subject to all of the terms and conditions of the Use Agreement located at http://www.openmobilealliance.org/UseAgreement.html.

Unless this document is clearly designated as an approved specification, this document is a work in process, is not an approved Open Mobile AllianceTM specification, and is subject to revision or removal without notice.

You may use this document or any part of the document for internal or educational purposes only, provided you do not modify, edit or take out of context the information in this document in any manner. Information contained in this document may be used, at your sole risk, for any purposes. You may not use this document in any other manner without the prior written permission of the Open Mobile Alliance. The Open Mobile Alliance authorizes you to copy this document, provided that you retain all copyright and other proprietary notices contained in the original materials on any copies of the materials and that you comply strictly with these terms. This copyright permission does not constitute an endorsement of the products or services. The Open Mobile Alliance assumes no responsibility for errors or omissions in this document.

Each Open Mobile Alliance member has agreed to use reasonable endeavors to inform the Open Mobile Alliance in a timely manner of Essential IPR as it becomes aware that the Essential IPR is related to the prepared or published specification. However, the members do not have an obligation to conduct IPR searches. The declared Essential IPR is publicly available to members and non-members of the Open Mobile Alliance and may be found on the "OMA IPR Declarations" list at http://www.openmobilealliance.org/ipr.html. The Open Mobile Alliance has not conducted an independent IPR review of this document and the information contained herein, and makes no representations or warranties regarding third party IPR, including without limitation patents, copyrights or trade secret rights. This document may contain inventions for which you must obtain licenses from third parties before making, using or selling the inventions. Defined terms above are set forth in the schedule to the Open Mobile Alliance Application Form.

NO REPRESENTATIONS OR WARRANTIES (WHETHER EXPRESS OR IMPLIED) ARE MADE BY THE OPEN MOBILE ALLIANCE OR ANY OPEN MOBILE ALLIANCE MEMBER OR ITS AFFILIATES REGARDING ANY OF THE IPR'S REPRESENTED ON THE "OMA IPR DECLARATIONS" LIST, INCLUDING, BUT NOT LIMITED TO THE ACCURACY, COMPLETENESS, VALIDITY OR RELEVANCE OF THE INFORMATION OR WHETHER OR NOT SUCH RIGHTS ARE ESSENTIAL OR NON-ESSENTIAL.

THE OPEN MOBILE ALLIANCE IS NOT LIABLE FOR AND HEREBY DISCLAIMS ANY DIRECT, INDIRECT, PUNITIVE, SPECIAL, INCIDENTAL, CONSEQUENTIAL, OR EXEMPLARY DAMAGES ARISING OUT OF OR IN CONNECTION WITH THE USE OF DOCUMENTS AND THE INFORMATION CONTAINED IN THE DOCUMENTS.

© 2011 Open Mobile Alliance Ltd. All Rights Reserved.

Used with the permission of the Open Mobile Alliance Ltd. under the terms set forth above.

Contents

1.	SCOPE	Z	12
2.	REFE	RENCES	13
2	.1 No	DRMATIVE REFERENCES	13
		FORMATIVE REFERENCES	
3.	TERM	INOLOGY AND CONVENTIONS	15
-		DNVENTIONS	
_		EFINITIONS	
_		BREVIATIONS	
		DDUCTION	
		ersion 1.0	
		ERSION 1.0 ERSION NEGOTIATION	
		FUNCTIONALITY	
_		TEGRATION WITH 3GPP LPP	
3	5.2.1	PPE PROCEDURES	
	5.2.1	1	
	5.2.1.		
	5.2.1.		
	5.2.2	Periodic/Triggered Location Information Transfer with Update	
	5.2.2.		
	5.2.2.		
	5.2.2. 5.2.3	3 Target Update Segmented Assistance Data Transfer	
	5.2.3.		
	5.2.3.		
	5.2.4	Segmented Location Information Transfer	32
	5.2.4.		32
_	5.2.4.		
		PPE MODE	
6.		MATION ELEMENT ABSTRACT SYNTAX DEFINITION	
		ENERAL	
6		PPE MESSAGE EXTENSION	
	6.2.1	LPP data type imports	
_	6.2.2	Message extension definitions	
6		ESSAGE EXTENSION IES	
	6.3.1 6.3.2	Request Capabilities Provide Capabilities	
	6.3.3	Request Assistance Data	
	6.3.4	Provide Assistance Data	
	6.3.5	Request Location Information	
	6.3.6	Provide Location Information.	
	6.3.7	Abort	43
	6.3.8	Error	43
6	.4 LF	PPE COMMON IES	
	6.4.1	LPPe Common low level IEs	
		OMA-LPPe-AssistanceContainer-DataSerialNumber	
		OMA-LPPe-AssistanceContainerID	
	_	OMA-LFFe-AssistanceContainerFrovtaeList OMA-LPPe-AssistanceContainerRequestList	
		OMA-LPPe-CellLocalIdGERAN	
		OMA-LPPe-CellNonUniqueIdGERAN	
		OMA-LPPe-CharArray	
	_	OMA-LPPe-CivicLocation	47

	OMA-LPPe-Duration	
_	OMA-LPPe-FixedAccessTypes	
_	OMA-LPPe-HighAccuracy3Dposition	
_	OMA-LPPe-HighAccuracy3Dvelocity	51
_	OMA-LPPe-LocationInformationContainerID	
_	OMA-LPPe-LocationInformationContainer	
_	OMA-LPPe-LocationInformationContainerRequest	54
_	OMA-LPPe-MapDataReference	
_	OMA-LPPe-Orientation	
_	OMA-LPPe-ReferencePoint	
_	OMA-LPPe-ReferencePointUniqueID	
_	OMA-LPPe-RelativeLocation	
_	OMA-LPPe-Session-ID	
_	OMA-LPPe-Uri.	
_	OMA-LPPe-ValidityArea	
_	OMA-LPPe-ValidityPeriod	
_	OMA-LPPe-VendorOrOperatorAssistanceDataIdentifier	
_	OMA-LPPe-VendorOrOperatorID	
_	OMA-LPPe-WirelessAccessTypes	63
_	OMA-LPPe-WLAN-AP-ID	
	OMA-LP Pe-WLAN-AP-Type	
	OMA-LPPe-WLAN-AP-Type-List.	
_	OMA-LPPe -WLANFemtoCoverageArea	
6.4.2	LPPe Common Positioning IEs	00
_	OMA-LPPe-CommonIEsRequestCapabilities	66
_	OMA-LPPe-CommonIEsProvideCapabilities	68
_	OMA-LPPe-CommonIEsRequestAssistanceData	
_	OMA-LPPe-CommonIEsProvideAssistanceData	
_	OMA-LPPe-CommonIEsRequestLocationInformation	
_	OMA-LPPe-CommonIEsProvideLocationInformation	
_	OMA-LPPe-CommonIEsAbort	
_	OMA-LPPe-CommonIEsError	
	POSITIONING METHOD IES	
6.5.1	AGNSS Positioning	85
6.5.	.1.1 AGNSS Assistance Data	
6.5. -	.1.1 AGNSS Assistance DataOMA-LPPe-AGNSS-ProvideAssistanceData	
6.5 - -	.1.1 AGNSS Assistance Data	
6.5 - - -	.1.1 AGNSS Assistance Data OMA-LPPe-AGNSS-ProvideAssistanceData OMA-LPPe-AGNSS-CommonAssistData	
- - -	.1.1 AGNSS Assistance DataOMA-LPPe-AGNSS-ProvideAssistanceData	
- - -	.1.1 AGNSS Assistance Data	
- - -	.1.1 AGNSS Assistance Data	85 85 85 86 86 86
- - -	.1.1 AGNSS Assistance Data	85 85 85 86 86 86 86
- - -	.1.1 AGNSS Assistance Data OMA-LPPe-AGNSS-ProvideAssistanceData OMA-LPPe-AGNSS-CommonAssistData OMA-LPPe-AGNSS-GenericAssistData .1.2 AGNSS Assistance Data Elements OMA-LPPe-AGNSS-IonosphericModel OMA-LPPe-AGNSS-LocalKlobucharModelList OMA-LPPe-AGNSS-IonoStormIndication	85 85 85 86 86 86 87 87
- - -	.1.1 AGNSS Assistance Data	85 85 85 86 86 86 87 88 88
- - -	.1.1 AGNSS Assistance Data	85 85 85 86 86 86 87 88 88 89
- - -	.1.1 AGNSS Assistance Data	85 85 85 86 86 86 86 87 88 89 90
- - -	.1.1 AGNSS Assistance Data OMA-LPPe-AGNSS-ProvideAssistanceData OMA-LPPe-AGNSS-CommonAssistData OMA-LPPe-AGNSS-GenericAssistData .1.2 AGNSS Assistance Data Elements OMA-LPPe-AGNSS-IonosphericModel OMA-LPPe-AGNSS-LocalKlobucharModelList OMA-LPPe-AGNSS-IonoStormIndication OMA-LPPe-AGNSS-WideAreaIonoSurfaceControlParametersProvide OMA-LPPe-AGNSS-WideAreaIonoSurfaceCommon OMA-LPPe-AGNSS-WideAreaIonoSurfacePerSVlist OMA-LPPe-AGNSS-TroposphereModel	85 85 85 86 86 86 86 87 88 89 90
- - -	.1.1 AGNSS Assistance Data OMA-LPPe-AGNSS-ProvideAssistanceData OMA-LPPe-AGNSS-CommonAssistData OMA-LPPe-AGNSS-GenericAssistData .1.2 AGNSS Assistance Data Elements OMA-LPPe-AGNSS-IonosphericModel OMA-LPPe-AGNSS-LocalKlobucharModelList OMA-LPPe-AGNSS-IonoStormIndication OMA-LPPe-AGNSS-WideAreaIonoSurfaceControlParametersProvide. OMA-LPPe-AGNSS-WideAreaIonoSurfaceCommon OMA-LPPe-AGNSS-WideAreaIonoSurfacePerSVlist OMA-LPPe-AGNSS-TroposphereModel OMA-LPPe-AGNSS-TroposphereModel OMA-LPPe-AGNSS-LocalTroposphereDelayList	85 85 85 86 86 86 86 87 88 89 90 90
- - -	.1.1 AGNSS Assistance Data OMA-LPPe-AGNSS-ProvideAssistanceData OMA-LPPe-AGNSS-CommonAssistData OMA-LPPe-AGNSS-GenericAssistData .1.2 AGNSS Assistance Data Elements OMA-LPPe-AGNSS-IonosphericModel OMA-LPPe-AGNSS-LocalKlobucharModelList OMA-LPPe-AGNSS-IonoStormIndication OMA-LPPe-AGNSS-WideAreaIonoSurfaceControlParametersProvide OMA-LPPe-AGNSS-WideAreaIonoSurfaceCommon OMA-LPPe-AGNSS-WideAreaIonoSurfacePerSVlist OMA-LPPe-AGNSS-TroposphereModel OMA-LPPe-AGNSS-LocalTroposphereDelayList OMA-LPPe-AGNSS-LocalSurfaceParametersList	85 85 85 86 86 86 86 87 88 89 90 90 92
- - -	.1.1 AGNSS Assistance Data OMA-LPPe-AGNSS-ProvideAssistanceData OMA-LPPe-AGNSS-CommonAssistData OMA-LPPe-AGNSS-GenericAssistData .1.2 AGNSS Assistance Data Elements OMA-LPPe-AGNSS-IonosphericModel OMA-LPPe-AGNSS-LocalKlobucharModelList OMA-LPPe-AGNSS-IonoStormIndication OMA-LPPe-AGNSS-WideAreaIonoSurfaceControlParametersProvide. OMA-LPPe-AGNSS-WideAreaIonoSurfaceCommon OMA-LPPe-AGNSS-WideAreaIonoSurfacePerSVlist OMA-LPPe-AGNSS-TroposphereModel OMA-LPPe-AGNSS-LocalTroposphereDelayList OMA-LPPe-AGNSS-LocalSurfaceParametersList OMA-LPPe-AGNSS-MappingFunctionParameters.	85 85 85 86 86 86 86 87 88 89 90 90 92 92
- - -	.1.1 AGNSS Assistance Data OMA-LPPe-AGNSS-ProvideAssistanceData OMA-LPPe-AGNSS-CommonAssistData OMA-LPPe-AGNSS-GenericAssistData .1.2 AGNSS Assistance Data Elements OMA-LPPe-AGNSS-IonosphericModel OMA-LPPe-AGNSS-LocalKlobucharModelList OMA-LPPe-AGNSS-IonoStormIndication OMA-LPPe-AGNSS-WideAreaIonoSurfaceControlParametersProvide OMA-LPPe-AGNSS-WideAreaIonoSurfaceCommon OMA-LPPe-AGNSS-WideAreaIonoSurfacePerSVlist OMA-LPPe-AGNSS-TroposphereModel OMA-LPPe-AGNSS-LocalTroposphereDelayList OMA-LPPe-AGNSS-LocalSurfaceParametersList OMA-LPPe-AGNSS-MappingFunctionParameters OMA-LPPe-AGNSS-AltitudeAssistanceList	85 85 85 86 86 86 86 87 88 89 90 90 92 92 92
- - -	.1.1 AGNSS Assistance Data OMA-LPPe-AGNSS-ProvideAssistanceData OMA-LPPe-AGNSS-CommonAssistData OMA-LPPe-AGNSS-GenericAssistData .1.2 AGNSS Assistance Data Elements OMA-LPPe-AGNSS-IonosphericModel OMA-LPPe-AGNSS-LocalKlobucharModelList OMA-LPPe-AGNSS-IonoStormIndication OMA-LPPe-AGNSS-WideAreaIonoSurfaceControlParametersProvide. OMA-LPPe-AGNSS-WideAreaIonoSurfaceCommon OMA-LPPe-AGNSS-WideAreaIonoSurfacePerSVlist OMA-LPPe-AGNSS-TroposphereModel OMA-LPPe-AGNSS-TroposphereModel OMA-LPPe-AGNSS-LocalTroposphereDelayList OMA-LPPe-AGNSS-LocalSurfaceParametersList OMA-LPPe-AGNSS-MappingFunctionParameters OMA-LPPe-AGNSS-AltitudeAssistanceList OMA-LPPe-AGNSS-SolarRadiation	85 85 85 86 86 86 86 87 88 89 90 90 92 92 92 93
- - -	.1.1 AGNSS Assistance Data OMA-LPPe-AGNSS-ProvideAssistanceData OMA-LPPe-AGNSS-CommonAssistData OMA-LPPe-AGNSS-GenericAssistData .1.2 AGNSS Assistance Data Elements OMA-LPPe-AGNSS-IonosphericModel OMA-LPPe-AGNSS-LocalKlobucharModelList OMA-LPPe-AGNSS-IonoStormIndication OMA-LPPe-AGNSS-WideAreaIonoSurfaceControlParametersProvide. OMA-LPPe-AGNSS-WideAreaIonoSurfaceCommon OMA-LPPe-AGNSS-WideAreaIonoSurfacePerSVlist OMA-LPPe-AGNSS-TroposphereModel OMA-LPPe-AGNSS-TroposphereDelayList OMA-LPPe-AGNSS-LocalTroposphereDelayList OMA-LPPe-AGNSS-LocalSurfaceParametersList OMA-LPPe-AGNSS-MappingFunctionParameters OMA-LPPe-AGNSS-AltitudeAssistanceList OMA-LPPe-AGNSS-SolarRadiation OMA-LPPe-AGNSS-MechanicsForAllSVs	85 85 85 86 86 86 86 87 88 89 90 90 92 92 92 93 95
- - -	.1.1 AGNSS Assistance Data OMA-LPPe-AGNSS-ProvideAssistanceData OMA-LPPe-AGNSS-CommonAssistData OMA-LPPe-AGNSS-GenericAssistData .1.2 AGNSS Assistance Data Elements OMA-LPPe-AGNSS-IonosphericModel OMA-LPPe-AGNSS-LocalKlobucharModelList OMA-LPPe-AGNSS-IonoStormIndication OMA-LPPe-AGNSS-WideAreaIonoSurfaceControlParametersProvide OMA-LPPe-AGNSS-WideAreaIonoSurfaceCommon OMA-LPPe-AGNSS-WideAreaIonoSurfacePerSVlist OMA-LPPe-AGNSS-TroposphereModel OMA-LPPe-AGNSS-TroposphereDelayList OMA-LPPe-AGNSS-LocalTroposphereDelayList OMA-LPPe-AGNSS-LocalSurfaceParametersList OMA-LPPe-AGNSS-MappingFunctionParameters OMA-LPPe-AGNSS-AltitudeAssistanceList OMA-LPPe-AGNSS-SolarRadiation OMA-LPPe-AGNSS-MechanicsForAllSVs OMA-LPPe-AGNSS-DCBsForAllSVs	85 85 85 86 86 86 86 87 88 89 90 90 92 92 92 92 93 93 95
- - -	.1.1 AGNSS Assistance Data OMA-LPPe-AGNSS-ProvideAssistanceData OMA-LPPe-AGNSS-CommonAssistData OMA-LPPe-AGNSS-GenericAssistData 1.2 AGNSS Assistance Data Elements OMA-LPPe-AGNSS-IonosphericModel OMA-LPPe-AGNSS-LocalKlobucharModelList OMA-LPPe-AGNSS-IonoStormIndication OMA-LPPe-AGNSS-WideAreaIonoSurfaceControlParametersProvide OMA-LPPe-AGNSS-WideAreaIonoSurfaceCommon OMA-LPPe-AGNSS-WideAreaIonoSurfacePerSVlist OMA-LPPe-AGNSS-WideAreaIonoSurfacePerSVlist OMA-LPPe-AGNSS-LocalTroposphereDelayList OMA-LPPe-AGNSS-LocalSurfaceParametersList OMA-LPPe-AGNSS-LocalSurfaceParametersList OMA-LPPe-AGNSS-AltitudeAssistanceList OMA-LPPe-AGNSS-SolarRadiation OMA-LPPe-AGNSS-MechanicsForAllSVs OMA-LPPe-AGNSS-DCBsForAllSVs OMA-LPPe-AGNSS-DCBsForAllSVs OMA-LPPe-AGNSS-NavModelDegradationModelList	85 85 85 86 86 86 86 87 88 89 90 90 92 92 92 92 93 95 96
- - -	.1.1 AGNSS Assistance Data OMA-LPPe-AGNSS-ProvideAssistanceData OMA-LPPe-AGNSS-CommonAssistData OMA-LPPe-AGNSS-GenericAssistData 1.2 AGNSS Assistance Data Elements OMA-LPPe-AGNSS-IonosphericModel OMA-LPPe-AGNSS-IonoStormIndication. OMA-LPPe-AGNSS-IonoStormIndication. OMA-LPPe-AGNSS-WideAreaIonoSurfaceControlParametersProvide OMA-LPPe-AGNSS-WideAreaIonoSurfaceCommon OMA-LPPe-AGNSS-WideAreaIonoSurfacePerSVlist OMA-LPPe-AGNSS-TroposphereModel OMA-LPPe-AGNSS-LocalTroposphereDelayList OMA-LPPe-AGNSS-LocalSurfaceParametersList OMA-LPPe-AGNSS-AuppingFunctionParameters OMA-LPPe-AGNSS-AlitudeAssistanceList OMA-LPPe-AGNSS-SolarRadiation OMA-LPPe-AGNSS-MechanicsForAllSVs OMA-LPPe-AGNSS-DCBsForAllSVs OMA-LPPe-AGNSS-NavModelDegradationModelList OMA-LPPe-AGNSS-NavModelDegradationModelList OMA-LPPe-AGNSS-CCPassistCommonProvide	85 85 85 86 86 86 86 87 88 89 90 90 90 92 92 92 92 93 93 95 96
- - -	.1.1 AGNSS Assistance Data	85 85 85 86 86 86 86 87 88 89 90 90 92 92 92 92 93 95 95
- - -	.1.1 AGNSS Assistance Data OMA-LPPe-AGNSS-ProvideAssistanceData OMA-LPPe-AGNSS-CommonAssistData OMA-LPPe-AGNSS-GenericAssistData .1.2 AGNSS Assistance Data Elements OMA-LPPe-AGNSS-IonosphericModel OMA-LPPe-AGNSS-LocalKlobucharModelList OMA-LPPe-AGNSS-IonoStormIndication OMA-LPPe-AGNSS-WideArealonoSurfaceControlParametersProvide OMA-LPPe-AGNSS-WideArealonoSurfaceCommon OMA-LPPe-AGNSS-WideArealonoSurfacePerSVlist OMA-LPPe-AGNSS-TroposphereModel OMA-LPPe-AGNSS-TroposphereModel OMA-LPPe-AGNSS-LocalTroposphereDelayList OMA-LPPe-AGNSS-LocalSurfaceParametersList OMA-LPPe-AGNSS-AltitudeAssistanceList OMA-LPPe-AGNSS-SolarRadiation OMA-LPPe-AGNSS-DCBsForAllSVs OMA-LPPe-AGNSS-DCBsForAllSVs OMA-LPPe-AGNSS-NavModelDegradationModelList OMA-LPPe-AGNSS-CCPassistCommonProvide OMA-LPPe-AGNSS-CCPsupportArea OMA-LPPe-AGNSS-CCPreferenceStationList	85 85 85 86 86 86 86 86 87 88 89 90 90 92 92 92 92 93 95 96 97 97
- - -	.1.1 AGNSS Assistance Data OMA-LPPe-AGNSS-ProvideAssistanceData OMA-LPPe-AGNSS-CommonAssistData OMA-LPPe-AGNSS-GenericAssistData .1.2 AGNSS Assistance Data Elements OMA-LPPe-AGNSS-IonosphericModel OMA-LPPe-AGNSS-IonosphericModelList OMA-LPPe-AGNSS-LocalKlobucharModelList OMA-LPPe-AGNSS-WideArealonoSurfaceControlParametersProvide OMA-LPPe-AGNSS-WideArealonoSurfaceCommon OMA-LPPe-AGNSS-WideArealonoSurfacePerSVlist OMA-LPPe-AGNSS-TroposphereModel OMA-LPPe-AGNSS-LocalTroposphereDelayList OMA-LPPe-AGNSS-LocalTroposphereDelayList OMA-LPPe-AGNSS-LocalSurfaceParametersList OMA-LPPe-AGNSS-MappingFunctionParameters OMA-LPPe-AGNSS-AltitudeAssistanceList OMA-LPPe-AGNSS-SolarRadiation OMA-LPPe-AGNSS-SolarRadiation OMA-LPPe-AGNSS-DCBsForAllSVs OMA-LPPe-AGNSS-NawModelDegradationModelList OMA-LPPe-AGNSS-CCPassistCommonProvide OMA-LPPe-AGNSS-CCPassistCommonProvide OMA-LPPe-AGNSS-CCPreferenceStationList OMA-LPPe-AGNSS-CCPreferenceStationList OMA-LPPe-AGNSS-CCPassistGenericProvide	85 85 85 86 86 86 86 87 88 89 90 90 92 92 92 92 93 95 96 97 97 98
- - -	.1.1 AGNSS Assistance Data OMA-LPPe-AGNSS-ProvideAssistanceData OMA-LPPe-AGNSS-CommonAssistData OMA-LPPe-AGNSS-GenericAssistData1.2 AGNSS Assistance Data Elements OMA-LPPe-AGNSS-IonosphericModel OMA-LPPe-AGNSS-LocalKlobucharModelList OMA-LPPe-AGNSS-JonoStormIndication OMA-LPPe-AGNSS-WideAreaIonoSurfaceControlParametersProvide OMA-LPPe-AGNSS-WideAreaIonoSurfaceCommon OMA-LPPe-AGNSS-WideAreaIonoSurfacePerSVlist OMA-LPPe-AGNSS-TroposphereModel OMA-LPPe-AGNSS-TroposphereModel OMA-LPPe-AGNSS-LocalTroposphereDelayList OMA-LPPe-AGNSS-LocalTuroposphereDelayList OMA-LPPe-AGNSS-LocalSurfaceParametersList OMA-LPPe-AGNSS-MappingFunctionParameters OMA-LPPe-AGNSS-AltitudeAssistanceList OMA-LPPe-AGNSS-SolarRadiation OMA-LPPe-AGNSS-SolarRadiation OMA-LPPe-AGNSS-DCBsForAllSVs OMA-LPPe-AGNSS-DCBsForAllSVs OMA-LPPe-AGNSS-CCPassistCommonProvide OMA-LPPe-AGNSS-CCPassistCommonProvide OMA-LPPe-AGNSS-CCPreferenceStationList OMA-LPPe-AGNSS-CCPreferenceStationList OMA-LPPe-AGNSS-CCPassistGenericProvide	85 85 85 86 86 86 86 86 87 88 89 90 90 90 92 92 92 92 92 93 93 95 96 97 97 97 100 102
6.5	.1.1 AGNSS Assistance Data OMA-LPPe-AGNSS-ProvideAssistanceData OMA-LPPe-AGNSS-CommonAssistData OMA-LPPe-AGNSS-GenericAssistData .1.2 AGNSS Assistance Data Elements OMA-LPPe-AGNSS-IonosphericModel. OMA-LPPe-AGNSS-IonosphericModel. OMA-LPPe-AGNSS-LocalKlobucharModelList OMA-LPPe-AGNSS-WideArealonoSurfaceControlParametersProvide OMA-LPPe-AGNSS-WideArealonoSurfaceCommon OMA-LPPe-AGNSS-WideArealonoSurfacePersVlist. OMA-LPPe-AGNSS-WideArealonoSurfacePersVlist. OMA-LPPe-AGNSS-TroposphereModel OMA-LPPe-AGNSS-TroposphereModel OMA-LPPe-AGNSS-LocalTroposphereDelayList OMA-LPPe-AGNSS-LocalSurfaceParametersList OMA-LPPe-AGNSS-MappingFunctionParameters OMA-LPPe-AGNSS-MappingFunctionParameters OMA-LPPe-AGNSS-SolarRadiation OMA-LPPe-AGNSS-SolarRadiation OMA-LPPe-AGNSS-DCBsForAllSVs OMA-LPPe-AGNSS-DCBsForAllSVs OMA-LPPe-AGNSS-CCPassistCommonProvide OMA-LPPe-AGNSS-CCPsupportArea OMA-LPPe-AGNSS-CCPsusportArea OMA-LPPe-AGNSS-CCPreferenceStationList OMA-LPPe-AGNSS-CCPreferenceStationList OMA-LPPe-AGNSS-CCPassistGenericProvide OMA-LPPe-AGNSS-CCPassistGenericProvide OMA-LPPe-AGNSS-NavModelList. OMA-LPPe-AGNSS-NavModelList. OMA-LPPe-AGNSS-NavModelList.	85 85 85 86 86 86 86 86 87 88 89 90 90 92 92 92 92 93 95 96 97 97 98 99 100 102 103
- - -	.1.1 AGNSS Assistance Data OMA-LPPe-AGNSS-ProvideAssistanceData OMA-LPPe-AGNSS-CommonAssistData OMA-LPPe-AGNSS-GenericAssistData .1.2 AGNSS Assistance Data Elements OMA-LPPe-AGNSS-IonosphericModel. OMA-LPPe-AGNSS-IonostormIndication OMA-LPPe-AGNSS-IonoStormIndication OMA-LPPe-AGNSS-WideArealonoSurfaceControlParametersProvide OMA-LPPe-AGNSS-WideArealonoSurfaceCommon OMA-LPPe-AGNSS-WideArealonoSurfacePersVlist. OMA-LPPe-AGNSS-WideArealonoSurfacePersVlist. OMA-LPPe-AGNSS-TroposphereModel OMA-LPPe-AGNSS-TroposphereModel OMA-LPPe-AGNSS-LocalTroposphereDelayList OMA-LPPe-AGNSS-LocalSurfaceParametersList OMA-LPPe-AGNSS-MappingFunctionParameters OMA-LPPe-AGNSS-MappingFunctionParameters OMA-LPPe-AGNSS-SolarRadiation OMA-LPPe-AGNSS-SolarRadiation OMA-LPPe-AGNSS-DCBsForAllSVs OMA-LPPe-AGNSS-DCBsForAllSVs OMA-LPPe-AGNSS-CCPassistCommonProvide OMA-LPPe-AGNSS-CCPassistGomerericProvide OMA-LPPe-AGNSS-CCPreferenceStationList OMA-LPPe-AGNSS-CCPreferenceStationList OMA-LPPe-AGNSS-CCPreferenceStationList OMA-LPPe-AGNSS-NavModelList. OMA-LPPe-AGNSS-CCPassistGenericProvide OMA-LPPe-AGNSS-NavModelList. OMA-LPPe-AGNSS-NavModelList.	85 85 85 86 86 86 86 87 88 89 90 90 90 92 92 92 92 92 93 93 95 96 97 97 100 102 103 104 105

_	- OMA-LPPe-AGNSS-CommonAssistanceDataReq	
_	- OMA-LPPe-AGNSS-GenericAssistanceDataReq	109
6.	5.5.1.4 AGNSS Assistance Data Request Elements	
_	- OMA-LPPe-AGNSS-IonosphericModelReq	110
_	- OMA-LPPe-AGNSS-WideAreaIonoSurfaceControlParametersRequest	111
_	- OMA-LPPe-AGNSS-TroposphereModelReq	112
_	- OMA-LPPe-AGNSS-AltitudeAssistanceReq	
_	are the toward of Pitch	
_		
_		
_	01// TRR / G1700 R GR	
_	OLG IND GROWN IN I	
	- OMA-LPPe-AGNSS-CCPrequestControlParameters	117
	- OMA-LPPe-AGNSS-CCP request Control and undirects	
	- OMA-LPPe-AGNSS-CCI assistoenerickeq - OMA-LPPe-AGNSS-NavigationModelReq	
_		
	6.5.1.5 AGNSS Location Information	
_		
0.	6.5.1.6 AGNSS Location Information Elements	
_	- OMA-LPPe-AGNSS-HAgnssProvide	
_	- OMA-LPPe-AGNSS-IonosphereMeasurements	
_	- OMA-LPPe-AGNSS-LocalSurfaceMeasurements	
6.	6.5.1.7 AGNSS Location Information Request	
_	- OMA-LPPe-AGNSS-RequestLocationInformation	
6.	6.5.1.8 AGNSS Location Information Request Elements	
_	- OMA-LPPe-AGNSS-PositioningInstructions	
_	- OMA-LPPe-AGNSS-LocalSurfaceMeasurementsReq	
_	- OMA-LPPe-AGNSS-HAgnssRequestControlParameters	
6.	5.5.1.9 AGNSS Capability Information	
_	- OMA-LPPe-AGNSS-ProvideCapabilities	
6.	5.5.1.10 AGNSS Capability Information Element	
_	- OMA-LPPe-AGNSS-EnvironmentObservationSupportList	
_	- OMA-LPPe-AGNSS-CommonAssistanceDataSupport	126
_	- OMA-LPPe-AGNSS-IonosphericModelSupport	127
_	- OMA-LPPe-AGNSS-TroposphereModelSupport	127
_		
_	- OMA-LPPe-AGNSS-SolarRadiationSupport	128
_	OLIVIAND LONG COD	
_	- OMA-LPPe-AGNSS-GenericAssistanceDataSupport	
_		
_	- OMA-LPPe-AGNSS-DCBsupport	
_	- OMA-LPPe-AGNSS-NavModelAccuracyModelDegradationSupport	
_	- OMA-LPPe-AGNSS-NavModelSupport	
_	- OMA-LPPe-AGNSS-HAgnssSupport	
6	5.5.1.11 AGNSS Capability Information Request	
_	- OMA-LPPe-AGNSS-Request Capabilities	
6	5.5.1.12 AGNSS Error Elements	
- -	- OMA-LPPe-AGNSS-Error	
_	- OMA-LPPe-AGNSS-LocationServerErrorCauses	
_	- OMA-LFFe-AGNSS-LocationserverError Causes	
6	5.5.1.13 Common AGNSS Information Elements	
0.	- OMA-LPPe-AGNSS-CCPreferenceStationID	
_	- OMA-LPPe-AGNSS-CCFrejerencesiationID - OMA-LPPe-AGNSS-AntennaDescription	
_	- OMA-LPPe-AGNSS-AntennaDescription	
0.		
(= 1	- OMA-LPPe-AGNSS-Abort	
6.5.2		
6.	6.5.2.1 OTDOA Assistance Data	
_	- OMA-LPPe-OTDOA-ProvideAssistanceData	
6.	6.5.2.2 OTDOA Assistance Data Elements	
_	- OMA-LPPe-OTDOA-ReferenceCellInfo	
_	- OMA-LPPe-OTDOA-PositionCalculationInfoRef	
_	- OMA-LPPe-OTDOA-NeighbourCellInfoList	136
	- OM4-LPPe-OTDO4-NeighbourCellInfoFlement-eNR	137

_	OMA-LPPe-OTDOA-NeighbourCellInfoElement-HeNB	
_	OMA-LPPe-OTDOA-CellData	138
_	OMA-LPPe-OTDOA-RTDquality	139
6.5.	2.3 OTDOA Assistance Data Request	139
_	OMA-LPPe-OTDOA-RequestAssistanceData	139
6.5.	2.4 OTDOA Location Information	139
_	OMA-LPPe-OTDOA-ProvideLocationInformation	
6.5	2.5 OTDOA Location Information Elements	
_	OMA-LPPe-OTDOA-LocationInformation	
6.5	2.6 OTDOA Location Information Request	
-	OMA-LPPe-OTDOA-RequestLocationInformation	
6.5	2.7 OTDOA Capability Information	
0.5.	OMA-LPPe-OTDOA-ProvideCapabilities	
- 6 5		
0.5.		
_	OMA-LPPe-OTDOA-RequestCapabilities	
0.3.	2.9 OTDOA Error Elements	
_	OMA-LPPe-OTDOA-Error	
-	OMA-LPPe-OTDOA-LocationServerErrorCauses	
-	OMA-LPPe-OTDOA-TargetDeviceErrorCauses	
6.5.3	EOTD Positioning.	
6.5.	3.1 EOTD Assistance Data	
_	OMA-LPPe-EOTD-ProvideAssistanceData	
6.5.		
_	OMA-LPPe-EOTD-ReferenceBTSForAssistance	
_	OMA-LPPe-EOTD-MsrAssistDataList	
_	OMA-LPPe-EOTD-SystemInfoAssistDataList	
_	OMA-LPPe-EOTD-CalcAssistanceBTS	145
6.5.	3.3 EOTD Assistance Data Request	
_	OMA-LPPe-EOTD-RequestAssistanceData	146
6.5.	3.4 EOTD Location Information	147
_	OMA-LPPe-EOTD-ProvideLocationInformation	147
6.5.	3.5 EOTD Location Information Elements	147
_	OMA-LPPe-EOTD-MsrElement	
_	OMA-LPPe-EOTD-MeasurementWithID	149
6.5.	3.6 EOTD Location Information Request	
_	OMA-LPPe-EOTD-RequestLocationInformation	
6.5.	3.7 EOTD Capability Information	
_	OMA-LPPe-EOTD-ProvideCapabilities	
6.5.	•	
_	OMA-LPPe-EOTD-RequestCapabilities	
6.5.	• •	
_	OMA-LPPe-EOTD-Error.	
_	OMA-LPPe-EOTD-LocationServerErrorCauses	
_	OMA-LPPe-EOTD-TargetDeviceErrorCauses	
6.5	3.10 EOTD Common Information	
<i>0.5.</i>	OMA-LPPe-EOTD-TimeSlotScheme	
_	OMA-LPPe-EOTD-11meSiotscheme	
_		
_	OMA-LPPe-EOTD-RoughRTD	
_	OMA-LPPe-EOTD-ExpectedOTD	
- 651	OMA-LPPe-EOTD-ModuloTimeSlot	
6.5.4	OTDOA-UTRA Positioning	
6.5.		
-	OMA-LPPe-OTDOA-UTRA-ProvideAssistanceData	
6.5.		
-	OMA-LPPe-OTDOA-UTRA-ReferenceCellInfo	
_	OMA-LPPe-OTDOA-UTRA-NeighborCellList	
-	OMA-LPPe-OTDOA-UTRA-IPDL-parameters	
6.5.	1	
-	OMA-LPPe-OTDOA-UTRA-RequestAssistanceData	
6.5.	J	
_	OMA-LPPe-OTDOA-UTRA-ProvideLocationInformation	
6.5.	4.5 OTDOA-UTRA Location Information Elements	161

_	OMA-LPPe-OTDOA-UTRA-Measurement	161
_	OMA-LPPe-OTDOA-UTRA-TimeStampData	163
6.5	4.6 OTDOA-UTRA Location Information Request	
_	OMA-LPPe-OTDOA-UTRA-RequestLocationInformation	
6.5	.4.7 OTDOA-UTRA Capability Information	
_	OMA-LPPe-OTDOA-UTRA-ProvideCapabilities	
6.5	.4.8 OTDOA-UTRA Capability Information Request	
_	OMA-LPPe-OTDOA-UTRA-RequestCapabilities	
6.5	.4.9 OTDOA-UTRA Error Elements.	
0.5	OMA-LPPe-OTDOA-UTRA-Error	
_	OMA-LPPe-OTDOA-UTRA-LocationServerErrorCauses	165
_	OMA-LPPe-OTDOA-UTRA-TargetDeviceErrorCauses	
- 6 5		
0.5		
_	OMA-LPPe-OTDOA-UTRA-PrimaryCPICH-Info	
_	OMA-LPPe-OTDOA-UTRA-PrimaryScramblingCode	
_	OMA-LPPe-OTDOA-UTRA-CellAndChannelIdentity	
6.5.5		
6.5	.5.1 LTE ECID Assistance Data	167
_	OMA-LPPe-ECID-LTE-ProvideAssistanceData	
6.5	.5.2 LTE ECID Assistance Data Elements	
_	OMA-LPPe-ECID-LTE-NetworkData	
_	OMA-LPPe-ECID-LTE-eNodeBData	
_	OMA-LPPe-ECID-LTE-HeNBData	168
_	OMA-LPPe-ECID-LTE-CellData	169
6.5	.5.3 LTE ECID Assistance Data Request	170
_	OMA-LPPe- ECID-LTE-RequestAssistanceData	
6.5	.5.4 LTE ECID Location Information	
_	OMA-LPPe-ECID-LTE-ProvideLocationInformation	171
6.5	.5.5 LTE ECID Location Information Elements	
_	OMA-LPPe-ECID-LTE-LocationInformation	
6.5	.5.6 LTE ECID Location Information Request	
_	OMA-LPPe-ECID-LTE-RequestLocationInformation	
6.5	.5.7 LTE ECID Capability Information	
_	OMA-LPPe-ECID-LTE-ProvideCapabilities	
6.5	.5.8 LTE ECID Capability Information Request	
_	OMA-LPPe-ECID-LTE-RequestCapabilities	
6.5	5.9 LTE ECID Error Element	
_	OMA-LPPe-ECID-LTE-Error	
	OMA-LPPe-ECID-LTE-LocationServerErrorCauses	
_	OMA-LPPe-ECID-LTE-TargetDeviceErrorCauses	
6.5.6		
6.5	.6.1 GSM ECID Assistance Data	
_	OMA-LPPe-ECID-GSM-ProvideAssistanceData	
6.5	.6.2 GSM ECID Assistance Data Elements	
_	OMA-LPPe-ECID-GSM-NetworkData	
_	OMA-LPPe-ECID-GSM-BaseStationData	
-	OMA-LPPe-ECID-GSM-CellData	
6.5	.6.3 GSM ECID Assistance Data Request	
_	OMA-LPPe-ECID-GSM-RequestAssistanceData	
6.5	.6.4 GSM ECID Location Information	
_	OMA-LPPe-ECID-GSM-ProvideLocationInformation	179
6.5	.6.5 GSM ECID Location Information Elements	
-	OMA-LPPe-ECID-GSM-LocationInformation	180
_	OMA-LPPe-ECID-GSM-RequestLocationInformation	
6.5	.6.6 GSM ECID Capability Information	182
_	OMA-LPPe-ECID-GSM-ProvideCapabilities	
6.5	.6.7 GSM ECID Capability Information Request	
_	OMA-LPPe-ECID-GSM-RequestCapabilities	
6.5	.6.8 GSM ECID Error Element	
_	OMA-LPPe-ECID-GSM-Error	
_	OMA-LPPe-ECID-GSM-LocationServerErrorCauses	
_	OMA-LPPe-FCID-GSM-TargetDeviceErrorCauses	184

6.5.7	UTRA Enhanced Cell ID Positioning	185
6.5	5.7.1 UTRA ECID Assistance Data	
_	OMA-LPPe-ECID-UTRA-ProvideAssistanceData	
6.5	5.7.2 UTRA ECID Assistance Data Elements	
_	OMA-LPPe-ECID-UTRA-NetworkData	
_	OMA-LPPe-ECID-UTRA-NodeBData	
_	OMA-LPPe-ECID-UTRA-HNBData	
_	OMA-LPPe-ECID-UTRA-CellData	
6.5	5.7.3 UTRA ECID Assistance Data Request	
_	OMA-LPPe-ECID-UTRA-RequestAssistanceData	
6.5	5.7.4 UTRA ECID Location Information	
_	OMA-LPPe-ECID-UTRA-ProvideLocationInformation	
6.5	5.7.5 UTRA ECID Location Information Elements	
_	OMA-LPPe-ECID-UTRA-LocationInformation	
6.5	5.7.6 UTRA ECID Location Information Request	
_	OMA-LPPe-ECID-UTRA-RequestLocationInformation	
6.5	5.7.7 UTRA ECID Capability Information	
_	OMA-LPPe-ECID-UTRA-ProvideCapabilities	
6.5	5.7.8 UTRA ECID Capability Information Request	
_	OMA-LPPe-ECID-UTRA-RequestCapabilities	
6.5	5.7.9 UTRA ECID Error Element	197
_	OMA-LPPe-ECID-UTRA-Error	
_	OMA-LPPe-ECID-UTRA-LocationServerErrorCauses	
_	OMA-LPPe-ECID-UTRA-TargetDeviceErrorCauses	
6.5.8		
	5.8.1 WLAN AP Assistance Data	
0.5	OMA-LPPe-WLAN-AP-ProvideAssistanceData	
- 6.5	5.8.2 WLAN AP Assistance Data Elements	
0.5	OMA-LPPe-WLAN-DataSet	
_	OMA-LFFe-WLAN-Dataset OMA-LPPe-WLAN-AP-Data	
_	OMA-LFFe-WLAN-AF-Data OMA-LPPe-WLAN-AP-Type-Data	
- 65		
0.5	5.8.3 WLAN AP Assistance Data Request	
- 6 5	OMA-LPPe-WLAN-AP-RequestAssistanceData	
0.5		
- 65	OMA-LPPe-WLAN-AP-ProvideLocationInformation	
0.3	5.8.5 WLAN AP Location Information Elements	
-	OMA-LPPe-WLAN-AP-LocationInformation	
0.3	5.8.6 WLAN AP Location Information Request	
-	OMA-LPPe-WLAN-AP-RequestLocationInformation	
0.3	5.8.7 WLAN AP Capability Information	
-	OMA-LPPe-WLAN-AP-ProvideCapabilities	
0.3	5.8.8 WLAN AP Capability Information Request	208
-	OMA-LPPe-WLAN-AP-RequestCapabilities	
0.3	5.8.9 WLAN AP Error Element	
_	OMA-LPPe-WLAN-AP-Error	
_	WLAN-AP-LocationServerErrorCauses	
-	WLAN-AP-TargetDeviceErrorCauses	
6.5.9	υ του του του του του του του του του το	
6.5	5.9.1 WiMax ECID Location Information	
_	OMA-LPPe-ECID-WiMax-ProvideLocationInformation	
6.5	5.9.2 WiMax ECID Location Information Elements	
-	OMA-LPPe-ECID-WiMax-LocationInformation	
6.5	5.9.3 WiMax ECID Location Information Request	
_	OMA-LPPe-ECID-WiMax-RequestLocationInformation	
6.5	5.9.4 WiMax ECID Capability Information	
_	OMA-LPPe-ECID-WiMax-ProvideCapabilities	213
6.5	5.9.5 WiMax ECID Capability Information Request	214
_	OMA-LPPe-ECID-WiMax-RequestCapabilities	214
6.5	5.9.6 WiMax ECID Error Element	
_	OMA-LPPe-ECID-WiMax -Error	214
_	OMA-LPPe-ECID-WiMax-LocationServerErrorCauses	215
_	OMA-LPPe-ECID-WiMax-TargetDeviceErrorCauses	215

6.5.10	Sensor Positioning	216
6.5.10.1	Sensor Assistance Data	216
- Oi	MA-LPPe-Sensor-ProvideAssistanceData	216
6.5.10.2	Sensor Assistance Data Elements	216
6.5.10.3	1	
- <i>O</i>	MA-LPPe-Sensor-RequestAssistanceData	
6.5.10.4	1	
6.5.10.5	<i>y</i>	
	MA-LPPe-Sensor-ProvideLocationInformation	
6.5.10.6	y	
	MA-LPPe-Sensor-MotionStateList	
6.5.10.7	J	
	MA-LPPe-Sensor-RequestLocationInformation	
6.5.10.8		
	MA-LPPe-Sensor-MotionStateRequest	
6.5.10.9		
	MA-LPPe-Sensor-ProvideCapabilities	
6.5.10.1 6.5.10.1	1 2 3	
	I Sensor Capability Information Request	
- 01 6.5.10.1		
	MA-LPPe-Sensor-Error	
- 01 6.5.10.1		
6.5.11	Short Range Node Positioning.	
6.5.11.1		
0.0	MA-LPPe-SRN-ProvideAssistanceData	
6.5.11.2		
	MA-LPPe-SRN-SRNgroupList	
	MA-LPPe-SRN-SRNgroupUpdateResponse	
	MA-LPPe-SRN-AntennaPattern	
6.5.11.3		
	MA-LPPe-SRN-RequestAssistanceData	
6.5.11.4		
- Oi	MA-LPPe-SRN-SRNgroupRequest	
	MA-LPPe-SRN-SRNgroupUpdateRequest	
	MA-LPPe-SRN-AntennaPatternRequest	
6.5.11.5	Short Range Node Location Information	
- <i>O</i> i	MA-LPPe-SRN-ProvideLocationInformation	
6.5.11.6		
- <i>O</i>	MA-LPPe-SRN-MeasurementElement	
6.5.11.7	J 1	
	MA-LPPe-SRN-RequestLocationInformation	
6.5.11.8		
6.5.11.9		
	MA-LPPe-SRN-ProvideCapabilities	
6.5.11.1		
6.5.11.1		
	MA-LPPe-SRN-RequestCapabilities	
6.5.11.1	8	
	MA-LPPe-SRN-Error MA-LPPe-SRN-LocationServerErrorCauses	
	MA-LPPe-SRN-TargetDeviceErrorCauses	
- 01 6.5.11.1		
	MA-LPPe-SRN-SRNgroupUniqueID	
	MA-LPPe-SRN-SRNtype	
	MA-LPPe-SRN-Category	
	MA-LPPe-SRN-SRNid	
	MA-LPPe-SRN-Technologies	
	MA-LPPe-SRN-MeasurementMask	
	D OF ASN.1 DEFINITION)	
6.6.1	End of LPPE-PDU-Definitions	
APPENDIX A	·	
ALL ENDIA A	3. CHAIGE HISTORT (HTORWALLYE)	230

A.1 A.2	APPROVED VERSION HISTORY	
	NDIX B. STATIC CONFORMANCE REQUIREMENTS (NORMATIVE)	
B.1	SCR FOR LPPE CLIENT	
B.1		
B.1	r	
B.1 B.1		
B.2	SCR FOR LPPE SERVER	
B.2		
B.2		
B.2	•	
B.2		
APPEN	IDIX C. USE OF INFORMATION ELEMENTS	
C.1	USE OF VALIDITY AREA PARAMETERS	252
C.2	USE OF IONOSPHERIC STORM INDICATIONS	
C.3	USE OF PERIODIC WIDE AREA IONOSPHERE CORRECTIONS	
C.4	TROPOSPHERE DELAY MODEL	255
C.4	Tr O	
	C.4.1.1 Gradient Parameters	
C.4	Tr &	
C.5	SATELLITE BODY-FIXED COORDINATE FRAME	
C.6	NAVIGATION DEGRADATION MODELS	
C.6	ϵ	
C.6	ϵ	
C.7 C.8	SOLAR RADIATION PRESSURECRC16-IBM	
C.8 C.9	ANTENNA INFORMATION	
C.9		
C.9		
	DIX D. EXAMPLE FLOWS (INFORMATIVE)	
D.1	EXEMPLARY PERIODIC DATA FLOWS	
D.1	r	
D.	T	
D.		
D.	r	
D.		
D.: D.:	ı	
D.2	PERIODIC HIGH ACCURACY GNSS EXAMPLES	
D.2 D.2		
D.2		
D.2		
D.3	PERIODIC WIDE AREA IONOSPHERE CORRECTIONS PROCEDURE	
р.с	1 ENODIC WIDE AREA TO TOO HERE CONNECTIONS I ROCED OR	
Fiai	ures	
		21
	1: LPPe Periodic/Triggered Assistance Data transfer procedure with Update	
Figure	2: LPPe Periodic/Triggered Assistance Data transfer procedure with Target Update	22
Figure	3: LPPe Periodic/Triggered Assistance Data transfer procedure with Server Update	23
Figure	4: LPPe Periodic/Triggered Location Information transfer procedure with Update	25

Figure 5: LPPe Periodic/Triggered Location Information transfer procedure with Server Update	26
Figure 6 : LPPe Periodic/Triggered Location Information transfer procedure with Target Update	28
Figure 7: LPPe Segmented Assist ance Data Transfer	29
Figure 8: LPPe Segmented Assistance Data Transfer with Resume Capability	31
Figure 9: LPPe Segmented Location Information Transfer	33
Figure 10: LPPe Segmented Location information Transfer with Resume Capability	35
Figure 11: Run length encoding	253
Figure 12: Run length encoding –example 2	254
Figure 13: Ionosphere storm region	255
Figure 14: Satellite-fixed coordinate system	258
Figure 15: Antenna reference frame	260
Figure 16: Euler Angles	261
Figure 17: Assistance data transfer – nominal case	264
Figure 18: CCP assistance data transfer – session stop	266
Figure 19: CCP assistance data transfer – session parameter modification (target)	269
Figure 20: CCP assistance data transfer – session parameter modification (server)	270
Figure 21: CCP assistance data transfer – change of reference station	274
Figure 22: CCP assistance data transfer – failure in the change of reference station	275
Figure 23: CCP assistance data transfer – unsolicited	277
Figure 24: Periodic HA GNSS – nominal case	278
Figure 25: Periodic HA GNSS – nominal case	280
Figure 26: Periodic HA GNSS – abort	281
Figure 27: Periodic procedure in the context of wide area ionosphere surface corrections	282
Tables	
Table 1: LPPe Compatibility Levels and Major Versions	18
Table 2: LPPe Modes	36
Table 3: Restriction on use of an LPP/LPPe Request Location Information in Reversed Mode	37
Table 4: Restriction on use of an LPP/LPPe Provide Location Information in Reversed Mode	38

1. Scope

The present document specifies OMA LPP Extensions (LPPe) Release 1.0.

2. References

2.1 **Normative References**

[ASN.1]	ITU-T Recommendation X.680: "Information technology – Abstract Syntax Notation One, (ASN.1): Specification of basic notation", <u>URL:http://www.itu.int/ITU-T/</u>
[IEEE 802.11v]	IEEE 802.11v, Wireless Network Management.
[IEEE 802.11k]	IEEE 802.11k, Radio Resource Measurement of Wireless LANs.
[IEEE 802.15.1]	Wireless Medium Access Control (MAC) and Physical Layer (PHY) Specifications for Wireless Personal Area Networks (WPANs)
[LPP]	3GPP TS 36.355, LTE Positioning Protocol, URL: http://www.3gpp.org/ftp/specs/html-info/36355.htm
[OMA-MC]	OMA Mobile Codes, Version 1.0, Open Mobile Alliance TM , OMA-TS-MC-V1_0, URL:http://www.openmobilealliance.org/
[NFC1]	NFC Forum Type 1 Tag Operation Specification, NFCForum-TS-Type-1-Tag_1.0
[NFC2]	NFC Forum Type 2 Tag Operation Specification, NFCForum-TS-Type-2-Tag_1.0
[SCRRULES]	"SCR Rules and Procedures", Open Mobile Alliance TM , OMA-ORG-SCR_Rules_and_Procedures, <u>URL:http://www.openmobilealliance.org/</u>
[RFC2119]	IETF RFC 2119, "Key words for use in RFCs to Indicate Requirement Levels", S. Bradner, March 1997, URL:http://www.ietf.org/rfc/rfc2119.txt
[RFC3825]	IETF RFC 3825, "Dynamic Host Configuration Protocol Option for Coordinate-based Location Configuration Information" URL: http://www.ietf.org/rfc/rfc3825.txt.
[RFC3986]	IETF RFC 3986, "Uniform Resource Identifier (URI): Generic Syntax". T. Berners-Lee, R. Fielding. January 2005, URL:http://www.ietf.org/rfc/rfc3986.txt
[RFC4234]	IETF RFC 4234, "Augmented BNF for Syntax Specifications: ABNF". D. Crocker, Ed., P. Overell. October 2005, URL:http://www.ietf.org/rfc/rfc4234.txt
[RFC4776]	IETF RFC 4776, Dynamic Host Configuration Protocol (DHCPv4 and DHCPv6) Option for Civic Addresses Configuration Information
[X.694]	ITU-T X.694, "Information technology – ASN.1 encoding rules: Mapping W3C XML schema definitions into ASN.1"
[23.003]	3GPP TS 23.003, "Numbering, addressing and identification" URL:
[25.101]	3GPP TS 25.101, "User Equipment (UE) radio transmission and reception (FDD)" URL: http://www.3gpp.org/ftp/specs/html-info/25101.htm)
[25.102]	3GPP TS 25.102, "User Equipment (UE) radio transmission and reception (TDD)" URL: http://www.3gpp.org/ftp/specs/html-info/25102.htm
[25.123]	3GPP TS 25.123, "Requirements for support of radio resource management (TDD)" URL: http://www.3gpp.org/ftp/specs/html-info/25123.htm
[25.133]	3GPP TS 25.133, "Requirements for support of radio resource management (FDD)" URL: http://www.3gpp.org/ftp/specs/html-info/25133.htm
[25.214]	3GPP TS 25.214: "Physical layer procedures (FDD)" URL: http://www.3gpp.org/ftp/specs/html-info/25214.htm
[25.224]	3GPP TS 25.224: "Physical Layer Procedures (TDD)" URL: http://www.3gpp.org/ftp/specs/html-info/25224.htm
[25.225]	3GPP TS 25.225, "Physical layer; Measurements (TDD)" URL: http://www.3gpp.org/ftp/specs/html-info/25225.htm
[25.331]	3GPP TS 25.331, "Radio Resource Control (RRC)" URL: http://www.3gpp.org/ftp/specs/html-info/25331.htm

[36.101]	3GPP TS 36.101, "Evolved Universal Terrestrial Radio Access (E-UTRA); User Equipment (UE) radio transmission and reception" URL: http://www.3gpp.org/ftp/specs/html-info/36101.htm
[36.213]	3GPP TS 36.213, "Evolved Universal Terrestrial Radio Access (E-UTRA); Physical layer procedures" URL: http://www.3gpp.org/ftp/specs/html-info/36213.htm
[36.314]	3GPP TS 36.213, "Evolved Universal Terrestrial Radio Access (E-UTRA); Layer 2 – Measurements" URL: http://www.3gpp.org/ftp/specs/html-info/36314.htm
[36.331]	3GPP TS 36.331, "Evolved Universal Terrestrial Radio Access (E-UTRA); Radio Resource Control (RRC); Protocol specification" URL: http://www.3gpp.org/ftp/specs/html-info/36331.htm
[45.001]	3GPP TS 45.001, "Physical layer on the radio path; General description" URL: http://www.3gpp.org/ftp/specs/html-info/45001.htm
[45.008]	3GPP TS 45.008, "Radio subsystem link control" URL: http://www.3gpp.org/ftp/specs/html-info/45008.htm

2.2 Informative References

[GPS-ICD-200D]	Navstar Global Positioning System Interface Control Specification 200-D
[OMADICT]	"Dictionary for OMA Specifications", Version 2.8, Open Mobile Alliance TM , OMA-ORG-Dictionary-V2_8, <u>URL:http://www.openmobilealliance.org/</u>
[RTCM 10403.1]	Differential GNSS (Global Navigation Satellite Systems) Services - Version 3 + Amendments 1, 2, and 3 to RTCM 10403.1, June 2009, Radio Technical Commission for Maritime Services, http://www.rtcm.org
[SP3-C]	The Extended Standard Product 3 Orbit Format SP3-c. National Geodetic Survey, National Ocean Service, NOAA. 12th February 2007.

3. Terminology and Conventions

3.1 Conventions

The key words "MUST", "MUST NOT", "REQUIRED", "SHALL", "SHALL NOT", "SHOULD", "SHOULD NOT", "RECOMMENDED", "MAY", and "OPTIONAL" in this document are to be interpreted as described in [RFC2119].

All sections and appendixes, except "Scope" and "Introduction", are normative, unless they are explicitly indicated to be informative.

3.2 Definitions

Target Termination point of LPP
Server Termination point of LPP

Baseline Vector between antenna reference points

Relative Position See baseline

Relative Velocity First time derivative of the baseline

3.3 Abbreviations

AD Assistance Data
AP Access Point

ARFCN Absolute Radio Frequency Channel Number

BCCH Broadcast Control Channel
BSSID Basic Service Set Identifier

BT Bluetooth

BT LE Bluetooth Low Energy
BTS Base Transceiver System

BSIC Base transceiver Station Identity Code

CCP Continuous Carrier Phase

CCPCH Common Control Pilot Channel

CPICH Common Pilot Channel
DSL Digital Subscriber Line

E-OTD Enhanced Observed Time Difference

E-UTRAN Evolved UTRAN ECID Enhanced Cell ID

EDGE Enhanced Data rates for Global Evolution

EGM Earth Gravity Model

EPPU External Protocol Data Unit
EPPE Energy Per Resource Element
FDD Frequency-Division Duplex

GERAN GSM/EDGE RAN

GNSS Global Navigation Satellite System, collective name for a variety of satellite positioning systems

including GPS, Galileo and GLONASS

GSM Global System for Mobile communications

HA GNSS High Accuracy GNSS. Refers to using continuous carrier phase measurements to deduce the accurate

location of the target device.

HeNB Home eNodeB
HNB Home Node B

ICI Indirect Code Identifier
IPDL Idle Period Downlink
LAN Local Area Network
LBS Location-Based Services

LCS Location Services

LPP LTE Positioning Protocol, defined in 3GPP TS 36.355

LPPe OMA LPP Extensions
LTE Long Term Evolution

NAT Network Address Translation
NFC Near Field Communications

OMA Open Mobile Alliance

OTD Observed Time Difference

OTDOA Observed Time Difference of Arrival

QoR Quality of Reference station
P-CPICH Primary Control Pilot Channel

RAN Radio Access Network
RLE Run-Length Encoding

RSSI Received Signal Strength Indicator

RS Reference Signal
RTD Real Time Difference
SLP SUPL Location Platform

SRN Short Range Node
SSID Service Set Identifier

SUPL Secure User Plane Location

SV Space Vehicle

TA Timing Advance

TDD Time-Division Duplex

TEC Total Electron Content

TECU TEC Unit, 10¹⁶ electrons per square meter

TOA Time Of Arrival

UARFCN UTRA Absolute Radio Frequency Channel Number

UE User Equipment

UMTS Universal Mobile Telecommunication System

URI Uniform Resource Identifier [#B073]

UTC Universal Time Coordinated

UTRA UMTS Terrestrial Radio Access

UTRAN UMTS Terrestrial RAN

WA Wide Area

WGS World Geodetic System

WLAN Wireless Local Area Network

4. Introduction

4.1 Version 1.0

LTE Positioning Protocol LPP is a positioning protocol for E-UTRAN control plane. However, LPP has been designed in such a way that it can also be utilized outside the control plane domain such as in the user plane in the context of SUPL.

LPP elementary messages (Request and Provision of Capabilities and Location Information and Assistance Data) each include a container, an EPDU, which can be used by standardization for outside 3GPP to define their own extensions to LPP messages. OMA LPP Extensions take advantage of this option.

A variety of known and emerging positioning technologies are not in the scope of 3GPP work. This is natural, because control plane deployments are bandwidth-constrained and limited to access types that are part of the control plane system. However, the user plane does not have any such limitations and, hence, new positioning technologies improving accuracy, availability and integrity can be realized in the user plane.

The advantages resulting from OMA building LPPe on top of the 3GPP-defined LPP include the convergence of control and user plane positioning protocols, reduced work load and being able to use the same LPP and LPPe protocol stack both in the control and user plane.

4.2 Version Negotiation

Each LPPe message segment indicates the version of the LPPe protocol that was used to encode it. The version includes a major version number (0-255) and a minor version number (0-255). Later major versions of LPPe should be backward compatible at both a procedural level and an encoding level with earlier versions. Later minor versions shall be backward compatible with previous minor versions for the same major version number.

To allow for possible non-backward compatibility between different major LPPe versions, an LPPe message segment also carries a compatibility level (0-15). The compatibility level for this version of LPPe is zero. The compatibility level shall be increased in any new major version of LPPe that is non-backward compatible with the previous major version. A receiver shall discard any received LPPe message that indicates a compatibility level different to all those supported and may return an LPP/LPPe Error message indicating the highest LPPe compatibility level supported.

If a receiver supports the LPPe compatibility level indicated in a received LPPe message but supports a higher major and/or minor version of LPPe than indicated in the message, it may either use the higher major/minor version in subsequent LPPe messages that it sends and allow for the possibility that not all information will be understood or fallback to the lower major/minor version. If a receiver supports the compatibility level indicated in a received LPPe message but supports only a lower major and/or minor version of LPPe than indicated, it shall use the highest major/minor version of LPPe that it supports in subsequent LPPe messages. Once either end has sent an LPPe message to the other end, it shall continue to use the same major/minor version of LPPe in subsequent messages belonging to the same LPP session. Version adaptation is thus applicable only to a receiver that has not yet sent an LPPe message on any new session.

Table 1: shows the association between compatibility levels and major LPPe versions.

Compatibility Level	Major Version
0	1

Table 1: LPPe Compatibility Levels and Major Versions

5. LPPe functionality

The LPPe protocol functionality builds on the 3GPP LPP procedure and transaction handling.

5.1 Integration with 3GPP LPP

The extension of 3GPP LPP messages is based on the EPDU-Sequence (External Protocol Data Unit) included in the following 3GPP messages:

- LPP Provide / Request Capabilities (from 3GPP Rel-9 or later)
- LPP Provide / Request Assistance Data (from 3GPP Rel-9 or later)
- LPP Provide / Request Location Information (from 3GPP Rel-9 or later)
- LPP Abort (from 3GPP Rel-9 or later)
- LPP Error (from 3GPP Rel-9 or later)

The LPP transaction control is handled by the LPP messaging and, thus, LPPe message extensions do not need to carry a LPP transaction ID.

EPDU is defined in Chapter 6.4.1 of [LPP]:

```
EPDU-Sequence ::= SEQUENCE (SIZE (1..maxEPDU)) OF EPDU
maxEPDU INTEGER ::= 16
EPDU ::= SEQUENCE {
 ePDU-Identifier
                          EPDU-Identifier,
 ePDU-Body
                          EPDU-Body
EPDU-Identifier ::= SEQUENCE {
 ePDU-ID
                          EPDU-ID,
 ePDU-Name
                          EPDU-Name
                                          OPTIONAL,
EPDU-ID ::= INTEGER (1..256)
EPDU-Name ::= VisibleString (SIZE (1..32))
EPDU-Body ::= OCTET STRING
```

EPDU-Sequence field descriptions

EPDU-ID

This field provides a unique integer ID for the external positioning method.

EPDU-Name

This field provides an optional character encoding which can be used to provide a quasi-unique name for an external PDU - e.g., by containing the name of the defining organization and/or the name of the associated public or proprietary standard for the EPDU.

EPDU-Body

The content and encoding of this field are defined externally to LPP.

External PDU Identifier Definition

EPDU-ID	EPDU Defining entity	Method name	Reference
1	OMA LOC	OMA LPP extensions (LPPe)	OMA-TS-LPPe V1 0

LPPe specifies an extension to each of the eight messages. When encoding the LPP/LPPe message, it is expected that the LPPe extension for the message is first parsed and the resulting ASN.1-coded binary stream is included in the EPDU-Body of the EPDU in the appropriate message.

Duplication of information in LPP and LPPe layer within an "LPP Request" message SHOULD be avoided. If contradicting information is received in LPP and LPPe layer within an "LPP Provide" message the recipient SHALL use the information in LPPe layer.

5.2 LPPe Procedures

<u>Procedures defined in [LPP] carry over to use of LPP with LPPe.</u> Theadditional procedures defined in this section apply to LPPe only and extend the LPP procedures defined in [LPP].

5.2.1 Periodic/Triggered Assistance Data Transfer with Update

This procedure enables a target to request a server to send assistance data periodically either at defined intervals or when specific triggering criteria are met. The procedure also allows a target or a server to modify the type of assistance data and/or the periodicity and triggering criteria while the delivery procedure is ongoing. The procedure shall not be combined with the support of any other assistance data and shall thus use LPP transactions that are dedicated to starting, transferring or updating one specific type of Periodic/Triggered Assistance Data.

5.2.1.1 Initiating and Terminating the Procedure

Figure 1 shows how a Periodic/Triggered Assistance Data Transfer with Update may be initiated and terminated.

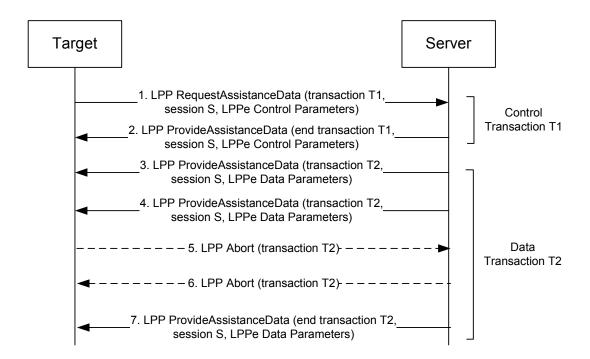


Figure 1: LPPe Periodic/Triggered Assistance Data transfer procedure with Update

- 1. The target sends an LPP RequestAssistanceData message to the server using some available transaction ID T1. The message contains a periodic/triggered session ID S (different to any other LPPe periodic/triggered session ID currently in use between the target and server), an indication that this is an initial request for a Periodic/Triggered Assistance Data transfer and LPPe control parameters identifying the type of assistance data being requested, the triggering or periodicity conditions for sending it and either a duration or other specific conditions for ending the assistance data transfer.
- 2 The server responds with an LPP ProvideAssistanceData message to the target. The message uses the transaction ID T1 in step 1 and indicates the end of this transaction. The message contains the periodic/triggered session ID S, an indication that this is a response to an initial request, and LPPe control parameters indicating whether or not the request in step 1 can be supported. If the request can be supported, the LPPe control parameters may explicitly confirm or redefine the type of assistance data, the triggering or periodicity parameters and the duration or other conditions for ending the assistance data transfer. Further characteristics of the assistance data to be delivered may also be provided. If the procedure cannot be supported, an error reason shall be provided at the LPPe level and remaining steps are then not performed.
- When the first triggering or periodicity condition occurs, the server sends an unsolicited LPP ProvideAssistanceData 3. message to the target containing the periodic/triggered session ID S, an indication that this is a periodic/triggered assistance data delivery, and LPPe data parameters containing the assistance data confirmed or defined in step 2. The message uses some available transaction ID T2 that may be different to T1.

NOTE: LPPe control parameters and LPPe data parameters applicable to this procedure shall be explicitly distinguished from one another in the message encoding definitions in section 6.

- The server may continue to send further LPP ProvideAssistanceData messages to the target containing the assistance 4. data confirmed or redefined in step 2 when each additional triggering or periodicity condition occurs.
- 5. If an error condition occurs at the target that requires the session to end, the target sends an LPP Abort to the server for transaction T2 that may optionally include LPP and/or LPPe error codes. Remaining steps are then omitted. Error conditions that may induce an abort include an attempt by either end to update the assistance data transfer, as described in sections 5.2.1.2 and 5.2.1.3, where the final control parameters provided by the server are not acceptable to the target.

2011 Open Mobile Alliance Rights I td Reserved. [OMA-Template-Spec-20100101-I]

- 6. If an error condition occurs at the server that requires the session to end without the delivery of further assistance data, the server sends an LPP Abort to the target for transaction T2 that may optionally include LPP and/or LPPe error codes. Remaining steps are then omitted.
- When the duration or other conditions for ending the assistance data transfer occur, the last LPP 7. ProvideAssistanceData message transferred indicates the end of transaction T2. Terminating the transfer as in this step is preferred over the use of an abort (as in step 6) where possible, since additional termination information specific to the assistance data transfer may then be included.

5.2.1.2 **Target Update**

Figure 2: shows how the target may update an ongoing a Periodic/Triggered Assistance Data Transfer that was started according to section 5.2.1.1.

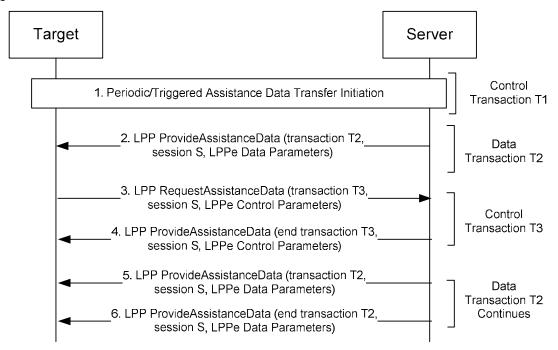


Figure 2: LPPe Periodic/Triggered Assistance Data transfer procedure with Target Update

- Steps 1 and 2 of Figure 1 are performed to start an LPPe Periodic/Triggered Assistance Data transfer procedure with 1. Update and using a periodic/triggered session ID S.
- The server may send zero, one or more LPP ProvideAssistanceData messages to the target containing the assistance 2. data agreed in step 1 and using a transaction ID T2.
- 3. If, before the delivery of assistance data has terminated, the target needs to update the type of assistance data and/or the triggering and periodicity conditions and/or the duration or conditions for termination, the target sends an LPP RequestAssistanceData message to the server using some available transaction ID T3. The ID T3 shall be different to T2 (if T2 has been started). The message contains the periodic/triggered session ID S, an indication that this is an update request for a Periodic/Triggered Assistance Data transfer and LPPe control parameters identifying any new type of assistance data being requested, any new triggering or periodicity conditions for sending it and any new duration or specific conditions for ending the assistance data transfer. The request also indicates whether the previous assistance data delivery shall continue or be aborted if the new request cannot be supported.
- 4. The server responds with an LPP ProvideAssistanceData message to the target. The message uses the transaction ID T3 and indicates the end of this transaction. The message contains the periodic/triggered session ID S and an

2011 Open Mobile Alliance I td **Rights** Reserved. indication that this is a response to an update request. The message also contains LPPe control parameters indicating whether or not the update request in step 3 can be supported. If the request can be supported, the control parameters may explicitly confirm or redefine any new type of assistance data, and new triggering or periodicity parameters and any new duration or other conditions for ending the assistance data transfer. Further characteristics of the assistance data to be delivered may also be provided. If the request in step 3 cannot be supported, then, if requested in step 3, the earlier request agreed in step 1 shall continue via further repetitions of step 2 until it ends normally or is modified by a repetition of step 3 or is aborted. But if requested otherwise in step 3, the earlier request (including transaction T2) shall be aborted at the server without the sending of any further assistance data to the target. In either case, steps 5 and 6 are then omitted.

- 5. If the server can support the request in step 3, it ceases to support the request in step 1 following step 4. Note that due to race conditions, one or more repetitions of step 2 may be perceived to occur by the target following step 3 and prior to step 4. When the first updated triggering or periodicity condition occurs following step 4, the server sends an unsolicited LPP *ProvideAssistanceData* message to the target containing the session ID S, an indication that this is periodic/triggered assistance data and LPPe data parameters containing the new assistance data confirmed or defined in step 4. The message continues to uses transaction ID T2.
- 6. The server may continue to send further LPP *ProvideAssistanceData* messages to the target containing the session ID S and LPPe data parameters containing the new assistance data confirmed or redefined in step 4 when each additional triggering or periodicity condition occurs. If the duration or other conditions for ending the assistance data transfer occur, the last LPP *ProvideAssistanceData* message transferred indicates the end of transaction T2. If before this occurs the target needs to update the type of assistance data, triggering or periodicity conditions and/or duration or other conditions for terminating the transfer, steps 3 and 4 are repeated.

5.2.1.3 Server Update

Figure 3: shows how the server may update an ongoing a Periodic/Triggered Assistance Data Transfer that was started according to section 5.2.1.1.

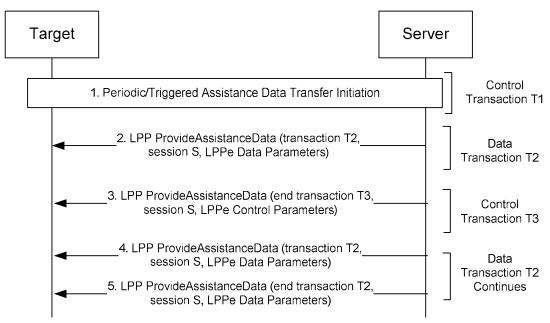


Figure 3: LPPe Periodic/Triggered Assistance Data transfer procedure with Server Update

- 1. Steps 1 and 2 of Figure 1 are performed to start an LPPe Periodic/Triggered Assistance Data transfer procedure with Update and using a periodic/triggered session ID S.
- 2. The server may send zero, one or more LPP *ProvideAssistanceData* messages to the target containing the assistance

2011 Open Mobile Alliance Ltd. All Rights Reserved.
Used with the permission of the Open Mobile Alliance Ltd. under the terms as stated in this document.

data agreed in step 1 and using a transaction ID T2.

- 3. If, before the delivery of assistance data has terminated, the server needs to update the type of assistance data and/or the triggering and periodicity conditions and/or the duration or conditions for termination, the server sends an unsolicited LPP *ProvideAssistanceData* message to the target using some available transaction ID T3. The ID T3 shall be different to T2. The message contains the periodic/triggered session ID S, an indication this is a server update for a Periodic/Triggered Assistance Data transfer and LPPe control parameters identifying any new type of assistance data to be provided, any new triggering or periodicity conditions for sending it and any new duration or specific conditions for ending the assistance data transfer. After sending this message, the server ceases to transfer assistance data according to step 2.
- 4. When the first updated triggering or periodicity condition occurs (as defined in step 3) following step 3, the server sends an unsolicited LPP *ProvideAssistanceData* message to the target containing the periodic/triggered session ID S, an indication that this is periodic/triggered assistance data and LPPe data parameters containing the new assistance data defined in step 3. The message continues to uses transaction ID T2.
- 5. The server may continue to send further LPP *ProvideAssistanceData* messages to the target containing the periodic/triggered session ID S and LPPe data parameters containing the new assistance data defined in step 3 when each additional triggering or periodicity condition occurs. If the duration or other conditions for ending the assistance data transfer occur, the last LPP *ProvideAssistanceData* message transferred indicates the end of transaction T2. If before this the server needs to update the type of assistance data, triggering or periodicity conditions and/or duration or other conditions for terminating the transfer, step 3 is repeated.

5.2.2 Periodic/Triggered Location Information Transfer with Update

This procedure enables a server to request a target to send location information periodically either at defined intervals or when specific triggering criteria are met. The procedure also allows a target or a server to modify the type of location information and/or the periodicity and triggering criteria while the delivery procedure is ongoing. The procedure shall not be combined with the support of any other location information and shall thus use LPP transactions that are dedicated to starting, transferring or updating one specific type of Periodic/Triggered Location Information.

5.2.2.1 Initiating and Terminating the Procedure

Figure 4: shows how a Periodic/Triggered Location Information Transfer with Update may be initiated and terminated.

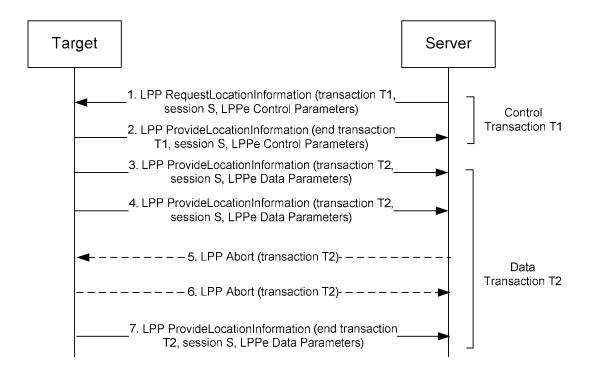


Figure 4: LPPe Periodic/Triggered Location Information transfer procedure with Update

- 1. The server sends an LPP RequestLocationInformation message to the target using some available transaction ID T1. The message contains a periodic/triggered session ID S (different to any other LPPe periodic/triggered session ID currently in use between the target and server), an indication that this is an initial request for a Periodic/Triggered Location Information transfer and LPPe control parameters identifying the type of location information being requested, the triggering or periodicity conditions for sending it and either a duration or other specific conditions for ending the location information transfer.
- 2. The target responds with an LPP *ProvideLocationInformation* message to the server. The message uses the transaction ID T1 in step 1 and indicates the end of this transaction. The message contains the periodic/triggered session ID S, an indication that this is a response to an initial request, and LPPe control parameters indicating whether or not the request in step 1 can be supported. If the request can be supported, the control parameters may explicitly confirm or redefine the type of location information, the triggering or periodicity parameters and the duration or other conditions for ending the location information transfer. Further characteristics of the location information to be delivered may also be provided. If the procedure cannot be supported, an error reason shall be provided at the LPPe level and remaining steps are then not performed.
- 3. When the first triggering or periodicity condition occurs, the target sends an unsolicited LPP *ProvideLocationInformation* message to the server containing the periodic/triggered session ID S, an indication that this is a periodic/triggered location information delivery, and LPPe data parameters containing the location information confirmed or defined in step 2. The message uses some available transaction ID T2 that may be different to T1.
- 4. The target may continue to send further LPP *ProvideLocationInformation* message to the server containing the location information confirmed or redefined in step 2 when each additional triggering or periodicity condition occurs.
- 5. If an error condition occurs at the server that requires the session to end, the server sends an LPP Abort to the target for transaction T2 that may optionally include LPP and/or LPPe error codes. Remaining steps are then omitted. Error conditions that may induce an abort include an attempt by either end to update the location information transfer, as described in sections 5.2.2.2 and 5.2.2.3, where the final control parameters provided by the target are not acceptable to the server.
- 6. If an error condition occurs at the target that requires the session to end without the delivery of further location

- information, the target sends an LPP Abort to the server for transaction T2 that may optionally include LPP and/or LPPe error codes. Remaining steps are then omitted.
- 7. When the duration or other conditions for ending the location information transfer occur, the last LPP *ProvideLocationInformation* message transferred indicates the end of transaction T2. Terminating the transfer as in this step is preferred over the use of an abort (as in step 6) where possible, since additional termination information specific to the location information transfer may then be included.

5.2.2.2 Server Update

Figure 5: shows how the server may update an ongoing a Periodic/Triggered Location Information Transfer that was started according to section 5.2.2.1.

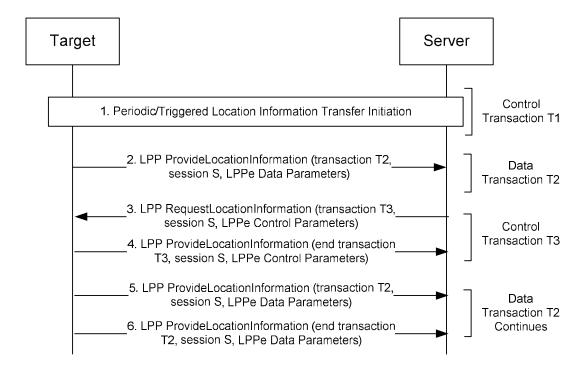


Figure 5: LPPe Periodic/Triggered Location Information transfer procedure with Server Update

- 1. Steps 1 and 2 of Figure 4 are performed to start an LPPe Periodic/Triggered Location Information transfer procedure with Update and using a session ID S.
- 2. The target may send zero, one or more LPP *ProvideLocationInformation* messages to the server containing the location information agreed in step 1 and using a transaction ID T2.
- 3. If, before the delivery of location information has terminated, the server needs to update the type of location information and/or the triggering and periodicity conditions and/or duration or conditions for termination, the server sends an LPP *RequestLocationInformation* message to the target using some available transaction ID T3. The ID T3 shall be different to T2 (if T2 has been started). The message contains the periodic/triggered session ID S, an indication that this is an update request for a Periodic/Triggered Location Information transfer and LPPe control parameters identifying any new type of location information being requested, any new triggering or periodicity conditions for sending it and any new duration or specific conditions for ending the location information transfer. The control parameters shall also indicate whether the previous location information delivery shall continue or be aborted if the new request cannot be supported.

2011 Open Mobile Alliance Ltd. All Rights Reserved.
Used with the permission of the Open Mobile Alliance Ltd. under the terms as stated in this document.

- 4. The target responds with an LPP *ProvideLocationInformation* message to the server. The message uses the transaction ID T3 and indicates the end of this transaction. The message contains the periodic/triggered session ID S and an indication that this is a response to an update request. The message also contains LPPe control parameters indicating whether or not the update request in step 3 can be supported. If the request can be supported, the control parameters may explicitly confirm or redefine any new type of location information, and new triggering or periodicity parameters and any new duration or other conditions for ending the location information transfer. Further characteristics of the location information to be delivered may also be provided. If the request in step 3 cannot be supported, then, if requested in step 3, the earlier request in step 1 shall continue via further repetitions of step 2 until it ends normally or is modified by a repetition of step 3 or is aborted. But if requested otherwise in step 3, the earlier request (including transaction T2) shall be aborted at the target without the sending of any further location information to the server. In either case, steps 5 and 6 are then omitted.
- 5. If the target can support the request in step 3, it ceases to support the request in step 1 following step 4. Note that due to race conditions, one or more repetitions of step 2 may be perceived to occur by the server following step 3 and prior to step 4. When the first updated triggering or periodicity condition occurs following step 4, the target sends an unsolicited LPP *ProvideLocationInformation* message to the server containing the periodic/triggered session ID S, an indication that this is periodic/triggered location information and LPPe data parameters containing the new location information confirmed or defined in step 4. The message continues to uses transaction ID T2.
- 6. The target may continue to send further LPP *ProvideLocationInformation* messages to the server containing the periodic/triggered session ID S and LPPe data parameters containing the new location information confirmed or redefined in step 4 when each additional triggering or periodicity condition occurs. If the duration or other conditions for ending the location information transfer occur, the last LPP *ProvideLocationInformation* message transferred indicates the end of transaction T2. If before this occurs the server needs to update the type of location information, triggering or periodicity conditions and/or duration or other conditions for terminating the transfer, steps 3 and 4 are repeated.

5.2.2.3 Target Update

Figure 6shows how the target may update an ongoing a Periodic/Triggered Location Information Transfer that was started according to section 5.2.2.1.

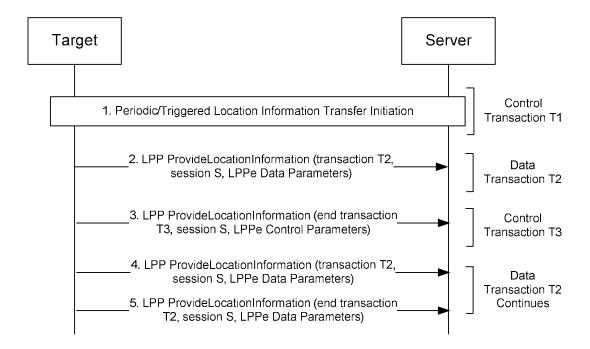


Figure 6: LPPe Periodic/Triggered Location Information transfer procedure with Target Update

- 1. Steps 1 and 2 of Figure 4 are performed to start an LPPe Periodic/Triggered Location Information transfer procedure with Update and using a session ID S.
- 2. The target may send zero, one or more LPP ProvideLocationInformation messages to the server containing the location information agreed in step 1 and using a transaction ID T2.
- 3. If, before the delivery of location information has terminated, the target needs to update the type of location information and/or the triggering and periodicity conditions and/or duration or conditions for termination, the target sends an unsolicited LPP ProvideLocationInformation message to the server using some available transaction ID T3. The ID T3 shall be different to T2 (if T2 has been started). The message contains the periodic/triggered session ID S, an indication that this is a target update for a Periodic/Triggered Location Information transfer and LPPe control parameters identifying any new type of location information to be provided, any new triggering or periodicity conditions for sending it and any new duration or specific conditions for ending the location information transfer. After sending this message, the target ceases to transfer location information according to step 2.
- 4. When the first updated triggering or periodicity condition occurs (as defined in step 3) following step 3, the target sends an unsolicited LPP ProvideLocationInformation message to the server containing the periodic/triggered session ID S, an indication that this is periodic/triggered location information and LPPe data parameters containing the new location information defined in step 3. The message continues to uses transaction ID T2. 5. The target may continue to send further LPP ProvideLocationInformation messages to the server containing the periodic/triggered session ID S and LPPe data parameters containing the new location information defined in step 3 when each additional triggering or periodicity condition occurs. If the duration or other conditions for ending the location information transfer occur, the last LPP ProvideLocationInformation message transferred indicates the end of transaction T2. If before this occurs the target needs to update the type of location information, triggering or periodicity conditions and/or duration or other conditions for terminating the transfer, step 3 is repeated.

5.2.3 **Segmented Assistance Data Transfer**

This procedure enables a server to transfer a large volume of assistance data (e.g. several Mbytes or more) in separate LPP/LPPe messages at a rate convenient to both the server and target. The procedure may be used to avoid target and server congestion including avoiding interference with other location activities being performed by the target and server. The

2011 Open Mobile **Alliance** I td **Rights** Reserved. [OMA-Template-Spec-20100101-I] procedure may be optionally used by a server to transfer any type of assistance data to a target and applies to both solicited and unsolicited transfer. The procedure may be used to transfer assistance data when the amount of assistance data would otherwise result in an LPPe message too large to transfer using the underlying transport protocol or location protocol. For example, the maximum message size for SUPL is restricted to less than 65535 octets. The maximum positioning payload carried within a SUPL message is limited to a size of 60,000 octets. For an LPP/LPPe message larger than this and to be transferred in a SUPL message, segmented assistance data transfer can be used. The procedure makes use of the LPP reliable transport capabilities defined in [LPP].

5.2.3.1 **Basic Procedure**

The basic procedure supports transfer of assistance data using a connection and, where applicable, a location session between the target and server that remain established during the whole transfer procedure.

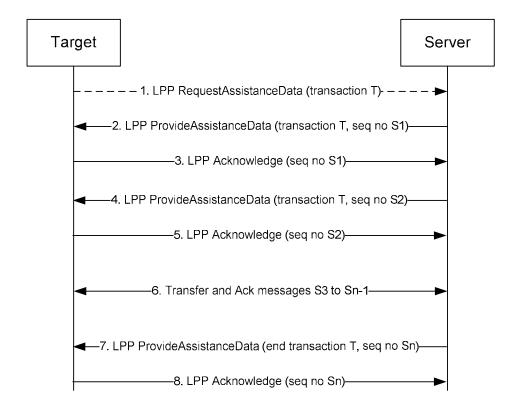


Figure 7: LPPe Segmented Assist ance Data Transfer

- Optionally, the target sends an LPP request for assistance data to the server as part of a new transaction with 1. transaction ID T. The target may include a preference to transfer the assistance data in a segmented form. Note that such a preference is not mandatory on the server (i.e. can be ignored).
- The server divides the assistance data to be transferred to the target into n portions. If step 1 was performed, the 2. assistance data comprises everything requested by the target that is available to the server. Each portion of assistance data must be capable of being transferred in a well formed LPP/LPPe Provide Assistance Data message (i.e. a message that can be decoded and interpreted independently of any other message). Assistance data that is part of an octet string can be split between consecutive messages with the target required to concatenate the different portions received into a single octet string. Some assistance data may be duplicated in two or more messages if portions of assistance data that are transferred in different messages must be accompanied by the same mandatory parameters. In that case all appearances of the same mandatory parameter must contain identical data. Optional parameters that appear in more

Open Mobile Alliance I td Rights Reserved. than one segment shall include the same values in each appearance. Other assistance data may need to be split into different messages carrying the same parameters but with different data – e.g. assistance data related to different GNSS SVs. The server sends the first portion of assistance data in an LPP message carrying a reliable transport sequence number S1. The message includes a transaction ID T that is the same as in step 1 if step 1 occurred and does not indicate that transaction T is ended. The message requests an LPP reliable transport acknowledgment.

- 3. The target recognizes that the assistance data will be transferred in a sequence of LPP messages from the indication in step 2 that the transaction T is not ended. The target acknowledges receipt of the message in step 2 by returning an LPP reliable transport acknowledgment (which shall not be piggybacked on a normal LPP message). The target may use the LPP acknowledgment to flow control the server e.g. may delay sending the acknowledgment until the target is ready to receive the next message. Note, that the LPP acknowledgment only confirms receipt of the message in step 2 and does not confirm that the message was necessarily correct (e.g. decodable).
- 4. After and only after receiving the acknowledgment in step 3, the server sends the second portion of assistance data in an LPP message carrying a new sequence number S2 and requesting acknowledgment. If the server does not receive the acknowledgment in step 3 after some timeout period, the server may retransmit the LPP message in step 2 as described in [LPP]. The target discards any duplicate LPP messages (recognized by use of the same sequence number) but still returns an acknowledgment.
- 5. The target acknowledges receipt of the message in step 4 with an LPP acknowledgment.
- 6. The server transfers and the target acknowledges assistance data contained in LPP messages with sequence numbers S3 to Sn-1 by repeating steps 4 and 5. At any time during the transfer, either end may abort the transfer by sending an LPP Abort message to the other end. If the target detects an error in any received LPP message from the server, it may return an LPP Error message indicating the error. This shall also terminate the transfer.
- 7. The server transfers the last (nth) portion of assistance data in an LPP message with sequence number Sn and requesting an acknowledgment. The server includes an indication that this message ends transaction T.
- 8. The target acknowledges the message in step 7.

5.2.3.2 Procedure with Resume Capability

With the resume capability, segmented assistance data transfer can be successful even when the connection and/or session between the target and server are released and later reestablished before the transfer is complete.

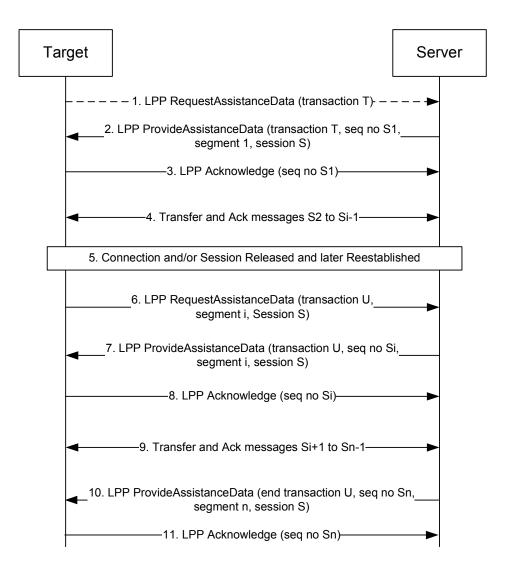


Figure 8: LPPe Segmented Assistance Data Transfer with Resume Capability

- 1. Optionally, the target sends an LPP request for assistance data to the server as part of a new transaction with transaction ID T. The target may include a preference to transfer the assistance data in a segmented form with resume capability.
- 2. This step is the same as step 2 for Figure 7 except that the server assigns a unique session ID S and includes this in the first LPP Provide Assistance Data message together with an indication that this is the first segment of assistance data.
- 3. This step is the same as step 3 for Figure 7.
- The server continues to transfer more assistance data to the target as described for Figure 7. The server shall include 4. the session ID S and the segment number in each subsequent Provide Assistance Data message. The server sends segments 2 to i-1. Note that if retransmission occurs, message contents remain the same as for the first transmission (including the sequence number and segment number).
- The connection (e.g. secure IP connection) and/or session (e.g. SUPL session) between the target and server are 5. released or fail prematurely. The connection and/session are later re-established - e.g. in order to complete the assistance data transfer or for other reasons.
- 6. When the target recognizes that the session and/or connection have been restored, it sends an LPP Request Assistance Data message to the server containing the session ID S and the segment number i of the next expected LPP Provide

Assistance Data message. The message shall contain no request for other assistance data. The transaction ID U for this message need not be the same as the previous transaction ID T.

- 7. The server resumes the assistance data transfer interrupted by step 5 by sending the i.th portion of assistance data in an LPP Provide Assistance Data message carrying the transaction ID U, a sequence number Si, the session ID S and an indication that this is the i.th segment. The message also requests an acknowledgment. If the server does not receive the request in step 6 (e.g. because the target is not aware that the connection and/or session have been restored to the same server), it may resume the assistance transfer unsolicited. In that case, the server shall begin by sending or resending either LPP message i if message i-1 was acknowledged before step 5 or message i-1 if the acknowledgment for i-1 did not reach the server before step 5. If the server had aborted the transfer (e.g. due to a long timeout period during step 5), it returns an LPP Error message instead of the next assistance data segment and the remaining steps are omitted. If steps 6 and 7 occur in parallel, the server returns an LPP Error for step 6 and the target continues from step 7.
- 8. The target returns an acknowledgment for the message in step 7 and discards the message if this was already received just before step 5. If the target had aborted the transfer (e.g. due to a long timeout period in step 5), it instead returns an LPP Error message to the server and the remaining steps are omitted.
- 9. The server transfers segments i+1 to n-1 to the target as in step 4.
- 10. This step is the same as step 7 for Figure 7 except that the server may include the session ID S and the segment number n.
- 11. The target acknowledges the message in step 10.

5.2.4 Segmented Location Information Transfer

This procedure enables a target to transfer a large volume of location information in separate LPP/LPPe messages at a rate convenient to both the target and server. The procedure may be used to avoid server and target congestion including avoiding interference with other location activities being performed by the server and target. The procedure may be optionally used by a target to transfer any type of location information to a server and applies to both solicited and unsolicited transfer. The procedure may be used to transfer location information when the amount of location information would otherwise result in an LPPe message too large to transfer using the underlying transport protocol or location protocol. For example, the maximum message size for SUPL is restricted to less than 65335 octets. For an LPP/LPPe message larger than this and to be transferred in a SUPL message, segmented location information transfer can be used. The procedure makes use of the LPP reliable transport capabilities defined in [LPP].

5.2.4.1 Basic Procedure

The basic procedure supports transfer of Location information using a connection and, where applicable, a location session between the server and target that remain established during the whole transfer procedure.

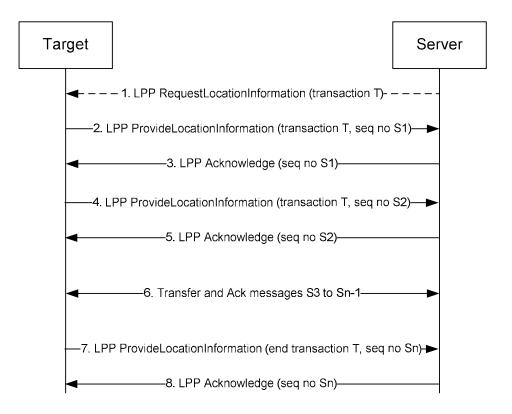


Figure 9: LPPe Segmented Location Information Transfer

- 1. Optionally, the server sends an LPP request for Location information to the target as part of a new transaction with transaction ID T. The server may include a preference to transfer the location information in a segmented form. Note that such a preference is not mandatory on the target (i.e. can be ignored).
- 2. The target divides the location information to be transferred to the server into n portions. If step 1 was performed, the location information comprises everything requested by the server that is available to the target Each portion of location information must be capable of being transferred in a well formed LPP/LPPe Provide Location information message (i.e. a message that can be decoded and interpreted independently of any other message). Location information that is part of an octet string can be split between consecutive messages with the server required to concatenate the different portions received into a single octet string. Some location information may be duplicated in two or more messages if portions of location information that are transferred in different messages must be accompanied by the same mandatory parameters. In that case all appearances of the same mandatory parameter must contain identical data. Optional parameters that appear in more than one segment shall include the same values in each appearance. Other location information may need to be split into different messages carrying the same parameters but with different data e.g. location information related to different GNSS SVs. The target sends the first portion of location information in an LPP message carrying a reliable transport sequence number S1. The message includes a transaction ID T that is the same as in step 1 if step 1 occurred and does not indicate that transaction T is ended. The message requests an LPP reliable transport acknowledgment.
- 3. The server recognizes that the location information will be transferred in a sequence of LPP messages from the indication in step 2 that the transaction T is not ended. The server acknowledges receipt of the message in step 2 by returning an LPP reliable transport acknowledgment (which shall not be piggybacked on a normal LPP message). The server may use the LPP acknowledgment to flow control the target e.g. may delay sending the acknowledgment until the server is ready to receive the next message. Note, that the LPP acknowledgment only confirms receipt of the message in step 2 and does not confirm that the message was necessarily correct (e.g. decodable).
- 4. After and only after receiving the acknowledgment in step 3, the target sends the second portion of location information in an LPP message carrying a new sequence number S2 and requesting acknowledgment. If the target

does not receive the acknowledgment in step 3 after some timeout period, the target may retransmit the LPP message in step 2 as described in [LPP]. The server discards any duplicate LPP messages (recognized by use of the same sequence number) but still returns an acknowledgment.

- 5. The server acknowledges receipt of the message in step 4 with an LPP acknowledgment.
- 6. The target transfers and the server acknowledges location information contained in LPP messages with sequence numbers S3 to Sn-1 by repeating steps 4 and 5. At any time during the transfer, either end may abort the transfer by sending an LPP Abort message to the other end. If the server detects an error in any received LPP message from the target, it may return an LPP Error message indicating the error. This shall also terminate the transfer.
- 7. The target transfers the last (nth) portion of location information in an LPP message with sequence number Sn and requesting an acknowledgment. The target includes an indication that this message ends transaction T.
- 8. The server acknowledges the message in step 7.

5.2.4.2 Procedure with Resume Capability

With the resume capability, segmented location information transfer can be successful even when the connection and/or session between the server and target are released and later reestablished before the transfer is complete.

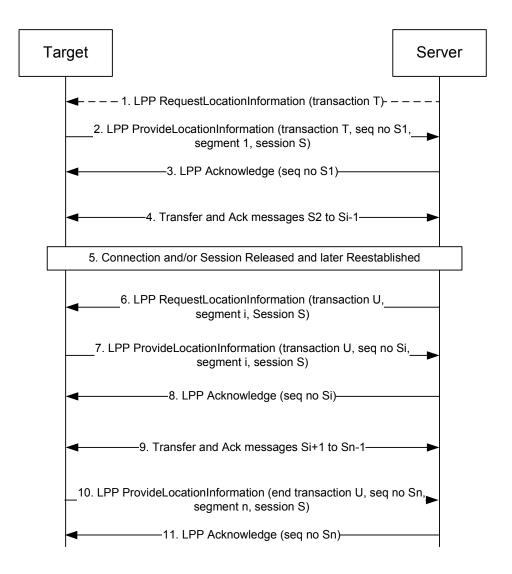


Figure 10: LPPe Segmented Location information Transfer with Resume Capability

- 1. Optionally, the server sends an LPP request for location information to the target as part of a new transaction with transaction ID T. The server may include a preference to transfer the location information in a segmented form with resume capability.
- 2. This step is the same as step 2 for Figure 9except that the target assigns a unique session ID S and includes this in the first LPP Provide Location information message together with an indication that this is the first segment of location information.
- 3. This step is the same as step 3 for Figure 9.
- 4. The target continues to transfer more location information to the server as described for Figure 9. The target shall include the session ID S and the segment number in each subsequent Provide Location information message. The target sends segments 2 to i-1. Note that if retransmission occurs, message contents remain the same as for the first transmission (including the sequence number and segment number).
- 5. The connection (e.g. secure IP connection) and/or session (e.g. SUPL session) between the server and target are released or fail prematurely. The connection and/session are later re-established e.g. in order to complete the location information transfer or for other reasons.
- 6. When the server recognizes that the session and/or connection have been restored, it sends an LPP Request Location

2011 Open Mobile Alliance Ltd. All Rights Reserved.
Used with the permission of the Open Mobile Alliance Ltd. under the terms as stated in this document.

information message to the target containing the session ID S and the segment number i of the next expected LPP Provide Location information message. The message shall contain no request for other location information. The transaction ID U for this message need not be the same as the previous transaction ID T.

- 7. The target resumes the location information transfer interrupted by step 5 by sending the i.th portion of location information in an LPP Provide Location information message carrying the transaction ID U, a sequence number Si, the session ID S and an indication that this is the i.th segment. The message also requests an acknowledgment. If the target does not receive the request in step 6 (e.g. because the server is not aware that the connection and/or session have been restored to the same target), it may resume the location information transfer unsolicited. In that case, the target shall begin by sending or resending either LPP message i if message i-1 was acknowledged before step 5 or message i-1 if the acknowledgment for i-1 did not reach the target before step 5. If the target had aborted the transfer (e.g. due to a long timeout period during step 5), it returns an LPP Error message instead of the next location information segment and the remaining steps are omitted. If steps 6 and 7 occur in parallel, the target returns an LPP Error for step 6 and the server continues from step 7.
- 8. The server returns an acknowledgment for the message in step 7 and discards the message if this was already received just before step 5. If the server had aborted the transfer (e.g. due to a long timeout period in step 5), it instead returns an LPP Error message to the target and the remaining steps are omitted.
- 9. The target transfers segments i+1 to n-1 to the server as in step 4.
- 10. This step is the same as step 7 for Figure 9 except that the target includes the session ID S and the segment number n.
- 11. The server acknowledges the message in step 10.

5.3 LPPe Mode

According to 3GPP TS 36.355 [LPP], LPP is always used between a target device and a server and supports three types of procedures each with a specific directionality. Thus, capabilities may only be requested by a server from a target and are only sent from the target to the server; assistance data may only be requested by a target from a server and is only sent from a server to a target; and location information may only be requested by a server from a target and is only sent from a target to a server. These limitations are compatible with a control plane solution between a network server and wireless terminal device but become restrictive for a user plane solution between arbitrary end points. In order to retain compliance to the procedures in [LPP] but enable wider flexibility among LPPe supporting endpoints, a mode is introduced that qualifies how a particular LPP/LPPe procedure is being used. In this version of LPPe, the following modes are supported.

Mode	Description	Applicable LPP Procedures
Normal (default)	The server and target roles are as defined in the LPP transaction ID	All
Reversed	The server and target roles are temporarily reversed in the LPP transaction. Thus, the real server indicates it is the target in the LPP transaction ID and the real target indicates it is the server. Normal LPP rules are then followed concerning the directionality of transactions – e.g. the real server may send an LPP Provide Capabilities to the real target because at an LPPe level the real server appears to be the target for which such a transfer is allowed.	Solicited and Unsolicited Provide Capabilities. Solicited and Unsolicited Provide Location Information

Table 2: LPPe Modes

In this version of LPPe, the reversed mode is applicable to a solicited or unsolicited provision of capabilities from a real

2011 Open Mobile Alliance Ltd. All Rights Reserved.
Used with the permission of the Open Mobile Alliance Ltd. under the terms as stated in this document.

[OMA-Template-Spec-20100101-I]

server to a real target and to a solicited or unsolicited provision of location information from a real server to a real target. In the first case, the capabilities being requested or provided are those of the server to support the corresponding capabilities in the target (e.g. if the real server indicates a capability C, it means the target can make use of C if the target supports C). In the second case, the location being requested or provided is that of the real target device. Since in LPP and LPPe, the Request and Provide Location Information messages can indicate measurements as well as a location estimate, some restrictions are needed for reversed mode usage as shown in Table 3 and Table 4.

LPP/LPPe Parameter Type	Parameter(s)	Restrictions
LPP Position Method Parameters (A-GNSS, OTDOA, ECID)	All	Not Allowed
LPP Common Parameters	Location Information Type	Shall indicate "Location Estimate Required"
	QoS	Allowed (if not included server may assume any QoS unless high accuracy AGNSS is requested)
	Location Coordinate Types	Allowed
	Velocity Types	Allowed
	All other parameters	Not Allowed
LPPe Position Method Parameters	AGNSS: High Accuracy Method Requested (Boolean set to TRUE)	Allowed
	All other parameters	Not Allowed
LPPe Common Parameters	All	Not Allowed

Table 3: Restriction on use of an LPP/LPPe Request Location Information in Reversed Mode

LPP/LPPe Parameter Type	Parameter(s)	Restrictions
LPP Position Method Parameters (A-GNSS, OTDOA, ECID)	All	Not Allowed
LPP Common Parameters	Location Estimate	Allowed
	Velocity Estimate	Allowed
	Location Error	Allowed
	All other parameters	Not Allowed
LPPe Position Method Parameters	All	Not Allowed
LPPe Common Parameters	High Accuracy Location Estimate	Allowed
	High Accuracy Velocity Estimate	Allowed
	All other parameters	Not Allowed

Table 4: Restriction on use of an LPP/LPPe Provide Location Information in Reversed Mode

An endpoint may only use the Reversed mode when it is known that the other end also supports LPPe. This is to avoid LPP errors for an endpoint receiver that supports LPP but not LPPe.

6. Information Element Abstract Syntax Definition

6.1 General

The contents of each LPPe payload and message extensions are specified in Chapters 6.2 and 6.3, respectively, using ASN.1 to specify the syntax and using tables, when needed, to provide information on the fields and parameters in the message. The information elements carried within the message extensions are specified as type definitions in Chapters 6.4 and 0.

When necessary, appendices are used to provide further information, such as formulae, on the usage of the data content.

LPPe re-uses as far as possible the data definitions from [LPP] in order to avoid duplication.

The ASN.1 in this section uses the same format and coding conventions as described in [LPP].

6.2 LPPe Message Extension

6.2.1 LPP data type imports

LPPe uses as far as possible the data definitions from the [LPP] in order to avoid duplication. This ASN.1 snippet defines the imports from [LPP].

```
-- ASN1START

OMA-LPPE DEFINITIONS AUTOMATIC TAGS ::=
BEGIN

IMPORTS GNSS-ID, GNSS-SignalID, GNSS-SignalIDs, GNSS-SystemTime, SV-ID,
ECID-SignalMeasurementInformation, CellGlobalIdGERAN, CellGlobalIdEUTRA-AndUTRA,
OTDOA-ReferenceCellInfo, OTDOA-NeighbourCellInfoElement, maxFreqLayers, ARFCN-ValueEUTRA,
Ellipsoid-Point, EllipsoidPointWithAltitude, EllipsoidPointWithAltitudeAndUncertaintyEllipsoid,
NetworkTime, GNSS-ID-Bitmap, ARFCN-ValueUTRA FROM LPP-PDU-Definitions;
-- ASN1STOP
```

6.2.2 Message extension definitions

The IE *OMA-LPPe-MessageExtension* carries version information and the actual data carried in the extension. A single *OMA-LPPe-MessageExtension* carries one extension message and all the LPPe information associated with that type.

2011 Open Mobile Alliance Ltd. All Rights Reserved.
Used with the permission of the Open Mobile Alliance Ltd. under the terms as stated in this document.

```
minorVersion
                        INTEGER (0..255)
OMA-LPPe-LPPeMode ::= ENUMERATED {
   normal,
    reversed.
OMA-LPPe-MessageExtensionBody ::= CHOICE {
        requestCapabilities
                                    OMA-LPPe-RequestCapabilities,
                                    --Shall only be used in the EPDU in LPP RequestCapabilities
       provideCapabilities
                                    OMA-LPPe-ProvideCapabilities,
                                    --Shall only be used in the EPDU in LPP ProvideCapabilities
        requestAssistanceData
                                    OMA-LPPe-RequestAssistanceData,
                                    --Shall only be used in the EPDU in LPP RequestAssistanceData
        provideAssistanceData
                                    OMA-LPPe-ProvideAssistanceData,
                                     --Shall only be used in the EPDU in LPP ProvideAssistanceData
        requestLocationInformation OMA-LPPe-RequestLocationInformation,
                                     -Shall only be used in the EPDU in LPP RequestLocationInformation
        provideLocationInformation OMA-LPPe-ProvideLocationInformation,
                                     --Shall only be used in the EPDU in LPP ProvideLocationInformation
        error
                                    OMA-LPPe-Error, --Shall only be used in the EPDU in LPP Error
                                    OMA-LPPe-Abort, --Shall only be used in the EPDU in LPP Abort
        abort
-- ASN1STOP
```

LPPe-Message Extension field descriptions

lppeCompatibilityLevel

This field provides the compatibility level of the OMA LPP Extensions Release. The compatibility level in this version of LPPe is zero.

majorVersion

This field provides the major version of the OMA LPP Extensions Release, i.e. in the version notation x.y the major version is x. The major version in this version of LPPe is one.

minorVersion

This field provides the minor version of the OMA LPP Extensions Release, i.e. in the version notation x.y the minor version is y The minor version in this version of LPPe is zero..

lppeMode

This field qualifies the server and target roles defined in the LPP transaction ID.

6.3 Message extension IEs

The present chapter details the message extensions provided by LPPe for the 3GPP-defined LPP.

6.3.1 Request Capabilities

The *OMA-LPPe-RequestCapabilities* message extension requests capability information on LPPe-defined assistance data and individual positioning methods.

```
-- ASN1START
OMA-LPPe-RequestCapabilities ::= SEQUENCE {
   commonIEsRequestCapabilities
                                           OMA-LPPe-CommonIEsRequestCapabilities
                                                                                   OPTIONAL,
   agnss-RequestCapabilities
                                           OMA-LPPe-AGNSS-RequestCapabilities
                                                                                   OPTIONAL,
   otdoa-RequestCapabilities
                                           OMA-LPPe-OTDOA-RequestCapabilities
                                                                                   OPTIONAL.
   eotd-RequestCapabilities
                                           OMA-LPPe-EOTD-RequestCapabilities
                                                                                   OPTIONAL,
   otdoa-utra-RequestCapabilities
                                           OMA-LPPe-OTDOA-UTRA-RequestCapabilities OPTIONAL,
    ecid-lte-RequestCapabilities
                                           OMA-LPPe-ECID-LTE-RequestCapabilities
   ecid-gsm-RequestCapabilities
                                           OMA-LPPe-ECID-GSM-RequestCapabilities
                                                                                   OPTIONAL,
   ecid-utra-RequestCapabilities
                                           OMA-LPPe-ECID-UTRA-RequestCapabilities OPTIONAL,
```

6.3.2 Provide Capabilities

The *OMA-LPPe-ProvideCapabilities* message extension provides capability information on LPPe-defined assistance data and individual positioning methods.

```
-- ASN1START
OMA-LPPe-ProvideCapabilities::= SEQUENCE {
   commonIEsProvideCapabilities
                                           OMA-LPPe-CommonIEsProvideCapabilities
                                                                                       OPTIONAL,
   agnss-ProvideCapabilities
                                           OMA-LPPe-AGNSS-ProvideCapabilities
                                                                                       OPTIONAL,
   otdoa-ProvideCapabilities
                                           OMA-LPPe-OTDOA-ProvideCapabilities
                                                                                      OPTIONAL,
   eotd-ProvideCapabilities
                                           OMA-LPPe-EOTD-ProvideCapabilities
                                                                                      OPTIONAL,
   otdoa-utra-ProvideCapabilities
                                           OMA-LPPe-OTDOA-UTRA-ProvideCapabilities
                                                                                      OPTIONAL,
   ecid-lte-ProvideCapabilities
                                          OMA-LPPe-ECID-LTE-ProvideCapabilities
                                                                                      OPTIONAL,
                                           OMA-LPPe-ECID-GSM-ProvideCapabilities
   ecid-gsm-ProvideCapabilities
                                                                                       OPTIONAL,
   ecid-utra-ProvideCapabilities
                                         OMA-LPPe-ECID-UTRA-ProvideCapabilities
                                                                                      OPTIONAL,
   wlan-ap-ProvideCapabilities
                                           OMA-LPPe-WLAN-AP-ProvideCapabilities
                                                                                      OPTIONAL,
   ecid-wimax-ProvideCapabilities
                                          OMA-LPPe-ECID-WiMax-ProvideCapabilities
                                                                                      OPTIONAL,
   sensor-ProvideCapabilities
                                          OMA-LPPe-Sensor-ProvideCapabilities
                                                                                      OPTIONAL,
   srn-ProvideCapabilities
                                           OMA-LPPe-SRN-ProvideCapabilities
                                                                                      OPTIONAL,
-- ASN1STOP
```

6.3.3 Request Assistance Data

The OMA-LPPe-RequestAssistanceData message extension requests assistance data for the individual positioning methods.

```
-- ASN1START
OMA-LPPe-RequestAssistanceData ::= SEQUENCE {
   commonIEsRequestAssistanceData
                                           OMA-LPPe-CommonIEsRequestAssistanceData
                                                                                       OPTIONAL,
                                           OMA-LPPe-AGNSS-RequestAssistanceData
   agnss-RequestAssistanceData
                                                                                      OPTIONAL,
   otdoa-RequestAssistanceData
                                           OMA-LPPe-OTDOA-RequestAssistanceData
                                                                                      OPTIONAL.
                                                                                      OPTIONAL,
   eotd-RequestAssistanceData
                                           OMA-LPPe-EOTD-RequestAssistanceData
   otdoa-utra-RequestAssistanceData
                                          OMA-LPPe-OTDOA-UTRA-RequestAssistanceData OPTIONAL,
                                           OMA-LPPe-ECID-LTE-RequestAssistanceData
   ecid-lte-RequestAssistanceData
                                                                                       OPTIONAL,
   ecid-gsm-RequestAssistanceData
                                          OMA-LPPe-ECID-GSM-RequestAssistanceData
                                                                                      OPTIONAL,
   ecid-utra-RequestAssistanceData
                                          OMA-LPPe-ECID-UTRA-RequestAssistanceData
                                                                                      OPTIONAL,
                                          OMA-LPPe-WLAN-AP-RequestAssistanceData
   wlan-ap-RequestAssistanceData
                                                                                      OPTIONAL,
                                           OMA-LPPe-Sensor-RequestAssistanceData
   sensor-RequestAssistanceData
                                                                                      OPTIONAL,
   {\tt srn-RequestAssistanceData}
                                           OMA-LPPe-SRN-RequestAssistanceData
                                                                                      OPTIONAL,
-- ASN1STOP
```

6.3.4 Provide Assistance Data

The OMA-LPPe-ProvideAssistanceData message extension provides assistance data for the individual positioning methods.

2011 Open Mobile Alliance Ltd. All Rights Reserved.
Used with the permission of the Open Mobile Alliance Ltd. under the terms as stated in this document.

[OMA-Template-Spec-20100101-I]

```
agnss-ProvideAssistanceData
                                            OMA-LPPe-AGNSS-ProvideAssistanceData
                                                                                         OPTIONAL,
                                            OMA-LPPe-OTDOA-ProvideAssistanceData
                                                                                         OPTIONAL,
   otdoa-ProvideAssistanceData
                                                                                         OPTIONAL,
    eotd-ProvideAssistanceData
                                            OMA-LPPe-EOTD-ProvideAssistanceData
    otdoa-utra-ProvideAssistanceData
                                            OMA-LPPe-OTDOA-UTRA-ProvideAssistanceData
                                                                                         OPTIONAL,
    ecid-lte-ProvideAssistanceData
                                            OMA-LPPe-ECID-LTE-ProvideAssistanceData
                                                                                         OPTIONAL,
   ecid-gsm-ProvideAssistanceData
                                            OMA-LPPe-ECID-GSM-ProvideAssistanceData
                                                                                         OPTIONAL,
   ecid-utra-ProvideAssistanceData
                                            OMA-LPPe-ECID-UTRA-ProvideAssistanceData
                                                                                         OPTIONAL,
   wlan-ap-ProvideAssistanceData
                                            OMA-LPPe-WLAN-AP-ProvideAssistanceData
                                                                                         OPTIONAL,
    sensor-ProvideAssistanceData
                                            OMA-LPPe-Sensor-ProvideAssistanceData
                                                                                         OPTIONAL,
    srn-ProvideAssistanceData
                                            OMA-LPPe-SRN-ProvideAssistanceData
                                                                                         OPTIONAL,
-- ASN1STOP
```

6.3.5 Request Location Information

The OMA-LPPe-RequestLocationInformation requests position estimates and measurements.

```
-- ASN1START
OMA-LPPe-RequestLocationInformation ::= SEOUENCE {
    commonIEsRequestLocationInformation
                                             OMA-LPPe-CommonIEsRequestLocationInformation
                                                                                              OPTIONAL,
    agnss-RequestLocationInformation
                                             OMA-LPPe-AGNSS-RequestLocationInformation
                                                                                              OPTIONAL,
    otdoa-RequestLocationInformation
                                             OMA-LPPe-OTDOA-RequestLocationInformation
                                                                                              OPTIONAL,
    eotd-RequestLocationInformation
                                             OMA-LPPe-EOTD-RequestLocationInformation
                                                                                              OPTIONAL,
    otdoa-utra-RequestLocationInformation
                                             OMA-LPPe-OTDOA-UTRA-RequestLocationInformation
                                                                                              OPTIONAL,
    ecid-lte-RequestLocationInformation
                                             OMA-LPPe-ECID-LTE-RequestLocationInformation
                                                                                              OPTIONAL,
    ecid-gsm-RequestLocationInformation
                                             OMA-LPPe-ECID-GSM-RequestLocationInformation
                                                                                              OPTIONAL,
    ecid-utra-RequestLocationInformation
                                             OMA-LPPe-ECID-UTRA-RequestLocationInformation
                                                                                              OPTIONAL,
                                             OMA-LPPe-WLAN-AP-RequestLocationInformation
    wlan-ap-RequestLocationInformation
                                                                                              OPTIONAL,
                                             OMA-LPPe-ECID-WiMax-RequestLocationInformation OPTIONAL,
    ecid-wimax-RequestLocationInformation
    sensor-RequestLocationInformation
                                             OMA-LPPe-Sensor-RequestLocationInformation
                                                                                              OPTIONAL,
    \verb|srn-RequestLocationInformation||
                                             {\tt OMA-LPPe-SRN-RequestLocationInformation}
                                                                                              OPTIONAL.
-- ASN1STOP
```

6.3.6 Provide Location Information

The OMA-LPPe-ProvideLocationInformation provides position estimates and measurements.

```
-- ASN1START
OMA-LPPe-ProvideLocationInformation ::= SEQUENCE {
    commonIEsProvideLocationInformation
                                            OMA-LPPe-CommonIEsProvideLocationInformation
                                                                                             OPTIONAL,
                                            OMA-LPPe-AGNSS-ProvideLocationInformation
    agnss-ProvideLocationInformation
                                                                                             OPTIONAL,
    otdoa-ProvideLocationInformation
                                            OMA-LPPe-OTDOA-ProvideLocationInformation
                                                                                             OPTIONAL,
                                                                                             OPTIONAL,
    eotd-ProvideLocationInformation
                                            OMA-LPPe-EOTD-ProvideLocationInformation
    otdoa-utra-ProvideLocationInformation
                                            OMA-LPPe-OTDOA-UTRA-ProvideLocationInformation
                                                                                             OPTIONAL,
                                            OMA-LPPe-ECID-LTE-ProvideLocationInformation
    ecid-lte-ProvideLocationInformation
                                                                                             OPTIONAL,
    ecid-gsm-ProvideLocationInformation
                                            {\tt OMA-LPPe-ECID-GSM-ProvideLocationInformation}
                                                                                             OPTIONAL,
                                            OMA-LPPe-ECID-UTRA-ProvideLocationInformation
    ecid-utra-ProvideLocationInformation
                                                                                             OPTIONAL,
    wlan-ap-ProvideLocationInformastion
                                            OMA-LPPe-WLAN-AP-ProvideLocationInformation
                                                                                             OPTIONAL.
    ecid-wimax-ProvideLocationInformastion OMA-LPPe-ECID-WiMax-ProvideLocationInformation OPTIONAL,
    sensor-ProvideLocationInformation
                                            OMA-LPPe-Sensor-ProvideLocationInformation
                                                                                             OPTIONAL,
    srn-ProvideLocationInformation
                                            OMA-LPPe-SRN-ProvideLocationInformation
                                                                                             OPTIONAL,
-- ASN1STOP
```

6.3.7 Abort

The OMA-LPPe-Abort carries a request to abort the on-going LPPe procedure.

6.3.8 Error

The OMA-LPPe-Error carries information regarding the error in the received LPPe message.

6.4 LPPe common IEs

The present chapter defines common IEs that are applicable to more than one LPP positioning methods.

6.4.1 LPPe Common low level IEs

- OMA-LPPe-AssistanceContainer-DataSerialNumber

The OMA-LPPe-AssistanceContainer-DataSerialNumber is used to identify the version of the vendor-/operator-specific assistance data.

OMA-LPPe-AssistanceContainerID

The OMA-LPPe-AssistanceContainerID is used to identify vendor-/operator-specific assistance data.

```
-- ASN1START

OMA-LPPe-AssistanceContainerID ::= SEQUENCE {
  containerID INTEGER (0..65535),
```

2011 Open Mobile Alliance Ltd. All Rights Reserved.
Used with the permission of the Open Mobile Alliance Ltd. under the terms as stated in this document.

```
-- ASN1STOP
```

OMA-LPPe-AssistanceContainerProvideList

The OMA-LPPe-AssistanceContainerProvideList is a black-box data container meant for carrying vendor-operator-specific assistance data.

```
-- ASN1START
OMA-LPPe-AssistanceContainerProvideList ::= SEQUENCE (SIZE(1.. maxAssistanceContainerList)) OF
                                                                     OMA-LPPe-AssistanceContainerProvide
maxAssistanceContainerList ::= 16
{\tt OMA-LPPe-AssistanceContainerProvide} ::= {\tt SEQUENCE} \quad \{
   dataIdentifier
                           OMA-LPPe-VendorOrOperatorAssistanceDataIdentifier,
   checkOrUpdateOrError
                            ENUMERATED {
                                targetHasLatestData,
                                targetDataNotLatest,
                                targetDataNotLatestButServerCannotProvideLatestData,
                                targetHasValidData,
                                targetDataInvalidButServerCannotProvideValidData,\\
                                serverHasRequestedDataButUnableToProvideTemporarily,
                                serverDoesNotHaveRequestedData,
                                serverDoesNotRecognizeRequestedData,
                                undefined,
                                                                OPTIONAL,
                                                                              --Cond CheckorUpdate
                            CHOICE
   dataResult
                                        {
                                simulationResult INTEGER(0..5000),
                                data
                                                    OMA-LPPe-AssistanceContainerData,
                                 } OPTIONAL,
                            OMA-LPPe-AssistanceContainerProvideError OPTIONAL,
   errorCode
OMA-LPPe-AssistanceContainerData ::= SEQUENCE {
   dataSerialNumber OMA-LPPe-AssistanceContainer-DataSerialNumber
                                                                                    OPTIONAL,
    data
                            OCTET STRING,
                           OMA-LPPe-ValidityPeriod
    validityPeriod
                                                            OPTIONAL,
   validityArea
                           OMA-LPPe-ValidityArea
                                                            OPTIONAL,
OMA-LPPe-AssistanceContainerProvideError ::= SEQUENCE {
                 ENUMERATED { assistanceContainerUnknownDataIdentifier,
                                 assistanceContainerUnknownDataSerialNumber,
                                 assistance {\tt ContainerDataTemporarily Unavailable,}
                                 assistanceContainerDataNoLongerSupported,
                                 assistanceContainerVendorOrOperatorNotSupported,
                                ... } OPTIONAL,
-- ASN1STOP
```

Conditional presence	Explanation
CheckOrUpdate	The field is mandatory present if the target requested <i>CheckOrUpdate</i> , otherwise it is not
	present.

OMA-LPPe-AssistanceContainerProvideList field descriptions	
lata I dentifier	
This field identifies the data being provided.	

2011 Open Alliance Mobile Ltd. ΔΙΙ Rights Reserved. [OMA-Template-Spec-20100101-I]

OMA-LPPe-AssistanceContainerProvideList field descriptions

checkOrUpdateOrError

This field is used to carry the result of comparison between the *dataSerialNumber* of the target's data and of the server's data

In case updated data shall be provided to the target, the field shall be set either to "targetDataNotLatest" or "targetDataInvalid" depending upon the request parameters.

data Result

This field carries either the size of data (in simulated case) or the actual data (in data-request case).

In case of simulated case, the approximate size of the payload rounded upwards is returned. The scale factor is 1024 OCTETS. Thus in case the payload size is x octets, the number to be returned is ceil(x/1024). A value 5000 means >= 5 120 000 OCTETS.

In case simulation was requested together with Check-Or-Update, the 'simulationResult' parameter is used to carry information on the payload size in case the check-or-update request would be fulfilled. Thus, for instance in case the target has the latest data, then the checkOrUpdate field indicates 'targetHasLatestData' and the payload size is 0 octets. On the other hand, for example, in case the target data is invalid, the checkOrUpdate field indicates 'targetDataInvalid' and the 'simulationResult' indicates the would-be payload size.

In a special case that the target requests for updated data and the target data is not the latest, but the server only knows that the latest does have data not the but not it, the server 'targetDataNotLatestButServerCannotProvideLatestData' in checkOrUpdate field and does not provide dataResult. Similarly, in case the target requests for updated data in case the target data is invalid, but the server only knows the data is invalid shall does have valid data, indicate but not the server in checkOrUpdate field and does not provide 'targetDataInvalidButServerCannotProvideValidData' dataResult.

dataSerialNumber

This field is used to indicate the version of the assistance data. When the server updates the assistance data, it labels the data with a new serial number. The combination of *OMA-LPPe-VendorOrOperatorID* , *dataIdentifier* and *dataSerialNumber* should uniquely and precisely identify the assistance data.

data

This field contains the actual data.

validityPeriod

This field is used to indicate when (in time) the assistance data is valid.

validityArea

This field is used to indicate the geographical area where the assistance data is valid. If this field is missing, the validity area is either self-evident from the data (e.g. a local map) or the data is global.

OMA-LPPe-AssistanceContainerRequestList

The OMA-LPPe-AssistanceContainerRequestList is used by the target to request for vendor-/operator-specific assistance data

2011 Open Mobile Alliance Ltd. All Rights Reserved.
Used with the permission of the Open Mobile Alliance Ltd. under the terms as stated in this document.

```
validityTimeRequest
                                   OMA-LPPe-ValidityPeriod
                                                                                    OPTIONAL.
                                   OCTET STRING
                                                                                    OPTIONAL.
   proprietaryRequestParameters
OMA-LPPe-AssistanceContainerCheckOrUpdateReq ::= SEQUENCE {
   dataSerialNumber OMA-LPPe-AssistanceContainer-DataSerialNumber,
                       ENUMERATED {returnLatestIfCurrentNotLatest,
    checkLatest
                                    returnUpdateOnlyIfCurrentInvalid,
                                     ... },
-- ASN1STOP
```

OMA-LPPe-AssistanceContainerRequestList field descriptions

dataIdentifier

This field identifies the data being requested.

simulatedReq

This field is used for indicating if the target only requests information of the approximate size of the generic assistance data instead of requesting the actual data set. TRUE means request for data size and FALSE means request for the actual

checkOrUpdateReq

This field can be used to request comparison of the dataSerialNumber of the target's current data with the dataSerialNumber of the server's data.

validityTimeRequest

This field can be used for requesting the desired validity period for the data. This field may only be included for assistance data that has limited validity (e.g. shall not be included for a map data request).

proprietaryRequestParameters

This field can be used to carry non-standardized extensions to the request parameters. These are vendor/operator-specific and are associated with the dataIdentifier.

This field is used to indicate the version of the assistance data. When the server updates the assistance data, it labels the data with a new serial number. The combination of OMA-LPPe-VendorOrOperatorID, dataIdentifier and dataSerialNumber should uniquely and precisely identify the assistance data.

This field can be used to indicate action when comparing the data version of the target's current data with the server's data. The target can choose the option ReturnLatestlfCurrentNotLatest to indicate that if there is more recent data available than that of the target's, that latest data shall be returned. On the other hand, option ReturnUpdateOnlyIfCurrentInvalid indicates that if the target's data is still valid, no update should be returned, even if the server would have a new issue of the data.

OMA-LPPe-CellLocalIdGERAN

The IE OMA-LPPe-CellLocalIdGERAN specifies the local identity of a cell in GERAN.

```
-- ASN1START
OMA-LPPe-CellLocalIdGERAN ::= SEQUENCE {
   locationAreaCode BIT STRING (SIZE (16)),
                          BIT STRING (SIZE (16)),
   cellIdentity
-- ASN1STOP
```

2011 Mobile Alliance ΔΙΙ Open I td Rights Reserved. [OMA-Template-Spec-20100101-I]

OMA-LPPe-CellLocalIdGERAN field descriptions

locationAreaCode

This field is a fixed length code identifying the location area within a PLMN.

cellIdentity

This field specifies the cell identifier which is unique within the context of the GERAN location area.

OMA-LPPe-CellNonUniqueldGERAN

The IE OMA-LPPe-CellNonUniqueIdGERAN specifies a non-unique Cell Identifier for GERAN.

OMA-LPPe-CellNonUniqueIdGERAN field descriptions

bsic

This field identifies the Base Station Identity Code of the cell.

bcch

This field identifies the Absolute Radio Frequency Channel Number (ARFCN) for the Broadcast Control Channel of the cell.

- OMA-LPPe-CharArray

The IE OMA-LPPe-CharArray is used to specify a character array.

```
-- ASN1START

OMA-LPPe-CharArray ::= VisibleString(FROM ("a".."z" | "A".."Z" | "0".."9" | ".-"))(SIZE (1..31))

-- ASN1STOP
```

OMA-LPPe-CharArray IE field descriptions

charArray

This type defines a character array.

OMA-LPPe-CivicLocation

The IE OMA-LPPe-CivicLocation provides a civic location based on [RFC4776].

2011 Open Mobile Alliance Ltd. All Rights Reserved.
Used with the permission of the Open Mobile Alliance Ltd. under the terms as stated in this document.

OMA-LPPe-CivicLocation field descriptions

countryCode

This parameter provides the two-letter ISO 3166 country code in capital ASCII letters, e.g., DE or US.

caTvpe

This field defines the civic address type. Values 0 to 255 are defined in [RFC4776], and values greater than 255 are OMA defined civic address types.

caValue

This field defines the civic address value, as described in [RFC4776]. As defined in [RFC4776], this shall be encoded as UTF-8 and may employ mixed case.

– OMA-LPPe-Duration

The OMA-LPPe-Duration is used to provide information on / request the duration.

OMA-LPPe-Duration field descriptions

duration

The scale factor is 15 min. Range [15, 945 min], i.e. upto 16 hours.

durationLSB

Finer granularity duration.

The scale factor is 10 seconds. Range [10, 890] seconds.

OMA-LPPe-FixedAccessTypes

The IE *OMA-LPPe-FixedAccessTypes* provides a list of fixed access types.

```
-- ASN1START

OMA-LPPe-FixedAccessTypes ::= BIT STRING { cable (0), dsl (1), lan (2), pstn (3), other (4) } (SIZE(1..16))
```

OMA-LPPe-FixedAccessTypes field descriptions

OMA-LPPe-FixedAccessTypes

This field provides a list of one or more fixed access types. A type is present if the associated bit is set one and absent if set to zero.

OMA-LPPe-HighAccuracy3Dposition

The OMA-LPPe-HighAccuracy3Dposition provides the IE to carry high accuracy 3D position information.

```
-- ASN1START
{\tt OMA-LPPe-HighAccuracy3Dposition} ::= {\tt SEQUENCE} \ \{
                             INTEGER (-2147483648..2147483647),
    latitude
    longitude
                            INTEGER (-2147483648..2147483647),
                             INTEGER (0..255)
                                                                   OPTIONAL,
                                                                               --Cond NoEllipse
    uncertainty-semimajor INTEGER (0..255)
                                                                   OPTIONAL,
                                                                               --Cond NoCEP
    uncertainty-semiminor
                            INTEGER (0..255)
                                                                   OPTIONAL,
                                                                               --Cond NoCEP
                                                                   OPTIONAL,
                                                                               --Cond NoCEP
    offset-angle
                             INTEGER (0..179)
    confidenceHorizontal
                                                                   OPTIONAL.
                            INTEGER (0..99)
    altitude
                             INTEGER (-64000..1280000),
    uncertainty-altitude
                           INTEGER (0..255),
    confidenceVertical
                             INTEGER (0..99)
                                                                   OPTIONAL,
-- ASN1STOP
```

Conditional presence	Explanation
NoEllipse	The field is mandatory present, if no uncertainty ellipse is present.
	The field shall not be present, if uncertainty ellipse present.
NoCEP	The field is mandatory present, if no CEP is present.
	The field shall not be present, if CEP present.

OMA-LPPe-HighAccuracy3Dposition field descriptions

latitude

Latitude based on WGS84 [GPS-ICD-200D] datum. The relation between the latitude X in range [-90°, 90°] and the coded number N is

$$N = floor(\frac{X}{90^{\circ}}2^{31}),$$

where value $N=2^{31}$ is coded as $N=2^{31}-1$. Resolution 4.7 mm.

longitude

Longitude based on WGS84 [GPS-ICD-200D] datum. The relation between the longitude X in range [-180°, 180°) and the coded number N is

$$N = floor(\frac{X}{180^{\circ}}2^{31}).$$

Worst-case resolution (at the Equator) 9.3 mm.

OMA-LPPe-HighAccuracy3Dposition field descriptions

cep

Horizontal uncertainty expressed as Circular Error Probable expressed as the coded number N. The relation between the CEP and the coded number is given by

$$CEP = 0.3*((1+0.02)^{N}-1)$$
 meters,

Range [0, 45.6] meters. The following table shows exemplary mappings from the coded number N to the component:

N	component-value, m
0	0
1	0.006
2	0.121
•••	
100	1.8734
•••	
200	15.4455
254	45.5738

uncertainty-semimajor

The semi-major axis of the horizontal uncertainty ellipse expressed as the coded number N. The relation between the semi-major axis and the coded number is given by

semi-major axis = $0.3*((1+0.02)^{N}-1)$ meters,

Range [0, 45.6) meters.

uncertainty-semiminor

The semi-minor axis of the horizontal uncertainty ellipse expressed as the coded number N. The relation between the semi-minor axis and the coded number is given by

semi-minor axis = $0.3*((1+0.02)^{N}-1)$ meters,

Range [0, 45.6) meters.

offset-angle

The angle of semi-major axis measured clockwise with respect to True North in steps of 1 degree.

confidenceHorizontal

This field specifies the horizontal confidence percentage associated with the CEP or Uncertainty Ellipse depending upon which is included.

In case horizontal confidence is not included, the confidence is either 68% (in case of CEP) or 39% (in case of ellipse). Note that in case the ellipse represents Gaussian 2D error distribution, 39% corresponds to 1σ confidence.

Confidence is encoded as a truncated percentage. An encoded value of 0 therefore represents a confidence C where 0% <= C < 1% percent. An encoded value of 1 represents a confidence C where 1% <= C < 2%, and so on. An encoded value of 99 represents a confidence C where 99% <= C < 100%.

altitude

Altitude with respect to WGS84 [GPS-ICD-200D] ellipsoid.

Scale factor 2⁻⁷ meters. Range [-500, 10000] meters,

uncertainty-altitude

The altitude uncertainty expressed as the coded number N. The relation between the altitude uncertainty and the coded number is given by

uncertainty= $0.3*((1+0.02)^{N}-1)$ meters,

Range [0, 45.6) meters.

OMA-LPPe-HighAccuracy3Dposition field descriptions

confidenceVertical

This field specifies the confidence percentage associated with the altitude uncertainty. In case vertical confidence is not included, the confidence is 68% corresponding to 1σ value in case of 1D Gaussian error distribution.

Confidence is encoded as a truncated percentage. An encoded value of 0 therefore represents a confidence C where 0% < C < 1% percent. An encoded value of 1 represents a confidence C where 1% < C < 2%, and so on. An encoded value of 99 represents a confidence C where 99% < C < 100%.

OMA-LPPe-HighAccuracy3Dvelocity

The OMA-LPPe-HighAccuracy3Dvelocity provides the IE to carry high accuracy 3D velocity information.

```
-- ASN1START
OMA-LPPe-HighAccuracy3Dvelocity ::= SEQUENCE {
    enu-origin
                                  {\tt OMA-LPPe-HighAccuracy3Dposition}
                                                                        OPTIONAL,
    east-component
                                 INTEGER (0..511),
    negative-sign-east
                                 NULL
                                                                        OPTIONAL,
                                                                                     --Cond West
    north-component
                                  INTEGER(0..511),
                                                                        OPTIONAL,
    negative-sign-north
                                                                                     --Cond South
                                  INTEGER (0..511),
    up-component
    negative-sign-up
                                                                        OPTIONAL,
                                                                                     --Cond Down
                                 NULL
                                                                        OPTIONAL,
                                 INTEGER (0..255)
    сер
                                                                                    --Cond NoEllipse
                                                                        OPTIONAL,
                                                                                    --Cond NoCEP,
    uncertainty-semimajor uncertainty-semiminor
                                 INTEGER (0..255)
                                 INTEGER (0..255)
                                                                        OPTIONAL,
                                                                                    --Cond NoCEP,
    offset-angle
                                  INTEGER (0..179)
                                                                        OPTIONAL,
                                                                                     --Cond NoCEP,
    confidenceHorizontal
                                 INTEGER (0..99)
                                                                        OPTIONAL,
                                  INTEGER (0..255),
    uncertainty-up-component
    confidenceUp
                                 INTEGER (0..99)
                                                                        OPTIONAL.
  ASN1STOP
```

Conditional presence	Explanation
West	The field is mandatory present, if the speed component is towards West.
South	The field is mandatory present, if the speed component is towards South.
Down	The field is mandatory present, if the speed component is down.
NoEllipse	The field is mandatory present, if no uncertainty ellipse is present.
	The field shall not be present, if uncertainty ellipse present.
NoCEP	The field is mandatory present, if no CEP is present.
	The field shall not be present, if CEP present.

OMA-LPPe-HighAccuracy3Dvelocity field descriptions enu-origin Origin of the east-north-up coordinate system, in which the velocity is represented.

OMA-LPPe-HighAccuracy3Dvelocity field descriptions

east-component

Eastward-speed expressed as the coded number N. The relation between the component and the coded number is given by component = $0.04*((1+0.016)^{N}-1) \text{ m/s}$,

Range [0, 133.24) m/s. The following table shows exemplary mappings from the coded number N to the speed component:

N	component-value, m/s
0	0
1	0.00064
2	0.0013
•••	
100	0.1556
•••	
200	0.9168
•••	
300	4.6392
••••	
400	22.8446
500	111.8816
•••	
509	129.0692
510	131.1350
511	133.2338

north-component

Northward-speed expressed as the coded number N. The relation between the component and the coded number is given by

component = $0.04*((1+0.016)^{N}-1)$ m/s,

Range [0, 133.24) m/s.

up-component

Upward-speed expressed as the coded number N. The relation between the component and the coded number is given by component = $0.04*((1+0.016)^{N}-1) \text{ m/s},$

Range [0, 133.24) m/s.

cen

Uncertainty of the horizontal speed expressed as Circular Error Probable expressed as the coded number N. The relation between the CEP and the coded number is given by

 $CEP = 0.02*((1+0.025)^{N}-1) \text{ m/s},$

Range [0, 10.84) m/s.

uncertainty-semimajor

The semi-major axis of the horizontal speed uncertainty ellipse expressed as the coded number N. The relation between the semi-major axis and the coded number is given by

semi-major axis =0.02*($(1+0.025)^{N}-1$) m/s,

Range [0, 10.84) m/s.

uncertainty-semiminor

The semi-minor axis of the horizontal speed uncertainty ellipse expressed as the coded number N. The relation between the semi-minor axis and the coded number is given by

semi-minor axis =0.02*($(1+0.025)^{N}-1$) m/s,

Range [0, 10.84) m/s.

OMA-LPPe-HighAccuracy3Dvelocity field descriptions

offset-angle

The clock-wise angle of the semi-major axis with respect to True North in steps of 1 degree.

confidenceHorizontal

This field specifies the horizontal confidence percentage associated with the speed CEP or Velocity Uncertainty Ellipse depending upon which is included.

In case horizontal confidence is not included, the confidence is either 68% (in case of CEP) or 39% (in case of ellipse). Note that in case the ellipse represents Gaussian 2D error distribution, 39% corresponds to 1σ confidence.

Confidence is encoded as a truncated percentage. An encoded value of 0 therefore represents a confidence C where 0% <=C <1% percent. An encoded value of 1 represents a confidence C where 1%<=C<2%, and so on. An encoded value of 99 represents a confidence C where 99%<=C<100%.

uncertainty-up-component

The upward speed uncertainty expressed as the coded number N. The relation between the uncertainty and the coded number is given by

uncertainty= $0.02*((1+0.025)^{N}-1)$ m/s,

Range [0, 10.84) m/s.

confidenceUp

This field specifies the confidence percentage associated with the upward speed uncertainty. In case upward confidence is not included, the confidence is 68% corresponding to 1 σ value in case of 1D Gaussian error distribution.

Confidence is encoded as a truncated percentage. An encoded value of 0 therefore represents a confidence C where 0% <=C <1% percent. An encoded value of 1 represents a confidence C where 1%<=C<2%, and so on. An encoded value of 99 represents a confidence C where 99%<=C<100%.

OMA-LPPe-LocationInformationContainerID

The OMA-LPPe-LocationInformationContainerID is used to identify vendor-/operator-specific location information.

OMA-LPPe-LocationInformationContainer

The OMA-LPPe-LocationInformationContainer is a black-box data container meant for carrying vendor-/operator-specific location information

OMA-LPPe-LocationInformationContainer field descriptions

vendorOrOperatorID

This field defines the vendor/operator providing the location data definition.

location Information Container Data List

This parameter specifies a list of location information containers for the specified vendor or operator containing proprietary location information.

containerID

This field defines the vendor/operator specific location data.

container Data

This field contains proprietary location information.

OMA-LPPe-LocationInformationContainerRequest

The *OMA-LPPe-LocationInformationContainerRequest* is used by the server to request for vendor-/operator-specific location information.

```
-- ASN1START
{\tt OMA-LPPe-LocationInformationContainerRequest} \ ::= \ {\tt SEQUENCE} \ \{
    vendorOrOperatorID
                                                 OMA-LPPe-VendorOrOperatorID,
    locationInformationContainerRequestList
                                                 OMA-LPPe-LocationInformationContainerRequestList,
OMA-LPPe-LocationInformationContainerRequestList ::= SEQUENCE
                                                  (SIZE (1.. maxLocationInformationContainerDataList)) OF
                                                          OMA-LPPe-LocationInformationContainerRequestItem
maxLocationInformationContainerDataList INTEGER ::= 10
OMA-LPPe-LocationInformationContainerRequestItem ::= SEQUENCE {
                            OMA-LPPe-LocationInformationContainerID,
   containerID
    additionalInformation OCTET STRING
                                                                  OPTIONAL.
 - ASN1STOP
```

OMA-LPPe-LocationInformationContainerRequest field descriptions

vendorOrOperatorID

This field defines the vendor/operator providing the location data definition.

containerID

This field defines the vendor/operator specific location data.

additionalInformation

This field contains optional additional and proprietary positioning instructions.

OMA-LPPe-MapDataReference

The IE OMA-LPPe-Map-Data-Reference provides a reference to map data that can be obtained from the server using the

OMA-LPPe-AssistanceContainerRequest.

OMA-LPPe-MapDataReference field descriptions

dataID

This field provides the value for the *assistanceDataID* parameter in *OMA-LPPe-VendorOrOperatorAssistanceDataIdentifier*. The value may be used to indicate that map data is being requested.

mapReference

This field indicates the precise map data being requested and provides either the entire content or the first set of octets in the proprietaryRequestParameters field in the OMA-LPPe-AssistanceContainerRequest.

mapSize

This field indicates the total size of the map data in units of 1024 octets after rounding up to a multiple of 1024. This field shall be provided if available. Value 5000 denotes that the data size ≥ 5 120 000 octets.

– OMA-LPPe-Orientation

The OMA-LPPe-Orientation is used to provide information on the object orientation in space.

OMA-LPPe-Orientation field descriptions

alpha, beta, gamma

The three Euler angles specifying the object orientation with respect to the global coordinate system. See Appendix C.9 for further information.

OMA-LPPe-ReferencePoint

The IE *OMA-LPPe-ReferencePoint* provides a well defined location and set of associated attributes relative to which other locations may be defined both in indoor and outdoor environments.

2011 Open Mobile Alliance Ltd. All Rights Reserved.
Used with the permission of the Open Mobile Alliance Ltd. under the terms as stated in this document.

```
OPTIONAL,
   referencePointCivicLocation
                                        OMA-LPPe-CivicLocation
                                                                                      OPTIONAL,
    referencePointFloorLevel
                                        INTEGER (-20..235)
                                                                                      OPTIONAL,
    relatedReferencePoints
                                         SEQUENCE (SIZE (1..8)) OF
                                            OMA-LPPe-ReferencePointRelationship
                                                                                      OPTIONAL,
   mapDataInformation
                                         OMA-LPPe-MapDataInformation
                                                                                      OPTIONAL,
OMA-LPPe-MapDataInformation ::= SEQUENCE (SIZE (1..16)) OF OMA-LPPe-MapDataReferenceElement
OMA-LPPe-MapDataReferenceElement ::= SEQUENCE {
      mapDataUrl CHOICE {
   mapDataUrl
                                    OMA-LPPe-Uri,
                                    OMA-LPPe-MapDataReference
       mapDataRef
   mapProvider
                   CHOICE {
       sameAsRefPointProvider
                                    NULL,
       notSameAsRefPointProvider OMA-LPPe-VendorOrOperatorID,
                                                                                  OPTIONAL,
   mapAssociation CHOICE {
                                    NULL,
       referencePointUniqueID
        otherID
                                    VisibleString (SIZE (1..64)),
        mapOffset
                                    OMA-LPPe-RelativeLocation,
       origin
                                    NULL,
       . . .
                                            INTEGER (0..359)
   mapHorizontalOrientation
                                                                                 OPTIONAL,
OMA-LPPe-ReferencePointRelationship ::= SEQUENCE {
   referencePointUniqueID OMA-LPPe-ReferencePointUniqueID, relativeLocation OMA-LPPe-RelativeLocation,
-- ASN1STOP
```

OMA-LPPe-ReferencePoint field descriptions

referencePointUniqueID

This field provides a unique ID for the reference point, which allows reference points to be referred to in different messages and different parts of the same message without repeating the complete definition. This also allows target devices and servers to reliably indicate the same reference point (e.g. when several reference points have almost the same location).

referencePointGeographicLocation

This field provides the geodetic location of the reference point. Either referencePointGeographicLocation or referencePointCivicLocation or both shall be present unless either referencePointUniqueID or relatedReferencePoints is present and can be used to determine location (e.g. using a separate definition provided or available for the referencePointUniqueID or by making use of information provided for another reference point in relatedReferencePoints).

referencePointCivicLocation

This field provides a civic location information description of the reference point. Either referencePointGeographicLocation or referencePointCivicLocation or both shall be present unless either referencePointUniqueID or relatedReferencePoints is present and can be used to determine location (e.g. using a separate definition provided or available for the referencePointUniqueID or by making use of information provided for another reference point in relatedReferencePoints).

referencePointFloorLevel

This field provide the floor level or basement level of a reference point that is inside a building or other man made structure (e.g. parking garage) that has well defined floor levels. A value of zero corresponds to ground level, positive values are above ground level and negative values below ground level. Note that this information may duplicate part of referencePointCivicLocation (if this is provided) for the benefit of a recipient unable to decode the latter.

relatedReferencePoints

This parameter provides a list of other reference points that are related to the reference point being defined. For each related reference point, the unique ID is provided and the relative location with respect to the location of the reference point being defined. Related reference points can be used to relate different sets of assistance data that are each provided in association with a distinct reference point or points.

mapDataInformation

This field provides a map reference for the reference point. The reference can include one or more URLs.

mapDataUrl

This field is formatted in accordance with [RFC3986] and provides a reference to map data information. The map data information could be an image or dataset that represents a map, floor plan, layout of a building or buildings, layout of a town or city, or any other form of representation/data understood by both the sender and recipient. Map data may be 2D or 3D.

mapDataRef

This field provides a map reference specific to a particular map provider that may be used to obtain the map directly from the LPPe server.

mapProvider

This parameter identifies the map provider which may be the same as the provider of the reference point or not the same. This parameter is optional. If absent, the map provider is not explicitly defined - e.g. but may be provided as part of the map data or may be inferred from the mapDataUrl.

mapAssociation

This parameter provides an exact association between the reference point and a particular location on the map. The choices are:

referencePointUniqueID: a location identified by the unique ID is defined within the map. Note that the conventions for such identification may be specific to the map provider

otherID: a location corresponding to the provided visible string is defined within the map. The conventions for such identification may be specific to the map provider.

mapOffset: the relative location is provided of the origin of the map coordinate system from the reference point. **origin**: the reference point coincides with the map origin.

mapHorizontalOrientation

This field specifies the orientation (in degrees clockwise from North) of the map coordinate system with respect to North. If this field is absent, the North direction at the reference point coincides with the North direction of the map coordinate system.

[OMA-Template-Spec-20100101-I]

OMA-LPPe-ReferencePointUniqueID

The IE OMA-LPPe-ReferencePointUniqueID provides a unique ID for a reference point...

```
-- ASN1START
OMA-LPPe-ReferencePointUniqueID ::= SEQUENCE {
                       OMA-LPPe-VendorOrOperatorID,
   providerID
    providerAssignedID OCTET STRING,
    version
                        INTEGER (1..64),
-- ASN1STOP
```

OMA-LPPe-ReferencePointUniqueID field descriptions

providerID

This field identifies the vendor or operator or other service provider with jurisdiction over the reference point.

This field provides a unique ID relative to the particular provider.

This field provides the version of the reference point. The initial version of any reference point shall be 1. In case data associated with a given reference point is updated, the version shall be incremented by 1. A target device shall delete all data associated with any previous version of a particular reference point when receiving data associated with a more recent version. For reference points without a unique ID, versioning is not applicable and the reference point cannot be uniquely referred to in any context where it is not completely defined.

OMA-LPPe-RelativeLocation

The OMA-LPPe-RelativeLocation IE provides a location, referred to here as the subject location, relative to some known reference location. This can be used to define any of the following:

- (a) a fixed location (e.g. of a base station) relative to some other known fixed location
- (b) a temporary location (e.g. of a target device) relative to a known fixed or known temporary location (e.g. of another target device)
- (c) the change in location of a target device in moving from an initial known reference location to a new subject location

```
-- ASN1START
OMA-LPPe-RelativeLocation ::= SEQUENCE {
                      ENUMERATED {cm, dm, m10, ...} OPTIONAL, ENUMERATED {as0-0003, as0-003, as0-03, as0-3, ...} OPTIONAL,
    units
    arc-second-units
    relativeNorth
                             INTEGER (-524288..524287),
    relativeAltitude
                             INTEGER (-524288..524287),
                             OMA-LPPe-RelativeAltitude
                                                                                     OPTIONAL,
    \verb|horizontalUncertainty| & OMA-LPPe-HorizontalUncertaintyAndConfidence| \\
                                                                                     OPTIONAL,
OMA-LPPe-HorizontalUncertaintyAndConfidence ::= SEQUENCE {
                CHOICE {
    uncShape
                         circle
                                          INTEGER (0..127),
                                          SEQUENCE {
                         ellipse
                                          INTEGER (0..127),
                             semimajor
                             semiminor
                                               INTEGER (0..127),
                                             INTEGER (0..179)
                             offsetAngle
                         },
```

```
confidence INTEGER (0..99) OPTIONAL,
OMA-LPPe-RelativeAltitude ::= SEQUENCE {
    geodeticRelativeAltitude OMA-LPPe-GeodeticRelativeAltitude civicRelativeAltitude OMA-LPPe-CivicRelativeAltitude
                                                                          OPTIONAL.
                                                                          OPTIONAL,
OMA-LPPe-GeodeticRelativeAltitude ::= SEQUENCE {
    geodetic-height-depth INTEGER (-32768..32767),
    {\tt geodetic-uncertainty-and-confidence\ OMA-LPPe-GeodeticUncertaintyAndConfidence\ }
OMA-LPPe-GeodeticUncertaintyAndConfidence ::= SEQUENCE {
    uncertainty INTEGER (0..127), confidence INTEGER (0..99)
                                               OPTIONAL,
OMA-LPPe-CivicRelativeAltitude ::= SEQUENCE {
    civic-floors
                     INTEGER (-255..256),
    civic-uncertainty-and-confidence
                                           OMA-LPPe-CivicUncertaintyAndConfidence OPTIONAL,
OMA-LPPe-CivicUncertaintvAndConfidence ::= SEOUENCE {
    uncertainty
                     INTEGER (0..127),
    confidence
                     INTEGER (0..99)
                                              OPTIONAL,
-- ASN1STOP
```

OMA-LPPe-RelativeLocation field descriptions

units

This field specifies the units for vertical and optionally horizontal distances. The choices are 1 cm, 1 dm, 1 meter and 10 meters. This field is optional. A unit of 1 meter is specified by the absence of the field.

arc-second-unit]

If arc-second-units is present, this field provides the difference in the latitude coordinates of the reference and subject locations. Otherwise, the field provides the equivalent distance along any line of longitude over the surface of the WGS 84 ellipsoid between the reference and subject latitude circles. Note that for distances less than 20 kilometers, a straight line approximation may be used since the error will be less than 2 centimeters. A positive value indicates the subject is north of the reference

relativeNorth

If arc-second-units is present, this field provides the difference in the latitude coordinates of the reference and subject locations. Otherwise, the field provides the equivalent distance along any line of longitude over the surface of the WGS 84 ellipsoid between the reference and subject latitude circles.. Note that for distances less than 20 kilometers, a straight line approximation may be used since the error will be less than 2 centimeters. A positive value indicates the subject is north of the reference.

relativeEast

If arc-second-units is present, this field provides the difference in the longitude coordinates of the reference and subject locations. Otherwise, the field provides the equivalent distance along the line of latitude for the reference location over the surface of the WGS 84 ellipsoid between the reference and subject longitude circles. Note that for distances less than 10 kilometers, a straight line approximation may be used except near the poles (e.g. greater than 80° latitude). A positive value indicates the subject is east of the reference.

OMA-LPPe-RelativeLocation field descriptions

units

This field specifies the units for vertical and optionally horizontal distances. The choices are 1 cm, 1 dm, 1 meter and 10 meters. This field is optional. A unit of 1 meter is specified by the absence of the field.

arc-second-unit/

If arc-second-units is present, this field provides the difference in the latitude coordinates of the reference and subject locations. Otherwise, the field provides the equivalent distance along any line of longitude over the surface of the WGS 84 ellipsoid between the reference and subject latitude circles. Note that for distances less than 20 kilometers, a straight line approximation may be used since the error will be less than 2 centimeters. A positive value indicates the subject is north of the reference

OMA-LPPe-horizontalUncertaintyAndConfidence

This parameter provides the uncertainty in the relative horizontal location and is expressed either as a circle with given radius or as an ellipse with given semi major axis, semi minor axis and offset angle (0-179 degrees) subtended clockwise from North to the semi major axis. The center of the circle or ellipse is given by a location with the provided relative location to the reference location and the area enclosed defines possible values of the actual subject location. The encoded value N for the length L of the radius of the circle or the semi major axis or semi minor axis of the ellipse satisfies:

```
L = 5*(1.1^{N}-1) units (range is 0-903314 units for N in the range 0-127)
```

```
e.g. for 1 meter units, (N=1, L=0.5m), (N=2, L=1.05m), (N=10, L=8.0m), (N=20, L=28.6m), (N=40, L=221m), (N=60, L=1517m)
```

Associated with the uncertainty is an optional confidence parameter which gives the confidence that the actual subject location lies within the circle or ellipse defined by the horizontal Uncertainty. The default value if confidence is absent is 68 %.

Horizontal uncertainty and confidence shall be provided if available.

Confidence is encoded as a truncated percentage. An encoded value of 0 therefore represents a confidence C where 0% < C < 1% percent. An encoded value of 1 represents a confidence C where 1% < C < 2%, and so on. An encoded value of 99 represents a confidence C where 99% < C < 100%.

geodeticRelativeAltitude

This parameter provides the difference in the altitude coordinates of the reference and subject locations and contains these fields.

```
geodetic-height-depth (GH): altitude of subject less altitude of reference in the given units uncertainty (U): uncertainty in GH encoded as an integer N (0-127) with:
```

 $U = 10*(1.05^{N}-1)$ units (range is 0-4900 units for N in the range 0-127)

e.g. for 1 meter units, (N=1, U=0.5m), (N=2, U=1.025m), (N=10, U=6.3m), (N=20, U=16.5m), (N=40, U=60.4m), (N=60, U=176.8m)

confidence: confidence that the actual difference GD of altitude is in the range

 $GH-U \le GD \le GH+U$. The default if confidence is absent is 68%. A confidence value shall be provided if available.

Confidence is encoded as a truncated percentage. An encoded value of 0 therefore represents a confidence C where 0% <=C <1% percent. An encoded value of 1 represents a confidence C where 1%<=C<2%, and so on. An encoded value of 99 represents a confidence C where 99%<=C<100%.

civicRelativeAltitude

This parameter provides the difference in the floor levels between the reference and subject locations and may only be present for a reference location that contains an explicit floor level (either as part of a civic location or as defined separately). It contains these fields.

civic-floors (CF): floor level of subject less floor level of reference in the given units uncertainty (U): uncertainty in CF in units of floors

confidence: confidence (1-99%) that the actual difference CD of floor level is in the range

 $CF-U \le CD \le CF+U$. The default if confidence is absent is 68%. A confidence value shall be provided if available.

OMA-LPPe-Session-ID

The OMA-LPPe-Session-ID is used to identify a Periodic/Triggered Assistance Data Transfer with Update procedure.

OMA-LPPe-Session-ID field descriptions provider-ID Vendor or operator who owns or operates the server. server-ID Server ID unique to the provider. session-ID Session ID unique to the server.

– OMA-LPPe-Uri

The IE OMA-LPPe-Uri defines a Uniform Resource Identifier (URI) according to [RFC3986]

```
-- ASN1START

OMA-LPPe-Uri ::= VisibleString (FROM ( "a".."z" | "A".."z" | "0".."9" | ":" | "/" | "?" | "#" | "[" | "]" | "@" | "!" | "$" | "&" | "" | "" | "*" | "+" | "," | ";" | "=" | "-" | "." | "-" | "~" | "%" ))

-- ASN1STOP
```

– OMA-LPPe-ValidityArea

The IE *OMA-LPPe-ValidityArea* is used to define the area in which the given data (e.g. a local troposphere model or a local ionosphere model) are valid. The validity area is constructed with grid regions using Run-Length Encoding as specified in Appendix C.1. The parameters *areaWidth* and *rleList* are optional. If these parameters are left out, the validity area gets its simplest form: a rectangle in spherical coordinates.

OMA-LPPe-ValidityArea field descriptions

regionSizeInv

This field specifies the inverse of the size of each side of the region in degrees.

For value N the size is 10/N degrees.

areaWidth

This field specifies the number of regions in the area in East-West direction. If the field is not present, the value is 1.

codedLatOfNWCorner

This field specifies the latitude of the North-West corner of the area, encoded as explained in Appendix C.1.

codedLonOfNWCorner

This field specifies the longitude of the North-West corner of the area, encoded as explained in Appendix C.1..

rleList

This field lists the regions in which the data is valid. If the field is not present, the data is valid in all the regions in the area. The field is not valid (not included or ignored), when the IE *OMA-LPPe-ValidityArea* is included in the IE *OMA-LPPe-AGNSS-IonoStormIndication*.

OMA-LPPe-ValidityPeriod

The IE OMA-LPPe-ValidityPeriod is used to define the validity time of the given assistance data.

OMA-LPPe-ValidityPeriod field descriptions

beginTime

This field specifies the start time of the validity period.

beginTimeAlt

This field specifies the alternative start time. It may be used by target if it lacks information of the current GNSS-SystemTime. The start time is is relative the time the message was received.

The scale factor is 15 min. Range from 0 minutes to 43215 min = 30 days.

duration

This field specifies the duration of the validity period after the beginTime.

The scale factor is 15 min. Range from 15 minutes to 43215 min = 30 days.

OMA-LPPe-VendorOrOperatorAssistanceDataIdentifier

The OMA-LPPe-VendorOrOperatorAssistanceDataIdentifier is used to identify vendor-/operator-specific assistance data.

OMA-LPPe-VendorOrOperatorAssistanceDataIdentifier field descriptions

OMA-LPPe-VendorOrOperatorAssistanceDataIdentifier field descriptions

vendorOrOperatorID

This field specifies the identification of the vendor/operator of the proprietary data.

assistanceDataID

This field identifies the proprietary data. Data IDs are managed by the vendor/operator.

– OMA-LPPe-VendorOrOperatorID

The *OMA-LPPe-VendorOrOperatorID* is used to identify the vendor/operator using the proprietary data content. Two methods are provided. The first is a method, in which the vendor/operator identifier is standardized. The alternative method is not to use the standardized vendor/operator identifier, but the generalized method based on the CRC sum of the vendor/operator name.

OMA-LPPe-VendorOrOperatorID field descriptions

standard-VendorOrOperatorID

This field identifies the vendor/operator of the proprietary data. The ID allocations are maintained by OMNA and the upto-date allocations are available at http://www.openmobilealliance.org/Tech/OMNA/OMNA-vendor-operator-ID.aspx.

Broadcom

nonStandard-VendorOrOperatorID

This field provides one method of identifying the vendor/operator in the absence of the standard ID.

encodedID

This field specifies the CRC-16 IBM encoded name of the vendor written in lower case. CRC-16 IBM is described in Appendix C.8.

visibleIdentification

This field specifies the vendor/operator visible identification.

OMA-LPPe-WirelessAccessTypes

The IE *OMA-LPPe-WirelessAccessTypes* provides a list of wireless access types.

```
-- ASN1START

OMA-LPPe-WirelessAccessTypes ::= BIT STRING { gsm (0), utra (1), lte (2), wimax (3), wifi (4), other (5) } (SIZE(1..16))
```

-- ASN1STOP

OMA-LPPe-WirelessAccessTypes field descriptions

OMA-LPPe-WirelessAccessTypes

This field provides a list of one or more wireless access types. A type is present if the associated bit is set to one and absent if set to zero.

- OMA-LPPe-WLAN-AP-ID

The IE OMA-LPPe-WLAN-AP-ID defines the identity of a WLAN access point.

OMA-LPPe-WLAN-AP-ID field descriptions

apMacAddress

This field provides the 48-bit MAC address of the WLAN AP.

OMA-LPPe-WLAN-AP-Type

The IE OMA-LPPe-WLAN-AP-Type defines the type of a particular WLAN access point.

```
-- ASN1STOP

OMA-LPPe-WLAN-AP-Type ::= ENUMERATED {
    ieee802-11a,
    ieee802-11b,
    ieee802-11g,
    ieee802-11n,
    ...
}
```

- OMA-LPPe-WLAN-AP-Type-List

The IE OMA-LPPe-WLAN-AP-Type-List provides a list of one or more WLAN AP types.

```
-- ASN1START

OMA-LPPe-WLAN-AP-Type-List ::= BIT STRING {
   ieee802-11a (0),
   ieee802-11b (1),
   ieee802-11g (2),
   ieee802-11n (3) } (SIZE (1..16))

-- ASN1STOP
```

OMA-LPPe-WLAN-AP-Type-List field descriptions

OMA-LPPe-WLAN-AP-Type-List

This field provides a list of one or more WLAN AP types. A type is present if the associated bit is set one and absent if set to zero.

OMA-LPPe -WLANFemtoCoverageArea

The IE *OMA-LPPe-WLANFemtoCoverageArea* provides information on the coverage area of a WLAN AP or Femto. The coverage area may be the coverage area of radio signals from the WLAN AP or Femto or may be defined according to the expected distribution of users within the coverage area.

```
-- ASN1START
OMA-LPPe-WLANFemtoCoverageArea ::= SEQUENCE {
    truncation INTEGER(-127..128)
areaType ENUMERATED { gaussian, binaryDistribution, ...}
confidence INTEGER (0..99),
componentList SEQUENCE (SIZE (1..16)) OF OMA-LPPe-WLANFemtoCo
                                                                                                    OPTIONAL.
                                                                                                    OPTIONAL,
                          SEQUENCE (SIZE (1..16)) OF OMA-LPPe-WLANFemtoCoverageAreaElement,
OMA-LPPe-WLANFemtoCoverageAreaElement ::= SEQUENCE {
    refPointAndArea SEQUENCE {
         referenceLocation ENUMERATED {antenna,
                                                referencePoint,
                                                 ... }.
                                OMA-LPPe-ReferencePointUniqueID
         referencePoint
                                                                            OPTIONAL.
         locationAndArea
                                OMA-LPPe-RelativeLocation,
         },
    type
                                 ENUMERATED {indoor (0),
                                                outdoor (1),
                                                mixed (2),
                                                                           OPTIONAL,
                                 INTEGER (0..100)
    weight
                                                                            OPTIONAL,
  ASN1STOP
```

OMA-LPPe-WLANFemtoCoverageArea field descriptions

truncation

This field specifies if the coverage area is truncated using a specified signal strength level (i.e. with any point within the area experiencing a signal level greater than or equal to the truncation level). This field shall be included if a truncation condition has been used.

Scale factor 1 dBm.

areaType

This field specifies, if the coverage area is described in terms of a bivariate (gaussian) distribution or as a hard boundary (binary) for which no particular distribution of signal strength can be assumed. The default value (if missing) is a uniform binary distribution.

confidence

This field gives the confidence level as a percentage that a target device that can detect signals from the WLAN AP or Femto is within the defined coverage area.

Confidence is encoded as a truncated percentage. An encoded value of 0 therefore represents a confidence C where 0% <=C <1% percent. An encoded value of 1 represents a confidence C where 1%<=C<2%, and so on. An encoded value of 99 represents a confidence C where 99%<=C<100%.

2011 Open Mobile Alliance Ltd. All Rights Reserved.
Used with the permission of the Open Mobile Alliance Ltd. under the terms as stated in this document.

[OMA-Template-Spec-20100101-1]

signifies a probability of >99%.

OMA-LPPe-WLANFemtoCoverageArea field descriptions

componentList

This field specifies the coverage area components. Each coverage area component is a 2 dimensional area. Different coverage area components may have the same or different altitudes.

refPointAndArea

This field provides the coverage area component description in terms of a relative location and area

referenceLocation indicates if location is relative to the WLAN AP or Femto antenna or relative to a reference

point

referencePoint provides a reference point for location relative to a reference point; if absent, the reference

point is the same one used to define the WLAN AP or Femto location

locationAndArea provides the location of a center point for the area relative to the reference point. The area

is defined by the horizontal uncertainty in OMA-LPPe-RelativeLocation; horizontal

confidence, uncertainty of altitude and confidence of altitude shall not be included.

type

This field specifies if the coverage area component is indoors, outdoors or mixed. This field shall be included if available. weight

This field specifies the weight of the coverage area component in percent and provides the probability that a target is within the area component given that it is within one of the area components. The sum of the weights over all the coverage area components for a given AP must be 100%. A weight of 0% signifies a probability of <1% and a weight of 99%

If weight is missing, an equal weight is assumed for all the components.

6.4.2 LPPe Common Positioning IEs

Common positioning information elements are IEs that are included in the corresponding message extensions.

OMA-LPPe-CommonlEsRequestCapabilities

The OMA-LPPe-CommonIEs Request Capabilities carries common IEs for a Request Capabilities message extension.

```
-- ASN1START
OMA-LPPe-CommonIEsRequestCapabilities ::= SEQUENCE {
            iP-Address-RequestCapabilities
                                                                                                                                              OMA-LPPe-IP-Address-RequestCapabilities
                                                                                                                                                                                                                                                                                  OPTIONAL,
           assistanceContainerSupportReg
                                                                                                                                              OMA-LPPe-AssistanceContainerSupportReg
                                                                                                                                                                                                                                                                                  OPTIONAL,
           locationInformationContainerSupportReq
                                                                                                                                            OMA-LPPe-LocationInformationContainerSupportReq
                                                                                                                                                                                                                                                                                  OPTIONAL,
           {\tt relativeLocationChange-RequestCapabilities} \quad {\tt OMA-LPPe-RelativeLocationChange-RequestCapabilities} \quad {\tt OMA-LPPe-RelativeLoc
                                                                                                                                                                                                                                                                                  OPTIONAL,
                                                                                                                                               {\tt OMA-LPPe-HighAccuracyFormatCapabilitiesReq}
           \verb|highAccuracyFormatCapabilitiesReq|\\
                                                                                                                                                                                                                                                                                 OPTIONAL,
           segmentedAssistanceData-ReqCapabilities
                                                                                                                                               OMA-LPPe-SegmentedAssistanceData-RegCapabilities
                                                                                                                                                                                                                                                                                  OPTIONAL,
           referencePointCapabilitiesReg
                                                                                                                                               OMA-LPPe-ReferencePointCapabilitiesReg
                                                                                                                                                                                                                                                                                  OPTIONAL,
            scheduledLocation-RequestCapabilities
                                                                                                                                               OMA-LPPe-ScheduledLocation-RequestCapabilities
                                                                                                                                                                                                                                                                                  OPTIONAL,
            accessCapabilitiesReq
                                                                                                                                               OMA-LPPe-AccessCapabilitiesReq
                                                                                                                                                                                                                                                                                  OPTIONAL,
            segmentedLocationInformation-ReqCapabilities
                                                                                                                                               {\tt OMA-LPPe-SegmentedLocationInformation-ReqCapabilities}
                                                                                                                                                                                                                                                                                  OPTIONAL,
OMA-LPPe-IP-Address-RequestCapabilities ::= SEQUENCE {
{\tt OMA-LPPe-AssistanceContainerSupportReq} ::= {\tt SEQUENCE} \ \{
                                                                                                                                                                                                                                                                                  OPTIONAL,
           vendorOrOperatorIDList
                                                                                                                                               OMA-LPPe-VendorOrOperatorIDList
```

```
{\tt OMA-LPPe-LocationInformationContainerSupportReq} ::= {\tt SEQUENCE} \ \{
                                                                                         OPTIONAL,
   vendorOrOperatorIDList
                                              OMA-LPPe-VendorOrOperatorIDList
OMA-LPPe-VendorOrOperatorIDList ::= SEQUENCE (SIZE(1..maxVendorOrOperatorIDList)) OF
                                                                          OMA-LPPe-VendorOrOperatorID
OMA-LPPe-RelativeLocationChange-RequestCapabilities ::= SEQUENCE {
OMA-LPPe-HighAccuracyFormatCapabilitiesReq ::= SEQUENCE {
OMA-LPPe-SegmentedAssistanceData-ReqCapabilities ::= SEQUENCE {
OMA-LPPe-ReferencePointCapabilitiesReq ::= SEQUENCE {
   referencePointProviderSupportListReq SEQUENCE (SIZE (1..128)) OF
                                              OMA-LPPe-VendorOrOperatorID
                                                                                     OPTIONAL,
OMA-LPPe-ScheduledLocation-RequestCapabilities ::= SEQUENCE {
OMA-LPPe-AccessCapabilitiesReq ::= SEQUENCE {
OMA-LPPe-SegmentedLocationInformation-ReqCapabilities ::= SEQUENCE {
-- ASN1STOP
```

OMA-LPPe-CommonIEsRequestCapabilities field descriptions

iP-Address-RequestCapabilities

This parameter is included by the server to request the target capabilities to report its local IP address(es).

assistanceContainerSupportReq

This field is used to request for the proprietary data capabilities. The following parameters may be optionally included with this request:

vendorOrOperatorIDList This parameter provides a list of vendor or operators IDs. If present, the target shall only report its capabilities to support assistance containers associated with these vendors and operators. If absent, the target shall report its capabilities to support assistance containers for all vendors and operators.

OMA-LPPe-CommonIEsRequestCapabilities field descriptions

iP-Address-RequestCapabilities

This parameter is included by the server to request the target capabilities to report its local IP address(es).

locationInformationContainerSupportReq

This presence of this parameter indicates a request for the level of support by the target for the Location Information Container. The following parameters may be optionally included with this request:

vendorOrOperatorIDList This parameter provides a list of vendor or operators IDs. If present, the target shall only report its capabilities to support location information containers associated with these vendors and operators. If absent, the target shall report its capabilities to support location information containers for all vendors and operators.

relativeLocationChange-RequestCapabilities

This parameter is included by the server to request the target capabilities to report relative change of location.

highAccuracyFormatCapabilitiesReq

This parameter is included by the server to request the target capabilities to report position in high accuracy format.

segmentedAssistanceData-ReqCapabilities

This parameter is included by the server to request the target capabilities to support segmented transfer of assistance data.

referencePointCapabilitiesReq

This parameter is included by the server to request the reference point capabilities of the target.

scheduledLocation-RequestCapabilities

This parameter is included by the server to request the target capabilities to support scheduled location.

accessCapabilitiesReq

This parameter is included by the server to request the access type capabilities of the target.

segmentedLocationInformation-ReqCapabilities

This parameter is included by the server to request the target capabilities to support segmented transfer of location information.

vendorOrOperatorIDList

This parameter is used to request vendor-/operator-specific assistance data / location information capabilties.

referencePointProviderSupportListReq

This field lists the reference point provider IDs for which the support indication is requested. If absent, a support indication is requested for all reference point provider IDs that are supported by the target.

OMA-LPPe-CommonlEsProvideCapabilities

The OMA-LPPe-CommonIEsProvideCapabilities carries common IEs for a Provide Capabilities message extension.

```
-- ASN1START
OMA-LPPe-CommonIEsProvideCapabilities ::= SEOUENCE {
                                                                                                 OPTIONAL,
    iP-Address-Capabilities
                                              OMA-LPPe-IP-Address-Capabilities
    assistanceContainerSupport
                                              OMA-LPPe-AssistanceContainerSupport
                                                                                                 OPTIONAL,
    locationInformationContainerSupport
                                              OMA-LPPe-LocationInformationContainerSupport
                                                                                                 OPTIONAL,
    locationInformationContainerSupport
relativeLocationChange-Capabilities
                                              OMA-LPPe-RelativeLocationChange-Capabilities
                                                                                                 OPTIONAL,
    highAccuracyFormatCapabilities
                                              OMA-LPPe-HighAccuracyFormatCapabilities
                                                                                                 OPTIONAL,
    segmentedAssistanceData-ProvideCapabs
                                              OMA-LPPe-SegmentedAssistanceData-ProvideCapabs
                                                                                                OPTIONAL,
    referencePointCapabilities
                                              OMA-LPPe-ReferencePointCapabilities
                                                                                                 OPTIONAL.
                                                                                                 OPTIONAL,
    scheduledLocation-Capabilities
                                              OMA-LPPe-ScheduledLocation-Capabilities
    accessCapabilities
                                              OMA-LPPe-AccessCapabilities
                                                                                                 OPTIONAL,
    segmentedLocationInformation-ProvideCapabs
                                              {\tt OMA-LPPe-SegmentedLocationInformation-ProvideCapabs}
                                                                                                 OPTIONAL,
OMA-LPPe-IP-Address-Capabilities ::= SEQUENCE {
                             BIT STRING {
                                              iPv4
                                                           (0),
    iP-Address-support
                                                           (1),
(2) } (SIZE(1..8))
                                              iPv6
                                              nat
                                                                                    OPTIONAL,
```

```
OMA-LPPe-AssistanceContainerSupport ::=
                                                                                                                                         SEQUENCE (SIZE(1..maxVendorOrOperatorIDList))
                                                                                                                                                                                                                                                                                                       OF
                                                                                                                                                    {\tt OMA-LPPe-VendorOrOperatorAssistanceContainerList}
OMA-LPPe-VendorOrOperatorAssistanceContainerList ::= SEQUENCE {
                                                                                       OMA-LPPe-VendorOrOperatorID,
           vendorOrOperatorID
           assistanceContainerList
                                                                                      OMA-LPPe-AssistanceContainerList,
\verb|OMA-LPPe-AssistanceContainerList| ::= SEQUENCE (SIZE(1...maxAssistanceContainerList))| OF the container 
                                                                                                                                                                                                            OMA-LPPe-AssistanceContainerID
OMA-LPPe-LocationInformationContainerSupport ::= SEQUENCE (SIZE(1..maxVendorOrOperatorIDList))
                                                                                                                             {\tt OMA-LPPe-VendorOrOperatorLocationInformationContainerList}
\verb|OMA-LPPe-VendorOrOperatorLocationInformationContainerList ::= SEQUENCE | \{ (in the interval of the interva
                                                                                                                 OMA-LPPe-VendorOrOperatorID,
           vendorOrOperatorID
           locationInformationContainerList
                                                                                                                 OMA-LPPe-LocationInformationContainerList,
OMA-LPPe-LocationInformationContainerList ::= SEQUENCE (SIZE(1..maxLocationInformationContainerList))OF
                                                                                                                                                                                       OMA-LPPe-LocationInformationContainerID
maxLocationInformationContainerList INTEGER ::= 64
OMA-LPPe-RelativeLocationChange-Capabilities ::= SEQUENCE {
                                                                                                                                       OPTIONAL,
          numberOfChanges
                                                                  INTEGER (1..5)
OMA-LPPe-HighAccuracyFormatCapabilities ::= BIT STRING {
                                                                                                                                                                         hAposition(0),
                                                                                                                                                                          hAvelocity(1) } (SIZE(1..8))
{\tt OMA-LPPe-SegmentedAssistanceData-ProvideCapabs} ::= {\tt SEQUENCE} \ \{
                                                                                                                           OPTIONAL,
          maxSegments INTEGER (2..4096)
           maxSize
                                                        INTEGER (1..5000)
                                                                                                                             OPTIONAL,
           minSize
                                                        INTEGER (1..5000)
                                                                                                                             OPTIONAL,
          resume
                                                      NULL
                                                                                                                            OPTIONAL,
OMA-LPPe-ReferencePointCapabilities ::= SEQUENCE {
           relativeLocationReportingSupport BIT STRING {
                                                                                                                                                                                                             (0),
                                                                                                                                                                civic
                                                                                                                                                                                                               (1),
                                                                                                                                                               otherProviders (2) } (SIZE (1..8)),
           referencePointProviderSupportList SEQUENCE (SIZE (1..128)) OF
                                                                                                                             OMA-LPPe-ReferencePointProviderSupportElement OPTIONAL,
OMA-LPPe-ReferencePointProviderSupportElement ::= SEQUENCE {
                                                                                                      OMA-LPPe-VendorOrOperatorID,
          referencePointProvider
          mapDataSupport
                                                                                                       SEOUENCE {
                                                                                                                                                                        OCTET STRING
                                                                                                                                                                                                                               OPTIONAL,
                                                                                                                 mapDataFormat
                                                                                                                  }
                                                                                                                                        OPTIONAL,
OMA-LPPe-ScheduledLocation-Capabilities ::= SEQUENCE {
                                                                              INTEGER (1..1024)
          minimumWindow
                                                                                                                                                  OPTIONAL.
          minimumWindow
gnssTimeReference
                                                                               GNSS-ID-Bitmap
                                                                                                                                                   OPTIONAL,
           networkTimeReference
                                                                               ENUMERATED {serving,
                                                                                                                 servingOrNonServing,
                                                                                                                                                  OPTIONAL,
OMA-LPPe-AccessCapabilities ::= SEQUENCE {
```

2011 Open Mobile Alliance Ltd. All Used with the permission of the Open Mobile Alliance Ltd. under the terms as stated in this document.

Reserved.

Rights

```
accessTypeUnknown
                                                                OPTIONAL,
    fixedAccessTypes
                                OMA-LPPe-FixedAccessTypes
                                                                OPTIONAL,
                                OMA-LPPe-WirelessAccessTypes
    wirelessAccessTypes
                                                                OPTIONAL,
OMA-LPPe-SegmentedLocationInformation-ProvideCapabs ::= SEQUENCE {
    maxSegments INTEGER (2..4096)
                                           OPTIONAL,
                   INTEGER (1..5000)
                                           OPTIONAL,
   maxSize
   minSize
                   INTEGER (1..5000)
                                           OPTIONAL,
    resume
                   NULL
                                           OPTIONAL,
-- ASN1STOP
```

OMA-LPPe-CommonIEsProvideCapabilities field descriptions

iP-Address-Capabilities

This parameter is included to report the capabilities of a target to provide its local IP addresses. The parameter is not included if the target does not support IP address reporting. The parameter contains a bit string, with a one-value at any bit position meaning a particular capability is supported and a zero-value meaning not supported. The assigned bits and corresponding capabilities are as follows.

iPv4: the target supports and can report IPv4 addresses

iPv6: the target supports and can report IPv6 addresses

nat: the target may be able to determine and then report whether an IP address is subject to NAT

assistanceContainerSupport

This field lists the vendor-/operator-specific data IDs for the vendor-/operator-specific assistance data sets that the target supports.

locationInformationContainerSupport

This field lists the vendor-/operator-specific data IDs for the vendor-/operator-specific location information types that the target supports.

OMA-LPPe-CommonIEsProvideCapabilities field descriptions

relativeLocationChange-Capabilities

This parameter is included by the target to indicate its capabilities to report relative change of location.

highAccuracyFormatCapabilities

This parameter is included by the server to request the target capabilities to report position in high accuracy format. The assigned bits and corresponding capabilities are:

HAposition: the target supports and can report *OMA-LPPe-HighAccuracy3Dposition* HAvelocity: the target supports and can report *OMA-LPPe-HighAccuracy3Dvelocity*

segmentedAssistanceData-ProvideCapabs

This parameter is included by the target to indicate support of segmented transfer of assistance data. The target may optionally include the following fields:

maxSegments maximum number of separate LPP messages into which assistance data should be segmented

by the server

maxSize maximum overall size of all assistance data that is transferred for segmented transfer that is

supported by the target in multiples of 1024 octets after rounding up to a multiple of 1024. A value of 5000 for maxSize indicates that the maximum overall size is not limited.

minSize minimum overall size of all assistance data for which segmented assistance data transfer

should be used by the server in preference to sending all assistance data in a single LPP

message

resume included if the target can support segmented transfer with the resume capability

referencePointCapabilities

This parameter is included if the target supports assistance data or location reporting relative to a reference point.

scheduledLocation-Capabilities

fixedAccessTypes

This parameter is included by the target to indicate its capabilities to schedule location at a requested time. The following fields can be provided:

minimumWindow minimum time window in units of 10 ms within which the target is capable of

scheduling location measurements

gnssTimeReference indicates the target can use GNSS time to schedule location measurements and

provides the GNSS IDs that can be supported for this

networkTimeReference indicates the target can use network time to schedule location measurements and

indicates whether network time can be supported only relative to a serving cell or

relative to a serving or non-serving cell

access Capabilities

This parameter provides the access capabilities of the target device. The following fields can be included:

accessTypeUnknown this field shall be included if the target cannot determine the access types it supports

– e.g. if the target is using a separate wireless or wireline modem of unknown type.

this field indicates the fixed access types supported by the target and shall be

included if the target can support one or more fixed access types.

wirelessAccessTypes this field indicates the wireless access types supported by the target and shall be

included if the target can support one or more wireless access types.

Note that the capabilities refer to access types that can be supported by the target device as opposed to access types that may currently be in use.

OMA-LPPe-CommonIEsProvideCapabilities field descriptions

segmentedLocationInformation-ProvideCapabs

This parameter is included by the target to indicate support of segmented transfer of location information. The target may optionally include the following fields:

maxSegments	maximum number of separate LPP messages into which location information can be segmented
maxSize	maximum overall size of all location information that can be transferred using segmented transfer in multiples of 1024 octets after rounding up to a multiple of 1024. A value of 5000
minSize	for maxSize indicates that the maximum overall size is not limited. minimum overall size of all location information for which segmented transfer is preferred by
resume	the target in preference to sending all location information in a single LPP message included if the target can support segmented transfer with the resume capability

assistanceContainerList

This parameter provides a list of the assistance data containers that a target supports for a particular vendor or operator. Each location assistance data container is identified by an integer in the range 0 to 65535. The identification is vendor or operator specific and may refer to a particular type of assistance data, a particular version of assistance data or to a combination of these or to some other characteristics.

locationInformationContainerList

This parameter provides a list of the location information containers that a target supports for a particular vendor or operator. Each location information container is identified by an integer in the range 0 to 65535. The identification is vendor or operator specific and may refer to a particular type of location information, a particular version of location information or to a combination of these or to some other characteristics.

numberOfChanges

This field indicates the maximum number of relative changes of location that can be reported by the target. The default if absent is one.

relativeLocationReportingSupport

This parameter indicates that the target supports location reporting relative to a reference point. The bit map indicates the reference point location type (geographic, or civic) supported for relative location reporting and whether the target is able to support location reporting relative to other reference point providers not listed in referencePointProviderSupportList. A one value at the bit position indicates support and a zero value no support.

NOTE: location reporting relative to other providers includes the ability to report information associated with a reference point that is not dependent on proprietary assistance data from the provider of the reference point (e.g. includes an ability to use a reference point simply to report relative location).

referencePointProviderSupportList

This parameter provides a list of reference point provider IDs that the target supports for location reporting and associated attributes that the target supports within reference point assistance data for these provider IDs. This parameter shall not be included if no reference point provider IDs are specifically supported.

mapDataSupport

This field, if present, indicates whether the target supports map data information for this reference point provider and may include additional information specific to the provider in mapDataFormat about the supported map data format(s). If this field is absent, no map data information is supported for this reference point provider.

OMA-LPPe-CommonlEsRequestAssistanceData

The OMA-LPPe-CommonIEsRequestAssistanceData carries common IEs for a Request Assistance Data message extension.

```
-- ASN1START
OMA-LPPe-CommonIEsRequestAssistanceData ::= SEQUENCE {
    approximate-location
                                      EllipsoidPointWithAltitudeAndUncertaintyEllipsoid
                                                                                            OPTIONAL
    approximate-rocation assistanceContainerRequestList
                                     OMA-LPPe-AssistanceContainerRequestList
                                                                                            OPTIONAL,
    requestPeriodicADwithUpdate
                                     OMA-LPPe-RequestPeriodicADwithUpdate
                                                                         -Cond RequestPeriodicADWithUpdate
    segmentedADpreference
                                      ENUMERATED {useBasic, useResume, ...}
                                                                                            OPTIONAL,
    segmentedADResume
                                      OMA-LPPe-SegmentedADResume
                                                                                            OPTIONAL,
```

```
--Cond segmentedTransferResume
   referencePointAssistanceReq OMA-LPPe-ReferencePointAssistanceReq
                                                                                    OPTIONAL,
{\tt OMA-LPPe-RequestPeriodicADwithUpdate} ::= {\tt SEQUENCE} \ \{
   periodicAD-session-ID INTEGER (1..256),
   typeOfADRequest, TypeOfADRequest,
TypeOfADRequest ::= ENUMERATED {
   initialRequest,
   updateAndContinueIfUpdateFails,
   updateAndAbortIfUpdateFails,
}
OMA-LPPe-SegmentedADResume ::= SEQUENCE {
   segmentedAD-session-ID OMA-LPPe-Session-ID,
   next-segment-number INTEGER (1..4096)
OMA-LPPe-ReferencePointAssistanceReq ::= SEQUENCE {
  referencePointReq
                             SEQUENCE (SIZE (1..16)) OF OMA-LPPe-ReferencePointAssistanceReqElement,
OMA-LPPe-ReferencePointAssistanceReqElement ::= SEQUENCE {
   referencePointProvider OMA-LPPe-VendorOrOperatorID,
                                                                 OPTIONAL,
   mapDataReq
                              OCTET STRING
-- ASN1STOP
```

Conditional presence	Explanation
RequestPeriodicADWithU	The parameter shall be present in a new request or modified request for Periodic/Triggered
pdate	Assistance Data Transfer with Target Update. The field shall be omitted in other cases.
segmentedTransfeResume	This parameter shall be included when the target requests resumption of a segmented
	transfer of assistance data. No other assistance data shall then be requested.

OMA-LPPe-CommonIEsRequestAssistanceData field descriptions	
approximate-location	
This parameter provides an approximate location for the target device.	
assistanceContainerRequestList	
This field is used by the target to request proprietary assistance data.	

OMA-LPPe-CommonIEsRequestAssistanceData field descriptions

approximate-location

This parameter provides an approximate location for the target device.

requestPeriodicADwithUpdate

This field is used to request periodic/triggered assistance data session (accompanied by the request for the actual data).

periodicAD-session-ID

This field provides the periodic/triggered session ID assigned to the Periodic/Triggered Assistance Data Transfer with Update procedure.

segmentedADpreference

This field shall be included if the target prefers the server to use segmented transfer of assistance data. Values can indicate "use the basic method" or "use the basic method with resume capability".

segmentedADResume

The parameter is used to request resumption of an LPPe segmented transfer of assistance data following realease or failure and later restoration of the connection and any location session between the server and the target. The parameter includes the following fields:

```
segmentedAD-session-ID session ID assigned by the server for the segmented transfer next-segment-number segment number of next expected LPP Provide Assistance Data
```

referencePointAssistanceReq

This field is used by the target to specify the target preference for particular types of reference point in any subsequent assistance data sent by the server that includes one or more reference points.

typeOfADRequest

This field indicates whether this is an initial request for a new procedure, an update request where the previously agreed assistance delivery will continue if the request cannot be supported or an update request where the previously agreed assistance data delivery will be aborted if the request cannot be supported.

referencePointReg

This field provides a list of reference point types, in the order of preference. The first reference point type in the list is the most preferred type, etc.

referencePointProvider

This field defines the preferred reference point provider.

mapDataReq

This field, if present, indicates that map data is requested for any reference point assistance data provided later by the server to the target for the indicated provider. The content of the field is specific to the reference point provider and may indicate additional information on the map format or data requested.

OMA-LPPe-CommonlEsProvideAssistanceData

The OMA-LPPe-CommonIEsProvideAssistanceData carries common IEs for a ProvideAssistance Data message extension.

```
-- ASN1START
OMA-LPPe-CommonIEsProvideAssistanceData ::= SEQUENCE
   assistanceContainerList OMA-LPPe-AssistanceContainerProvideList
                                                                                  OPTIONAL,
                                      OMA-LPPe-ProvidePeriodicADwithUpdate
   providePeriodicADwithUpdate
                                                                                  OPTIONAL.
                                                               --Cond ProvidePeriodicADWithUpdate,
    segmentedADTransfer
                                      OMA-LPPe-SegmentedADTransfer
                                                                                  OPTIONAL,
                                                               --Cond segmentedTransferWithResume
   default-reference-point
                                       OMA-LPPe-ReferencePoint
                                                                                  OPTIONAL,
OMA-LPPe-ProvidePeriodicADwithUpdate ::= SEQUENCE {
   periodicAD-session-ID
                                 INTEGER (1..256),
                    OMA-LPPe-TypeOfADProvide,
    typeOfADProvide
OMA-LPPe-TypeOfADProvide ::= ENUMERATED {
```

Conditional presence	Explanation
ProvidePeriodicADWith	The parameter shall be present in a Provide Assistance Data for Periodic/Triggered Assistance
Update	Data Transfer with Update. The field shall be omitted in other cases.
segmentedTransferWithR	This parameter shall be present in each LPP Provide Assistance Data message sent to a target
esume	when a segmented transfer of assistance data with resume capability is either started or
	resumed.

OMA-LPPe-CommonIEsProvideAssistanceData field descriptions

assistanceContainerList

This field is used to deliver the requested vendor-/operator-specific assistance data.

providePeriodicADwithUpdate

This field is used in the periodic/triggered assistance data procedure to provide the session ID and the reason for providing the assistance data.

segmentedADTransfer

This parameter provides the following fields to support segmented transfer of assistance data with a resume capability.

segmentedAD-session-ID session ID assigned by the server which should be unique across all servers segment-number segment number starting from 1 and incremented by 1 in each successive LPP Provide Assistance Data message

default-reference-point

This field includes a default reference point applicable to other assistance data for which a reference point is associated. Usage of the default reference point is specified in the description of other applicable assistance data. The default reference point can also be provided to support location reporting relative to a reference point.

periodicAD-session-ID

This field provides the session ID assigned to the Periodic/Triggered Assistance Data Transfer with Update procedure.

typeOfADProvide

This field indicates whether this is a response to an initial request for a new procedure, normal delivery of periodic/triggered assistance data, a response to an update request from the target or an unsolicited server update.

OMA-LPPe-CommonlEsRequestLocationInformation

The OMA-LPPe-CommonIEsRequestLocationInformation carries common IEs for a Request Location Information message extension.

```
OMA-LPPe-RelativeLocationChange-Request
   relativeLocationChange-Request
                                                                                          OPTIONAL,
   localPositionRequest
                                       OMA-LPPe-LocalPositionRequest
                                                                                          OPTIONAL,
                                                                                          OPTIONAL,
   scheduledLocation-Request
                                       OMA-LPPe-ScheduledLocation-Request
   accessTypeRequest
                                       OMA-LPPe-AccessTypeRequest
                                                                                          OPTIONAL,
   {\tt segmentedLIpreference}
                                       ENUMERATED {useBasic, useResume, ...}
                                                                                          OPTIONAL,
   segmentedLIResume
                                       OMA-LPPe-SegmentedLIResume
                                                                                          OPTIONAL
                                                           --Cond segmentedTransferResume
OMA-LPPe-IP-Address-Request ::= SEQUENCE {
OMA-LPPe-RequestPeriodicLocInfoWithUpdate ::= SEQUENCE {
                               INTEGER (1..256),
   session-ID
   typeOfLocInfoRequest
                               OMA-LPPe-TypeOfLocInfoRequest,
OMA-LPPe-TypeOfLocInfoRequest ::= ENUMERATED {
   initialRequest,
   updateAndContinueIfUpdateFails,
   updateAndAbortIfUpdateFails,
OMA-LPPe-RelativeLocationChange-Request ::= SEQUENCE {
   numberOfChanges INTEGER (1..5)
                                             OPTIONAL,
OMA-LPPe-LocalPositionRequest ::= SEQUENCE {
                    ENUMERATED { localOptional, localMandatory, localOnly, ... },
   typeOfRequest
   referencePointReq
                                   SEQUENCE (SIZE (1..8)) OF
                                          OMA-LPPe-ReferencePointUniqueID
                                                                                  OPTIONAL,
}
OMA-LPPe-ScheduledLocation-Request ::= SEQUENCE {
   gnssTime GNSS-SystemTime
                                            OPTIONAL,
                                                              --Cond AtLeastOne
   networkTime
                      NetworkTime
                                              OPTIONAL,
                                                              --Cond AtLeastOne
                     NetworkTime
INTEGER (1..1024)
   relativeTime
                                                              --Cond AtLeastOne
                                              OPTIONAL,
                      INTEGER (1..1024)
                                             OPTIONAL,
   windowSize
OMA-LPPe-AccessTypeRequest ::= SEQUENCE {
OMA-LPPe-SegmentedLIResume ::= SEQUENCE {
   segmentedLI-session-ID INTEGER (1..256),
   next-segment-number
                               INTEGER (1..4096)}
-- ASN1STOP
```

Conditional presence	Explanation
RequestPeriodicLocInfo	The parameter shall be present in a new request or modified request for Periodic/Triggered
WithUpdate	Location Information Transfer with Target Update. The field shall be omitted in other cases.
AtLeastOne	At least one of these parameters shall be present
segmentedTransferResu	This parameter shall be included when the server requests resumption of a segmented transfer
me	of location information. No other location information shall then be requested.

OMA-LPPe-CommonIEsRequestLocationInformation field descriptions

iP-Address-Request

This parameter is included by the server to request the target to report its local IP addresses.

location Information Container Request

This parameter specifies the list of location information containers for a specified vendor or operator that the target should provide.

OMA-LPPe-CommonIEsRequestLocationInformation field descriptions

requestPeriodicLocInfoWithUpdate

This field is used to request periodic/triggered location information session (accompanied by the request for the actual location information).

relativeLocationChange-Request

This parameter is included by the server to request the target to report its relative change of location.

localPositionRequest

This field is included by the server to request or permit the target to report its location relative to a reference point. This request only applies when the target has information on one or more reference points and is reporting a location estimate and shall be ignored by the target when the target has no information on reference points or reports location measurements but not a location estimate.

scheduledLocation-Request

This parameter is included by the server to request the target to perform all requested location measurements and obtain any other requested location information (except for information that can be computed from other information) within a scheduled time window (see note) defined by the following parameters:

gnssTime absolute GNSS time of the start of the time window networkTime network time of the start of the time window

relativeTime relative Time in seconds from current time to the start of the time window. Current time is

defined as the time the message was received.

windowSize width of the time window in units of 10 ms; absence of this parameter implies best effort to

perform all measurements as close to the start time as possible

This parameter should not be included by the server and shall if present be ignored by the target if other LPP or LPPe parameters are present that require repeated (e.g. periodic or triggered) location information reporting by the target or if qos is present containing responseTime in *CommonIEsRequestLocationInformation* in the LPP Request Location Information. When gnssTime and networkTime are both present, the target shall give precedence to gnssTime if the referenced GNSS time is known to within 1ms but shall other otherwise give precedence to networkTime. The target shall give lowest preference to relativeTime when another start time is present that can be used (e.g. gnssTime is present and the target knows the associated GNSS time).

NOTE: it is required that measurement time be within the scheduled window. Measurement time refers to the time or times at which a measurement is valid - e.g. the time a measurement was completed or the time to which a measurement can reliably and accurately be adjusted.

access TypeRequest

This parameter is included by the server to request the access type or types currently in use by the target device.

segmentedLIpreference

This field shall be included if the server prefers the target to use segmented transfer of location information. Values can indicate "use the basic method" or "use the basic method with resume capability".

segmentedLIResume

The parameter is used to request resumption of an LPPe segmented transfer of location information following realease or failure and later restoration of the connection and any location session between the server and the target. The parameter includes the following fields:

segmentedLI-session-ID session ID assigned by the target for the segmented transfer next-segment-number segment number of next expected LPP Provide Location Information

session-ID

This field provides the periodic/triggered session ID assigned to the Periodic/Triggered Location information Transfer with Update procedure.

typeOfLocInfoRequest

This field indicates whether this is an initial request for a new procedure, an update request where the previously agreed location information delivery will continue if the request cannot be supported or an update request where the prevuiously agreed location information delivery will be aborted if the request cannot be supported.

OMA-LPPe-CommonIEsRequestLocationInformation field descriptions

numberOfChanges

This field indicates the number of relative changes of location to be reported by the target. The default if absent is one. The target shall report the indicated number of changes if available or, if not available, the number of changes that are available.

typeOfRequest

This field indicates whether local position reporting is an optional addition to reporting of absolute location, a mandatory addition to reporting of absolute location, or a mandatory alternative to absolute location (which shall then not be reported).

referencePointReq

This field, if included, specifies a list of desired reference points relative to which the subject location is requested in the order of preference. The first reference point in the list is the most preferred reference point, etc. Details of the reference points would have been provided to the target in previous assistance data. If no reference points are specified, the target may reports its location using any available reference point.

OMA-LPPe-CommonlEsProvideLocationInformation

The OMA-LPPe-CommonIEsProvideLocationInformation carries common IEs for a Provide Location Information message extension

```
-- ASN1START
OMA-LPPe-CommonIEsProvideLocationInformation ::= SEQUENCE {
                                       OMA-LPPe-HighAccuracy3Dposition
   highAccuracy3Dposition
                                                                                   OPTIONAL,
                                                               --Cond HighAccuracy
                                       OMA-LPPe-Local Position
   localPosition
                                                                                   OPTIONAL.
   highAccuracy3Dvelocity
                                       OMA-LPPe-HighAccuracy3Dvelocity
                                                                                   OPTIONAL,
                                                               --Cond HighAccuracy
    iP-Address-List
                                       OMA-LPPe-IP-Address-List
                                                                                   OPTIONAL,
   locationInformationContainer
                                       OMA-LPPe-LocationInformationContainer
                                                                                   OPTIONAL,
   providePeriodicLocInfoWithUpdate
                                       OMA-LPPe-ProvidePeriodicLocInfowithUpdate
                                                                                  OPTIONAL,
                                                                --Cond ProvidePeriodicLocInfoWithUpdate
                                       OMA-LPPe-RelativeLocationChangeList
   relativeLocationChangeList
                                                                                   OPTIONAL,
    scheduledLocation
                                       OMA-LPPe-ScheduledLocation
                                                                                   OPTIONAL
                                                               --Cond ScheduledLocationRequested
   accessTypes
                                       OMA-LPPe-AccessTypes
                                                                                  OPTIONAL,
   segmentedLITransfer
                                       OMA-LPPe-SegmentedLITransfer
                                                                                  OPTIONAL,
                                                               --Cond segmentedTransferWithResume
   locationInformationTimeStamp
                                       OMA-LPPe-TimeStamp
                                                                                   OPTIONAL,
OMA-LPPe-LocalPosition ::= SEOUENCE {
   referencePoint OMA-LPPe-ReferencePointUniqueID,
   subjectLocation
                               OMA-LPPe-RelativeLocation
                                                                               OPTIONAL,
OMA-LPPe-IP-Address-List ::= SEQUENCE (SIZE (1..maxIPAddress)) OF OMA-LPPe-IP-Address
maxIPAddress INTEGER ::= 5
OMA-LPPe-IP-Address ::= SEQUENCE {
   local-IP-Address
                     CHOICE
       iPv4
              BIT STRING (SIZE(32))
       iPv6
               BIT STRING (SIZE(128)),
       },
               OMA-LPPe-Bearer,
   bearer
                                   OPTIONAL,
   nat
               BOOLEAN
```

```
OMA-LPPe-Bearer ::= ENUMERATED {
   unknown,
    gsm,
   utran,
    lte,
   wlan,
   wimax,
   dsl,
   pktcable,
   other,
OMA-LPPe-ProvidePeriodicLocInfowithUpdate ::= SEQUENCE {
                       INTEGER (1..256),
   session-ID
    typeOfLocInfoProvide
                              OMA-LPPe-TypeOfLocInfoProvide,
OMA-LPPe-TypeOfLocInfoProvide ::= ENUMERATED {
    responseToInitialRequest,
   providePeriodicLocInfo,
   responseToServerUpdateRequest,
    targetUpdate,
OMA-LPPe-RelativeLocationChangeList ::= SEQUENCE (SIZE (1..maxRelativeLocation)) OF
                                                                       OMA-LPPe-RelativeLocationChange
{\tt OMA-LPPe-RelativeLocationChange} \ ::= \ {\tt SEQUENCE} \ \{
   relativeTime
                               INTEGER (0..65535)
                                                      OPTIONAL,
    transactionID
                                INTEGER (0..255)
                                                        OPTIONAL,
   relativeLocation
                               OMA-LPPe-RelativeLocation,
                      INTEGER ::= 5
maxRelativeLocation
OMA-LPPe-ScheduledLocation ::= SEQUENCE {
   disposition ENUMERATED {withinWindow,
                               outsideWindowOrNoWindow,
                               notSupportedDueToNoCapability,
                               notSupportedDueToNoTimeReference,
                                notSupportedDueToConflictWithAnotherRequest,
                               \verb|notSupportedForOtherReasons|,\\
    actualWindow SEQUENCE {
                   INTEGER (-512..511),
       start
       duration INTEGER (0..2047)
                                           OPTIONAL.
    }
OMA-LPPe-AccessTypes ::= SEQUENCE {
   accessTypeUnknown
                                                                OPTIONAL,
   fixedAccessTypes
                               OMA-LPPe-FixedAccessTypes
                                                               OPTIONAL,
   wirelessAccessTypes
                               OMA-LPPe-WirelessAccessTypes
                                                               OPTIONAL,
OMA-LPPe-SegmentedLITransfer ::= SEQUENCE {
   segmentedLI-session-ID
                                   INTEGER (1..256),
                     INTEGER (1..4096),
   segment-number
OMA-LPPe-TimeStamp ::= CHOICE {
                      GNSS-SystemTime,
   gnssTime
    networkTime
                       NetworkTime,
                       INTEGER (0..1024),
   relativeTime
```

2011 Open Mobile Alliance Ltd. All Used with the permission of the Open Mobile Alliance Ltd. under the terms as stated in this document.

Reserved.

Rights

-- ASN1STOP

Conditional presence	Explanation
<i>HighAccuracy</i>	This field shall be present, when providing high accuracy position/velocity, i.e. when the
	highAccuracyMethodRequested is set true in AGNSS-PositioningInstructions.
ProvidePeriodicLocInfo	The parameter shall be present in a Provide Location Information for Periodic/Triggered
WithUpdate	Assistance Data Transfer with Target Update. The field shall be omitted in other cases.
ScheduledLocationReque	The parameter shall be present in the first or only response to an LPP Request Location
sted	Information if scheduledLocation-Request was included by the server in OMA-LPPe-
	CommonIEsRequestLocationInformation.
segmentedTransferWithR	This parameter shall be present in each LPP Provide Location Information message sent to a
esume	server when a segmented transfer of location information with resume capability is either
	started or resumed.

OMA-LPPe-CommonIEsProvideLocationInformation field descriptions

highaccuracy3Dposition

This field provides a high accuracy location estimate. This field shall be used to deliver the location estimate in case the server requested high accuracy GNSS method.

localPosition

This field provides a subject location in a local coordinate system, whose origin is defined by a reference point. This field may only be included when a target provides a location estimate (e.g. shall not be provided when a target provides location measurements). The field may be provided in addition to or instead of an absolute location estimate as specified in an *OMA-LPPe-CommonIEsRequestLocationInformation* message in the case of a solicited response.

highaccuracy3Dvelocity

This field provides a high accuracy velocity estimate. This field shall be used to deliver the velocity estimate in case the server requested high accuracy GNSS method.

iP-Address-List

This parameter provides a list of one or more local IP addresses assigned to the target for a particular bearer.

locationInformationContainer

This parameter carries vendor-/operator-specific location information.

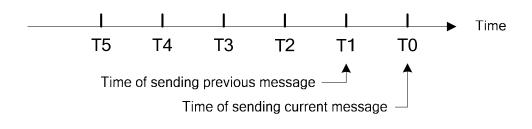
provide Periodic Loc Info With Update

This field is used to provide periodic/triggered location information session (accompanied by the provide for the actual data).

relativeLocationChangeList

This parameter provides a list of one or more consecutive relative changes in the location of the target device. The changes are relative to the times T0, T1, T2, T3 etc. when the target previously sent LPP Provide Location Information messages to the server. Here T0 represents the time of sending of the most recent LPP Provide Location Information message – i.e. the one carrying the relative changes in location; T1 represents the time of sending of the previous LPP Provide Location Information message – i.e. the one sent by the target immediately prior to T0; T2 represents the time of sending of the LPP Provide Location message sent by the target immediately prior to T1 etc.. A segmented series of LPP Location Information messages sent by the target at almost the same time counts as one message and one time. The list of location changes sent by the target is ordered with the first change giving the target location at T0 relative to the reference location of the target at T1, the second change giving the target location at T1 relative to the reference location of the target at T2 etc. This information can be used by the server to obtain or improve the absolute location of the target – e.g. when the target is unable to provide other location information for some temporary duration.

LocChangeList=(LocChange (T0-T1), LocChange (T1-T2),)



OMA-LPPe-CommonIEsProvideLocationInformation field descriptions

scheduledLocation

This parameter indicates the degree to which a scheduled location request was supported and contains the following fields.

disposition

indicates whether all returned location information was obtained within the requested time window or was obtained outside the window (including the case where no window was provided) or whether the request could not be supported due to no capability, no available time reference, conflict with another request or for some other reason.

actualWindow

indicates the precise window within which all measurements and location were actually obtained when a disposition value of "outsideWindowOrNoWindow" is provided. The window is defined by a start time relative to the requested start time in units of 10 ms and a duration rounded up to a multiple of 10 ms with zero indicating interpolation or extrapolation to the exact start time. This field shall be provided if applicable and available and if the actual window can be accurately encoded. The field shall be omitted if the window start time or duration falls outside the allowed range.

access Types

This parameter provides the access type or types currently being used by the target device. The following fields can be included:

accessTypeUnknown this field shall be included if the target cannot determine the access type in use – e.g.

if the target is using a separate wireless or wireline modem of unknown type.

fixedAccessTypes this field indicates the fixed access type or types currently in use by the target and

shall be included if the target is using one or more fixed access types

wirelessAccessTypes this field indicates the wireless access type or types currently in use by the target and shall be included if the target is using one or more wireless access types

segmentedLITransfer

This parameter provides the following fields to support segmented transfer of location information with a resume capability.

segmentedLI-session-ID session ID assigned by the target which should be unique within the target segment-number segment number starting from 1 and incremented by 1 in each successive LPP Provide Location Information message

referencePoint

This field identifies the reference point for the subject location.

subjectLocation

This field defines the subject location relative to the reference point. If this field is absent, the subject location coincides with the reference point location.

local-IP-Address

This parameter provides a local IPv4 or IPv6 address assigned to the target.

bearer

This parameter provides the bearer associated with a particular IP address.

nat

This parameter indicates whether Network Address Translation (NAT) is used or may be used for a particular IP address (TRUE) or whether NAT is not used (FALSE). The default if not included is FALSE.

session-ID

This field provides the periodic/triggered session ID assigned to the Periodic/Triggered Location Information Transfer with Update procedure.

typeOfLocInfoProvide

This field indicates whether this is a response to an initial request for a new procedure, normal delivery of periodic/triggered location information, a response to an update request from the server or a unsolicited target update.

relativeTime

This field indicates the timespan in units of 0.1 seconds over which a reported relative change in location is measured. When multiple relative changes in location are reported, the corresponding timespans shall be contiguous (i.e. each time span shall begin at the instant that the previous timespan ends).

OMA-LPPe-CommonIEsProvideLocationInformation field descriptions

transactionID

This field provides the LPP transaction ID that was used for the first or only LPP Provide Location Information message that was sent by the target when it occupied the reference location for a reported relative change in location. The indicated LPP Provide Location Information may have provided the server with the absolute value of this reference location (either directly or via measurements). Providing the transaction ID may help the server identify the particular Provide Location Information message (and hence the reference location) if there may otherwise be ambiguity. This parameter is optional and shall be provided if available.

relativeLocation

This parameter provides the relative change in location,

locationInformationTimestamp

This parameter provides the time or, when a time period is applicable, the most recent time for which the provided measurements or location estimate are valid. The parameter allows the following alternatives listed in priority order (highest priority first) with the highest priority alternative that is available being provided:

gnssTime absolute GNSS time

networkTime network time for network known by the target to be associated with the server. In all other

cases network time shall have lowest priority.

relativeTime time interval in seconds between the measurement(s) and the transmission of this information

by the target

This parameter should not be included when all the included measurements and/or location estimate include their own timestamp(s). If the parameter is included and an included measurement or location estimate has its own timestamp, the latter shall have precedence. If the parameter is not included and an included measurement or location estimate does not have its own timestamp, the timestamp shall be assumed to be the time of location information transmission from the target.

OMA-LPPe-CommonlEsAbort

The *OMA-LPPe-CommonIEsAbort* carries common IEs for an Abort message extension.

Conditional presence	Explanation
periodicWithUpdate	The parameter shall be present when a procedure for either Periodic/Triggered Transfer of
	Assistance Data with Update or Periodic/Triggered Transfer of Location Information with Update is aborted.

OMA-LPPe-CommonlEsError

The OMA-LPPe-CommonIEsError carries common IEs for an Error message extension.

```
-- ASN1START

OMA-LPPe-CommonIEsError ::= SEQUENCE {
    ...
}

-- ASN1STOP
```

6.5 Positioning method IEs

Positioning method information elements are IEs included in the positioning method specific IEs in the corresponding messages.

6.5.1 AGNSS Positioning

6.5.1.1 AGNSS Assistance Data

OMA-LPPe-AGNSS-ProvideAssistanceData

The OMA-LPPe-AGNSS-ProvideAssistanceData is used to provide assistance for UE-based and UE-assisted AGNSS-based methods.

OMA-LPPe-AGNSS-CommonAssistData

The OMA-LPPe-AGNSS-CommonAssistData is used to provide GNSS-independent assistance for UE-based and UE-assisted AGNSS-based methods.

OMA-LPPe-AGNSS-GenericAssistData

The OMA-LPPe-AGNSS-GenericAssistanceData is used to provide GNSS-dependent assistance for UE-based and UE-assisted AGNSS-based methods.

```
-- ASN1START
OMA-LPPe-AGNSS-GenericAssistData ::= SEQUENCE (SIZE (1..16)) OF OMA-LPPe-AGNSS-GenericAssistDataElement
OMA-LPPe-AGNSS-GenericAssistDataElement ::= SEQUENCE {
   gnss-ID
                                    GNSS-ID,
    wideAreaIonoSurfacePerSVlist
                                    OMA-LPPe-AGNSS-WideAreaIonoSurfacePerSVlist OPTIONAL,
                                    OMA-LPPe-AGNSS-MechanicsForAllSVs
   mechanicsForAllSVs
    dcbsForAllSVs
                                    OMA-LPPe-AGNSS-DCBsForAllSVs
                                                                                OPTIONAL,
                                    OMA-LPPe-AGNSS-NavModelDegradationModelList OPTIONAL,
   navModelDegradationModel
                                    OMA-LPPe-AGNSS-CCPassistGenericProvide
                                                                                OPTIONAL, --Cond CCP
    ccpAssistProvide
                                                                            OPTIONAL,
   navModelList
                                    OMA-LPPe-AGNSS-NavModelList
-- ASN1STOP
```

Conditional presence	Explanation
CCP	The field is mandatory present, when providing continuous carrier phase assistance and
	reference time is included in the IE AGNSS-CCPassistCommonProvide. Otherwise the field
	shall not be present.

OMA-LPPe-AGNSS-GenericAssistData field descriptions
gnss-ID
This field specifies the GNSS ID of the satellite system for which data is being provided.

6.5.1.2 AGNSS Assistance Data Elements

OMA-LPPe-AGNSS-lonosphericModel

The IE *OMA-LPPe-AGNSS-IonosphericModel* is used by the location server to provide local parameters to model the propagation delay of the GNSS signals through the ionosphere. Proper use of these fields allows a single-frequency GNSS receiver to remove parts of the ionospheric delay from the pseudorange measurements. The well-known Klobuchar ionospheric model is supported with the fields for the spatial and temporal validity. The parameters of the model can be localized where appropriate. The ionospheric storm indication reports the level of ionospheric activity in the region.

Periodic models, on the other hand, are based on the real-time GNSS observations and thus updated frequently to the target. The supported models include Wide Area Ionosphere Surface corrections that are provided to the target using the periodic AD procedure.

```
commonProvide OMA-LPPe-AGNSS-WideAreaIonoSurfaceCommon,
...
},
...
}
-- ASN1STOP
```

OMA-LPPe-AGNSS-IonosphericModel field descriptions

localKlobucharModelList

This field carries parameters related to localized Klobuchar model.

ionoStormIndication

This field carries information on the ionosphere conditions in the area.

waIono

This field carries the periodic wide area ionosphere corrections. The field carries

controlParameters: Control parameters of the periodic wide area ionosphere correction surface. This is a response

to the IE OMA-LPPe-AGNSS-WideArealonoSurfaceControlParametersRequest or a server-

side update to the control parameters.

commonProvide: Common part of the WA Iono assistance data

OMA-LPPe-AGNSS-LocalKlobucharModelList

The *OMA-LPPe-AGNSS-LocalKlobucharModelList* consists of multiple local Klobuchar models. The list can consist of up to 16 models. For instance, seven subsequent models, each with validity time of one hour, would result in totally seven hours of valid ionospheric model.

The local ionospheric model is given for the last known location of the target. It's possible that there are several valid models for the target location, or that the target location uncertainty area is so large that the area includes more than one model. In this case, the server can provide the target with multiple models, and the target makes the decision which model to use.

```
-- ASN1START
OMA-LPPe-AGNSS-LocalKlobucharModelList ::= SEQUENCE (SIZE(1..16)) OF
                                               OMA-LPPe-AGNSS-LocalKlobucharModelElement
OMA-LPPe-AGNSS-LocalKlobucharModelElement ::= SEQUENCE {
                 OMA-LPPe-ValidityArea,
    validityArea
    klobucharModel SEQUENCE (SIZE(1..8)) OF OMA-LPPe-AGNSS-LocalKlobucharModel,
OMA-LPPe-AGNSS-LocalKlobucharModel ::= SEQUENCE {
    validityPeriod OMA-LPPe-ValidityPeriod,
    alfa0
             INTEGER (-128..127),
    alfa1
                   INTEGER (-128..127),
                   INTEGER (-128..127),
    alfa2
    alfa3
                   INTEGER (-128..127),
    beta0
                   INTEGER (-128..127),
                   INTEGER (-128..127),
    beta1
                   INTEGER (-128..127),
    beta2
                   INTEGER (-128..127),
    beta3
-- ASN1STOP
```

OMA-LPPe-AGNSS-LocalKlobucharModel field descriptions

OMA-LPPe-AGNSS-LocalKlobucharModel field descriptions

validityArea

This field specifies the validity area of the local Klobuchar model parameters. Representation of the validity area is described in Appendix C.1. The interpretation of the validity area is such that in case the target is within the validity area, the target may utilize the model.

validityPeriod

This field specifies the start time and duration of the model validity period.

alpha0

This field specifies the α_0 parameter of the Klobuchar model.

Scale factor 2⁻³⁰ seconds.

alpha1

This field specifies the α_1 parameter of the Klobuchar model.

Scale factor 2⁻²⁷ seconds/semi-circle.

alpha2

This field specifies the α_2 parameter of the Klobuchar model.

Scale factor 2⁻²⁴ seconds/semi-circle².

alpha3

This field specifies the α_3 parameter of the Klobuchar model.

Scale factor 2⁻²⁴ seconds/semi-circle³.

hatal

This field specifies the β_0 parameter of the Klobuchar model.

Scale factor 2¹¹ seconds.

beta1

This field specifies the β_1 parameter of the Klobuchar model.

Scale factor 2¹⁴ seconds/semi-circle.

hota?

This field specifies the β_2 parameter of the Klobuchar model.

Scale factor 2¹⁶ seconds/semi-circle².

beta3

This field specifies the β_3 parameter of the Klobuchar model.

Scale factor 2¹⁶ seconds/semi-circle³.

OMA-LPPe-AGNSS-lonoStormIndication

The IE *OMA-LPPe-AGNSS-IonoStormIndication* provides the capability to carry ionospheric activity warnings to the target. In the IE *OMA-LPPe-AGNSS-IonoStormIndication* the area is given as a grid, coded in the same way as the IE *OMA-LPPe-ValidityArea*, but instead of valid/non-valid –indications for the regions, the level of ionospheric activity in the region is indicated. The usage and the NOAA scale are explained in Appendix C.2. The ionospheric storm indication should be given for a sufficiently large area around the target.

In case the server provides several models, each for a different time period, the validity area stays the same.

OMA-LPPe-AGNSS-IonoStormIndication field descriptions

area

This field specifies the area for which ionosphere storm indications are given. See Appendix C.1. and C.2 for further information

stormlist

This field provides information on the ionospheric activity in the area defined by *area*.

validityPeriod

This field specifies the time interval over which the storm data is valid.

rleListIono

This field specifies the ionospheric activity in the region.

ionoIndex

This field specifies the level of ionospheric activity as explained in Appendix C.2.

regionCount

This field indicates the number of subsequent regions with the same level of ionospheric activity. See Appendix C.2 for further information.

– OMA-LPPe-AGNSS-WideArealonoSurfaceControlParametersProvide

The IE *OMA-LPPe-AGNSS-WideAreaIonoSurfaceControlParametersProvide* carries the control parameters of the periodic Wide Area ionosphere surface corrections.

Wide Area Ionosphere correction surface is another approach for providing ionosphere correction data to the target. Here real time ionosphere corrections are estimated by, say, a wide area reference station network. Ionosphere delay is calculated for each satellite by all the stations and a second-order interpolation model is estimated. The model is exploited by the target to estimate the ionosphere delay at the target position. The wide area corrections approach reduces the ionosphere residual to the decimetre-level.

The wide area ionosphere corrections are provided using the periodic AD framework. The framework handles the periodic AD session control by the inclusion of periodic AD session ID in each LPPe provide/request AD message that carries periodic AD. The WA Iono level control, on the other hand, provides the request mechanism as well the provision of the duration of the session, rate of the deliveries, the model reference position and the validity area.

The model is provided to the vicinity of the target so that the model reference position is as close to the last known location of the target as possible. The target location must at least lie within the validity area of the model. In case the target is moving out of the validity area, the target may update its location to the server, in which case the server may update the WA iono model control parameters to the target using the update procedure.

```
}
-- ASN1STOP
```

Conditional presence	Explanation
FirstOrDurModify	This field is mandatory present, when providing a first message of a new WA Iono AD
	session or when providing the modification of the duration. Otherwise it is not present.
FirstOrRateModify	This field is mandatory present, when providing a first message of a new WA Iono AD
	session or when providing the modification of the rate. Otherwise it is not present.
FirstOrPosModify	This field is mandatory present, when providing a first message of a new WA Iono AD
	session or when providing the modification of the reference position. Otherwise it is not
	present.
FirstOrAreaModify	This field is mandatory present, when providing a first message of a new WA Iono AD
	session or when providing the modification of the validity area. Otherwise it is not present.

OMA-LPPe-AGNSS-WideAreaIonoSurfaceControlParametersProvide field desccription	
duration	
This field specifies the length of the continuous periodic assistance session.	
rate	
This field specifies the interval between the assistance data deliveries in seconds.	
referencePosition	
This field specifies the reference postion of ionospheric delay model according to WGS84 coordinates system	
validityArea	
This field specifies the validity area of the ionospheric interpolation model estimated by a wide area reference network.	
The interpretation of the validity area is such that in case the target is within the validity area, the target may utilize the	

model.

OMA-LPPe-AGNSS-WideArealonoSurfaceCommon

The IE *OMA-LPPe-AGNSS-WideAreaIonoSurfaceCommon* carries the common parameters of the periodic Wide Area ionosphere surface AD.

```
OMA-LPPe-AGNSS-WideAreaIonoSurfaceCommon field desccription

validityPeriod

This field defines the validity period of the widea area ionosphere correction.
```

OMA-LPPe-AGNSS-WideArealonoSurfacePerSVlist

The *OMA-LPPe-AGNSS-WideAreaIonoSurfacePerSVlist* consist of second order correction surface coefficients for each visible SV. The use of the model is explained in Appendix C.3. For more information on the usage, refer to *OMA-LPPe-AGNSS-WideAreaIonoSurfaceControlParametersProvide*. Calculating the delay using the parameters and the formula presented in Appendix C.3, yields the slant delay directly, i.e. there is no need to apply further scaling factors.

Wide Area Ionosphere Correction Surface is provided for each visible SV in each GNSS constellation for which corrections are requested. Visible in this context means an SV that can be observed within the validity area of the correction surface.

This IE is always accompanied by the IE *OMA-LPPe-AGNSS-WideAreaIonoSurfaceCommon* in the common part of the AGNSS AD delivery.

```
-- ASN1START
OMA-LPPe-AGNSS-WideAreaIonoSurfacePerSVlist ::=
                               SEQUENCE (SIZE (1..64)) OF OMA-LPPe-AGNSS-WideAreaIonoSurfacePerSVelement
OMA-LPPe-AGNSS-WideAreaIonoSurfacePerSVelement ::= SEQUENCE {
    svID
             SV-ID,
             INTEGER (0..8191),
    a0
    е1
            INTEGER (-4096..4095),
    n1
             INTEGER (-4096..4095),
    e2
            INTEGER (-4096..4095) OPTIONAL, --Cond SecondOrder
             INTEGER (-4096..4095) OPTIONAL, --Cond SecondOrder INTEGER (-4096..4095) OPTIONAL, --Cond SecondOrder
    n2
    en
-- ASN1STOP
```

Conditional presence	Explanation
SecondOrder	The field is mandatory present if the 2 nd -order model is being provided, otherwise it is not
	present.

OMA-LPPe-AGNSS-WideAreaIonoSurfacePerSVelement field desccription	
svID	
This field specifies the SV for which correction is applicable.	
$ a\theta $	
This parameter specifies the ionospheric delay for the SVat the reference position.	
Scale factor 0.1 TECU.	
el el	
This parameter describes the ionosphere first order dependency eastward from the origin.	
Scale factor 0.001 TECU/km.	
n1	
This parameter describes the ionosphere first order dependency northward from the origin.	
Scale factor 0.001 TECU/km.	
e2	
This parameter describes the ionosphere second order dependency eastward from the origin.	
Scale factor 10 ⁻⁵ TECU/km ² .	
n^2	
This parameter describes the ionosphere second order dependency northward from the origin.	
Scale factor 10^{-5} TECU/km ² .	
en	
This parameter describes the ionosphere second order dependency cross-term.	
Scale factor 10 ⁻⁵ TECU/km ² .	

OMA-LPPe-AGNSS-TroposphereModel

The IE *OMA-LPPe-AGNSS-TroposphereModel* is used by the location server to provide local parameters to model the propagation delay of the GNSS signals through the troposphere. Proper use of these fields allows a GNSS receiver to remove parts of the tropospheric delay from the pseudorange measurements.

There are two different parameter set options: One that provides the zenith troposphere delay components determined in a given location and the needed parameters to adjust the delay to the target's altitude. The other parameter set provides the surface pressure and optionally temperature that allow the target to compute the tropospheric delay using one of the known atmosphere models, such as the Hopfield or Saastamoinen model. Both parameter sets include the mapping function parameters that are used to map the zenith delay into the slant delay according to the satellite elevation angle.

Up to 64 parameter sets can be provided. For instance, if the target indicates that it supports multiple grid points, data can be provided for four different grid points around the target, and for four different time periods for each of the locations. If only one grid point is provided, it shall be the grid point that is closest to the last known position of the target. For the case of multiple grid points, the server chooses the points in the order of growing distance from the last known position.

OMA-LPPe-AGNSS-LocalTroposphereDelayList

The IE *OMA-LPPe-AGNSS-LocalTropospherDelayList* is used to remove the troposphere delay from the pseudorange measurements. The main component of the local troposphere delay is the hydrostatic zenith delay. Optionally, also wet zenith delay and parameters to adjust these delay components to the user level can be given to provide a higher accuracy. Also gradients to North- and East- directions can be provided to compensate for azimuthal asymmetry of the tropospheric delay. The use of the parameters and of the mapping function are explained in Appendix C.4.

```
-- ASN1START
OMA-LPPe-AGNSS-LocalTroposphereDelayList ::= SEQUENCE (SIZE(1..8)) OF
                                                         OMA-LPPe-AGNSS-LocalTroposphereDelayAreaElement
OMA-LPPe-AGNSS-LocalTroposphereDelayAreaElement ::= SEQUENCE {
    validityArea
                                OMA-LPPe-ValidityArea,
    refAltitude
                                INTEGER (-1000..8192)
                                                         OPTIONAL,
   gradientReferencePosition Ellipsoid-Point
                                                         OPTIONAL,
                                SEQUENCE (SIZE(1..8)) OF
    delayList
                                        OMA-LPPe-AGNSS-LocalTroposphereDelayTimeElement,
OMA-LPPe-AGNSS-LocalTroposphereDelayTimeElement ::= SEQUENCE {
    validityPeriod
                                OMA-LPPe-ValidityPeriod,
    zh0
                                INTEGER (0..4095),
    eh
                                INTEGER (0..4095)
                                                         OPTIONAL,
                                INTEGER (0..4095)
    zw0
                                                         OPTIONAL,
    ew
                                INTEGER (0..4095)
                                                         OPTIONAL,
   αN
                                INTEGER (-8192..8191) OPTIONAL,
```

```
gE INTEGER (-8192..8191) OPTIONAL,
mappingFunctionParameters OMA-LPPe-AGNSS-MappingFunctionParameters,
...
}
-- ASN1STOP
```

OMA-LPPe-AGNSS-LocalTroposphereDelayList field descriptions

validityArea

This field specifies the geographical validity area of the local troposphere model parameters.

refAltitude

This field specifies the reference altitude (from nominal sea level, EGM96) at which the delay measurements are made. The field is optional, and if it is not included, the reference altitude is the zero nominal sea level.

The scale factor is 1m.

gradientReferencePosition

This field specifies the origin for the spatial gradients gN and gE. If absent, the origin is taken as the middle point of the validity area.

delayList

This field species the troposphere delays.

validityPeriod

This field specifies the start time and duration of the local troposphere parameters validity period.

7h0

Parameter Z_{h0} is the hydrostatic zenith delay (meters), measured at the reference altitude level.

The scale factor is 2^{-10} m.

eh

Parameter e_h is the exponential fit parameter (1/m) for scaling Z_{h0} to the target altitude.

The scale factor is 2^{-20} (1/m).

zw0

Parameter Z_{w0} is the wet zenith delay (meters), measured at the reference altitude level.

The scale factor is 2⁻¹⁰ m.

ew

Parameter e_w is the exponential fit parameter (1/m) for scaling Z_{w0} to the target altitude.

The scale factor is 2^{-20} (1/m).

gN

 G_N is the gradient parameter (m) in North direction of the azimuthally asymmetric part of the tropospheric slant delay. The scale factor is 2^{-7} m.

gE

 G_E is the gradient parameter (m) in East direction of the azimuthally asymmetric part of the tropospheric slant delay. The scale factor is 2^{-7} m.

mappingFunctionParameters

Coefficients of the mapping functions.

OMA-LPPe-AGNSS-LocalSurfaceParametersList

The IE *OMA-LPPe-AGNSS-LocalSurfaceParametersList* is used for providing the target with the surface atmospheric pressure and optionally temperature at a location close to the target. These parameters are the input to a chosen troposphere delay model, such as the Hopfield or Saastamoinen model, to calculate the zenith tropospheric delay. The mapping function parameters are used as described in Appendix C.4.

```
-- ASN1START

OMA-LPPe-AGNSS-LocalSurfaceParametersList ::= SEQUENCE (SIZE(1..8)) OF

OMA-LPPe-AGNSS-LocalSurfaceParametersAreaElement

OMA-LPPe-AGNSS-LocalSurfaceParametersAreaElement ::= SEQUENCE {
```

```
validityArea
                                OMA-LPPe-ValidityArea,
                                INTEGER (-1000..8192)
                                                        OPTIONAL.
    refaltitude
                              Ellipsoid-Point
    gradientReferencePosition
                                                        OPTIONAL,
                                SEQUENCE (SIZE(1..8)) OF
   parameterList
                                        OMA-LPPe-AGNSS-LocalSurfaceParametersTimeElement,
}
OMA-LPPe-AGNSS-LocalSurfaceParametersTimeElement ::= SEQUENCE {
   validityPeriod
                               OMA-LPPe-ValidityPeriod,
                                INTEGER (-1024..1023),
   pressure
    pressureRate
                                INTEGER (-128..127),
                                INTEGER (-128..127)
                                                        OPTIONAL,
   gN-pressure
                                INTEGER (-128..127)
                                                        OPTIONAL,
    qE-pressure
                                INTEGER (-64..63)
                                                        OPTIONAL,
    temperature
                                INTEGER (-16..16)
    temperatureRate
                                                        OPTIONAL.
                                INTEGER (-8..7)
                                                        OPTIONAL,
    gN-temperature
                                                        OPTIONAL,
    gE-temperature
                                INTEGER (-8..7)
                               OMA-LPPe-AGNSS-MappingFunctionParameters,
   mappingFunctionParameters
-- ASN1STOP
```

OMA-LPPe-AGNSS-LocalSurfaceParametersList field descriptions

validityArea

This field specifies the geographical validity area of the local troposphere model parameters.

ref Altitude

This field specifies the reference altitude (from nominal sea level, EGM96) at which the surface measurements are made. The field is optional, and if it is not included, the reference altitude is the zero nominal sea level EGM96.

The scale factor is 1m.

gradientReferencePosition

This field specifies the origion for the spatial gradients gN and gE. If absent, the origin is taken as the middle point of the validity area.

parameterList

This field species the surface parameters.

validityPeriod

This field specifies the start time and duration of the surface parameter validity period.

pressure

Local atmospheric pressure measurement (hPa) at the altitude given by refAltitude.

The scale factor is 0.1 hPa. The value is added to the nominal pressure of 1013hPa.

pressureRate

Rate of change of pressure. When calculating the pressure, the origin of time is the begin time of the validity period. The scale factor is 10 Pa/hour,

gN-pressure

This field specifies the northward gradient of the atmospheric pressure. If this field is present, but gE is not given, the Eastward gradient is zero.

Scale factor 10 Pa/km.

gE-pressure

This field specifies the eastward gradient of the atmospheric pressure. If this field is present, but gN is not given, the Nothward gradient is zero.

Scale factor 10 Pa/km.

temperature

Local temperature measurement at the reference altitude *refAltitude*.

The scale factor 1K. The value is added to 273K.

temperatureRate

Local temperature change rate.

The scale factor 1K/hour.

OMA-LPPe-AGNSS-LocalSurfaceParametersList field descriptions

gN-temperature

This field specifies the northward gradient of the temperature. If this field is present, but gE is not given, the Eastward gradient is zero.

Scale factor 1 K/km.

gE-temperature

This field specifies the eastward gradient of the temperature. If this field is present, but gN is not given, the Nothward gradient is zero.

Scale factor 1 K/km.

mapping Function Parameters

Coefficients of the mapping functions.

OMA-LPPe-AGNSS-MappingFunctionParameters

The IE *OMA-LPPe-AGNSS-MappingFunctionParameters* is used for scaling the tropospheric zenith delay to the slant delay given by the satellite elevation angle. The mapping function parameters are used as described in Appendix C.4.2.

```
-- ASN1START
OMA-LPPe-AGNSS-MappingFunctionParameters ::= SEQUENCE {
                                 INTEGER (0..16383),
    ah
                                 INTEGER (0..16383)
                                                           OPTIONAL.
    bh
    ch
                                 INTEGER (0..16383)
                                                           OPTIONAL,
    aw
                                 INTEGER (0..16383)
                                                           OPTIONAL,
    bw
                                 INTEGER (0..16383)
                                                           OPTIONAL,
                                 INTEGER (0..16383)
                                                           OPTIONAL,
    CW
-- ASN1STOP
```

OMA-LPPe-AGNSS-MappingFunctionParameters field descriptions

ah

a_h is the a-coefficient of the hydrostatic mapping function.

Scale factor 2⁻¹⁴.

bh

b_h is the b-coefficient of the hydrostatic mapping function.

Scale factor 2⁻¹⁴.

ch

c_h is the c-coefficient of the hydrostatic mapping function.

Scale factor 2⁻¹⁴.

aw

a_w is the a-coefficient of the wet mapping function.

Scale factor 2⁻¹⁴.

bw

b_w is the b-coefficient of the wet mapping function.

Scale factor 2⁻¹⁴.

cu

c_w is the c-coefficient of the wet mapping function.

Scale factor 2⁻¹⁴.

OMA-LPPe-AGNSS-AltitudeAssistanceList

The IE *OMA-LPPe-AGNSS-AltitudeAssistanceList* is used for providing the target device with the surface atmospheric pressure and reference altitude measured in a location close to the target. A target device equipped with a barometer can use these values to deduce its own altitude. When multiple Area Elements are provided, they shall all have different validity areas (overlap of validity areas is allowed, though) or shall carry pressure assistance for different validity periods.

```
-- ASN1START
OMA-LPPe-AGNSS-AltitudeAssistanceList ::= SEQUENCE (SIZE(1..8)) OF
                                                       OMA-LPPe-AGNSS-AltitudeAssistanceAreaElement
OMA-LPPe-AGNSS-AltitudeAssistanceAreaElement ::= SEQUENCE {
    validityArea
                               OMA-LPPe-ValidityArea,
    qradientReferencePosition EllipsoidPointWithAltitudeAndUncertaintyEllipsoid
    refAltitude
                               INTEGER (-1000..8192)
                               SEQUENCE (SIZE(1..16)) OF OMA-LPPe-AGNSS-PressureAssistanceElement,
   pressureAssistanceList
OMA-LPPe-AGNSS-PressureAssistanceElement ::= SEQUENCE{
                       OMA-LPPe-ValidityPeriod,
   validityPeriod
    pressure
                               INTEGER (-1024..1023),
   pressureRate
                               INTEGER (-128..127)
                                                       OPTIONAL,
                               INTEGER (-128..127)
    gN
                                                       OPTIONAL.
    gΕ
                               INTEGER (-128..127)
                                                       OPTIONAL,
 - ASN1STOP
```

OMA-LPPe-AGNSS-AltitudeAssistanceList field descriptions

validityArea

This field specifies the geographical validity area of the altitude assistance.

gradientReferencePosition

This field specifies the origin for the spatial gradients gN and gE. If absent, the origin is taken as the middle point of the validity area.

refAltitude

This field specifies the reference altitude (from nominal sea level, [EGM96]) at which the surface measurements are made. The field is optional, and if it is left out, the reference altitude is the zero nominal sea level.

The scale factor is 1m.

pressureAssistanceList

This field specifies the set of pressure assistance elements for different periods of time.

validityPeriod

This field specifies the start time and duration of the altitude assistance validity period.

pressure

Local atmospheric pressure measurement (hPa) at the altitude given by *refAltitude*.

The scale factor is 10 Pa. The value is added to the nominal pressure of 1013hPa.

pressureRate

Rate of change of pressure. When calculating the pressure, the origin of time is the begin time of the validity period.

The scale factor is 10 Pa/hour,

gN

This field specifies the northward gradient of the atmospheric pressure.

Scale factor 10 Pa/km.

σE

This field specifies the eastward gradient of the atmospheric pressure.

Scale factor 10 Pa/km.

OMA-LPPe-AGNSS-SolarRadiation

The IE OMA-LPPe-AGNSS-SolarRadiation is used to provide information on the solar radiation intensity.

```
-- ASN1START
OMA-LPPe-AGNSS-SolarRadiation ::= SEQUENCE {
   solarRadiation
                             INTEGER (1000..2000),
-- ASN1STOP
```

OMA-LPPe-AGNSS-SolarRadiation field descriptions

solar Radiation

This field specifies the solar radiation at one AU from the Sun. Scale factor 1 Wm⁻²

OMA-LPPe-AGNSS-MechanicsForAllSVs

The OMA-LPPe-AGNSS-MechanicsForAllSVs information element lists the satellite antenna phase center offsets for each of the SVs in the GNSS defined by GNSS-ID. Information on the use of phase center offsets can be found in Appendix C.5. The SV mass and effective combined reflectivity-area may be used for the orbit prediction purposes. Further information can be found in Appendix C.7.

```
-- ASN1START
OMA-LPPe-AGNSS-MechanicsForAllsVs::= SEQUENCE (SIZE(1..64)) OF OMA-LPPe-AGNSS-MechanicsElement
OMA-LPPe-AGNSS-MechanicsElement ::= SEQUENCE {
                                 SV-TD.
    svid
                                 INTEGER (1..4095)
   mass
                                                               OPTIONAL,
    effectiveReflectivityArea INTEGER(1..511)
                                                               OPTIONAL,
                                 OMA-LPPe-AGNSS-PCOelement
                                                              OPTIONAL,
                                 SEQUENCE {
    svInfo
                                     svType
                                                  OMA-LPPe-AGNSS-SVtype,
                                     svNumber INTEGER(0..1000),
                                      } OPTIONAL,
}
OMA-LPPe-AGNSS-PCOelement ::= SEQUENCE{
   xOffsetSBF
                                 INTEGER (-30000..30000),
                                 INTEGER (-30000..30000),
INTEGER (-30000..30000),
    yOffsetSBF
    zOffsetSBF
OMA-LPPe-AGNSS-SVtype ::= ENUMERATED {
                                     gpsIIR, gpsIIRM, gpsIIF, gpsIII,
                                      glonassM, glonassK1, glonassK2, glonassKM,
                                     unknown.
-- ASN1STOP
```

OMA-LPPe-AGNSS-MechanicsForAllSVs field descriptions

2011 Open **Alliance** ΔΙΙ Mobile Ltd. Rights Reserved.

OMA-LPPe-AGNSS-MechanicsForAllSVs field descriptions

svid

This field indicates the satellite id for which the information provided applies.

mass

This field specifies the SV mass. Scale factor 1 kg. See Appendix C.7 for further information.

effectiveReflectivityArea

This field specifies the effective combined SV solar panel reflectivity and area. Scale factor 0.1 m². See Appendix C.7 for further information.

pco

This field specifies the SV phase center offset. See Appendix C.5 for further information.

svInfo

This field carries information on the satellite.

svTvne

This field carries information on the satellite type.

svNumber

This field carries information on the SV number. The change in the number is interpreted as the change of satellite.

For GPS SVs the number is the SVN (SV Number). For GLONASS SVs the number is the GLONASS Number.

xOffsetSBF

This field specifies the x-coordinate offset from the SV center of mass to the SV antenna phace center in satellite body fixed coordinate frame. The coordinate frame is described in Appendix C.5.

The scale factor is 0.0001 m.

yOffsetSBF

This field specifies the y-coordinate offset from the SV center of mass to the SV antenna phace center in satellite body fixed coordinate frame. The coordinate frame is described in Appendix C.5.

The scale factor is 0.0001 m.

z.OffsetSBF

This field specifies the z-coordinate offset from the SV center of mass to the SV antenna phace center in satellite body fixed coordinate frame. The coordinate frame is described in Appendix C.5.

The scale factor is 0.0001 m.

OMA-LPPe-AGNSS-DCBsForAllSVs

The *OMA-LPPe-AGNSS-DCBsForAllSVs* lists the differential code biases for each of the SVs in the GNSS. For each satellite, one of the signals is chosen as a reference, and the differential code biases are given with respect to this reference.

```
-- ASN1START
OMA-LPPe-AGNSS-DCBsForAllsVs ::= SEQUENCE (SIZE(1..64)) OF OMA-LPPe-AGNSS-DCBlistElement
OMA-LPPe-AGNSS-DCBlistElement ::= SEQUENCE {
    svid
                    SV-TD.
                    SEQUENCE {
    reference
                        signal GNSS-SignalID,
                        pd
                                ENUMERATED { pilot, data, notapplicable, ... },
    dcbList.
                    OMA-LPPe-AGNSS-DCBlist,
OMA-LPPe-AGNSS-DCBlist ::= SEQUENCE (SIZE(1..16)) OF OMA-LPPe-AGNSS-DCBelement
OMA-LPPe-AGNSS-DCBelement ::= SEOUENCE
   signal
                            GNSS-SignalID,
    pd
                            ENUMERATED{ pilot, data, notapplicable, ... },
    dcb
                            INTEGER (-4096..4095),
    . . .
```

-- ASN1STOP

OMA-LPPe-AGNSS-DCBsForAllSVs field descriptions

svid

This field indicates the satellite id for which the information provided applies.

reference

The signal with respect to which the differential code biases of the other signals are given.

dchI ist

The list of differential code biases of the signals with respect to the reference signal.

signal

This field indicates the signal id. The interpretation of the signal id depends on the GNSS as explained in 3GPP TS 36.355.

pd

This field indicates whether the signal is pilot signal, data signal or if this indication is not applicable in this case.

dcb

This field specifies the differential code bias of the signal with respect to the reference signal.

The scale factor is 2^{-35} seconds.

OMA-LPPe-AGNSS-NavModelDegradationModelList

The OMA-LPPe-AGNSS-NavModelDegradationModelList information element contains a list of elements that each have two degradation models: clock model degradation model and orbit model degradation model. Each of the elements is related to a specific SV. Navigation model degradation model is requested and provided only if the LPP message GNSS-NavigationModel is also requested. The degradation models are provided to the same set of satellites for which navigation models are provided in the LPP proper in the IE GNSS-NavigationModel. These degradation models are applicable to the navigation models delivered in the LPP simultaneously with the degradation models. The degradation models characterize the 1-sigma error.

```
-- ASN1START
OMA-LPPe-AGNSS-NavModelDegradationModelList ::= SEQUENCE (SIZE(1..64)) OF
                                                         OMA-LPPe-AGNSS-NavModelDegradationModelElement
OMA-LPPe-AGNSS-NavModelDegradationModelElement ::= SEQUENCE {
    svid
                                    SV-ID.
    clockDegradationModel
                                    OMA-LPPe-AGNSS-ClockModelDegradationModel,
    orbitDegradationModel
                                    OMA-LPPe-AGNSS-OrbitModelDegradationModel,
OMA-LPPe-AGNSS-ClockModelDegradationModel ::= SEQUENCE {
                                    INTEGER (0..31),
    clockRMS0
                                    INTEGER(0..7)
    clockRMS1
                                                                 OPTIONAL.
OMA-LPPe-AGNSS-OrbitModelDegradationModel ::= SEQUENCE {
   orbitRMS0
                                    INTEGER (0..31),
   orbitRMS1
                                    INTEGER (0..7)
                                                                 OPTIONAL.
-- ASN1STOP
```

OMA-LPPe-AGNSS-NavModelDegradationModelList field descriptions

svid

Specifies the SV for which degradation models are provided.

clockDegradationModel

This field provides the degradation model for the clock model.

orbitDegradationModel

This field provides the degradation model for the orbit model.

clockRMS0

This field specifies the constant term of the clock model degradation model by

$$cRMS_0 = ((1+0.1)^{clockRMS\theta} - 1)$$
 meters,

where *clockRMS0* = 31 denotes 'Use At Own Risk'. The range is [0, 16.45) meters. Exemplary values:

al a al DMCO	_o DMC
clockRMS0	$cRMS_0$
	(meters)
0	0
1	0.10
2	0.21
5	0.61
10	1.59
20	5.73
30	16.45
31	N/A

The clock model polynomial is described in Appendix C.6.1.

The clock model degradation polynomial is used as described in Appendix C.6.1.

clockRMS

This field specifies the first order term of the clock model degradation model, cRMS₁.

Scale factor 2⁻¹⁴ m/s. Range [0, 4.3e-4) m/s.

The clock model degradation polynomial is used as described in Appendix C.6.1.

orbitRMS

This field specifies the constant term of the orbit model degradation model by

$$oRMS_0 = ((1+0.1)^{orbitRMS\theta} - 1)$$
 meters,

where *orbitRMS0* = 31 denotes 'Use At Own Risk'. The range is [0, 16.45) meters.

The orbit model degradation polynomial is used as described in Appendix C.6.2.

orbitRMS1

This field specifies the first order term of the orbit model degradation model, oRMS₁.

Scale factor 2^{-14} m/s. Range [0, 4.3e-4) m/s.

The orbit model degradation polynomial is used as described in Appendix C.6.2.

OMA-LPPe-AGNSS-CCPassistCommonProvide

The *OMA-LPPe-AGNSS-CCPassistCommonProvide* is used to provide information that is common to the CCP assistance data for all the GNSSs. This includes alternatively the CCP AD reference time (provided always together with CCP Generic AD) or CCP Control Parameters.

The CCP support area may be provided to the target based on the request or based on the server decision unsolicitedly, in case the CCP is not supported in the target area. Similarly to the neighbour list, it may be provided upon request or unsolicitedly. Before requesting the neighbour list the target should update its location to the server using unsolicited LPP Provide Location Information -procedure.

The CCP Reference Station list carries information on all the reference stations for which CCP assistance is provided. The server shall provide an updated reference station list, whenever there is a change to the set of reference stations for which AD is being provided for.

```
-- ASN1START
OMA-LPPe-AGNSS-CCPassistCommonProvide ::= CHOICE {
    ccpProvideCommonParameters OMA-LPPe-AGNSS-CCPprovideCommonParameters, ccpProvideControlParameters OMA-LPPe-AGNSS-CCPprovideControlParameters
    ccpProvideControlParameters
                                        OMA-LPPe-AGNSS-CCPprovideControlParameters,
OMA-LPPe-AGNSS-CCPprovideCommonParameters ::= SEQUENCE {
    ccpReferenceTime
                                         GNSS-SystemTime,
OMA-LPPe-AGNSS-CCPprovideControlParameters ::= SEQUENCE {
    ccpSupportArea OMA-LPPe-AGNSS-CCPsupportArea OPTIONAL, ccpNeighborList OMA-LPPe-AGNSS-CCPreferenceStationList OPTIONAL,
    duration
                               OMA-LPPe-Duration
                                                                              OPTIONAL, --Cond FirstOrDurModify
                                                                              OPTIONAL, --Cond FirstOrRateModify
    rate
                                INTEGER (1..64)
    ccpReferenceStationList OMA-LPPe-AGNSS-CCPreferenceStationList OPTIONAL, --Cond FirstOrRefModify
 - ASN1STOP
```

Conditional presence	Explanation
FirstOrDurModify	This field is mandatory present, when initiating a new CCP AD session or when modifying
	the duration. Otherwise it is not present.
FirstOrRateModify	This field is mandatory present, when initiating a new CCP AD session or when modifying
	the rate. Otherwise it is not present.
FirstOrRefModify	This field is mandatory present, when initiating a new CCP AD session or when modifying
	the list of the active reference stations (new reference stations or after stopping CCP AD for a
	set of reference stations). This field is included always, when there are changes to the active
	set of reference stations for which CCP AD is provided. Otherwise it is not present.

OMA-LPPe-AGNSS-CCPassistCommonProvide field descriptions

ccpProvideCommonParameters

This field defines the CCP-specific common parameters.

ccpProvideControlParameters

This field defines the CCP-specific control parameters.

ccpReferenceTime

This field defines the reference time for the CCP assistance data delivery. This field shall be accompanied by ccpAssistProvide in the generic part of the AGNSS AD for at least one GNSS.

ccpSupportArea

This field provides information on the area, in which CCP is supported.

ccpNeighborList

This field provides information on the possible neighbour reference stations.

duration

This field specifies the length of the continuous periodic assistance session.

2011 **Alliance** ΔΙΙ Open Mobile Ltd. Rights Reserved.

OMA-LPPe-AGNSS-CCPassistCommonProvide field descriptions

rate

This field specifies the interval between the assistance data deliveries in seconds.

ccpReferenceStationList

This field provides the locations of the reference stations for which CCP assistance is being provided. The set of reference stations shall be static during the CCP AD session unless the target explicitly requests for new reference stations or requests removing stations from the active set. The reference stations shall be static.

OMA-LPPe-AGNSS-CCPsupportArea

The *OMA-LPPe-AGNSS-CCP supportArea* is used to provide information on the area to which CCP assistance can be provided and for which GNSS signals in the area the assistance can be provided.

OMA-LPPe-AGNSS-CCPsupportArea field descriptions

areaDescription

This field provides the description of the area.

signalSupport

This field provides the GNSS signal support information.

gnss

This field specifies the GNSS.

signals

This field specifies the GNSS signal types for which CCP assistance can be provided in the area. This is represented by a bit string in *GNSS-SignalIDs*, with a one-value at the bit position means CCP assistance for the particular GNSS signal type is supported; a zero-value means not supported.

OMA-LPPe-AGNSS-CCPreferenceStationList

The *OMA-LPPe-AGNSS-CCPreferenceStationList* is used to provide the locations and ID numbers of the reference stations for which CCP assistance is provided or information on the nearby reference stations for the purposes of reference station change.

In order to receive a valid neighbour list the target should update its location to the server in case the target moves. The server shall generate the neighbour list based on the last known location of the target.

Note that the empty neighbour list does not imply the server being unable to change the reference station (there might not be neighbour list in case the server generates reference stations dynamically). Neither does the non-empty neighbour list imply the server being able to provide CCP AD for multiple reference station to the target simultaneously (required for the reference station change).

Conditional presence	Explanation
<i>IfPhysical</i>	The field is mandatory present, if the reference station is a physical one. It is not present, if the
	reference station is a virtual one.

OMA-LPPe-AGNSS-CCPreferenceStationList field descriptions	
referenceStationID	
This field defines the ID of the reference station.	
referenceStationLocation	
This field defines the location of the reference station, of which ID is <i>referenceStationID</i> .	
antennaDescription	
This field specifies the antenna type used at the reference station.	

OMA-LPPe-AGNSS-CCPassistGenericProvide

The IE *OMA-LPPe-AGNSS-CPPassistGenericProvide* is used by the location server to provide continuous carrier phase reference measurement assistance to the target device for a specific GNSS. Reference assistance can be provided for multiple reference stations (for the purposes of multi-baseline solution or reference station change, see Appendix D.1.5) and for up to 8 signals per GNSS and for up to 64 SVs in each constellation. CCP Assistance is provided only for the visible satellites. The IE supports a straightforward mapping from RTCM 10403.1.

```
-- ASN1START
OMA-LPPe-AGNSS-CCPassistGenericProvide ::= SEQUENCE (SIZE(1..maxReferenceStations)) OF
                                                           OMA-LPPe-AGNSS-CCPassistGenericProvideElement
OMA-LPPe-AGNSS-CCPassistGenericProvideElement::= SEQUENCE {
   referenceStationID OMA-LPPe-AGNSS-CCPreferenceStationID.
    ccpPerSignalList
                        SEQUENCE (SIZE(1..8)) OF OMA-LPPe-AGNSS-CCPperSignalElement,
OMA-LPPe-AGNSS-CCPperSignalElement ::= SEQUENCE {
                  GNSS-SignalID,
SEQUENCE (SIZE(1..64)) OF OMA-LPPe-AGNSS-CCPperSVelement,
    signal-ID
    ccpPerSVlist
OMA-LPPe-AGNSS-CCPperSVelement::= SEQUENCE {
    svID
                        SV-ID,
    integerCodePhase
                         INTEGER (0..255)
                                                           OPTIONAL, --Cond IfAvailable
                        INTEGER(0.. 14989622),
    codePhase
    codePhaseError OMA-LPPe-AGNSS-CodePhaseError OPTIONAL, --Cond IfAvailable phaseRangeDelta INTEGER(-524288.. 524287),
    phaseRangeRMSerror INTEGER(0..127)
                                                           OPTIONAL, --Cond IfAvailable
    lockIndicator
                         BOOLEAN,
}
```

Conditional presence	Explanation
<i>IfAvailable</i>	The server shall make the best effort to include the information.

OMA-LPPe-AGNSS-CCPassistGenericProvide field descriptions

referenceStationID

This field defines the ID of the reference station to which the CCP assistance is provided. The ID shall match with one of the reference station IDs provided in ccpReferenceStationList in OMA-LPPe-AGNSS-CCPassistCommonProvide.

svID

This field identifies the SV for which CCP assistance is being provided.

integerCodePhase

This field indicates the integer milli-second part of the code phase.

codePhase

This field contains the sub-millisecond part of the code phase observation for the particular satellite signal at the reference time (in *AGNSS-CCPassistCommonProvide*).

Scale factor 0.02 meters. Range [0, 299792.44] meters,

The target shall reconstruct the full pseudorange by Pseudorange = (Integer Code Phase) + (Code Phase) after the appropriate scaling. If (Integer Code Phase) is not available, the target shall reconstruct the integer code phase using the knowledge on the reference station location.

phaseRangeDelta

This field defines the (Phase Range – Pseudorange).

Scale factor 0.5 mm. Range [-262.144, 262.1435] meters.

phaseRangeRMSerror

This field contains the RMS error of the continuous carrier phase.

Scale factor 2⁻¹⁰ meters, in the range [0, 0.12403) meters.

lockIndicator

This field is set to true if the carrier phase tracking has been continuous between the previous and the current assistance data delivery. If false, a cycle slip has occurred.

codePhaseRMSError

This field contains the pseudorange RMS error value. This parameter is specified according to a floating-point representation defined in the corresponding table in 3GPP TS 36.355 in section "GNSS-MeasurementList".

cnr

Carrier-to-noise ratio. Scale factor 0.25 dB-Hz. Range [0, 63.75] dB-Hz.

OMA-LPPe-AGNSS-NavModelList

The IE OMA-LPPe-AGNSS-NavModelList provides navigation models for SVs.

```
}
-- ASN1STOP
```

Conditional presence	Explanation
ModelId-1	This field shall be included, if the target requests Navigation Model with ID=1 and the server
	can provide that. Otherwise it is not present.

OMA-LPPe-AGNSS-NavModel-CoordinateBased

The *OMA-LPPe-AGNSS-NavModel-CoordinateBased* is used to provide the SV position, velocity and clock information at discrete points in time. The format supports a straightforward mapping from [RFC3986]. Up to 97 discrete PVT records may be provided – given 15-minute spacing between the records, 97 records are sufficient for providing information for 24 hours. The server shall provide velocity and clock rate records to the target, if the server has the records available. However, the availability cannot be guaranteed and, thus, the target must also be capable of autonomously deriving the velocity and clock rate information from the position and clock records.

```
-- ASN1START
OMA-LPPe-AGNSS-NavModel-CoordinateBased ::= SEQUENCE {
    fixedInterval
                   SEQUENCE {
                         beginTime
                                     GNSS-SystemTime,
                         interval
                                     INTEGER (1..30),
                         } OPTIONAL, --Cond FixedInterval
                    SEQUENCE {
    bases
                         baseForPosVel
                                         INTEGER (-100000000..100000000)
                                                                               OPTIONAL.
                         baseForCcRate OMA-LPPe-AGNSS-NavModel-BigNumber
                                                                               OPTIONAL,
                             OPTIONAL, --Cond DefaultsNotApplicable
                    ENUMERATED { centerOfMass, antennaPhaseCenter, ... },
SEQUENCE (SIZE (1..97)) OF OMA-LPPe-AGNSS-NavModel-CoordinateBasedElement,
    referencedTo
   pointList
OMA-LPPe-AGNSS-NavModel-CoordinateBasedElement::= SEQUENCE {
    time-of-record GNSS-SystemTime OPTIONAL, --Cond NoFixedInterval
                    SEQUENCE (SIZE (1..64)) OF OMA-LPPe-AGNSS-NavModel-PVTelement,
OMA-LPPe-AGNSS-NavModel-PVTelement ::= SEQUENCE {
    svID
                        SV-ID,
    svClockOffset
                        OMA-LPPe-AGNSS-NavModel-BigNumber,
    ecefPositionX
                        OMA-LPPe-AGNSS-NavModel-BigNumber,
    ecefPositionY
                        OMA-LPPe-AGNSS-NavModel-BigNumber,
    ecefPositionZ
                        OMA-LPPe-AGNSS-NavModel-BigNumber,
    clockPosSTD
                        OMA-LPPe-AGNSS-NavModel-STDmatrix,
    rateRecord
                        SEOUENCE {
                                 svClockRate
                                                     OMA-LPPe-AGNSS-NavModel-BigNumber,
                                 ecefVelocityX
                                                     OMA-LPPe-AGNSS-NavModel-BigNumber,
                                 ecefVelocityY
                                                      OMA-LPPe-AGNSS-NavModel-BigNumber,
                                 ecefVelocityZ
                                                     OMA-LPPe-AGNSS-NavModel-BigNumber,
                                 clockRateVelSTD
                                                     OMA-LPPe-AGNSS-NavModel-STDmatrix,
                                 } OPTIONAL, --Cond RateAvailable
OMA-LPPe-AGNSS-NavModel-BigNumber::= SEQUENCE {
           INTEGER (-1000000000..1000000000),
    msb
                                                  OPTIONAL,
            INTEGER (1..100)
    lsb
```

```
{\tt OMA-LPPe-AGNSS-NavModel-STD matrix} ::= {\tt SEQUENCE} \ \{
                  INTEGER (0..1000),
      e11
      e22
                  INTEGER (0..1000),
      e33
                  INTEGER (0..1000),
      e44
                 INTEGER (0..1000000),
                                                         OPTIONAL, --Cond CrossTermAvailable
                  INTEGER (0..10000000)
      e12
                INTEGER (0..10000000)
      e13
                  INTEGER (0..10000000)
      e14
                   INTEGER (0..10000000)
      e23
                  INTEGER (0..1000000)
      e24
      e34
                  INTEGER (0..1000000)
-- ASN1STOP
```

Conditional presence	Explanation
FixedInterval	This field shall be included, when the records are distributed evenly in time. Otherwise it is
	not present.
NoFixedInterval	This field shall be included, when the records are not distributed evenly in time. Otherwise it
	is not present.
DefaultsNotApplicable	This field shall be included, in case the default scaling factors need to be overridden.
	Otherwise it is not present.
RateAvailable	This field shall be included, in case the server can provide velocity and clock rate records to
	the target. Otherwise it is not present.
CrossTermAvailable	This field shall be included, in case the server can provide the non-diagonal components.
	Otherwise it is not present.

OMA-LPPe-AGNSS-NavigationModelCoordinateBased field descriptions

OMA-LPPe-AGNSS-NavigationModelCoordinateBased field descriptions

begin Time

In case the position-velocity records have constant intervals, this field is used to provide the time of the first record.

interval

In case the position-velocity records have constant intervals, this field is used to provide the interval between the records. Scale factor 1 minute.

In case the records are given at fixed temporal intervals, the time of the record can be deduced by

time-of-record = begin time + (index of the record in the point list sequence) * interval,

where it has been assumed that the indexing begins from zero.

baseForPosVel

The default scaling factors for position and velocity are 10^{-6} km (mm) and 10^{-6} dm/s, respectively. This field can be used to override the default scaling factors. In case the field is included, scaling the value with 10^{-7} results in the scaling factor for position records in millimetres. Likewise scaling the value with 10^{-7} results in the scaling factor for velocity records in the units of 10^{-6} dm/s.

For instance, if the value in the *baseForPosVel* field is 1250000, scaling the value with 10^{-7} results in 1.25. Thus the scaling factor for position records will be 1.25 mm and 1.25 * 10^{-6} dm/s for the velocity records, respectively.

baseForCcRate

The default scaling factors for clock and clock rate are 10^{-6} µs (ps) and 10^{-10} µs/s (10^{-4} ps/s), respectively. This field can be used to override the default scaling factors. In case the field is included, the new scaling factors for clock and clock rate are given by

clock: (value_MSB
$$*10^{-7}$$
 + value_LSB $*10^{-9}$) 10^{-6} μs (ps) clock rate: (value_MSB $*10^{-7}$ + value_LSB $*10^{-9}$) 10^{-10} $\mu s/s$ (10^{-4} ps/s)

For instance, if the value in the *baseForCcRate* field is 1250000 (only MSB part used), scaling the value with 10^{-7} results in 1.25. Thus the scaling factor for the clock record will be 1.25 ps and $1.25 * 10^{-4}$ ps/s for the clock rate record,

referencedTo

Indicated, if the navigation model is referenced to the SV center-of-mass or the antenna phase center.

time-of-record

In case the records do not have constant intervals, this field is used to indicate the epoch time.

svID

Identifies the satellite for which data is being provided.

svClockOffset

This field specifies the SV clock offset. The default scaling factor for the MSB part is 10^{-4} µs and for the LSB part 10^{-6} µs. The total clock offset is given by

value MSB *
$$10^{-4} \mu s + value LSB * $10^{-6} \mu s$.$$

The scaling factors are affected by baseForCcRate.

ecefPositionX, ecefPositionY, ecefPositionZ

This field specifies the satellite position in the WGS84 ECEF system. The default scaling factor for the MSB part is 10⁻⁴ km and for the LSB part 10⁻⁶ km. The position is given by

value MSB *
$$10^{-4}$$
 km + value LSB * 10^{-6} km.

The scaling factors are affected by baseForPosVel.

OMA-LPPe-AGNSS-NavigationModelCoordinateBased field descriptions

clockPosSTD

This field specifies the Clock-Position STD Matrix in the following manner:

$$\begin{bmatrix} & \text{x pos} & \text{y pos} & \text{z pos} & \text{clock} \\ \text{x pos} & e_{11} & e_{12} & e_{13} & e_{14} \\ \text{y pos} & e_{12} & e_{22} & e_{23} & e_{24} \\ \text{z pos} & e_{13} & e_{23} & e_{33} & e_{34} \\ \text{clock} & e_{14} & e_{24} & e_{34} & e_{44} \end{bmatrix}$$

Scaling factor for positioning components is mm and for clock component ps. The scaling factor for the cross-components is mm*ps, respectively. Scaling factors are not affected by *baseForPosVel* and *baseForCcRate*.

svClockRate

This field specifies the rate of the SV clock offset. The default scaling factor for the MSB part is 10^{-8} µs/s and for the LSB part 10^{-10} µs/s. The total clock offset is given by

value MSB *
$$10^{-8}$$
 µs/s + value LSB * 10^{-10} µs/s.

The scaling factors are affected by baseForCcRate.

ecefVelocityX, ecefVelocityY, ecefVelocityZ

This field specifies the satellite position in the WGS84 ECEF system. The default scaling factor for the MSB part is 10⁻⁴ dm/s and for the LSB part 10⁻⁶ dm/s. The velocity is given by

value MSB *
$$10^{-4}$$
 dm/s + value LSB * 10^{-6} dm/s.

The scaling factors are affected by baseForPosVel.

clockRateVelSTD

This field specifies the Clock Rate - Velocity STD Matrix in the following manner:

$$\begin{bmatrix} & \text{x vel} & \text{y vel} & \text{z vel} & \text{clock rate} \\ \text{x vel} & e_{11} & e_{12} & e_{13} & e_{14} \\ \text{y vel} & e_{12} & e_{22} & e_{23} & e_{24} \\ \text{z vel} & e_{13} & e_{23} & e_{33} & e_{34} \\ \text{clock rate} & e_{14} & e_{24} & e_{34} & e_{44} \end{bmatrix}$$

Scaling factor for velocity components is 10^{-4} mm/s and for clock component 10^{-4} ps/s. The scaling factor for the cross-components is 10^{-4} mm/s * 10^{-4} ps/s, respectively. Scaling factors are not affected by **baseForPosVel** and **baseForCcRate**.

6.5.1.3 AGNSS Assistance Data Request

OMA-LPPe-AGNSS-RequestAssistanceData

The OMA-LPPe-AGNSS-RequestAssistanceData is used to request assistance for UE-based and UE-assisted AGNSS-based methods.

```
genericAssistDataReq OMA-LPPe-AGNSS-GenericAssistanceDataReq OPTIONAL,
...
}
-- ASN1STOP
```

OMA-LPPe-AGNSS-CommonAssistanceDataReq

The OMA-LPPe-AGNSS-CommonAssistanceDataReq is used to request GNSS-independent assistance for UE-based and UE-assisted AGNSS-based methods.

OMA-LPPe-AGNSS-CommonAssistanceDataReq field descriptions

ionosphereModelReq

This field is used to request for ionosphere models.

troposphereModelReq

This field is used to request troposphere models.

altitudeAssistanceReq

This field is used to request altitude assistance for improved availability.

solar Radiation Req

This field is used to request for solar radiation intensity.

ccpRequestControlParameters

This field is used to request for the control parameters of the CCP AD session. The field shall be accompanied by the field ccpAssistGenericReq in the generic part of the AGNSS request.

OMA-LPPe-AGNSS-GenericAssistanceDataReg

The OMA-LPPe-AGNSS-GenericAssistanceDataReq is used to request GNSS-dependent assistance for UE-based and UE-assisted AGNSS-based methods.

```
-- ASN1START
OMA-LPPe-AGNSS-GenericAssistanceDataReq ::= SEQUENCE (SIZE (1..16)) OF
                                                             OMA-LPPe-AGNSS-GenericAssistDataRegElement
{\tt OMA-LPPe-AGNSS-GenericAssistDataReqElement} ::= {\tt SEQUENCE} \ \{
   gnss-ID
                                     GNSS-ID.
    waIonoSurfaceReq
                                     OMA-LPPe-AGNSS-WalonoSurfaceRequest OPTIONAL, --Cond WAiono
                                    OMA-LPPe-AGNSS-MechanicsReq
   mechanicsReq
                                                                                      OPTIONAL,
   dcbReq
                                     OMA-LPPe-AGNSS-DCBreq
                                                                                      OPTIONAL,
   navModelDegradationModelReq
                                    OMA-LPPe-AGNSS-NavModelDegradationModelReq
                                                                                      OPTIONAL,
                                     OMA-LPPe-AGNSS-CCPassistGenericReq OPTIONAL, --Cond CCPreq
    ccpAssistGenericReq
   navigationModelReq
                                    OMA-LPPe-AGNSS-NavigationModelReq
                                                                                      OPTIONAL,
```

2011 Open Mobile Alliance Ltd. All Rights Reserved.
Used with the permission of the Open Mobile Alliance Ltd. under the terms as stated in this document.

-- ASN1STOP

Conditional presence	Explanation
WAiono	The field shall be present only, when initiating the periodic AD session for WA Ionosphere
	Corrections, i.e. it is not possible to change the GNSSs for which corrections are provided
	intra-session.
CCPreq	The field shall be present, when requesting a new CCP assistance data session, i.e. when
	requesting a reference station (based on position or ID) for the first time during the AD
	session.
	The field shall not be present, when requesting an update to the AD session or CCP control
	parameters, i.e. it is not possible to change the requested GNSSs and signals during the CCP
	session.

OMA-LPPe-AGNSS-GenericAssistanceDataReq field descriptions

waIonoSurfaceReq

This field specifies, if wide area ionosphere correction surface is requested for the SVs of this GNSS. The GNSS-independent request parameters for the wide area model are carried in *OMA-LPPe-AGNSS-IonosphericModelReq*.

mechanicsReq

This field is used for requesting the SV mechanics information.

dcbReq

This field is used for requesting the differential code biases to gain higher accuracy.

navModelDegradationModelReq

This field is used for requesting the accuracy models for the SV orbit and clock models to get a better understanding of the accuracy of the computed position.

ccpAssistGenericReq

This field is used to request for the CCP reference assistance data for high accuracy.

navigationModelReq

This field is used to request for the navigation models defined in LPPe.

6.5.1.4 AGNSS Assistance Data Request Elements

OMA-LPPe-AGNSS-IonosphericModelReq

The IE *OMA-LPPe-AGNSS-IonosphericModelReq* is used by the target device to request for the ionospheric model from the location server.

```
-- ASN1START
OMA-LPPe-AGNSS-IonosphericModelReq ::= CHOICE {
   staticModels SEQUENCE {
   ionoreq BIT
                     BIT STRING {klobucharModel (0),
       ionoreq
                                        ionoStormWarning (1) } (SIZE (1..8)),
       requestBeginTime GNSS-SystemTime
                                                  OPTIONAL,
                           OMA-LPPe-Duration,
       duration
    }.
    periodicModels SEQUENCE {
                          OMA-LPPe-AGNSS-WideAreaIonoSurfaceControlParametersRequest,
       waIonoSurface
    },
-- ASN1STOP
```

OMA-LPPe-AGNSS-IonosphericModelReq field descriptions

staticModels

This field is used to request for the one-shot ionosphere models.

ionoreq

This field specifies, which ionosphere models are being requested for.

If bit 0 is set, the local Klobuchar model, as specified in OMA-LPPe-AGNSS-LocalKlobucharModel, is requested.

If bit 1 is set, ionosphere storm warnings, as specified in OMA-LPPe-AGNSS-IonoStormIndication, are requested.

requestBeginTime

This field specifies the first time instant when an ionosphere model is needed. The field is optional, and if it is missing, the begin time is the current time.

duration

This field specifies for how long period the ionospheric model is requested.

periodicModels

This field is used to request for periodic ionosphere models. These ionosphere model types utilizes the periodic AD procedure and thus their use mandates the inclusion of periodic AD control parameters in the common part of the AD request.

waIonoSurface

This field is used for requesting Wide Area ionosphere surface corrections as specified in Appendix C.3. When initiating the WA Ionosphere session, the field is accompanied by the corrections request for specific GNSSs in the generic part of the AGNSS AD request. WA Ionosphere AD is periodic AD type and is thus also accompanied by periodic/triggered session ID in the common AD request parameters.

OMA-LPPe-AGNSS-WideArealonoSurfaceControlParametersRequest

The IE *OMA-LPPe-AGNSS-WideAreaIonoSurfaceControlParametersRequest* is used by the target device to request for the periodic ionosphere corrections from the location server.

Conditional presence	Explanation
FirstOrDurModify	This field is mandatory present, when initiating a new WA Iono AD session or when
	requesting for the modification of the duration. Otherwise it is not present.
FirstOrRateModify	This field is mandatory present, when initiating a new WA Iono AD session or when
	requesting for the modification of the rate. Otherwise it is not present.

OMA-	LPPe-AGNSS-WideAreaIonoSurfaceControlParametersRequest_field descriptions
duration	
This field specifies the	length of the continuous periodic assistance session.
rate	
This field specifies the	interval between the assistance data deliveries in seconds

OMA-LPPe-AGNSS-TroposphereModelReq

The IE *OMA-LPPe-AGNSS-TroposphereModelReq* is used by the target device to request the local *OMA-LPPe-AGNSS-TroposphereModel* assistance from the location server.

OMA-LPPe-AGNSS-TroposphereModelReq field descriptions

troposphereModelReq

This bit string field specifies the desired model or models. One-value at bit position 0 indicates that the *OMA-LPPe-AGNSS-TroposphereDelayList* -model is requested, and one-value at bit position 1 indicates the request for the *OMA-LPPe-AGNSS-LocalSurfaceParameterList* -model.

supportForMultipleGridPoints

This field indicates if the target is requesting parameter sets originating from multiple locations around it (value 1). Value 0 means that only the nearest grid point parameters are requested.

requestBeginTime

This field specifies the first time instant when a valid troposphere model is needed. The field is optional, and if it is missing, the begin time is the current time.

duration

This field specifies how long time the tropospheric model is requested for.

OMA-LPPe-AGNSS-AltitudeAssistanceReq

The IE OMA-LPPe-AGNSS-AltitudeAssistanceReq is used by the target device to request the local OMA-LPPe-AGNSS-AltitudeAssistanceList from the location server.

OMA-LPPe-AGNSS-AltitudeAssistanceReq field descriptions

requestBeginTime

This field specifies the first time instant when altitude assistance is needed. The field is optional, and if it is missing, the begin time is the current time.

duration

This field specifies how long time the altitude assistance is requested for. In case the parameter is omitted, altitude assistance is requested for the current moment.

2011 Open Mobile Alliance Ltd. All Rights Reserved.
Used with the permission of the Open Mobile Alliance Ltd. under the terms as stated in this document.

OMA-LPPe-AGNSS-SolarRadiationReq

The IE OMA-LPPe-AGNSS-SolarRadiation is used by the target device to request the Solar radiation intensity.

```
-- ASN1START

OMA-LPPe-AGNSS-SolarRadiationReq ::= SEQUENCE {
    ...
}

-- ASN1STOP
```

OMA-LPPe-AGNSS-WalonoSurfaceRequest

The IE OMA-LPPe-AGNSS-WalonoSurfaceRequest is used by the target device to request the wide area ionosphere correction surface.

```
-- ASN1START

OMA-LPPe-AGNSS-WaIonoSurfaceRequest ::= SEQUENCE {
...
}

-- ASN1STOP
```

OMA-LPPe-AGNSS-NavModelDegradationModelReq

The IE OMA-LPPe-AGNSS-NavModelDegradationModelReq is used by the target device to request the navigation model degradation models for the SVs.

```
-- ASN1START

OMA-LPPe-AGNSS-NavModelDegradationModelReq ::= SEQUENCE {
...
}

-- ASN1STOP
```

OMA-LPPe-AGNSS-DCBreg

The OMA-LPPe-AGNSS-DCBreq is used to request differential code bias assistance.

OMA-LPPe-AGNSS-DCBreq field descriptions

OMA-LPPe-AGNSS-DCBreq field descriptions

reference

The signal with respect to which the differential code biases of the other signals are requested.

signal

This field indicates the signal id. The interpretation of the signal id depends on the GNSS as explained in 3GPP TS 36.355 [LPP].

pd

This field indicates whether the signal is pilot signal, data signal or if this indication is not applicable in this case.

OMA-LPPe-AGNSS-MechanicsReg

The *OMA-LPPe-AGNSS-MechanicsReq* is used to request SV mechanical information including phase-center offset, mass and effective area-reflectivity information. The SVs mechanics information can be used for extending the orbit information applicability in the target. See Appendix C.7 for further information.

OMA-LPPe-AGNSS-MechanicsReq field descriptions

massRequest

This field is used to request for the mass information for all the SVs.

effectiveReflectivityAreaRequest

This field is used to request for the effective combined reflectivity-area information for all the SVs.

pcoRequest

This field is used to request for the phase-center offset information for all the SVs.

svInfoRequest

This field is used to request for the satellite type information for all the SVs.

OMA-LPPe-AGNSS-CCPrequestControlParameters

The OMA-LPPe-AGNSS-CCPrequestControlParameters is used to request continuous carrier phase assistance or an update to the CCP control parameters. Continuous carrier phase information together with the knowledge on the reference station position allows for deducing the high accuracy baseline between the target and the reference station by solving the full cycle integer ambiguities. Using the control parameters the target may request for the information on the area, in which CCP is supported, information on the neighbouring reference stations and request for a new reference station or stopping a CCP assistance data delivery to a given reference station.

The periodic AD procedures related to the CCP AD are illustrated in Appendix D.1 for reference.

```
-- ASN1START
{\tt OMA-LPPe-AGNSS-CCPrequestControlParameters} \ ::= \ {\tt SEQUENCE} \ \{
    ccpSupportAreaRequest
                                   NULT.
                                                         OPTIONAL,
    ccpNeighborListRequest
                                   NULL
                                                          OPTIONAL,
    ccpCommonRequest
                                   SEQUENCE {
                      duration
                                            OMA-LPPe-Duration
                                                                  OPTIONAL,
                                                                                --Cond FirstOrDurModify
                      rate
                                                                  OPTIONAL,
                                                                                --Cond FirstOrRateModify
                                            INTEGER (1..64)
```

```
refStation
                                        CHOICE {
                        posBasedReferenceStationRequest
                                                            SEQUENCE {
                                                                OMA-LPPe-HighAccuracy3Dposition,
                            requestedReferenceStationLocation
                                                                 OMA-LPPe-AGNSS-QoR,
                            qor
                            . . .
                        idBasedReferenceStationRequest
                                                             OMA-LPPe-AGNSS-ReferenceStationIDlist,
                        referenceStationKillList
                                                             OMA-LPPe-AGNSS-ReferenceStationIDlist,
                        } OPTIONAL, --Cond FirstOrRefModify
OMA-LPPe-AGNSS-ReferenceStationIDlist ::= SEQUENCE (SIZE(1..maxReferenceStations)) OF
                                                                     OMA-LPPe-AGNSS-CCPreferenceStationID
OMA-LPPe-AGNSS-QoR ::= ENUMERATED {m10, km1, km10, km100, ...}
-- ASN1STOP
```

Conditional presence	Explanation
FirstOrDurModify	This field is mandatory present, when initiating a new CCP AD session or when requesting for
	the modification of the duration. Otherwise it is not present.
FirstOrRateModify	This field is mandatory present, when initiating a new CCP AD session or when requesting for
	the modification of the rate. Otherwise it is not present.
FirstOrRefModify	This field is mandatory present, when initiating a new CCP AD session or when requesting for
	the modification of the active reference station list (new reference stations or stopping CCP
	AD for a set of reference stations). Otherwise it is not present.

OMA-LPPe-AGNSS-CCPRequestControlParameters field descriptions

ccpSupportAreaRequest

This field specifies, if the target requests for the information on the CCP assistance availability in the target area.

ccpNeighborListRequest

This field specifies, if the target requests for the information on the reference stations in the vicinity of the target. The neighbour list information is used for the purposes of changing the reference station.

ccpCommonRequest

This field is used to request for a new reference station or stopping CCP AD delivery for a reference station.

duration

This field specifies the length of the continuous periodic assistance session.

rate

This field specifies the interval between the assistance data deliveries in seconds.

refStation

This field specifies the request/modification of the active reference station set. The modification is used, when requesting CCP assistance for a new reference station for the reference station change and, after the reference station change, stopping the CCP assistance for the old reference station.

OMA-LPPe-AGNSS-CCPRequestControlParameters field descriptions

ccpSupportAreaRequest

This field specifies, if the target requests for the information on the CCP assistance availability in the target area.

ccpNeighborListRequest

This field specifies, if the target requests for the information on the reference stations in the vicinity of the target. The neighbour list information is used for the purposes of changing the reference station.

ccpCommonRequest

This field is used to request for a new reference station or stopping CCP AD delivery for a reference station.

duration

This field specifies the length of the continuous periodic assistance session.

rate

This field specifies the interval between the assistance data deliveries in seconds.

refStation

This field specifies the request/modification of the active reference station set. The modification is used, when requesting CCP assistance for a new reference station for the reference station change and, after the reference station change, stopping the CCP assistance for the old reference station.

requestedReferenceStationLocation

This field is used to request for a new reference station based on the position. The position may or may not be the target position.

qor

This field (Quality-of-Reference station) defines how close to the requested location the closest reference station must be. In case the closest reference station is within the uncertainty area of the target location, the QoR parameter is neglected.

Note: Fulfilling QoR=10 m requires that a virtual reference receiver is generated at the requested location. Baselines up to 10 km are feasible with single frequency receivers and longer baselines require multi-frequency receivers

idBasedReferenceStationRequest

This field allows for requesting CCP AD for a new reference station based on the reference station ID.

referenceStationKillList

This field allows the target to terminate CCP AD deliveries for selected reference stations based on their reference station IDs.

OMA-LPPe-AGNSS-CCPassistGenericReq

The *OMA-LPPe-AGNSS-CCPassistGenericReq* is used to request Continuous Carrier Phase assistance for the set of signals for a specified GNSS.

```
-- ASN1START

OMA-LPPe-AGNSS-CCPassistGenericReq ::= SEQUENCE {
    ccpAssist-SignalsReq GNSS-SignalIDs,
    ...
}

-- ASN1STOP
```

OMA-LPPe-AGNSS-CCPassistGenericReq field descriptions

ccpAssist-SignalsReq

This field specifies the GNSS signal types for which the CCP assistance is requested by the target device. This is represented by a bit string in *GNSS-SignalIDs*, with a one-value at the bit position means CCP assistance for the particular GNSS signal type is requested; a zero-value means not requested.

OMA-LPPe-AGNSS-NavigationModelReq

The OMA-LPPe-AGNSS-NavigationModelReq is used to request SV navigation models.

OMA-LPPe-AGNSS-NavigationModelReq field descriptions

navModelID-PrefList

This field is used to request the navigation models in the order of decreasing preference, i.e. the model-ID in the first slot is the most preferred one. The server shall respect the preference list.

Model- ID	Туре
1	Coordinate-based

In case preference lists are also included in the LPP proper, they shall be handled first. Only if the target cannot be served based on request in the LPP proper, the preference list in LPPe shall be considered.

The LPPe side navigation model delivery shall also obey the list of the SVs, for which navigation models are being requested, in the LPP proper.

6.5.1.5 AGNSS Location Information

OMA-LPPe-AGNSS-ProvideLocationInformation

The *OMA-LPPe-AGNSS-ProvideLocationInformation* is used to provide AGNSS-based position estimate (UE-based) and measurements (UE-assisted).

Conditional presence	Explanation
HighAccuracy	This field shall be present, when providing high accuracy position/velocity estimates.
	Otherwise it is not present.

OMA-LPPe-AGNSS-ProvideLocationInformation field descriptions

OMA-LPPe-AGNSS-ProvideLocationInformation field descriptions

highAccuracyReferenceTime

This field indicates the GNSS system time at which the high accuracy position/velocity estimate provided in the IE *OMA-LPPe-CommonIEsProvideLocationInformation* is valid.

6.5.1.6 AGNSS Location Information Elements

OMA-LPPe-AGNSS-HAgnssProvide

The *OMA-LPPe-AGNSS-HAgnssProvide* is used to provide periodic high accuracy AGNSS measurements from the target device to the server. Unless otherwise instructed in LPP proper *CommonIEsRequestLocationInformation*, the target shall report its position and reference time information. However, in case the target is allowed to report only measurements (locationMeasurementsRequired and onlyReturnInformationRequested in LPP proper *CommonIEsRequestLocationInformation*), position and reference time are not included. Appendix D.1 shows a few examples of periodic HA GNSS sessions.

```
-- ASN1START
OMA-LPPe-AGNSS-HAgnssProvide ::= CHOICE {
   duration
                               OMA-LPPe-Duration,
                               INTEGER (1..64),
       rate
       antennaDescription
                                                                     OPTIONAL, --Cond HAantenna
                               OMA-LPPe-AGNSS-AntennaDescription
                 SEQUENCE {
   measurements
       position
                       EllipsoidPointWithAltitudeAndUncertaintyEllipsoid OPTIONAL,
                                                                                    -Cond NotForbidden
       referenceTime
                       GNSS-SystemTime,
                       SEOUENCE {
       localPressure
                           pressure
                                                   INTEGER (-1024..1023),
                           pressureUncertainty
                                                   INTEGER (0..127),
                       } OPTIONAL, --Cond HApressure
       antennaOrientation
                              OMA-LPPe-Orientation
                                                                       OPTIONAL,
                                                                                                  --Cond
HAantOrientation
                               SEQUENCE (SIZE(1..16)) OF OMA-LPPe-AGNSS-HAgnssMeasurementElement,
       signalMeasurements
       },
OMA-LPPe-AGNSS-HAgnssMeasurementElement::= SEQUENCE {
   anss-ID
                           GNSS-ID.
   haGNSSperSignalList
                           SEQUENCE (SIZE(1..8)) OF OMA-LPPe-HAgnssPerSignalElement,
OMA-LPPe-HAgnssPerSignalElement ::= SEQUENCE {
                          GNSS-SignalID,
   signal-ID
                           SEQUENCE (SIZE(1..64)) OF OMA-LPPe-HAgnssPerSVelement,
   haGNSSperSVlist
OMA-LPPe-HAgnssPerSVelement ::= SEQUENCE {
   svID
                       SV-ID.
                       INTEGER (0..255)
                                          OPTIONAL, -- Cond IfAvailable
   integerCodePhase
   codePhase
                       INTEGER (0..14989622),
    codePhaseRMSError
                       INTEGER (0..63),
   multipathDetection ENUMERATED {low,
                                    moderate,
                                    high.
                                    notMeasured.
```

2011 Open Mobile Alliance Ltd. All Rights Reserved.
Used with the permission of the Open Mobile Alliance Ltd. under the terms as stated in this document.

```
cnr integer(0..255),
adr integer (0..536870911),
adrRMSerror integer (0..127),
lockIndicator BOOLEAN,
...
}
-- ASN1STOP
```

Conditional presence	Explanation	
HAantenna	This field shall be included in case the server requested for the antenna description	
	information in the HA GNSS measurement session request and antenna description	
	information is supported. Otherwise it is not present.	
NotForbidden	This field shall be present unless otherwise instructed in LPP proper.	
HApressure	This field shall be included in case the server requested for pressure measurements in the HA	
_	GNSS measurement session request and pressure information is supported. Otherwise it is not	
	present.	
<i>HAantOrientation</i>	This field shall be present, if the server requests for the antenna orientation information and	
	such can be provided. Otherwise the field shall not be present.	
<i>IfAvailable</i>	This field shall be present, if the target has position fix and can report millisecond ambiguity.	
	Otherwise the target shall not be present.	

OMA-LPPe-AGNSS-HAgnss	sProvide field descriptions

controlParameters

This field specifies the control parameters of the HA GNSS session

duration

This field specifies the length of the HA GNSS measurement session.

rate

This field specifies the rate of delivery of the HA GNSS measurements. Scale factor 1 second.

antennaDescription

This field species the GNSS antenna in the target device.

measurements

This field species the HA GNSS measurements.

position

This field species the position of the target device.

referenceTime

This field specifies the time, when the measurements included are applicable.

localPressure

This field specifies the local atmospheric pressure measurement at the target's altitude for improved altitude or deltaaltitude performance.

pressure

Local atmospheric pressure measurement (hPa) at the target's altitude.

The scale factor is 0.1 hPa. The value is added to the average pressure 1013hPa.

pressureUncertainty

The 1-sigma standard deviation of the pressure measurement.

The scale factor is 0.1 hPa.

antennaOrientation

This field specifies the orientation of the antenna with respect to the earth-fixed coordinate system.

signalMeasurements

This field carries the HA GNSS signal measurements.

gnss-ID

This field defines the ID of the GNSS for which measurements are being provided.

haGNSSperSignalList

This field carries the HA GNSS measurements for the given signals.

signal-ID

This field defines the ID of the GNSS signal for which measurements are being provided.

haGNSSperSVlist

This field carries the HA GNSS measurements for specific satellites.

cvID

This field identifies the SV for which HA GNSS measurements are provided.

integerCodePhase

This field indicates the integer milli-second part of the code phase.

codePhase

This field contains the sub-millisecond part of the code phase observation for the particular satellite signal at the reference time. The target shall reconstruct the full pseudorange by Pseudorange = (Integer Code Phase) + (Code Phase).

Scale factor 0.02 meters. Range [0, 299792.44] meters,

codePhaseRMSError

This field contains the pseudorange RMS error value. This parameter is specified according to a floating-point representation defined in the corresponding table in 3GPP in section "GNSS-MeasurementList".

multipath Detection

This field contains an estimate of the multipath environment.

cni

This field contains an estimate of the carrier-to-noise ratio. Scale factor 0.25 dB-Hz. Range [0, 63.75] dB-Hz.

adı

This field contains the continuous carrier phase with direct data polarity.

Scale factor 2^{-10} meters, in the range [0, 524287.999023438) meters.

adrRMSerror

This field contains the RMS error of the continuous carrier phase.

Scale factor 2^{-10} meters, in the range [0, 0.12403) meters.

lockIndicator

This field is set to true if the carrier phase tracking has been continuous between the previous and the current measurement delivery. If false, a cycle slip has occurred.

OMA-LPPe-AGNSS-lonosphereMeasurements

The OMA-LPPe-AGNSS-IonosphereMeasurements is used by the target to deliver ionosphere measurements to the location server. The measurements may consist either of a set of TEC values towards each of the SVs seen by the target, or a single zenith TEC value at the target's location. The location server can use the values collected from several targets to model the local ionospheric conditions.

```
-- ASN1START
OMA-LPPe-AGNSS-IonosphereMeasurements ::= SEQUENCE {
                GNSS-SystemTime,
   anssTime
                           EllipsoidPointWithAltitudeAndUncertaintyEllipsoid,
   position
                                                              OPTIONAL,
                                                                              --Cond TecPerSV
    tecPerSV
                           OMA-LPPe-AGNSS-TECPerSV
   tecAtZenith
                           OMA-LPPe-AGNSS-TECAtZenith
                                                              OPTIONAL,
                                                                              --Cond ZenithTec
OMA-LPPe-AGNSS-TECPerSV ::= SEQUENCE (SIZE(1..64)) OF OMA-LPPe-AGNSS-TECPerSVElement
OMA-LPPe-AGNSS-TECPerSVElement ::= SEQUENCE {
   azimuth INTEGER(0..359),
                   INTEGER (0..90),
    elevation
   tecValue
                   INTEGER (0..511),
   tecUncertainty INTEGER (0..63),
OMA-LPPe-AGNSS-TECAtZenith ::= SEQUENCE {
```

2011 Open Mobile Alliance Ltd. All Rights Reserved.
Used with the permission of the Open Mobile Alliance Ltd. under the terms as stated in this document.

```
tecValueAtZenith
                                INTEGER (0..511),
                                INTEGER(0..63),
   tecUncertaintyAtZenith
- ASN1STOP
```

Conditional presence	Explanation	
TecPerSV	The field is mandatory present if the location server requests <i>TecPerSV</i> ; otherwise it is not	
	present.	
ZenithTec	The field is mandatory present if the location server requests ZenithTEC; otherwise it is not	
	present.	

<i>TecPerSV</i>	The field is mandatory present if the location server requests <i>TecPerSV</i> ; otherwise it is not
	present.
ZenithTec	The field is mandatory present if the location server requests <i>ZenithTEC</i> ; otherwise it is not
	present.

OMA-LPPe-AGNSS-IonosphereMeasurements field descriptions

gnssTime

This field indicates the measurement time.

This field indicates the measurement location.

tecPerSV

This field contains the list of TEC values from the target towards each of the SVs seen by the target.

tecAtZenith

This field contains the target's estimate of the zenith TEC value at the target's position.

azimuth

This field indicates the azimuth angle of the ionosphere measurement, i.e. the direction from the user where the TEC values are observed. The azimuth angle is defined as the clockwise angle from the true North.

The scale factor is 1 degree.

elevation

This field indicates the elevation angle of the ionosphere measurement, i.e. how high or low in the sky the TEC value is observed.

The scale factor is 1 degree.

tecValue

This field indicates the measured TEC value towards the SV concerned.

The scale factor is 1 TEC unit, 10^{16} e⁻/m².

tecUncertainty

This field indicates the 1-sigma standard deviation of the TEC measurement.

The scale factor is 1 TEC unit, 10^{16} e/m².

tecValueAtZenith

This field indicates the measured vertical TEC value.

The scale factor is 1 TEC unit, 10^{16} e⁻/m².

tecUncertaintyAtZenith

This field indicates the 1-sigma standard deviation of the TEC measurement.

The scale factor is 1 TEC unit 10^{16} e⁻/m².

OMA-LPPe-AGNSS-LocalSurfaceMeasurements

The OMA-LPPe-AGNSS-LocalSurfaceMeasurements information element is used to deliver the target's surface measurements to the server. Collecting the pressure-altitude -measurement combinations allows the server to model the current local atmospheric circumstances and generate altitude assistance for targets equipped with a barometer.

```
-- ASN1START
OMA-LPPe-AGNSS-LocalSurfaceMeasurements ::= SEQUENCE {
   gnssTime
                            GNSS-SystemTime,
    position
                            EllipsoidPointWithAltitudeAndUncertaintyEllipsoid,
                            INTEGER (-1024..1023),
   pressure
```

Open **Alliance** ΔΙΙ Mobile Ltd. Rights Reserved. Used with the permission of the Open Mobile Alliance Ltd. under the terms as stated in this document. [OMA-Template-Spec-20100101-I]

Conditional presence	Explanation	
TemperatureAvailable	The field is mandatory present if the target is able to provide temperature measurement with	
	the pressure measurement, otherwise it is not present.	

OMA-LPPe-AGNSS-LocalSurfaceMeasurements field descriptions
gnssTime
This field indicates the measurement time.
position
This field indicates the measurement location.
pressure
Local atmospheric pressure measurement (hPa) at the target's altitude.
The scale factor is 0.1 hPa. The value is added to the nominal pressure of 1013hPa.
pressureUncertainty
The 1-sigma standard deviation of the pressure measurement.
The scale factor is 0.1 hPa.
temperature
Local temperature measured by the target. The value is added to 273K.
The scale factor is 1K.
temperatureUncertainty
The 1-sigma standard deviation of the temperature measurement.

6.5.1.7 AGNSS Location Information Request

The scale factor is 1 K.

OMA-LPPe-AGNSS-RequestLocationInformation

The *OMA-LPPe-AGNSS-RequestLocationInformation* is used to request AGNSS-based position estimate (UE-based) and measurements (UE-assisted).

OMA-LPPe-AGNSS-RequestLocationInformation field descriptions

OMA-LPPe-AGNSS-RequestLocationInformation field descriptions

ionosphereMeasurementsReq

This field is used by the location server to request the target's ionosphere measurements. This is represented by a bit string with a one value at bit position 0 meaning that a TEC value per each satellite is requested and a one value at bit position 1 meaning that a zenith TEC value at the target's position is requested.

localSurfaceMeasurementReq

This field is used by the location server to request the targets local surface measurements such as atmospheric pressure and temperature.

6.5.1.8 AGNSS Location Information Request Elements

OMA-LPPe-AGNSS-PositioningInstructions

The OMA-LPPe-AGNSS-PositioningInstructions is used to provide AGNSS positioning and measuring instructions to the target device.

```
-- ASN1START

OMA-LPPe-AGNSS-PositioningInstructions ::= SEQUENCE {
    highAccuracyMethodRequested BOOLEAN,
    haGNSSreq OMA-LPPe-AGNSS-HAgnssRequestControlParameters OPTIONAL, --Cond HAgnssReq
    ...
}

-- ASN1STOP
```

Conditional presence	Explanation
HAgnssReq	This field shall be present, when requesting for continuous high accuracy GNSS
	measurements or an update to the currently ongoing periodic Location Information session.
	The request shall be accompanied by RequestPeriodicLocInfoWithUpdate in OMA-LPPe-
	CommonIEsRequestLocationInformation. Otherwise the field is not present.

OMA-LPPe-AGNSS-PositioningInstructions field descriptions

OMA-LPPe-AGNSS-PositioningInstructions field descriptions

highAccuracyMethodRequested

This field indicates that the server requests the target to use UE-based high accuracy AGNSS method. Note that this implies using the CCP assistance and performing positioning in the UE-based mode. Thus, the highAccuracyMethodRequested shall be accompanied by the setting locationEstimateRequired in the 3GPP LPP proper in the LocationInformationType of CommonIEsRequestLocationInformation.

In case the high accuracy AGNSS method is requested, the target is expected to return the location information using the High Accuracy 3D Position information element. Likewise, in case velocity is requested (in the 3GPP LPP proper in the QoS information element in the CommonIEs Request Location Information information element), the velocity shall be returned using the High Accuracy 3D Velocity information element. Thus locationCoordinateTypes and velocityTypes in the 3GPP LPP proper in the CommonIEsRequestLocationInformation information element are not applicable, when requesting High Accuracy AGNSS method.

Note that since high accuracy location estimate IE carry a full 3D representation, such full 3D information shall be returned even in case the vertical coordinate was not requested in the 3GPP LPP proper in the OoS information element in the CommonIEsRequestLocationInformation information element and providing additional information was forbidden in the 3GPP LPP proper in the additionalInformation information element in the CommonIEsRequestLocationInformation information element.

Response time defined in the 3GPP LPP proper in the *QoS* information element shall be obeyed, when the high accuracy AGNSS method has been requested. In case the requested response time cannot be met, the target shall report the failure using the appropriate error codes in the 3GPP LPP proper.

The target shall also obey the IE gnss-Methods, i.e. instructions to use only allowed GNSSs in positioning, in the GNSS-PositioningInstructions in A-GNSS-RequestLocationInformation in the 3GPP LPP proper.

In case the target does not support high accuracy method, the target shall return AGNSS Target Device Error "HighAccuracyMethodNotSupported".

haGNSSreg

This field is used by the server to request for the High Accuracy GNSS measurements for UE-assisted HA GNSS

OMA-LPPe-AGNSS-LocalSurfaceMeasurementsReq

The OMA-LPPe-AGNSS-LocalSurfaceMeasurementsReq is used to request local surface measurements (pressure, temperature) from the target.

```
-- ASN1START
OMA-LPPe-AGNSS-LocalSurfaceMeasurementReg ::= SEQUENCE {
-- ASN1STOP
```

OMA-LPPe-AGNSS-HAgnssRequestControlParameters

The OMA-LPPe-AGNSS-HAgnssRequestControlParameters is used to request for periodic high accuracy AGNSS measurements from the target device or to request modification to the session parameters of the on-going session. Note that the requested GNSSs and signals cannot be modified intra-session.

```
-- ASN1START
OMA-LPPe-AGNSS-HAgnssRequestControlParameters ::= SEQUENCE {
                                OMA-LPPe-Duration OPTIONAL,
                                                                 --Cond FirstOrModify
    duration
                                                    OPTIONAL,
    rate
                                INTEGER (1..63)
                                                                 --Cond FirstOrModify
```

Open Alliance Mobile Ltd. Rights Reserved.

```
antennaInformationReq
                                 ENUMERATED {antennaDescriptionOnly,
                                             antennaDescriptionAndOrientation,
                                              ...}
                                                      OPTIONAL,
    pressureInformationReq
                                 BOOLEAN,
                                                                   --Cond FirstOrModify
    signalReqList
                                 SEQUENCE (SIZE(1..16)) OF
                                         OMA-LPPe-AGNSS-HAgnssSignalReqElement OPTIONAL, --Cond First
    . . .
{\tt OMA-LPPe-AGNSS-HAgnssSignalReqElement} ::= {\tt SEQUENCE} \ \{
             GNSS-ID,
    gnssID
                GNSS-SignalIDs,
    signals
-- ASN1STOP
```

Conditional presence	Explanation
FirstOrModify	This field shall be present in the first message or when requesting for periodic HA GNSS
	measurements. Otherwise it shall not be present.
First	This field shall be present in the first message in the HA GNSS session. Otherwise it shall not
	be present.

OMA-LPPe-AGNSS-HAgnssRequestControlParamaters field descriptions

duration

This field specifies the length of the HA GNSS measurement session.

rate

This field specifies the rate of delivery of the HA GNSS measurements. Scale factor 1 second.

antennaInformationReq

This field is used to request for the target antenna information,

pressureInformationReq

This field is used to request for the pressure information at the target site. TRUE means requested, FALSE means not requested.

signalReqList

This field is used to request HA GNSS measurements for specific GNSS signals.

gnssID

This field carries the ID of the GNSS for which HA GNSS measurements are requested.

signals

This field specifies the GNSS signal types for which HA GNSS measurements are requested by the server. This is represented by a bit string in *GNSS-SignalIDs*, with a one-value at the bit position means HA GNSS measurements for the particular GNSS signal type is requested; a zero-value means not requested.

6.5.1.9 AGNSS Capability Information

OMA-LPPe-AGNSS-ProvideCapabilities

The OMA-LPPe-AGNSS-ProvideCapabilities is used by the target to provide its LPPe AGNSS capabilities to the server.

6.5.1.10 AGNSS Capability Information Element

OMA-LPPe-AGNSS-EnvironmentObservationSupportList

The OMA-LPPe-AGNSS-EnvironmentObservationSupportList is used by the target to provide its environment observation capabilities to the server.

OMA-LPPe-AGNSS-CommonAssistanceDataSupport

The *OMA-LPPe-AGNSS-CommonAssistanceDataSupport* is used by the target to provide its GNSS-independent LPPe AGNSS capabilities to the server.

Conditional presence	Explanation
IonoSupport	The field is mandatory present if the target supports LPPe ionosphere models, otherwise it is not present.
TropoSupport	The field is mandatory present if the target device supports LPPe troposphere models, otherwise it is not present.
AltAssistSupport	The field is mandatory present if the target device supports altitude assistance, otherwise it is not present.
SolarRadiationSupport	The field is mandatory present if the target device supports Solar Radiation information. Otherwise the field is not present.
CCPsupport	This field is mandatory present, if the target supports CCP. Otherwise it is not present.

OMA-LPPe-AGNSS-IonosphericModelSupport

The OMA-LPPe-AGNSS-IonosphericModelSupport information element is used by the target to specify to the server which ionospheric model or models the target supports.

OMA-LPPe-AGNSS-IonosphericModelSupport field descriptions

ionoMode

This field specifies the ionospheric model(s) supported by the target device. This is represented by a bit string, with a one-value at the bit position means the particular ionospheric model is supported; a zero-value means not supported.

If bit 2 for wide area ionosphere correction surface is set, the target shall support the corrections for all the supported GNSSs.

OMA-LPPe-AGNSS-TroposphereModelSupport

The *OMA-LPPe-AGNSS-TroposphereModelSupport* information element is used by the target to specify to the server which troposphere model or models the target supports.

OMA-LPPe-AGNSS-TroposphereModelSupport field descriptions

OMA-LPPe-AGNSS-TroposphereModelSupport field descriptions

tropoModel

This field specifies the troposphere model(s) supported by the target device. This is represented by a bit string, with a one-value at the bit position means the particular troposphere model is supported; a zero-value means not supported.

supportForMultipleGridPoints

This field specifies, if the target supports combining troposphere information from several grid points surrounding the target.

OMA-LPPe-AGNSS-AltitudeAssistanceSupport

The OMA-LPPe-AGNSS-AltitudeAssistaceSupport is used by the target to provide its altitude assistance capabilities to the server.

```
-- ASN1START

OMA-LPPe-AGNSS-AltitudeAssistanceSupport ::= SEQUENCE {
...
}

-- ASN1STOP
```

OMA-LPPe-AGNSS-SolarRadiationSupport

The OMA-LPPe-AGNSS-SolarRadiationSupport is used by the target to provide its solar radiation assistance capabilities to the server.

```
-- ASN1START

OMA-LPPe-AGNSS-SolarRadiationSupport ::= SEQUENCE {
...
}

-- ASN1STOP
```

OMA-LPPe-AGNSS-CCPsupport

The OMA-LPPe-AGNSS-CCP support is used by the target to provide its CCP capabilities to the server.

```
-- ASN1START

OMA-LPPe-AGNSS-CCPsupport ::= SEQUENCE {
    supportAreaAssistanceSupported BOOLEAN,
    multiReferenceStationSupported BOOLEAN,
    ...
}

-- ASN1STOP
```

OMA-LPPe-AGNSS-CCPsupport field descriptions

OMA-LPPe-AGNSS-CCPsupport field descriptions

supportAreaAssistanceSupported

This field indicates, if the target supports the CCP Support Area assistance.

multiReferenceStationSupported

This field indicates, if the target supports multibaseline solution.

OMA-LPPe-AGNSS-GenericAssistanceDataSupport

The *OMA-LPPe-AGNSS-GenericAssistanceDataSupport* is used by the target to provide its GNSS-dependent LPPe AGNSS assistance data capabilities to the server.

```
-- ASN1START
OMA-LPPe-AGNSS-GenericAssistanceDataSupport ::=
                        SEQUENCE (SIZE (1..16)) OF OMA-LPPe-AGNSS-GenericAssistDataSupportElement
OMA-LPPe-AGNSS-GenericAssistDataSupportElement ::= SEQUENCE {
   gnss-ID
                                                 GNSS-ID,
   mechnanicsSupport
                                                 OMA-LPPe-AGNSS-MechanicsSupport OPTIONAL,
                                                                                   --Cond MechSupport
   dcbSupport
                                                 OMA-LPPe-AGNSS-DCBsupport
                                                                                  OPTIONAL,
                                                                              --Cond DCBsupport
                                                 {\tt OMA-LPPe-AGNSS-NavModelAccuracyModelDegradationSupport}
   {\tt navModelAccuracyModelDegradationSupport}
                                                 OPTIONAL,
                                                                                   --Cond NavModDegrSupport
    ccpAssistanceSuppport
                                                     GNSS-SignalIDs OPTIONAL,
                                                                                  --Cond CCPsupport
                                OMA-LPPe-AGNSS-NavModelSupport
    navModelSupport
                                                                      OPTIONAL,
                                                                                  --Cond NavModSupport
-- ASN1STOP
```

Conditional presence	Explanation
MechSupport	The field is mandatory present if the target device supports SV mechanics assistance.
	Otherwise the field is not present.
DCBsupport	The field is mandatory present if the target device supports differential code bias assistance.
	Otherwise the field is not present.
NavModDegrSupport	The field is mandatory present if the target device supports navigation model degradation
	model assistance. Otherwise the field is not present.
CCPsupport	This field is mandatory present, if the target supports CCP assistance for at least one signal of
	the GNSS. Otherwise it is not present.
NavModSupport	This field shall be included, if the target supports one or more LPPe navigation model types.
	Otherwise it is not present.

OMA-LPPe-AGNSS-GenericAssistanceDataSupport field descriptions

ccpAssistanceSupport

This field specifies the GNSS signal types for which CCP assistance is supported by the target device. This is represented by a bit string in *GNSS-SignalIDs*, with a one-value at the bit position means CCP assistance for the particular GNSS signal type is supported; a zero-value means not supported.

OMA-LPPe-AGNSS-MechanicsSupport

The OMA-LPPe-AGNSS-MechanicsSupport is used by the target to provide its mechanics assistance capabilities to the server.

2011 Open Mobile Alliance Ltd. All Rights Reserved.
Used with the permission of the Open Mobile Alliance Ltd. under the terms as stated in this document.

[OMA-Template-Spec-20100101-I]

```
-- ASN1START

OMA-LPPe-AGNSS-MechanicsSupport ::= SEQUENCE {
    ...
}

-- ASN1STOP
```

OMA-LPPe-AGNSS-DCBsupport

The OMA-LPPe-AGNSS-MechanicsSupport is used by the target to provide its Differential Code Bias assistance capabilities to the server.

```
-- ASN1START

OMA-LPPe-AGNSS-DCBsupport ::= SEQUENCE {
    ...
}

-- ASN1STOP
```

OMA-LPPe-AGNSS-NavModelAccuracyModelDegradationSupport

The OMA-LPPe-AGNSS- NavModelAccuracyModelDegradationSupport is used by the target to provide its navigation model degradation model assistance capabilities to the server.

```
-- ASN1START

OMA-LPPe-AGNSS-NavModelAccuracyModelDegradationSupport ::= SEQUENCE {
...
}

-- ASN1STOP
```

OMA-LPPe-AGNSS-NavModelSupport

The OMA-LPPe-AGNSS- NavModelSupport is used by the target to provide its navigation model assistance capabilities to the server.

```
-- ASN1START

OMA-LPPe-AGNSS-NavModelSupport := SEQUENCE {
   navModelSupport SEQUENCE (SIZE(1..8)) OF INTEGER(1..8) OPTIONAL,
   ...
}

-- ASN1STOP
```

OMA-LPPe-AGNSS-NavModelSupport field descriptions

navModelSupport

This field is used to indicate the navigation model support to the server. The sequence carries within the Model-IDs of the supported navigation mode types. IDs are specified in the description of *OMA-LPPe-AGNSS-NavigationModelReq*.

OMA-LPPe-AGNSS-HAgnssSupport

The OMA-LPPe-AGNSS-HAgnssSupport is used by the target to provide its HA GNSS capabilities to the server.

```
-- ASN1START
OMA-LPPe-AGNSS-HAgnssSupport ::= SEQUENCE {
                                        BIT STRING {ueBased (0), ueAssisted (1) } (SIZE(2)),
    modeSupport
    haGNSSpressureInformationSupport
                                        BOOLEAN,
   haGNSSantennaInformationSupport
                                        BIT STRING { antennaDescriptionSupported (0),
                                                     antennaOrientationSupported (1)
                                                      } (SIZE(8)),
    haGNSSperGNSSsupport
                                        SEQUENCE (SIZE(1..8)) OF OMA-LPPe-AGNSS-HAgnssPerGNSSsupport,
OMA-LPPe-AGNSS-HAgnssPerGNSSsupport::= SEQUENCE {
   anss-ID
                           GNSS-ID,
   haGNSSsignalSupport
                            GNSS-SignalIDs,
-- ASN1STOP
```

OMA-LPPe-AGNSS-HAgnssSupport field descriptions

modeSupport

This field is used to indicate

If bit 0 set, UE-based supported.

If bit 1 set, UE-assisted supported.

haGNSSpressureInformationSupport

This field is used to provide information, if the target is capable of providing absolute pressure information for improved delta-altitude performance.

haGNSSantennaInformationSupport

This field is used to carry the antenna information support.

haGNSSperGNSSsupport

This field is used to carry the HA GNSS signal measurement capabilities of the target.

gnss-ID

This field specifies the ID of the GNSS for which HA GNSS capabilities are provided.

haGNSSsignalSupport

This field specifies the GNSS signal types for which HA GNSS signal measurements are supported by the target device. This is represented by a bit string in *GNSS-SignalIDs*, with a one-value at the bit position means HA GNSS measurements for the particular GNSS signal type is supported; a zero-value means not supported.

6.5.1.11 AGNSS Capability Information Request

OMA-LPPe-AGNSS-RequestCapabilities

The IE OMA-LPPe-AGNSS-RequestCapabilities is used to request LPPe AGNSS capabilities information from the target.

2011 Open Mobile Alliance Ltd. All Rights Reserved.
Used with the permission of the Open Mobile Alliance Ltd. under the terms as stated in this document.

[OMA-Template-Spec-20100101-I]

-- ASN1STOP

OMA-LPPe-AGNSS-RequestCapabilities field descriptions

assistanceDataSupportListReq

This field is used to request the common and generic assistance data capabilities of the target.

environmentObservationSupportListReq

This field is used to request environment observation capabilities.

haGNSSsupportReq

This field is used to request HA GNSS capabilities of the target.

6.5.1.12 AGNSS Error Elements

OMA-LPPe-AGNSS-Error

The IE OMA-LPPe-AGNSS-Error is used by the target or server to provide GNSS Error Reasons.

OMA-LPPe-AGNSS-LocationServerErrorCauses

The IE *OMA-LPPe-AGNSS-LocationServerErrorCauses* is used by the server to provide GNSS Error Reasons to the target. The IE *OMA-LPPe-AGNSS-LocationServerErrorCauses* is used, when the IE *OMA-LPPe-AGNSS-Error* is included in the LPP Provide Assistance Data message extension by the server.

```
-- ASN1START
OMA-LPPe-AGNSS-LocationServerErrorCauses ::= SEQUENCE {
     waIonoErrorCauses ENUMERATED {     undefined,
                                        waIonoNotSupportedByServer,
                                         waIonoNotSupportedInTargetArea,
                                        waIonoNotSupportedForAnyRequestedGNSS,
                                        ... } OPTIONAL,
     ccpErrorCauses
                        ENUMERATED {
                                        undefined,
                                        ccpNotSupportedByServer,
                                        ccpNotSupportedInTargetArea,
                                         ccpNotSupportedForAnyRequestedSignal,
                                         ccpQorCannotBeMet,
                                         ccpUnableToModifyControlParameters,
                                        ccpMultiReferenceStationNotSupported,
                                        ccpNeighborListNotSupported,
                                        ccpSupportAreaAssistanceNotSupported,
                                         ... } OPTIONAL,
-- ASN1STOP
```

OMA-LPPe-AGNSS-TargetDeviceErrorCauses

The IE *OMA-LPPe-AGNSS-TargetDeviceErrorCauses* is used by the target to provide GNSS Error Reasons to the server. In addition, the target may return an additional error reason in the LPP proper. The IE *OMA-LPPe-AGNSS-TargetDeviceErrorCauses* is used, when the IE *OMA-LPPe-AGNSS-Error* is included in the LPP Provide Location Information message extension by the target.

```
-- ASN1START
OMA-LPPe-AGNSS-TargetDeviceErrorCauses ::= SEQUENCE {
                                         ENUMERATED {
    highAccuracyErrorCauses
                                                          undefined,
                                                          \verb|highAccuracyMethodNotSupported|,\\
                                                          ... } OPTIONAL,
    ionosphereMeasurementErrorCauses
                                         ENUMERATED {
                                                          undefined,
                                                          ionosphereMeasurementsNotSupported,
                                                          ionosphereMeasurementsNotAvailable,
                                                                 OPTIONAL,
                                         ENUMERATED {
                                                         undefined,
    environmentObservationErrorCauses
                                                          surfaceMeasurementsNotSupported,
                                                          surfaceMeasurementsNotAvailable,
                                                                  OPTIONAL,
                                                          undefined,
    haGNSSerrorCauses
                                         ENUMERATED {
                                                          haGNSSnotSupportedByTarget,
                                                          haGNSSunavailableForAllRequestedSignals,
                                                          haGNSSantennaInformationNotSupported,
                                                          haGNSSantennaInformationNotAvailable,
                                                          \verb|haGNSSpressureInformationNotSupported|,\\
                                                          haGNSSpressureInformationNotAvailable,
                                                          haGNSSunableToModifyControlParameters,
                                                          ... } OPTIONAL,
-- ASN1STOP
```

6.5.1.13 Common AGNSS Information Elements

OMA-LPPe-AGNSS-CCPreferenceStationID

The OMA-LPPe-AGNSS-CCPreferenceStationID IE defines a GNSS reference station.

OMA-LPPe-AGNSS-CCPreferenceStationID field descriptions

stationID

Defines the ID of the reference station. Reference stations IDs are used to link the CCP assistance to the correct reference station. IDs are allocated by the server. One reference station shall have one ID. The ID shall not change during the CCP assistance session.

[OMA-Template-Spec-20100101-I]

OMA-LPPe-AGNSS-CCPreferenceStationID field descriptions

maxReferenceStations

This field species the maximum number of reference stations that can be provided to the target at a time.

OMA-LPPe-AGNSS-AntennaDescription

The OMA-LPPe-AGNSS-Antenna Description is used to provide the target information on the antenna at the reference station.

The IE supports a straightforward mapping from RTCM 10403.1.

```
-- ASN1START
OMA-LPPe-AGNSS-AntennaDescription ::= SEQUENCE {
   antennaDescription CHOICE {
                             igsAntennaName
                             proprietaryName
                                               OMA-LPPe-CharArray,
                                               OMA-LPPe-CharArray,
   antennaSetupID
                         INTEGER (0..255)
                                               OPTIONAL,
                         OMA-LPPe-CharArray
   antennaSerialNumber
                                               OPTIONAL,
-- ASN1STOP
```

OMA-LPPe-AGNSS-AntennaDescription field descriptions

igsAntennaName

This field specifies the antenna equipment name as specified in RTCM 10403.1.

proprietaryName

This field carries proprietary antenna information.

antennaSetupId

Antenna setup information as specified in RTCM 10403.1..

antennaSerialNumber

Antenna serial number as issued by the antenna manufacturer.

6.5.1.14 **AGNSS Abort Elements**

OMA-LPPe-AGNSS-Abort

The IE OMA-LPPe-AGNSS-Abort is used by the target or server to provide GNSS Abort Reasons.

```
-- ASN1START
OMA-LPPe-AGNSS-Abort::= SEQUENCE {
   ccpAbort ENUMERATED { undefined,
                               ccpNotSupported,
                               {\tt ccpNotSupportedForProvidedSignals,}
                                         OPTIONAL,
      waIonoAbort ENUMERATED {
                              undefined,
                               waIonoNotSupported,
                               waIonoNotSupportedForProvidedGNSSs,
                               ... } OPTIONAL,
      } OPTIONAL,
```

2011 Mobile **Alliance** Open Ltd. Rights Reserved. Used with the permission of the Open Mobile Alliance Ltd. under the terms as stated in this document.

-- ASN1STOP

6.5.2 OTDOA Positioning

6.5.2.1 OTDOA Assistance Data

OMA-LPPe-OTDOA-ProvideAssistanceData

The IE OMA-LPPe-OTDOA-ProvideAssistanceData is used to provide assistance for UE-based OTDOA (E-UTRAN).

6.5.2.2 OTDOA Assistance Data Elements

OMA-LPPe-OTDOA-ReferenceCellInfo

The IE OMA-LPPe-OTDOA-ReferenceCellInfo is used by the location server to provide reference cell information for OTDOA assistance data.

OMA-LPPe-OTDOA-ReferenceCellInfo field descriptions

This field provides OTDOA reference cell information as specified in [LPP]. *positionCalculationInfoRef*

referenceCellInfo

This field provides position calculation assistance data for the reference cell.

OMA-LPPe-OTDOA-PositionCalculationInfoRef

The IE OMA-LPPe-OTDOA-PositionCalculationInfoRef is used by the location server to provide location and other information of the reference cell useful for UE-based OTDOA.

2011 Open Mobile Alliance Ltd. All Rights Reserved.
Used with the permission of the Open Mobile Alliance Ltd. under the terms as stated in this document.

[OMA-Template-Spec-20100101-I]

```
femtoCellInfo

SEQUENCE {
    location-reliability INTEGER(1..100) OPTIONAL,
    ...
    }

OPTIONAL, --Cond femto

...
}

-- ASN1STOP
```

Conditional presence	Explanation
driftRate	The field is mandatory present if fineRTDdriftRate is included in OMA-LPPe-OTDOA-
	NeighbourCellInfoList.
femto	This field is mandatory present if the reference cell is a HeNB femto cell; otherwise it is not
	present.

OMA-LPPe-OTDOA-PositionCalculationInfoRef field descriptions

systemFrameNumber

This field specifies the E-UTRA system frame number of the reference cell at which the *rtdInfo* included in *OMA-LPPe-OTDOA-NeighbourCellInfoList* is valid.

rtdReferenceStd

This field specifies the standard deviation of the timing of the reference cell, used to determine the RTD values provided in *OMA-LPPe-OTDOA-NeighbourCellInfoList*. This field shall be provided if available.

cellI ocation

This field defines the antenna location of the reference cell.

reference-point

This field provides the reference point used to define the cell location. If this field is absent the reference point is the default reference point provided in LPPe common IEs.

relative-location

This field provides the location of the cell relative to the reference point. If this field is absent the cell location coincides with the reference point location.

location-reliability

The field provides the reliability R of the HeNB location. The probability that the HeNB location has not changed is given as a percentage. R may be based on historic change or persistence of the HeNB location over a period of time and the time interval since the HeNB location was last provided to or verified by the server. Note that location reliability is distinct from location accuracy and refers to the possibility of an HeNB having been moved to a new location. This field shall be provided if available.

OMA-LPPe-OTDOA-NeighbourCellInfoList

The IE *OMA-LPPe-OTDOA-NeighbourCellInfoList* is used by the location server to provide neighbour cell information for OTDOA assistance data.

OMA-LPPe-OTDOA-NeighbourCellInfoList field descriptions

neighbourCellInfoList-eNB

This field provides OTDOA neighbour cell information for eNodeBs. Either neighbourCellInfoList-eNB or neighbourCellInfoList-HeNB or both shall be present.

neighbourCellInfoList-HeNB

This field provides OTDOA neighbour cell information for Home eNodeBs. Either neighbourCellInfoList-eNB or neighbourCellInfoList-HeNB or both shall be present.

OMA-LPPe-OTDOA-NeighbourCellInfoElement-eNB

The IE *OMA-LPPe-OTDOA-NeighbourCellInfoElement-eNB* is used by the location server to provide neighbour cell information for one eNodeB or several co-located eNodeBs as part of OTDOA assistance data.

OMA-LPPe-OTDOA-NeighbourCellInfoElement-eNB field descriptions

relative-Location

This field provides the location and optional uncertainty in location of the antenna of the eNodeB relative to the reference point used to define the location of the reference cell. For an eNodeB with multiple antennas or a set of co-located eNodeBs, the location may be averaged.

otdoa-eNB-CellDataList

This field provides OTDOA neighbour cell information for one or more eNodeBs sharing a common eNodeB antenna, or using antennas in close proximity to one another.

OMA-LPPe-OTDOA-NeighbourCellInfoElement-HeNB

The IE *OMA-LPPe-OTDOA-NeighbourCellInfoElement-HeNB* is used by the location server to provide neighbour cell information for one Home eNodeB as part of OTDOA assistance data.

OMA-LPPe-OTDOA-NeighbourCellInfoElement-HeNB field descriptions

relative-Location

This field provides the location and optional uncertainty in location of the antenna of the Home eNodeB relative to the reference point used to define the location of the reference cell.

OMA-LPPe-OTDOA-NeighbourCellInfoElement-HeNB field descriptions

location-reliability

The field provides the reliability R of the HeNB location. The probability that the HeNB location has not changed is given as a percentage. R may be based on historic change or persistence of the HeNB location over a period of time and the time interval since the HeNB location was last provided to or verified by the server. Note that location reliability is distinct from location accuracy and refers to the possibility of an HeNB having been moved to a new location. This field shall be provided if available.

otdoa-HeNB-CellDataList

This field provides OTDOA neighbour cell information for the Home eNodeB.

OMA-LPPe-OTDOA-CellData

The IE *OMA-LPPe-OTDOA-CellData* is used by the location server to provide neighbour cell information for one eNodeB or Home eNodeB as part of OTDOA assistance data.

```
-- ASN1START
OMA-LPPe-OTDOA-CellData ::= SEQUENCE {
    otdoa-NeighbourCellInfoElement OTDOA-NeighbourCellInfoElement,
    rtdInfo
                                    SEOUENCE {
                                                                INTEGER (0..10229)
                                            subframeOffset
                                                                                        OPTIONAL.
                                            fineRTDstd
                                                                INTEGER (0..99999),
                                                              OMA-LPPe-OTDOA-RTDquality,
                                                                                        OPTIONAL,
                                            fineRTDdriftRate
                                                                INTEGER (-100..100)
                                    },
-- ASN1STOP
```

OMA-LPPe-OTDOA-Neighbour CellData field descriptions

otdoa-NeighbourCellInfoElement

This field provides OTDOA neighbour cell information as specified in [LPP]

rtdInfo

This field specifies the real time difference between this neighbour cell and the reference cell.

subframeOffset

This field specifies the subframe offset between this cell and the reference cell. Define T_{ref} as the time of beginning of frame with SFN_{ref} =0 of the reference cell; define T_{nc} as the time of beginning of frame with SFN_{nc} =0 of this neighbour cell occurring immediately after the time T_{ref} . Then $subframeOffset = T_{nc}$ - T_{ref} in units of 1-subframe (1ms). In other words, $SFN_{nc} = SFN_{ref} + (subframeOffset/10)$. This field shall be provided if available.

fineRTD

This field specifies the Real Time Difference between this cell and the reference cell in units of 10 ns. Define t_{ref} as the time of beginning of a subframe of the reference cell; define t_{nc} as the time of beginning of the subframe of this neighbour cell occurring immediately after the time t_{ref} . Then $fineRTD = t_{nc}$ - t_{ref} in units of 10 ns.

fineRTDstd

This field specifies the standard deviation of the *fineRTD* value.

fineRTDdriftRate

This field specifies the drift rate of the RTD between this cell and the reference cell in units of 1 nano-second per second. A positive value indicates that the reference cell clock is running at a greater frequency than the neighbouring cell clock. This field shall be provided if available.

OMA-LPPe-OTDOA-RTDquality

The IE *OMA-LPPe-OTDOA-RTDquality* is used by the location server to provide the quality of the Real Time Difference (RTD) information.

OMA-LPPe-OTDOA-RTDquality field descriptions

resolution

This field specifies the resolution of the provided *quality* field. Enumerated values correspond to 5, 10, 50, and 100 ns, respectively.

quality

This field specifies the standard deviation of the RTD (or of the timing of the reference cell).

6.5.2.3 OTDOA Assistance Data Request

OMA-LPPe-OTDOA-RequestAssistanceData

The OMA-LPPe-OTDOA-RequestAssistanceData is used to request assistance for UE-based OTDOA.

```
-- ASN1START
OMA-LPPe-OTDOA-RequestAssistanceData ::= SEQUENCE {
    lteCell
                                SEQUENCE {
                                    physCellId
                                                INTEGER (0..503),
                                    eARFCN
                                                    ARFCN-ValueEUTRA.
                                    ecgi
                                                    CellGlobalIdEUTRA-AndUTRA
                                                                                         OPTIONAL,
                                BIT STRING {
    requestedCells
                                        eNBs
                                                (0),
(1) }
                                                        (SIZE (1..8)),
                                        heNBs
-- ASN1STOP
```

OMA-LPPe-OTDOA-RequestAssistanceData field descriptions

lteCell

This field specifies the Cell-ID of the serving or non-serving but visible LTE cell of the target device.

requested Cells

This field specifies whether OTDOA assistance data is requested for eNodeBs, Home eNodeBs, or both. A one value at the bit position means requested.

6.5.2.4 OTDOA Location Information

OMA-LPPe-OTDOA-ProvideLocationInformation

The OMA-LPPe-OTDOA-ProvideLocationInformation is used to provide OTDOA-based position estimate (UE-based). It

may also be used to provide UE-based OTDOA positioning specific error reason. The actual location estimate is provided in the LPP proper (CommonIEsProvideLocationInformation).

6.5.2.5 OTDOA Location Information Elements

OMA-LPPe-OTDOA-LocationInformation

The IE *OMA-LPPe-OTDOA-LocationInformation* is used by the target device to provide OTDOA location information to the location server. Note that in the event that the target device is unable to calculate a location estimate using UE-based OTDOA, it may still return OTDOA measurements to the server using LPP if permitted by the server in the LPP common IEs in the Request Location Information message.

OMA-LPPe-OTDOA-LocationInformation field descriptions

systemFrameNumber

This field specifies the SFN for which the location Estimate (provided in the LPP common IEs) is valid.

physCellId

This field specifies the physical cell identity of the cell for which the systemFrameNumber is provided.

cellGlobalId

This field specifies the ECGI, the globally unique identity of a cell in E-UTRA, of the cell for which the systemFrameNumber is provided.

6.5.2.6 OTDOA Location Information Request

OMA-LPPe-OTDOA-RequestLocationInformation

The OMA-LPPe-OTDOA-RequestLocationInformation is used to request OTDOA-based position estimate (UE-based).

```
-- ASN1START

OMA-LPPe-OTDOA-RequestLocationInformation ::= SEQUENCE {
    assistanceAvailability BOOLEAN,
    ...
}

-- ASN1STOP
```

2011 Open Mobile Alliance Ltd. All Rights Reserved.
Used with the permission of the Open Mobile Alliance Ltd. under the terms as stated in this document.

OMA-LPPe-OTDOA-RequestLocationInformation field descriptions

assistanceAvailability

This field indicates whether the target device may request additional OTDOA assistance data from the server. TRUE means allowed and FALSE means not allowed.

6.5.2.7 OTDOA Capability Information

OMA-LPPe-OTDOA-ProvideCapabilities

The OMA-LPPe-OTDOA-ProvideCapabilites is used by the target to provide its OTDOA capabilities to the server.

OMA-LPPe-OTDOA-ProvideCapabilites field descriptions

eNodeB-AD-sup

This field, if present, indicates that the target supports OTDOA assistance data for eNodeBs.

home-eNodeB-AD-sup

This field, if present, indicates that the target supports OTDOA assistance data for Home eNodeBs.

6.5.2.8 OTDOA Capability Information Request

OMA-LPPe-OTDOA-RequestCapabilities

The OMA-LPPe-OTDOA-RequestCapabilities is used to request OTDOA capabilities information from the target.

```
-- ASN1START

OMA-LPPe-OTDOA-RequestCapabilities ::= SEQUENCE {
    ...
}

-- ASN1STOP
```

6.5.2.9 OTDOA Error Elements

– OMA-LPPe-OTDOA-Error

The IE *OMA-LPPe-OTDOA-Error* is used by the location server or target device to provide OTDOA error reasons to the target device or location server, respectively.

[OMA-Template-Spec-20100101-I]

-- ASN1STOP

OMA-LPPe-OTDOA-LocationServerErrorCauses

The IE OMA-LPPe-OTDOA-LocationServerErrorCauses is used by the location server to provide OTDOA error reasons to the target device.

```
-- ASN1START
OMA-LPPe-OTDOA-LocationServerErrorCauses ::= SEQUENCE {
                ENUMERATED { undefined,
                                 {\tt locationCalculationAssistanceDataNotSupported,}
                                  {\tt locationCalculationAssistanceDataSupportedButCurrentlyNotAvailable,}
                             },
-- ASN1STOP
```

OMA-LPPe-OTDOA-TargetDeviceErrorCauses

The IE OMA-LPPe-OTDOA-TargetDeviceErrorCauses is used by the target device to provide OTDOA error reasons to the location server.

```
-- ASN1START
OMA-LPPe-OTDOA-TargetDeviceErrorCauses ::= SEQUENCE {
    cause
               ENUMERATED {
                                undefined,
                                there-were-not-enough-signals-received-for-ueBased-otdoa,
                                location-calculation-assistance-data-missing,
                            },
-- ASN1STOP
```

6.5.3 EOTD Positioning

6.5.3.1 **EOTD Assistance Data**

OMA-LPPe-EOTD-ProvideAssistanceData

The IE OMA-LPPe-EOTD-ProvideAssistanceData is used to provide assistance for UE-based and UE-assisted EOTD-based methods.

```
-- ASN1START
OMA-LPPe-EOTD-ProvideAssistanceData ::= SEQUENCE {
                       OMA_LPPe-EOTD-ReferenceBTSForAssistance
   referenceBTS
                                                                              OPTIONAL,
                                                                                           --Cond NotError
                                OMA-LPPe-EOTD-MsrAssistDataList
   msrAssistDataList
                                                                              OPTIONAL,
   {\tt systemInfoAssistDataList} \qquad {\tt OMA-LPPe-EOTD-SystemInfoAssistDataList}
                                                                              OPTIONAL,
    eotdError
                                OMA-LPPe-EOTD-Error
                                                                              OPTIONAL,
-- ASN1STOP
```

2011 Open **Alliance** ΔΙΙ Mobile Ltd. Rights Reserved. Used with the permission of the Open Mobile Alliance Ltd. under the terms as stated in this document.

Conditional presence	Explanation
NotError	The field is mandatory present unless the IE OMA-LPPe-EOTD-ProvideAssistanceData
	contains an error message.

OMA-LPPe-EOTD-ProvideAssistanceData field descriptions	
referenceBTS	
This field defines the reference BTS for E-OTD positioning.	
msrAssistDataList	
This field identifies the BTSs that are used for E-OTD positioning.	
systemInfoAssistDataList	
This field identifies the BTSs that are used for E-OTD positioning. This field is used in dedicated mode, packet idle mode,	
packet transfer mode, or dual transfer mode.	
eotdError	
This field provides the E-OTD assistance data error.	

6.5.3.2 EOTD Assistance Data Elements

OMA-LPPe-EOTD-ReferenceBTSForAssistance

The IE *OMA-LPPe-EOTD-ReferenceBTSForAssistance* is used to define the reference BTS for E-OTD positioning. The RTD and 51 multiframe offset values in the *OMA-LPPe-EOTD-MsrAssistDataList* IE and in the *OMA-LPPe-EOTD-SystemInfoAssistDataList* are calculated relative to the BTS indicated in this element.

Inclusion of this parameter is mandatory for E-OTD since it is not possible to reliably default to the current serving BTS for the target, as there is a chance that the server does not know this. If the E-OTD systemInfoAssistDataList in IE OMA-LPPe-EOTD-ProvideAssistData is present, the current serving cell must be the same as reference BTS identified in this element.

Conditional presence	Explanation
UE-based	The field is mandatory present if the assistance is for UE-based E-OTD, otherwise it is not
	present.

OMALIND, FOTD D.C., PTCF 4
OMA-LPPe-EOTD-ReferenceBTSForAssistance field descriptions
bsicAndCarrier
This field includes the BSIC and BCCH of the reference BTS.
timeSlotScheme
The time slot scheme field indicates the type of transmission scheme the particular BTS is using.
btsPosition
In this field, the reference BTS position is given.

2011 Open Mobile Alliance Ltd. All Rights Reserved.
Used with the permission of the Open Mobile Alliance Ltd. under the terms as stated in this document.

OMA-LPPe-EOTD-MsrAssistDataList

This element identifies BTSs that are used for E-OTD measurements. This element helps the UE to make measurements from neighbor BTS (even below decoding level). This element is optional in the E-OTD assistance data. The presence of this element means that the UE should try to measure the E-OTD values between the reference BTS and the BTSs identified in this element.

This element is used to deliver E-OTD measurement assistance data for those BTSs, that are not included in the systemInfoAssistDataList of the reference BTS in the IE OMA-LPPe-EOTD-ProvideAssistanceData, if necessary.

The RTD and 51 multiframe offset values are calculated relative to the BTS indicated in the E-OTD Reference BTS in Provide Assistance Data.

```
-- ASN1START
OMA-LPPe-EOTD-MsrAssistDataList ::= SEQUENCE (SIZE (1..15)) OF OMA-LPPe-EOTD-MsrAssistBTS
OMA-LPPe-EOTD-MsrAssistBTS ::= SEQUENCE {
    bsicAndCarrier
                       OMA-LPPe-CellNonUniqueIDGERAN,
   multiFrameOffset
                       OMA-LPPe-EOTD-MultiFrameOffset,
    timeSlotScheme
                       OMA-LPPe-EOTD-TimeSlotScheme,
                       OMA-LPPe-EOTD-RoughRTD.
    roughRTD
    expectedOTD
                       OMA-LPPe-EOTD-ExpectedOTD,
    calcAssistanceBTS OMA-LPPe-EOTD-CalcAssistanceBTS
                                                            OPTIONAL,
                                                                        --Cond UE-based
-- ASN1STOP
```

Conditional presence	Explanation
UE-based	The field is mandatory present if the assistance is required for UE-based positioning.

OMA-LPPe-EOTD-MsrAssistDataList field descriptions

bsicAndCarrier

This field includes the BSIC and BCCH of the reference BTS.

multiFrameOffset

This field indicates the frame difference between the start of the 51 multiframes frames being transmitted from this BTS and the reference BTS.

timeSlotScheme

The time slot scheme field indicates the type of transmission scheme the reference BTS is using.

roughRTD

This field indicates the rough RTD value between this BTS and reference BTS.

expectedOTD

This field indicates the OTD value that the target is expected to measure between this BTS and reference BTS in the estimated location of the target.

calcAssistanceBTS

This field specifies the coordinates of the neighbour BTSs that are used for E-OTD measurements, and also fine RTD values. This information allows the target to calculate its own location. This IE is used for UE-based E-OTD positioning.

OMA-LPPe-EOTD-SystemInfoAssistDataList

This element identifies those BTSs in the System Information Neighbor List that are used for E-OTD measurements. This list is sent in the dedicated mode, packet idle mode, packet transfer mode, or dual transfer mode. This element helps the target to make measurements from those neighbour BTSs (even below decoding level). This element is optional. The presence of this

element means that the target should use the BTSs identified here to the E-OTD measurements.

The RTD and 51 multiframe offset values are calculated relative to the reference BTS.

```
-- ASN1START
OMA-LPPe-EOTD-SystemInfoAssistDataList ::= SEQUENCE (SIZE (1..32)) OF OMA-LPPe-EOTD-SystemInfoAssistBTS
OMA-LPPe-EOTD-SystemInfoAssistBTS ::= CHOICE{
   notPresent
                       NULL,
                       OMA-LPPe-EOTD-AssistBTSData
   present
OMA-LPPe-EOTD-AssistBTSData ::= SEQUENCE {
                       INTEGER (0..63),
   multiFrameOffset OMA-LPPe-EOTD-MultiFrameOffset,
    timeSlotScheme
                       OMA-LPPe-EOTD-TimeSlotScheme,
                       OMA-LPPe-EOTD-RoughRTD,
   roughRTD
    expectedOTD
                       OMA-LPPe-EOTD-ExpectedOTD
                                                            OPTIONAL,
    calcAssistanceBTS OMA-LPPe-EOTD-CalcAssistanceBTS
                                                            OPTIONAL,
                                                                        --Cond UE-based
-- ASN1STOP
```

Conditional presence	Explanation
UE-based	The field is mandatory present if the assistance is required for UE-based positioning.

OMA-LPPe-EOTD-SystemInfoAssistDataList field descriptions

notPresent

This field indicates that assistance data related to the BTS corresponding to the current location in *OMA-LPPe-EOTD-SystemInfoAssistDataList* is not present.

present

This field contains the assistance data related to the BTS corresponding to the current location in *OMA-LPPe-EOTD-SystemInfoAssistDataList*.

hsic

This field indicates the BSIC (Base Station Identity Code) of the particular BTS.

multiFrameOffset

This field indicates the frame difference between the start of the 51 multiframes frames being transmitted from this BTS and the reference BTS.

timeSlotScheme

The time slot scheme field indicates the type of transmission scheme the reference BTS is using.

roughRTD

This field indicates the rough RTD value between this BTS and reference BTS.

expectedOTD

This field indicates the OTD value that UE is expected to measure between this BTS and reference BTS in its current estimated location.

calcAssistanceBTS

This field specifies the coordinates of neighbour BTSs that are used for E-OTD measurements, and also fine RTD values. This information allows the UE to calculate its own location. This field is used in UE-based E-OTD positioning.

OMA-LPPe-EOTD-CalcAssistanceBTS

The *OMA-LPPe-EOTD-CalcAssistanceBTS* tells the coordinates of neighbour BTSs that are used for E-OTD measurements, and also fine RTD values. This information allows the target to calculate its own location.

```
-- ASN1START
OMA-LPPe-EOTD-CalcAssistanceBTS ::= SEQUENCE {
    fineRTD
                        OMA-LPPe-EOTD-FineRTD
    fineRTD OMA-LPPe-EOTD-FineRTD, relativePos OMA-LPPe-EOTD-relativePos,
OMA-LPPe-EOTD-relativePos ::= SEQUENCE {
    relativeNorth OMA-LPPe-EOTD-RelDistance,
    relativeEast
                        OMA-LPPe-EOTD-RelDistance,
                       OMA-LPPe-EOTD-RelativeAlt
    relativeAlt
                                                          OPTIONAL,
OMA-LPPe-EOTD-FineRTD ::= INTEGER(0..255)
OMA-LPPe-EOTD-RelDistance ::= INTEGER (-200000..200000)
OMA-LPPe-EOTD-RelativeAlt ::= INTEGER (-4000..4000)
-- ASN1STOP
```

OMA-LPPe-EOTD-CalcAssistanceBTS field descriptions

fineRTD

This field indicates the fine RTD value between this BTS and reference BTS. It provides the 1/256 bit duration resolution to the value expressed in the corresponding Rough RTD field. This RTD value is the RTD value of TS0s (i.e. the difference in starting of TS0), not only the RTD between starts of bursts. The RTD is defined as T_{BTS} - T_{Ref} , where T_{BTS} is the time of the start of TS0 in the BTS in question, and T_{Ref} is the time of the start of the TS0 in the reference BTS.

Scale factor 1/256 GSM bits. Range [0..1-2⁻⁸] GSM bits.

relativePos

This field specifies the position of the cell with respect to the reference cell.

relativeNorth

This field indicates the distance of the neighbour BTS from the reference BTS in North (negative values mean South) direction. The used reference ellipsoid is WGS 84 ellipsoid.

Scale factor 0.03/3600 degrees, range [-6000..6000] 1/3600 degrees.

relativeEast

This field indicates the distance of the neighbour BTS from the reference BTS in East (negative values mean West) direction. The used reference ellipsoid is WGS 84 ellipsoid.

Scale factor 0.03/3600 degrees, range [-6000..6000] 1/3600 degrees.

relativeAlt

This field indicates the altitude of the neighbor BTS relative to the reference BTS in meters. This field is optional.

Scale factor 1 m, range [-4000, 4000] meters.

6.5.3.3 EOTD Assistance Data Request

OMA-LPPe-EOTD-RequestAssistanceData

The OMA-LPPe-EOTD-RequestAssistanceData is used to request assistance for UE-based and UE-assisted EOTD-based methods.

```
-- ASN1START

OMA-LPPe-EOTD-RequestAssistanceData ::= SEQUENCE {
   eotdAssistanceReq     BIT STRING { ueAssisted (0), ueBased (1) },
   ...
```

```
-- ASN1STOP
```

OMA-LPPe-EOTD-RequestAssistanceData field descriptions

eotdAssistanceReq

This field specifies, which kind of assistance data is requested for.

If bit 0 is set, assistance for UE-assisted E-OTD positioning is requested.

If bit 1 is set, assistance for UE-based E-OTD positioning is requested.

6.5.3.4 **EOTD Location Information**

OMA-LPPe-EOTD-ProvideLocationInformation

The purpose of the OMA-LPPe-EOTD-ProvideLocationInformation element is to provide OTD measurements of signals sent from the reference and neighbor base stations. The length of this element depends on the number of neighbor cells for which OTD measurements have been collected. BTSs which cannot be measured or whose measurements are excessively inaccurate need not be reported. The target may include measurements for other BTSs not given in the assistance data by the server.

```
-- ASN1START
OMA-LPPe-EOTD-ProvideLocationInformation ::= SEQUENCE {
    eotdMsrElement OMA-LPPe-EOTD-MsrElement eotdError OMA-LPPe-EOTD-Error
                                                                    OPTIONAL,
                                                                    OPTIONAL,
-- ASN1STOP
```

6.5.3.5 **EOTD Location Information Elements**

OMA-LPPe-EOTD-MsrElement

The OMA-LPPe-EOTD-MsrElement consists of the EOTD location information measurements provided by the target to the server.

```
-- ASN1START
OMA-LPPe-EOTD-MsrElement ::= SEQUENCE {
    refFrameNumber INTEGER(0..42431),
referenceTimeSlot OMA-LPPe-EOTD-ModuloTimeSlot,
    toaMeasurementsOfRef OMA-LPPe-EOTD-TOA-MeasurementsOfRef stdResolution BIT STRING(SIZE(2)),
                                                                                                                OPTIONAL,
     stdResolution
    taCorrection INTEGER(0..960) otd-FirstSetMsrs SEQUENCE (SIZE(1..15)) OF OMA-LPPe-EOTD-MeasurementWithID
                                                                                                                OPTIONAL,
                                                                                                                OPTIONAL
{\tt OMA-LPPe-EOTD-TOA-MeasurementsOfRef ::= SEQUENCE \ \{}
    refQuality BIT STRING(SIZE(5)), numOfMeasurements BIT STRING(SIZE(3)),
-- ASN1STOP
```

2011 Open **Alliance** ΔΙΙ Mobile I td Rights Reserved.

OMA-LPPe-EOTD-MsrElement field descriptions

refFrameNumber

This field indicates the frame number of the last measured burst from the reference BTS modulo 42432. This information can be used as a time stamp for the measurements.

Scale factor 1 frame.

referenceTimeSlot

Reference Time Slot indicates the time slot modulo 4 relative to which the target reports the reference BTS measurements.

NOTE: If target does not know timeslot scheme, the target reports the used timeslot. Target can only report results based on one time slot (N) or two time slots (N and N+4). If the target knows the timeslot scheme, it can make measurements from several timeslots and reports that the used timeslot is zero (and makes correction).

toaMeasurementsOfRef

This field consists of reference quality and number of measurements.

stdResolution

Std Resolution field includes the resolution used in Reference Quality field and Std of EOTD Measurements field. Encoding on 2 bits as follows:

'00'	10 meters;
'01'	20 meters;
'10'	30 meters;
'11'	Reserved.

taCorrection

This field indicates the estimate of the time difference between the moment that the target uses to adjust its internal timing for reception and transmission (e.g. corresponding to maximum energy) and the estimate of the reception of the first arriving component from the serving BTS. This value can be used as a correction by the server to the Timing Advance (TA) value when the distance between the target and the serving BTS is estimated based on TA.

The value *TACorrection* in this field corresponds to the TA Correction in bit periods as follows:

- TA Correction in bit periods = TACorrection/64 -8.

Scale factor 1/64 bit period, range [-8..+7] bit periods.

Negative TA Correction in bits indicates that the first signal component from the serving BTS is estimated to arrive before the moment used for communication.

otd-FirstSetMsrs

Measured neighbors in OTD measurements.

refQuality

Reference Quality field includes the standard deviation of the TOA measurements from the reference BTS with respect to T_{Ref} (where T_{Ref} is the time of arrival of signal from the reference BTS used to calculate the OTD values). This field is optional. The Reference Quality field can be used to evaluate the reliability of E-OTD measurements in the server and in weighting of the E-OTD values in the location calculation.

Following linear 5 bit encoding is used:

```
'00000' 0 - (R*1-1) meters;

'00001' R*1 - (R*2-1) meters;

'00010' R*2 - (R*3-1) meters;

...

'11111' R*31 meters or more.
```

where R is the resolution defined by Std Resolution field. For example, if R=20 meters, corresponding values are 0-19 meters, 20-39 meters, 40-59 meters, ..., 620+ meters.

OMA-LPPe-EOTD-MsrElement field descriptions

numOfMeasurements

Number of Measurements for the Reference Quality field is used together with Reference Quality to define quality of the reference base site TOA. The field indicates how many measurements have been used in the target to define the standard deviation of the measurements. The following 3 bit encoding is used:

```
'000': 2-4;

'001': 5-9;

'010': 10-14

'011': 15-24;

'100': 25-34;

'101': 35-44;

'110': 45-54;

'111': 55 or more.
```

OMA-LPPe-EOTD-MeasurementWithID

The OMA-LPPe-EOTD-MeasurementWithID defines the EOTD measurement for BTS with known ID.

```
-- ASN1START
OMA-LPPe-EOTD-MeasurementWithID ::= SEQUENCE {
    neighborIdentity OMA-LPPe-EOTD-NeighborIdentity, nborTimeSlot OMA-LPPe-EOTD-ModuloTimeSlot,
    nborTimeSlot
                             OMA-LPPe-EOTD-EOTDOuality,
    eotdQuality
    otdValue
                             OMA-LPPe-EOTD-OTDValue,
OMA-LPPe-EOTD-NeighborIdentity ::= CHOICE {
    bsicAndCarrier OMA-LPPe-CellNonUniqueIDGERAN,
                         OMA-LPPe-EOTD-CellID,
    \verb| multiFrameCarrier| OMA-LPPe-EOTD-MultiFrameCarrier|,
                         OMA-LPPe-EOTD-RequestIndex,
    requestIndex
    requestIndex OMA-LPPe-EOTD-RequestIndex, systemInfoIndex OMA-LPPe-EOTD-SystemInfoIndex,
    ciAndLac
                         OMA-LPPe-CellLocalIdGERAN,
OMA-LPPe-EOTD-EOTDQuality ::= SEQUENCE {
    nbrOfMeasurements
                                 BIT STRING(SIZE(3)),
                                  BIT STRING(SIZE(5)),
    stdOfEOTD
OMA-LPPe-EOTD-OTDValue ::= INTEGER (0..39999)
OMA-LPPe-EOTD-CellID ::= INTEGER (0..65535)
OMA-LPPe-EOTD-RequestIndex ::= INTEGER (1..16)
OMA-LPPe-EOTD-SystemInfoIndex ::= INTEGER (1..32)
OMA-LPPe-EOTD-MultiFrameCarrier ::= SEQUENCE {
   bcchCarrier
                       OMA-LPPe-EOTD-BCCHCarrier,
    multiFrameOffset
                         OMA-LPPe-EOTD-MultiFrameOffset,
OMA-LPPe-EOTD-BCCHCarrier ::= INTEGER (0..1023)
-- ASN1STOP
```

OMA-LPPe-EOTD-MeasurementWithID field descriptions

neighborIdentity

This field identifies the neighbour cell.

nborTimeSlot

Neighbor Time Slot indicates the time slot modulo 4 relative to which the UE reports the neighbor BTS measurements.

NOTE: If the UE does not know the timeslot scheme, the target reports the used timeslot. Target can only report a result based on one time slot (N) or two time slots (N and N+4). If the target knows the timeslot scheme, the target can make measurements from several timeslots and reports that the used timeslot is zero (and makes the correction).

eotdQuality

This field includes the number of measurements and the standard deviation of EOTD measurements.

otdValue

This field indicates the measured OTD value between the receptions of signals from the reference and the neighbour BTS. The OTD is defined as T_{Nbor} - T_{Ref} (modulo burst length) where T_{Nbor} is the time of arrival of signal from the neighbour BTS, and T_{Ref} is the time of arrival of signal from the reference BTS.

The scale factor is 1/256 GSM bits. Range [0..156.2461] GSM bits.

bsicAndCarrier

Cell identity is specified using BSIC and BCCH carrier.

ci

Cell identity is told using CI, and the LAC is the same as the current serving BTS.

multiFrameCarrier

Cell identity is specified using 51 Multiframe offset and BCCH carrier.

requestIndex

Cell identity is specified using an index referring to the BTS listed in the assistance data component *OMA-LPPe-EOTD-MsrAssistdDataList*.

systemInfoIndex

Cell identity is specified using an index referring to the BTS listed in the BCCH allocation list of the serving BTS, *OMA-LPPe-EOTD-SystemInfoAssistDataList* component of assistance data. This type of neighbor identity shall not be used by the target unless it has received the "E-OTD Measurement Assistance Data for System Information List Element" from the server for this cell.

ciAndLac

Cell identity is specified using CI and the LAC.

nbrOfMeasurements

Number of Measurements field is used together with Std of EOTD Measurements field to define quality of a reported EOTD measurement. The field indicates how many EOTD measurements have been used in the target to define the standard deviation of these measurements. The following 3 bit encoding is used.

```
'000': 2-4;

'001': 5-9;

'010': 10-14;

'011': 15-24;

'100': 25-34;

'101': 35-44;

'110': 45-54;

'111': 55 or more.
```

OMA-LPPe-EOTD-MeasurementWithID field descriptions

stdOfEOTD

Std of EOTD Measurements field includes standard deviation of EOTD measurements. It can be used to evaluate the reliability of EOTD measurements in the server and in weighting of the OTD values in location calculation.

Following linear 5 bit encoding is used:

```
'00000' 0 - (R*1-1) meters;

'00001' R*1 - (R*2-1) meters;

'00010' R*2 - (R*3-1) meters;

...

'11111' R*31 meters or more.
```

where R is the resolution defined by Std Resolution field. For example, if R=20 meters, corresponding values are 0-19 meters, 20-39 meters, 40-59 meters, ..., 620+ meters.

multiFrameOffset

This field indicates the frame difference between the start of the 51 multiframes frames arriving from this BTS and the reference BTS. The multiframe offset is defined as T_{BTS} - T_{Ref} , where T_{BTS} is the time of the start of the 51 multiframe in the BTS in question, and T_{Ref} is the time of the start of the 51 multiframe in the reference BTS.

The scale factor is 1 frame.

6.5.3.6 EOTD Location Information Request

OMA-LPPe-EOTD-RequestLocationInformation

The *OMA-LPPe-EOTD-RequestLocationInformation* is used to request EOTD-based position estimate (UE-based) and measurements (UE-assisted).

```
-- ASN1START

OMA-LPPe-EOTD-RequestLocationInformation ::= SEQUENCE {
    ...
}

-- ASN1STOP
```

6.5.3.7 EOTD Capability Information

OMA-LPPe-EOTD-ProvideCapabilities

The OMA-LPPe-EOTD-ProvideCapabilites is used by the target to provide its EOTD capabilities to the server.

```
-- ASN1START

OMA-LPPe-EOTD-ProvideCapabilities ::= SEQUENCE {
    eotdSupport BIT STRING{ ueBased(0), ueAssisted(1) },
    ...
}

-- ASN1STOP
```

6.5.3.8 EOTD Capability Information Request

OMA-LPPe-EOTD-RequestCapabilities

The OMA-LPPe-EOTD-RequestCapabilities is used to request EOTD capabilities information from the target.

```
-- ASN1START

OMA-LPPe-EOTD-RequestCapabilities ::= SEQUENCE {
    ...
}

-- ASN1STOP
```

6.5.3.9 EOTD Error Elements

– OMA-LPPe-EOTD-Error

The *OMA-LPPe-EOTD-Errors* is used by the location server or target device to provide E-OTD error reasons to the target device or location server, respectively.

OMA-LPPe-EOTD-LocationServerErrorCauses

The OMA-LPPe-EOTD-LocationServerErrorCauses is used by the location server to provide E-OTD error reasons to the target device.

OMA-LPPe-EOTD-TargetDeviceErrorCauses

The OMA-LPPe-EOTD-TargetDeviceErrorCauses is used by the target device to provide E-OTD error reasons to the location server.

```
-- ASN1START
```

2011 Open Mobile Alliance Ltd. All Rights Reserved.
Used with the permission of the Open Mobile Alliance Ltd. under the terms as stated in this document.

[OMA-Template-Spec-20100101-I]

6.5.3.10 EOTD Common Information

OMA-LPPe-EOTD-TimeSlotScheme

```
-- ASN1START

OMA-LPPe-EOTD-TimeSlotScheme ::= ENUMERATED {
   equalLength (0),
   variousLength (1)
}

-- ASN1STOP
```

OMA-LPPe-EOTD-TimeSlotScheme field descriptions

OMA-LPPe-EOTD-TimeSlotScheme

The time slot scheme field indicates the type of transmission scheme the reference BTS is using. If the target measures BTSs signals from time slots other than 0 or 4 and the target is informed about the burst length schemes used by BTSs, the target can compensate for the possible error. (This is necessary if the target averages bursts from different time slots, and the BTS uses varying lengths of bursts.)

'0' = all time slots are 156,25 bits long.

'1' = time slots 0 and 4 are 157 bits long and other time slots are 156 bits long.

OMA-LPPe-EOTD-MultiFrameOffset

```
-- ASN1START

OMA-LPPe-EOTD-MultiFrameOffset ::= INTEGER (0..51)

-- ASN1STOP
```

OMA-LPPe-EOTD-MultiFrameOffset field descriptions

OMA-LPPe-EOTD-MultiFrameOffset

This field indicates the frame difference between the start of the 51 multiframes frames being transmitted from this BTS and the reference BTS. The multiframe offset is defined as T_{BTS} - T_{Ref} , where T_{BTS} is the time of the start of the 51 multiframe in the BTS in question, and T_{Ref} is the time of the start of the 51 multiframe in the reference BTS. This field is mandatory. Multiframe Offset may be used to calculate the Expected Multiframe Offset (the Multiframe Offset value that the target is expected to measure between this BTS and reference BTS in its current estimated location).

```
Expected Multiframe Offset = (Multiframe Offset + Adjustment) modulo 51

Adjustment = 1 if Rough RTD - Expected OTD >= 850

Adjustment = -1 if Rough RTD - Expected OTD =< -850

Adjustment = 0 if -400 =< Rough RTD - Expected OTD =< 400
```

If the Rough RTD - Expected OTD is not within any of the ranges above, an error has occurred and the Expected OTD should be ignored and no Expected Multiframe Offset can be calculated.

Usable range of Multiframe Offset value is 0 - 50. The Multiframe Offset value 51 shall not be encoded by the transmitting entity and shall be treated by the receiving entity as 0.

OMA-LPPe-EOTD-RoughRTD

```
-- ASN1START

OMA-LPPe-EOTD-RoughRTD ::= INTEGER (0..1250)

-- ASN1STOP
```

OMA-LPPe-EOTD-RoughRTD field descriptions

OMA-LPPe-EOTD-RoughRTD

This field indicates the rough RTD value between this BTS and reference BTS. The used resolution is 1 bit. This RTD value is the RTD value of TS0s (i.e. the difference in starting of TS0), not only the RTD between starts of bursts. The RTD is defined as T_{BTS} - T_{Ref} , where T_{BTS} is the time of the start of TS0 in the BTS in question, and T_{Ref} is the time of the start of the TS0 in the reference BTS. This field is mandatory.

Usable range of Rough RTD value is 0 - 1249. The Rough RTD value 1250 shall not be encoded by the transmitting entity and shall be treated by the receiving entity as 0.

Accurate RTD values are needed for UE-based E-OTD, i.e. when the target calculates its own position. The scale factor is 1 GSM bit.

OMA-LPPe-EOTD-ExpectedOTD

OMA-LPPe-EOTD-ExpectedOTD field descriptions

expectedOTD

This field indicates the OTD value that the target is expected to measure between this BTS and reference BTS in its current estimated location. The server can estimate target's location roughly e.g. based on serving BTS coordinates, TA, and possibly some other information.

This OTD value is the OTD value of TS0s (i.e. the difference in starting of TS0), not only the OTD between starts of bursts. The OTD is defined as T_{BTS} - T_{Ref} , where T_{BTS} is the time of the start of TS0 in the BTS in question, and T_{Ref} is the time of the start of the TS0 in the reference BTS. The server shall send this element to the target supporting UE-Assisted or UE-Based

Usable range of Expected OTD value is 0 - 1249. The Expected OTD value 1250 shall not be encoded by the transmitting entity and shall be treated by the receiving entity as 0.

The scale factor is 1 GSM bit.

expOTDUncertainty

This field indicates the uncertainty in Expected OTD value. The uncertainty is related to server's estimation of target's location. The uncertainty defines following search window for the target, which window the target can use to speed up the OTD measurements:

Expected OTD - Uncertainty < measured OTD < Expected OTD + Uncertainty.

Range is 0 - 7 with following encoding:

```
'0'
                    0 < \text{uncertainty} \le 2 \text{ bits};
'1'
                    2 < uncertainty <= 4 bits;
                    4 < uncertainty <= 8 bits;
'2'
'3'
                    8 < uncertainty <= 12 bits;
'4'
                    12 < uncertainty <= 16 bits;
'5'
                    16 < uncertainty <= 22 bits;
'6'
                    22 < uncertainty <= 30 bits;
'7'
                    uncertainty > 30 bits.
```

NOTE: If uncertainty in UE's location is x bits, uncertainty in Expected OTD is 2*x (in the worst case). When the uncertainty is given with value '7' no upper bound exists for the uncertainty.

OMA-LPPe-EOTD-ModuloTimeSlot

```
-- ASN1START

OMA-LPPe-EOTD-ModuloTimeSlot ::= INTEGER(0..3)

-- ASN1STOP
```

OMA-LPPe-EOTD-Modulo TimeSlot field descriptions

OMA-LPPe-EOTD-ModuloTimeSlot

This field indicates the time slot modulo 4.

otdoaUtraError

6.5.4 OTDOA-UTRA Positioning

6.5.4.1 OTDOA-UTRA Assistance Data

OMA-LPPe-OTDOA-UTRA-ProvideAssistanceData

The *OMA-LPPe-OTDOA-UTRA-ProvideAssistanceData* is used to provide assistance for UE-based and UE-assisted OTDOA-UTRA -based methods.

OMA-LPPe-OTDOA-UTRA-ProvideAssistanceData field descriptions referenceCellInfo This field defines the reference cell information. neighborCellList This field lists the neighbor cells.

6.5.4.2 OTDOA-UTRA Assistance Data Elements

This field provides the OTDOA-UTRA assistance data error.

OMA-LPPe-OTDOA-UTRA-ReferenceCellInfo

The OMA-LPPe-OTDOA-UTRA-ReferenceCellInfo information element contains the data related to the reference cell.

```
-- ASN1START
OMA-LPPe-OTDOA-UTRA-ReferenceCellInfo ::= SEQUENCE {
                           INTEGER (0..4095)
                                                      OPTIONAL,
   modeSpecificInfo
                      CHOICE {
                           SEQUENCE {
           primaryCPICH-info
                                      OMA-LPPe-OTDOA-UTRA-PrimaryCPICH-Info
                           SEQUENCE {
       t.dd
           {\tt cellAndChannelIdentity}
                                      OMA-LPPe-OTDOA-UTRA-CellAndChannelIdentity
       },
                  OMA-LPPe-UTRA-FrequencyInfo
                          OMA-LPPe-OTDOA-UTRA-RefPosAssist OPTIONAL,
   frequencyInfo
   refPosAssist
                                                                              --Cond UE-based
                          OMA-LPPe-OTDOA-UTRA-IPDL-Parameters
   ipdl-parameters
                                                                 OPTIONAL,
OMA-LPPe-OTDOA-UTRA-RefPosAssist ::= SEQUENCE {
                             CHOICE {
   cellPosition
           ellipsoidPoint
                                       Ellipsoid-Point.
           ellipsoidPointWithAltitude EllipsoidPointWithAltitude,
           },
```

2011 Open Mobile Alliance Ltd. All Rights Reserved.
Used with the permission of the Open Mobile Alliance Ltd. under the terms as stated in this document.

[OMA-Template-Spec-20100101-1]

```
roundTripTime
                                INTEGER (0..32766)
                                                             OPTIONAL,
                                INTEGER (0..70274)
   roundTripTimeExtension
                                                             OPTIONAL,
-- ASN1STOP
```

Conditional presence	Explanation
UE-based	The field is mandatory present if UE-based OTDOA positioning is used.

OMA-LPPe-OTDOA-UTRA-ReferenceCellInfo field descriptions

Time stamp (SFN of Reference Cell) of the SFN-SFN relative time differences and SFN-SFN drift rates. Included if any SFN-SFN drift value is included in IE OMA-LPPe-OTDOA-UTRA-NeighborCellInfo.

primaryCPICH-info

Primary scrambling code for FDD.

cellAndChannelIdentity

Identifies the channel to be measured on (TDD).

frequencyInfo

Default value is the existing value of frequency information.

refPosAssist

This field contains the information related to the reference cell, needed for the UE-based OTDOA positioning.

ipdl-parameters If this element is not included there are no idle periods present.

Defines the reference cell antenna position.

roundTripTime

Round trip time in chips.

Scale factor 0.0625 chips.

The actual value of the round-trip-time is given by: RTT = IE value * 0.0625 + 876 chips.

roundTripTimeExtension

Round trip time extension in chips. Default =0.

Round trip time = IE "roundTripTime" + IE "roundTripTimeExtension"

Scale factor 0.0625 chips.

Range [0..4392.125] chips.

OMA-LPPe-OTDOA-UTRA-NeighborCellList

The OMA-LPPe-OTDOA-UTRA-NeighborCellList IE lists the neighbor cell information.

```
-- ASN1START
OMA-LPPe-OTDOA-UTRA-NeighborCellList ::= SEQUENCE (SIZE (1..utra-maxCellMeas)) OF
                                                               OMA-LPPe-OTDOA-UTRA-NeighborCellInfo
OMA-LPPe-OTDOA-UTRA-NeighborCellInfo ::= SEQUENCE {
   modeSpecificInfo CHOICE {
                        SEQUENCE {
       fdd
           primaryCPICH-info
                                       OMA-LPPe-OTDOA-UTRA-PrimaryCPICH-Info
       tdd
                           SEQUENCE {
           cellAndChannelIdentity
                                       OMA-LPPe-OTDOA-UTRA-CellAndChannelIdentity
       },
                                   OMA-LPPe-UTRA-FrequencyInfo
                                                                                   OPTIONAL,
    frequencyInfo
                                   OMA-LPPe-OTDOA-UTRA-IPDL-Parameters
                                                                                   OPTIONAL,
    ipdl-parameters
   sfn-SFN-relTimeDifference
                                   OMA-LPPe-OTDOA-UTRA-SFN-SFN-RelTimeDifference1,
```

Mobile Alliance Open Ltd. ΔΙΙ Rights Reserved.

```
sfn-offsetValidity
                                   OMA-LPPe-OTDOA-UTRA-SFN-OffsetValidity
                                                                                   OPTIONAL,
    sfn-SFN-drift
                                   OMA-LPPe-OTDOA-UTRA-SEN-SEN-Drift
                                                                                   OPTIONAL,
    searchWindowSize
                                   OMA-LPPe-OTDOA-UTRA-SearchWindowSize,
   positioningAssistance
                                   OMA-LPPe-OTDOA-UTRA-PositioningAssistance OPTIONAL, --Cond UEbased
OMA-LPPe-OTDOA-UTRA-SFN-SFN-RelTimeDifferencel ::= SEQUENCE {
                               INTEGER (0..4095),
    sfn-offset
    sfn-sfn-relTimeDifference
                               INTEGER (0..38399)
OMA-LPPe-OTDOA-UTRA-PositioningAssistance ::= SEQUENCE {
   relativeNorth
                               INTEGER (-20000..20000),
                               INTEGER (-20000..20000),
   relativeEast
    relativeAltitude
                               INTEGER (-4000..4000)
                                                                   OPTIONAL.
    fineSFN-SFN
                               OMA-LPPe-OTDOA-UTRA-fineSFN-SFN,
    roundTripTime
                               INTEGER (0..32766)
                                                                   OPTIONAL,
    roundTripTimeExtension
                               INTEGER (0..70274)
                                                                   OPTIONAL,
                   INTEGER ::= 32
utra-maxCellMeas
OMA-LPPe-OTDOA-UTRA-SFN-OffsetValidity ::= ENUMERATED { false }
OMA-LPPe-OTDOA-UTRA-SFN-SFN-Drift ::= ENUMERATED {
           sfnsfndrift0, sfnsfndrift1, sfnsfndrift2,
           sfnsfndrift3, sfnsfndrift4, sfnsfndrift5,
            sfnsfndrift8, sfnsfndrift10, sfnsfndrift15,
           sfnsfndrift25, sfnsfndrift35, sfnsfndrift50,
           sfnsfndrift65, sfnsfndrift80, sfnsfndrift100,
            sfnsfndrift-1, sfnsfndrift-2, sfnsfndrift-3,
            sfnsfndrift-4, sfnsfndrift-5, sfnsfndrift-8,
           sfnsfndrift-10, sfnsfndrift-15, sfnsfndrift-25,
           sfnsfndrift-35, sfnsfndrift-50, sfnsfndrift-65,
           sfnsfndrift-80, sfnsfndrift-100,
OMA-LPPe-OTDOA-UTRA-SearchWindowSize ::= ENUMERATED { c20, c40, c80, c160, c320,
                                                     c640, c1280, moreThan1280, ... }
OMA-LPPe-OTDOA-UTRA-fineSFN-SFN ::= INTEGER (0..15)
-- ASN1STOP
```

Conditional presence	Explanation
UEbased	The field is mandatory present if the UE-based OTDOA positioning is used. Otherwise it is
	not present.

OMA-LPPe-OTDOA-UTRA-NeighborCellList field descriptions

primaryCPICH-info

Primary scrambling code for FDD.

cellAndChannelIdentity

Identifies the channel to be measured on for TDD.

frequencyInfo

Default value is the existing value of frequency information.

ipdl-parameters

If this element is not included there are no idle periods present.

sfn-SFN-relTimeDifference

Consists of SFN offset and SFN-SFN relative time difference.

sfn-offsetValidity

Absence of this element means SFN offset is valid. FALSE means SFN offset is not valid.

2011 Alliance Open Mobile Ltd. ΔΙΙ Rights Reserved. [OMA-Template-Spec-20100101-I]

OMA-LPPe-OTDOA-UTRA-NeighborCellList field descriptions

sfn-sfn-drift

Drift value in 1/256 chips per second.

searchWindowSize

Search window size in chips. If the value is X then the expected SFN-SFN observed time difference is in the range [RTD-X, RTD+X] where RTD is the value of the field SFN-SFN relative time difference.

positioning Assistance

This field contains the information related to the neighbor cell, needed for the UE-based OTDOA positioning.

sfnOffset

Define SFNref as the system frame number of the reference cell. Let the system frame number of the neighbour cell be SFNnc. Then SFNnc=SFNref-SFNoffset modulo 4096.

sfn-sfnRelTimeDifference

Gives the relative timing compared to the reference cell. Equal to floor ($(Tnc - Tref)*(3.84*10^6)$). In chips, Tnc = the time of beginning of a system frame from the neighbour cell, Tref = the time of beginning of a system frame from the reference cell.

relativeNorth

Relative position compared to reference cell.

Scale factor 0.03/3600 degrees, range [-600..600] 1/3600 degrees.

relative East

Relative position compared to reference cell.

Scale factor 0.03/3600 degrees, range [-600..600] 1/3600 degrees.

relativeAltitude

Relative altitude compared to reference cell.

Scale factor 1m, range [-4000..4000] meters

fineSFN-SFN

Gives finer resolution.

Scale factor 0.0625 chips, range [0..0.9375] chips.

roundTripTime

Round trip time in chips. Included if cell is in active set.

The round-trip-time may be recovered from the IE value by: RTT = IE value * 0.0625 + 876 chips.

Scale factor 0.0625 chips, range [876.00..2923.875] chips.

$round {\it Trip Time Extension}$

Round trip time extension in chips. Included if cell is in active set. Default =0.

Round trip time = IE "roundTripTime" + IE "roundTripTimeExtension"

Scale factor 0.0625 chips, range [0..4392.125] chips.

OMA-LPPe-OTDOA-UTRA-IPDL-parameters

The *OMA-LPPe-OTDOA-UTRA-IPDL-parameters* introduces the IPDL parameters. For reference on all the fields, see [25.214] and [25.224].

```
-- ASN1START
OMA-LPPe-OTDOA-UTRA-IPDL-Parameters ::= SEQUENCE {
   modeSpecificInfo CHOICE {
        fdd
                                SECUENCE {
            ip-spacing
                                    OMA-LPPe-OTDOA-UTRA-IP-Spacing,
            ip-length
                                    OMA-LPPe-OTDOA-UTRA-IP-Length,
            ip-Offset
                                    INTEGER (0..9),
                                    INTEGER (0..63),
                                    OMA-LPPe-OTDOA-UTRA-BurstModeParameters
            burstModeParameters
                                                                                 OPTIONAL
        }.
                                SEQUENCE {
        t.dd
            ip-spacing-tdd
                                    OMA-LPPe-OTDOA-UTRA-IP-Spacing-TDD,
            ip-slot
                                    INTEGER (0..14),
            ip-start
                                    INTEGER (0..4095)
            ip-PCCPCH
                                    OMA-LPPe-OTDOA-UTRA-IP-PCCPCH
                                                                                 OPTIONAL,
```

6.5.4.3 OTDOA-UTRA Assistance Data Request

OMA-LPPe-OTDOA-UTRA-RequestAssistanceData

The *OMA-LPPe-OTDOA-UTRA-RequestAssistanceData* is used to request assistance for UE-based and UE-assisted OTDOA-UTRA-based methods.

```
-- ASN1START

OMA-LPPe-OTDOA-UTRA-RequestAssistanceData ::= SEQUENCE {
    otdoaUtraAssistanceReq     BIT STRING { ueAssisted (0), ueBased (1) } (SIZE(1..8)),
    ...
}

-- ASN1STOP
```

OMA-LPPe-OTDOA-UTRA-RequestAssistanceData field descriptions

otdoa Utra Assistance Req

If bit 0 is set, assistance for UE-assisted OTDOA-UTRA positioning is requested.

If bit 1 is set, assistance for UE-based OTDOA-UTRA positioning is requested.

6.5.4.4 OTDOA-UTRA Location Information

OMA-LPPe-OTDOA-UTRA-ProvideLocationInformation

The purpose of the *OMA-LPPe-OTDOA-UTRA-ProvideLocationInformation* element is to provide measurements of signals sent from the reference and neighbor base stations.

2011 Open Mobile Alliance Ltd. All Rights Reserved.
Used with the permission of the Open Mobile Alliance Ltd. under the terms as stated in this document.

[OMA-Template-Spec-20100101-I]

Conditional presence	Explanation
UEbased	The field is mandatory present if the UE-based OTDOA positioning is used. Otherwise it is
	not present.

OTDOA-UTRA-ProvideLocatioInformation field descriptions	
otdoaUtraMeasuruement	
This field specifies the UTRA OTDOA measurements.	
otdoaUtraError	
This field specifies the UTRA OTDOA errors.	
timeStampData	
This field specifies the time of the location estimate	

6.5.4.5 OTDOA-UTRA Location Information Elements

OMA-LPPe-OTDOA-UTRA-Measurement

The *OMA-LPPe-OTDOA-UTRA-Measurement* consists of the OTDOA-UTRA location information measurements provided by the target to the server.

```
-- ASN1START
OMA-LPPe-OTDOA-UTRA-Measurement ::= SEQUENCE {
                         INTEGER (0..4095),
   modeSpecificInfoMeas
                           CHOICE {
                               SEQUENCE {
           referenceCellIdentity
                                               OMA-LPPe-OTDOA-UTRA-PrimaryCPICH-Info,
           ue-RX-TX-TimeDifferenceType2Info OMA-LPPe-OTDOA-UTRA-UE-RX-TX-TimeDifferenceType2Info,
                              SEQUENCE {
       tdd.
                                               OMA-LPPe-OTDOA-UTRA-CellAndChannelIdentity,
           cellAndChannelIdentity
   neighborList
                          OMA-LPPe-OTDOA-UTRA-NeighborList
                                                                  OPTIONAL,
}
OMA-LPPe-OTDOA-UTRA-UE-RX-TX-TimeDifferenceType2Info ::= SEQUENCE {
   ue-RX-TX-timeDifferenceType2
                                      OMA-LPPe-OTDOA-UTRA-TimeDifferenceType2,
   neighborQuality
                                       OMA-LPPe-OTDOA-UTRA-NeighborQuality
OMA-LPPe-OTDOA-UTRA-TimeDifferenceType2 ::= INTEGER(0..8191)
OMA-LPPe-OTDOA-UTRA-NeighborList ::= SEQUENCE (SIZE (1..utra-maxCellMeas)) OF
                                           OMA-LPPe-OTDOA-UTRA-Neighbor
OMA-LPPe-OTDOA-UTRA-Neighbor ::= SEQUENCE {
   modeSpecificInfo CHOICE {
                           SEQUENCE {
           neighborIdentity
                                               OMA-LPPe-OTDOA-UTRA-PrimaryCPICH-Info OPTIONAL,
           ue-RX-TX-timeDifferenceType2Info
                               OMA-LPPe-OTDOA-UTRA-UE-RX-TX-TimeDifferenceType2Info
                           SEQUENCE {
           cellAndChannelIdentity
                                       OMA-LPPe-OTDOA-UTRA-CellAndChannelIdentity OPTIONAL,
           uarfcn
                                       ARFCN-ValueUTRA
   neighborQuality
                                  OMA-LPPe-OTDOA-UTRA-NeighborQuality,
```

OMA-LPPe-OTDOA-UTRA-Measurement field descriptions

sfn

SFN during which the last measurement was performed.

modeSpecificInfoMeas

This field contains TDD- and FDD- specific information.

referenceCellIdentity

Identifies reference cell.

ue-RX-TX-TimeDifferenceType2Info

The difference in time between the uplink and downlink and the quality of measurements.

cellAndChannelIdentity

Identifies the channel to be measured.

neighborList

Lists the neighbor cell measurements.

ue-RX-TX-TimeDifferenceType2

The difference in time between the UE uplink DPCCH/DPDCH frame transmission and the first detected path (in time), of the downlink DPCH or F-DPCH frame from the measured radio link.

neighbor Quality

Quality of the SFN-SFN observed time difference type 2 measurement from the reference cell.

modeSpecificInfo

This field contains TDD- and FDD- specific information..

neighborIdentity

Identifies neighbour cell.

sfn-sfn-ObsTimeDifference2

This field specifies the timing relative to the reference cell. For further information see [25.214] and [25.224]

quality

Specifies standard deviation and resolution of standard deviation of the measurements and number of measurements.

stdResolution

Std Resolution field includes the resolution used in Std of OTDOA Measurements field. Encoding on two bits as follows:

- '00' 10 meters
- '01' 20 meters
- '10' 30 meters
- '11' Reserved

OMA-LPPe-OTDOA-UTRA-Measurement field descriptions

numberOfOTDOA-Measurements

This field indicates how many OTDOA measurements have been used in the UE to determine the sample standard deviation of the measurements. Following 3 bit encoding is used:

```
'001' 5-9
'002' 10-14
'011' 15-24
'100' 25-34
'101' 35-44
'110' 45-54
```

'111' 55 or more

Special case:

'000': In this case the field 'Std of OTDOA measurements' contains the std of the reported SFN-SFN otd value = $sqrt(E[(x-\mu)2])$, where x is the reported value and $\mu = E[x]$ is the expectation value (i.e. the true value) of x. This std can be used irrespective of the number of measurements and reporting of the number of measurements is not needed. Also other measurements such as Ec/No or Rx levels can be utilised in this case to evaluate the 'Std of OTDOA measurements'

stdOfOTDOA-Measurements

Std of OTDOA Measurements field includes sample standard deviation of OTDOA measurements (when number of measurements is reported in 'Number of OTDOA measurements field') or standard deviation of the reported SFN-SFN otd value = $sqrt(E[(x-\mu)2])$, where x is the reported value and $\mu = E[x]$ is the expectation value (i.e. the true value) of x (when '000' is given in 'Number of OTDOA measurements' field). Following linear 5 bit encoding is used:

```
'00000' 0 - (R*1-1) meters
'00001' R*1 - (R*2-1) meters
'00010' R*2 - (R*3-1) meters
...
'11111' R*31 meters or more
where R is the resolution defined by Std Resolution field. E.g. R=20 m corresponds to 0-19 m, 20-39 m,...,620+ m.
```

OMA-LPPe-OTDOA-UTRA-TimeStampData

The *OMA-LPPe-OTDOA-UTRA-TimeStampData* consists of the OTDOA-UTRA frame information that can be used to time stamp the position estimate in UE-based case.

```
-- ASN1START
OMA-LPPe-OTDOA-UTRA-TimeStampData ::= SEQUENCE {
                             INTEGER (0..4095),
    utraCellGlobalID
                             CellGlobalIdEUTRA-AndUTRA,
    frequencyInfo
                             OMA-LPPe-UTRA-FrequencyInfo
                                                                          OPTIONAL,
    nonUniqueCellID
                             CHOICE {
        \verb|primaryScramblingCode| OMA-LPPe-OTDOA-UTRA-PrimaryScramblingCode|,
                                                                              --FDD
        cellParametersId
                                OMA-LPPe-OTDOA-UTRA-CellParametersID,
        ...},
-- ASN1STOP
```

SFN during which the measurement was performed. utraCellGlobalID This field identifies the UTRAN cell ID to which the SFN refers to. frequencyInfo This field gives information on the frequency.

OMA-LPPe-OTDOA-UTRA-TimeStampData field descriptions

nonUniqueCellID

This field identifies the primary scrambling code for FDD or cell parameters ID for TDD.

6.5.4.6 OTDOA-UTRA Location Information Request

OMA-LPPe-OTDOA-UTRA-RequestLocationInformation

The *OMA-LPPe-OTDOA-UTRA-RequestLocationInformation* is used to request OTDOA-UTRA-based position estimate (UE-based) and measurements (UE-assisted).

```
-- ASN1START

OMA-LPPE-OTDOA-UTRA-RequestLocationInformation ::= SEQUENCE {
    ...
}

-- ASN1STOP
```

6.5.4.7 OTDOA-UTRA Capability Information

OMA-LPPe-OTDOA-UTRA-ProvideCapabilities

The OMA-LPPe-OTDOA-UTRA-ProvideCapabilites is used by the target to provide its OTDOA-UTRA capabilities to the server.

```
-- ASN1START

OMA-LPPe-OTDOA-UTRA-ProvideCapabilities ::= SEQUENCE {
    ueBasedSupported BOOLEAN,
    ueAssistedSupported BOOLEAN,
    ipdlSupported BOOLEAN,
    ...
}

-- ASN1STOP
```

OMA-LPPe-OTDOA-UTRA-ProvideCapabilities field descriptions

ueBasedSupported

This field indicates whether the UE supports UE based OTDOA (TRUE) or not (FALSE)

ueAssistedSupported

This field indicates whether the UE supports UE assisted OTDOA (TRUE) or not (FALSE)

ipdlSupported

This field indicates whether the UE supports IPDL (TRUE) or not (FALSE)

6.5.4.8 OTDOA-UTRA Capability Information Request

OMA-LPPe-OTDOA-UTRA-RequestCapabilities

The OMA-LPPe-OTDOA-UTRA-RequestCapabilities is used to request OTDOA-UTRA capabilities information from the target.

-- ASN1START

```
OMA-LPPe-OTDOA-UTRA-RequestCapabilities ::= SEQUENCE {
    ...
}
-- ASN1STOP
```

6.5.4.9 OTDOA-UTRA Error Elements

– OMA-LPPe-OTDOA-UTRA-Error

The OMA-LPPe-OTDOA-UTRA-Errors is used by the location server or target device to provide OTDOA-UTRA error reasons to the target device or location server, respectively.

OMA-LPPe-OTDOA-UTRA-LocationServerErrorCauses

The OMA-LPPe-OTDOA-UTRA-LocationServerErrorCauses is used by the location server to provide OTDOA-UTRA error reasons to the target device.

OMA-LPPe-OTDOA-UTRA-TargetDeviceErrorCauses

The OMA-LPPe-OTDOA-UTRA-TargetDeviceErrorCauses is used by the target device to provide OTDOA-UTRA error reasons to the location server.

2011 Open Mobile Alliance Ltd. All Rights Reserved.
Used with the permission of the Open Mobile Alliance Ltd. under the terms as stated in this document.

```
}
-- ASN1STOP
```

6.5.4.10 OTDOA-UTRA Common Elements

OMA-LPPe-OTDOA-UTRA-PrimaryCPICH-Info

OMA-LPPe-OTDOA-UTRA-PrimaryScramblingCode

```
-- ASN1START

OMA-LPPe-OTDOA-UTRA-PrimaryScramblingCode ::= INTEGER (0..511)

-- ASN1STOP
```

OMA-LPPe-OTDOA-UTRA-CellAndChannelldentity

OMA-LPPe-OTDOA-UTRA-CellAndChannelIdentity field descriptions

burstType

Identifies the channel in combination with the midamble shift and slot number. It is not used in 1.28 Mcps TDD and may be set to either value. This IE should be ignored by the receiver for 1.28Mcps TDD.

midambleShift

This shift, when present, applies to all the HS-PDSCH resources assigned to the target.

timeSlot

This IE is present only if no IPDL scheme is configured in the reference cell. Otherwise the slot is defined by the IPDL configuration.

OMA-LPPe-OTDOA-UTRA-CellAndChannelIdentity field descriptions

cellParametersID Identifies the cell.

6.5.5 LTE Enhanced Cell ID Positioning

6.5.5.1 LTE ECID Assistance Data

OMA-LPPe-ECID-LTE-ProvideAssistanceData

The *OMA-LPPe-ECID-LTE-ProvideAssistanceData* is used to provide assistance for UE-based and UE-assisted LTE ECID based methods.

6.5.5.2 LTE ECID Assistance Data Elements

OMA-LPPe-ECID-LTE-NetworkData

The IE *OMA-LPPe-ECID-LTE-NetworkData* is used by the location server to provide eNodeB and HeNB information for one LTE network as part of LTE ECID assistance data.

```
-- ASN1START
OMA-LPPe-ECID-LTE-NetworkData ::= SEQUENCE {
                              SEQUENCE {
    plmn-Identity
                                    mcc
                                              SEQUENCE (SIZE (3))
                                                                         OF INTEGER (0..9),
                                              SEQUENCE (SIZE (2..3)) OF INTEGER (0..9),
                                    mnc
    reference-location OMA-IDP-
    multiple-PLMNs
                                OMA-LPPe-ReferencePoint
                                                               OPTIONAL,
                                                                             --Cond eNBlocations
    ecid-lte-eNodeB-list SEQUENCE (SIZE (1..maxLTEeNBS)) OF OMA-LPPe-ECID-LTE-eNodeBData, ecid-lte-HeNB-list SEQUENCE (SIZE (1..maxLTEHENBS)) OF OMA-LPPe-ECID-LTE-HeNBData OPTIONAL,
maxLTEeNBs INTEGER ::= 32
maxLTEHeNBs INTEGER ::= 128
-- ASN1STOP
```

Conditional presence	Explanation
eNBlocations	The field is mandatory when one or more eNodeB or HeNB locations are provided for the
	network and a default reference point is not provided in LPPe common IEs.

OMA-LPPe-ECID-LTE-NetworkData field descriptions

plmn-Identity

This field identifies the PLMN as defined in [23.003]. For a network supporting multiple PLMNs, this field identifies the first listed (i.e. primary) PLMN.

multiple-PLMNs

This field indicates whether the network supports multiple PLMNs (true) or not (false).

reference-location

This field specifies an arbitrary reference location for the LTE network. If this field is absent, the reference location is provided by the default reference point in LPPe common IEs.

ecid-lte-eNodeB-list

This parameter provides information for one or more eNodeBs belonging to the indicated LTE network. Either ecid-lte-eNodeB-list or ecid-lte-HeNB-list or both shall be included.

ecid-lte-HeNB-list

This parameter provides information for one or more HeNBs belonging to the indicated LTE network. Either ecid-lte-eNodeB-list or ecid-lte-HeNB-list or both shall be included.

OMA-LPPe-ECID-LTE-eNodeBData

The IE *OMA-LPPe-ECID-LTE-eNodeBData* is used by the location server to provide information for one LTE eNodeB or several collocated eNodeBs as part of LTE ECID assistance data.

OMA-LPPe-ECID-LTE-eNodeBData field descriptions

relative-location

This field provides the location and optional uncertainty in location of the antenna of the eNodeB relative to the reference location for the network. For an eNodeB with multiple antennas or a set of collocated eNodeBs, the location can be averaged. This field shall be provided if requested and available.

ecid-lte-eNodeB-CellData

This field provides information for one or more LTE macro or pico cells sharing a common eNodeB antenna or using antennas in close proximity to one another.

OMA-LPPe-ECID-LTE-HeNBData

The IE *OMA-LPPe-ECID-LTE-HeNBData* is used by the location server to provide information for one LTE HeNB as part of LTE ECID assistance data.

-- ASN1START

OMA-LPPe-ECID-LTE-HeNBData field descriptions

relative-location

This field provides the location and optional uncertainty in location of the antenna of the HeNB relative to the reference location for the network.

location-reliability

The field provides the reliability R of the HeNB location. The probability that the HeNB location has not changed is given as a percentage. R may be based on historic change or persistence of the HeNB location over a period of time and the time interval since the HeNB location was last provided to or verified by the server. Note that location reliability is distinct from location accuracy and refers to the possibility of an HeNB having been moved to a new location. This field shall be provided if requested and available.

coverageArea

This parameter provides the coverage area of the HeNB. This parameter shall be provided if requsted and available.

ecid-lte-HeNB-CellData

This field provides information for the HeNB femtocell.

OMA-LPPe-ECID-LTE-CellData

The IE *OMA-LPPe-ECID-LTE-CellData* is used by the location server to provide information for one LTE macro, pico or femto cell as part of LTE ECID assistance data.

```
-- ASN1START
OMA-LPPe-ECID-LTE-CellData ::= SEQUENCE {
                                   INTEGER (0..503)
                                                                    OPTIONAL, --Cond AtLeastOne
   physCellId
                                    BIT STRING (SIZE (28))
                                                                    OPTIONAL, --Cond AtLeastOne
    cellIdentity
                                    ARFCN-ValueEUTRA,
   dl-CarrierFreq
    rs-transmit-power
                                    INTEGER (-127..128)
                                                                                 OPTIONAL,
    antennaPortConfig
                                    ENUMERATED {port1, ports2, ports4, ... }
                                                                                 OPTIONAL
    antenna-gain
                                    INTEGER (-127..128)
                                                                                 OPTIONAL,
   beam-width
                                    INTEGER (1..360)
                                                                                 OPTIONAL,
                                    INTEGER (0..360)
    transmit-direction
                                                                                 OPTIONAL,
    frequency-accuracy
                                    INTEGER (0..100),
-- ASN1STOP
```

Conditional presence	Explanation
AtLeastOne	At least one of the fields with the condition "AtLeastOne" must be present.

```
OMA-LPPe-ECID-LTE-CellData field descriptions

physCellId

This field specifies the physical cell identity, as defined in [36.331].
```

2011 Open Mobile Alliance Ltd. All Rights Reserved.
Used with the permission of the Open Mobile Alliance Ltd. under the terms as stated in this document.

[OMA-Template-Spec-20100101-1]

OMA-LPPe-ECID-LTE-CellData field descriptions

cellIdentity

This field defines the identity of the cell within the context of the PLMN as defined in [36.331].

dl-CarrierFreq

This field specifies the ARFCN of the cell as defined in [36.101].

rs-transmit-power

This field specifies the downlink reference signal transmit power for the cell in dBm as defined in [36.314]. The RS EPRE can be derived from this as defined in [36.213]. This field shall be provided if requested and available.

antennaPortConfig

This field specifies whether 1, 2 or 4 antenna ports are used for downlink cell reference signals. This field shall be provided if requested and available.

antenna-gain

This field specifies the antenna gain in dBi. This field is applicable to a macro or pico cell only and shall be provided if requested and available.

beam-width

This field specifies the engineered horizontal width of the antenna beam in degrees. This field is applicable to a macro or pico cell only and shall be provided if requested and available.

transmit_direction

This field specifies the direction of the center of the main downlink transmission lobe in degrees clockwise from true north (0-359). A value of 360 indicates omnidirectional transmission. This field is applicable to a macro or pico cell only and shall be provided if requested and available.

frequency-accuracy

This field specifies the minimum frequency accuracy of the cell in units of 0.005 ppm. A value of zero indicates frequency accuracy is outside the provided range.

6.5.5.3 LTE ECID Assistance Data Request

OMA-LPPe- ECID-LTE-RequestAssistanceData

The OMA-LPPe- ECID-LTE-RequestAssistanceData is used to request assistance for UE-based and UE-assisted LTE ECID based methods.

```
-- ASN1START
OMA-LPPe-ECID-LTE-RequestAssistanceData ::= SEOUENCE {
    eNBrequestedAD
                        BIT STRING {
                                         bslist
                                                               (0),
                                         bslocation
                                                               (1),
                                         transmit-power
                                                               (2),
                                         antennaPortConfig
                                                               (3),
                                         antenna-gain
                                                               (4),
                                         beam-width
                                                               (5),
                                         transmit-direction
                                                              (6).
                                         frequency-accuracy
                                                              (7),
                                         non-serving
                                                               (8) } (SIZE(1..16)) OPTIONAL,
    heNBrequestedAD
                         BIT STRING {
                                         bslist
                                                              (0),
                                         bslocation
                                                               (1),
                                         locationreliability (2),
                                         transmit-power
                                                              (3),
                                         antennaPortConfig
                                                              (4),
                                         frequency-accuracy
                                                              (5),
                                         coveragearea
                                                               (6),
                                                               (7) } (SIZE(1..16)) OPTIONAL,
                                         non-serving
-- ASNISTOP
```

OMA-LPPe-ECID-LTE-Request Assistance Data field descriptions

OMA-LPPe-ECID-LTE-RequestAssistanceData field descriptions

eNBrequestedAD

This parameter specifies the LTE E-CID assistance data requested for eNodeBs associated with macro and pico cells. This is represented by a bit string, with a one-value at the bit position means the particular assistance data is requested; a zero-value means not requested. If this parameter is absent, no assistance data is requested for macro or pico cells. The following assistance data types are included:

bslist: include mandatory eNodeB and cell information

bslocation: include the location of each eNodeB if available

transmit-power: include the downlink transmit power for each cell if available

antennaPortConfig: include the antenna port configuration for the downlink RS

antenna-gain: include the antenna gain for each cell if available

beam-width: include the beam width for each cell if available

transmit-direction: include the transmit direction for each cell if available frequency-accuracy; include the frequency accuracy for each cell if available

non-serving: include information for non-serving LTE networks in addition to the serving LTE network (or include information for multiple LTE networks if the serving network is either unknown or not LTE)

heNBrequestedAD

This parameter specifies the LTE E-CID assistance data requested for HeNBs associated with femto cells. This is represented by a bit string, with a one-value at the bit position means the particular assistance data is requested; a zero-value means not requested. If this parameter is absent, no assistance data is requested for femto cells. The following assistance data types are included:

bslist: include mandatory HeNB and cell information

bslocation: include the location of each HeNB if available

locationreliability: include the reliability of HeNB location if available transmit-power: include the transmit power for each cell if available

antennaPortConfig: include the antenna port configuration for the downlink RS frequency-accuracy: include the frequency accuracy for each cell if available

coveragearea: include the coverage area for each HeNB if available

non-serving: include information for non-serving LTE networks in addition to the serving LTE network (or include information for multiple LTE networks if the serving network is either unknown or not LTE)

6.5.5.4 LTE ECID Location Information

OMA-LPPe-ECID-LTE-ProvideLocationInformation

The *OMA-LPPe-ECID-LTE -ProvideLocationInformation* is used to provide ECID measurements (UE-assisted) for LTE access networks at both current and historic times. Assuming the target device supports LPP E-CID measurement reporting, the target device shall use LPP and not LPPe to report LTE E-CID measurements to the server if either of the following conditions apply:

- (a) The server sends an LPP Request Location Information message to the target containing an LPP request for E-CID measurements and the target is served by an LTE network.
- (b) The target sends an unsolicited LPP Provide Location Information message to the server carrying current but not historic E-CID measurements for a serving LTE network and the target is either aware that the server supports LPP E-CID location information or is both not aware of the level of server LPP E-CID support and not aware that the server supports LPPe E-CID location information.

For all other cases of E-CID reporting for LTE, the target shall use LPPe and not LPP.

OMA-LPPe-ECID-LTE-ProvideLocationInformation field descriptions

ecid-LTE-CombinedLocationInformation

This parameter provides E-CID measurements for one or more LTE access networks at the current time and/or for historic times. This parameter supports part of the Location ID and Multiple Location IDs parameters in SUPL 2.0.

ecid-LTE-Error

This parameter provides error information when not all requested LTE E-CID measurements can be reported. This parameter should be included when some but not all requested measurements are reported and shall be included when no requested measurements are reported.

relative TimeStamp

This parameter shall be included for historic LTE E-CID measurements and provides the time of the historic measurements relative to current time in units of 0.01 seconds. If absent, current time is implied which is equivalent to a relative TimeStamp of zero. Current time refers to the time when the target sends LTE E-CID measurements to the server.

servingFlag

This parameter indicates whether a set of E-CID measurements were obtained for a serving LTE access network (TRUE) or non-serving LTE access network (FALSE). A target device with multiple radio support may indicate more than one type of serving access network for the same time instant.

6.5.5.5 LTE ECID Location Information Elements

OMA-LPPe-ECID-LTE-LocationInformation

The IE *OMA-LPPe-ECID-LTE-LocationInformation* is used by the target device to provide E-CID measurements for a serving or non-serving LTE network to the server.

OMA-LPPe-ECID-LTE-LocationInformation field descriptions

lpp-ECID-SignalMeasurementInformation

This parameter provides E-CID measurements for a serving or non-serving LTE access network.

6.5.5.6 LTE ECID Location Information Request

OMA-LPPe-ECID-LTE-RequestLocationInformation

The OMA-LPPe-ECID-LTE-RequestLocationInformation is used to request ECID measurements (UE-assisted).

OMA-LPPe-ECID-LTE-RequestLocationInformation field descriptions

requestedMeasurements

This field specifies the LTE E-CID measurements requested. This is represented by a bit string, with a one-value at the bit position means the particular measurement is requested; a zero-value means not requested. The following measurement requests can be included.

```
rsrp: RSRP
rsrq: RSRQ
```

ueRxTx: UE Rx-Tx time difference measurement

non-serving: E-CID measurements for non-serving LTE networks (in addition to a serving LTE network)

historic: historic LTE E-CID measurements (in addition to current measurements)

6.5.5.7 LTE ECID Capability Information

OMA-LPPe-ECID-LTE-ProvideCapabilities

The OMA-LPPe-ECID-LTE-ProvideCapabilites is used by the target to provide its ECID capabilities to the server.

```
-- ASN1START
OMA-LPPe-ECID-LTE-ProvideCapabilities ::= SEQUENCE {
                                                      (0),
    ecid-lte-MeasSupported BIT STRING {rsrp
                                                      (1),
                                         rsrq
                                         ueRxTx
                                                      (2),
                                         non-serving (3),
                                                      (4) } (SIZE(1..8)),
                                         historic
    ecid-lte-eNodeB-ADSupported BIT STRING {bslist
                                                                  (0),
                                              bslocation
                                                                  (1),
                                                                   (2),
                                              transmit-power
                                              antennaPortConfig
                                                                  (3),
                                              antenna-gain
                                                                  (4),
                                              beam-width
                                                                  (5),
                                              transmit-direction (6),
                                              frequency-accuracy (7),
                                                                  (8) } (SIZE(1..16)),
                                              non-serving
    ecid-utra-HeNB-ADSupported BIT STRING
                                             {bslist
                                                                       (0),
                                              bslocation
                                                                       (1),
                                              locationreliability
                                                                       (2),
                                              transmit-power
                                                                       (3),
                                              antennaPortConfig
                                                                      (4),
```

```
frequency-accuracy (5),
coveragearea (6),
non-serving (7) } (SIZE(1..16)),
...
}
-- ASN1STOP
```

OMA-LPPe-ECID-LTE-ProvideCapabilities field descriptions

ecid-lte-MeasSupported

This field specifies the E-CID measurements supported by the target device for LTE using LPPe. This is represented by a bit string, with a one-value at the bit position means the particular measurement is supported; a zero-value means not supported. A zero-value in all bit positions in the bit string means only the basic Cell ID positioning method is supported by the target device for LTE using LPPe. The following bits are assigned for the indicated measurements.

rsrp: RSRP rsrq: RSRQ

ueRxTx: UE Rx-Tx time difference measurement

non-serving: E-CID measurements for non-serving LTE networks (in addition to a serving LTE network)

historic: historic LTE E-CID measurements

ecid-lte-eNodeB-ADSupported

This field specifies the E-CID assistance data supported by the target device for LTE eNodeBs. This is represented by a bit string, with a one-value at the bit position means the particular assistance data is supported; a zero-value means not supported. A zero-value in all bit positions or absence of this field means no assistance data is supported. The following bits are assigned for the indicated assistance data.

bslist: mandatory eNodeB and cell information

bslocation: location of each eNodeB

transmit-power: transmit power for each cell

antennaPortConfig: antenna port configuration for downlink RS

antenna-gain: antenna gain for each cell beam-width: beam width for each cell

transmit-direction: transmit direction for each cell frequency-accuracy; frequency accuracy for each cell

non-serving: information for non-serving LTE networks in addition to the serving LTE network (or information for multiple LTE networks if the serving network is not LTE)

ecid-lte-HeNB-ADSupported

This field specifies the E-CID assistance data supported by the target device for LTE HeNBs. This is represented by a bit string, with a one-value at the bit position means the particular assistance data is supported; a zero-value means not supported. A zero-value in all bit positions or absence of this field means no assistance data is supported. The following bits are assigned for the indicated assistance data.

bslist: mandatory HeNB and cell information

bslocation: location of each HeNB

locationreliability: location reliability of each HeNB

transmit-power: transmit power for each cell

antennaPortConfig: antenna port configuration for downlink RS

frequency-accuracy: frequency accuracy for each cell

coveragearea: coverage area for each HeNB

non-serving: information for non-serving LTE networks in addition to the serving LTE network (or information for multiple LTE networks if the serving network is not LTE)

6.5.5.8 LTE ECID Capability Information Request

OMA-LPPe-ECID-LTE-RequestCapabilities

The OMA-LPPe-ECID-LTE-RequestCapabilities is used to request ECID capabilities information from the target.

```
-- ASN1START

OMA-LPPe-ECID-LTE-RequestCapabilities ::= SEQUENCE {
    ...
}

-- ASN1STOP
```

6.5.5.9 LTE ECID Error Element

– OMA-LPPe-ECID-LTE-Error

The IE *OMA-LPPe-ECID-LTE-Error* is used by the location server or target device to provide LTE E-CID error reasons to the target device or location server, respectively.

OMA-LPPe-ECID-LTE-LocationServerErrorCauses

The IE *OMA-LPPe-ECID-LTE-LocationServerErrorCauses* is used by the location server to provide LTE E-CID error reasons to the target device.

```
-- ASN1START
OMA-LPPe-ECID-LTE-LocationServerErrorCauses ::= SEQUENCE {
    cause
               ENUMERATED { undefined,
                                 requestedADNotAvailable,
                                 notAllrequestedADAvailable,
    eNodeBMandatoryDataUnavailable
                                             NULL
                                                         OPTIONAL,
    eNodeBLocationsUnavailable
                                             NULT.
                                                         OPTIONAL,
                                                         OPTIONAL,
    eNodeBcellTransmitPowerUnavailable
                                             NUTIT
    eNodeBcellAntennaPortConfigUnavailable NULL
                                                         OPTIONAL,
    eNodeBcallAntennaGainUnavailable
                                             NULL
                                                         OPTIONAL,
    eNodeBcellBeamWidthUnavailable
                                             NULL
                                                         OPTIONAL,
    eNodeBcellTransmitDirectionUnavailable
                                             NULL
                                                         OPTIONAL,
    eNodeBcellFrequencyAccuracyUnavailable NULL
                                                         OPTIONAL.
    eNodeBnonservingADUnavailable
                                             NULL
                                                         OPTIONAL,
    \verb|heNBM| and atory Data Unavailable|
                                             NULL
                                                         OPTIONAL,
    heNBLocationUnavailable
                                             NULL
                                                         OPTIONAL,
    heNBLocationReliabilityUnavailable
                                             NULL
                                                         OPTIONAL,
    heNBcellTransmitPowerUnavailable
                                             NULL
                                                         OPTIONAL,
    heNBcellAntennaPortConfigUnavailable
                                             NULL
                                                         OPTIONAL,
    heNBcellFrequencyAccuracyUnavailable
                                             NULL
                                                         OPTIONAL,
    \verb|heNBCoverageAreaUnavailable||
                                             NULL
                                                         OPTIONAL,
```

```
heNBnonservingADUnavailable NULL OPTIONAL,
...
}
-- ASN1STOP
```

OMA-LPPe-ECID-LTE-LocationServerErrorCauses field descriptions

cause

This field provides a LTE ECID specific error cause for the server applicable to provision of assistance data. If the cause value is 'requestedADNotAvailable', none of the requested assistance data could be provided and no further information needs to be included. If the cause value is 'notAllRequestedADAvailable', the server was able to provide some but not all requested LTE ECID assistance data. In this case, the server should include any of the specific error indications as applicable. Note that inclusion of these fields is applicable when some of the associated information can be provided for some base stations or cells but not for all base stations and cells.

OMA-LPPe-ECID-LTE-TargetDeviceErrorCauses

The IE *OMA-LPPe-ECID-LTE-TargetDeviceErrorCauses* is used by the target device to provide LTE E-CID error reasons to the location server.

```
-- ASN1START
OMA-LPPe-ECID-LTE-TargetDeviceErrorCauses ::= SEQUENCE {
                ENUMERATED {undefined,
                            requestedMeasurementsNotAvailable.
                            notAllrequestedMeasurementsPossible,
                                        NULT.
    rsrpMeasurementNotPossible
                                                     OPTIONAL.
                                        NULL
                                                     OPTIONAL,
    rsrqMeasurementNotPossible
    ueRxTxMeasurementNotPossible
                                                     OPTIONAL,
                                        NULL
    non-servingMeasurementsNotAvailable NULL
                                                     OPTIONAL,
    historicMeasurementsNotAvailable
                                                     OPTIONAL,
-- ASN1STOP
```

OMA-LPPe-ECID-LTE-TargetDeviceErrorCauses field descriptions

cause

This field provides an LTE ECID specific error cause. If the cause value is 'requestedMeasurementsNotAvailable', none of the requested measurements could be provided and no further information needs to be included. If the cause value is 'notAllRequestedMeasurementsPossible', the target device was able to provide some but not all requested LTE ECID measurements. In this case, the target device should include any of the other fields, as applicable.

6.5.6 GSM Enhanced Cell ID Positioning

This section defines support for GSM ECID.

6.5.6.1 GSM ECID Assistance Data

OMA-LPPe-ECID-GSM-ProvideAssistanceData

The OMA-LPPe-ECID-GSM-ProvideAssistanceData is used to provide assistance for UE-based and UE-assisted GSM ECID based methods.

2011 Open Mobile Alliance Ltd. All Rights Reserved.
Used with the permission of the Open Mobile Alliance Ltd. under the terms as stated in this document.

6.5.6.2 GSM ECID Assistance Data Elements

OMA-LPPe-ECID-GSM-NetworkData

The IE *OMA-LPPe-ECID-GSM-NetworkData* is used by the location server to provide base station information for one GSM network as part of GSM ECID assistance data.

Conditional presence	Explanation
BSlocations	The field is mandatory when one or more base station locations are provided for the network
	and a default reference point is not provided in LPPe common IEs.

OMA-LPPe-ECID-GSM-NetworkData field descriptions	
plmn-Identity	
This field identifies the PLMN as defined in [23.003].	
reference-Location	
This field defines an arbitrary reference location for the GSM network. If this field is absent, the reference locat	ion is
provided by the default reference point in LPPe common IEs.	
base-station-list	
This parameter provides information for one or more base stations belonging to the indicated GSM network	

OMA-LPPe-ECID-GSM-BaseStationData

The IE *OMA-LPPe-ECID-GSM-BaseStationData* is used by the location server to provide information for one GSM base station as part of GSM ECID assistance data.

2011 Open Mobile Alliance Ltd. All Rights Reserved.
Used with the permission of the Open Mobile Alliance Ltd. under the terms as stated in this document.

OMA-LPPe-ECID-GSM-BaseStationData field descriptions

relative-location

This field provides the location and optional uncertainty in location of the antenna of the GSM base station relative to the reference location for the network. For a base station with multiple antennas or a set of collocated base stations, the location can be averaged. This field shall be provided if requested and available.

ecid-gsm-CellData

This field provides information for one or more GSM cells sharing a common base station antenna or using antennas in close proximity to one another.

OMA-LPPe-ECID-GSM-CellData

The IE *OMA-LPPe-ECID-GSM-CellData* is used by the location server to provide information for one GSM Cell as part of GSM ECID assistance data.

```
-- ASN1START
OMA-LPPe-ECID-GSM-CellData ::= SEQUENCE {
    cellNonUniqueIDGERAN
                                   OMA-LPPe-CellNonUniqueIDGERAN
                                                                   OPTIONAL, --Cond AtLeastOne
                                                                   OPTIONAL, --Cond AtLeastOne
                                   OMA-LPPe-CellLocalIdGERAN
    cellLocalIDGERAN
    transmit-power
                                   INTEGER (-127..128)
                                                                   OPTIONAL,
    antenna-gain
                                   INTEGER (-127..128)
                                                                   OPTIONAL,
                                   INTEGER (1..360)
                                                                   OPTIONAL,
   beam-width
                                                                   OPTIONAL,
    transmit-direction
                                   INTEGER (0..360)
    frequency-accuracy
                                   INTEGER (0..100)
                                                                   OPTIONAL,
-- ASN1STOP
```

Conditional presence	Explanation
AtLeastOne	At least one of the fields with the condition "AtLeastOne" must be present.

OMA-LPPe-ECID-GSM-CellData field descriptions

cellNonUniqueIDGERAN

This field provides the BCCH and BSIC for the GSM cell, as defined in [23.003] and [45.001].

cellLocalIDGERAN

This field provides the location area and cell ID of the GSM cell. This field shall be provided if available.

transmit-power

This field specifies the transmit power used for the BCCH in dBm. This field shall be provided if requested and available.

antenna-gain

This field specifies the antenna gain in dBi. This field shall be provided if requested and available.

beam-widtl

This field specifies the engineered horizontal width of the antenna beam in degrees. This field shall be provided if requested and available.

OMA-LPPe-ECID-GSM-CellData field descriptions

transmit-direction

This field specifies the direction of the center of the main transmission lobe in degrees clockwise from true north (0-359). A value of 360 indicates omnidirectional transmission. This field shall be provided if requested and available.

frequency-accuracy

This field specifies the minimum frequency accuracy of the cell in units of 0.005 ppm. A value of zero indicates frequency accuracy is outside the provided range.

6.5.6.3 GSM ECID Assistance Data Request

OMA-LPPe-ECID-GSM-RequestAssistanceData

The OMA-LPPe-ECID-GSM-RequestAssistanceData is used to request assistance for UE-based and UE-assisted GSM ECID based methods.

```
-- ASN1START
OMA-LPPe-ECID-GSM-RequestAssistanceData ::= SEQUENCE {
                    BIT STRING {
                                    bslist
                                                           (0),
    requestedAD
                                      bslocation
                                                           (1),
                                      transmit-power
                                                           (2),
                                                           (3),
                                      antenna-gain
                                                           (4),
                                      beam-width
                                                           (5),
                                      transmit-direction
                                      frequency-accuracy
                                                           (6),
                                      non-serving
                                       } (SIZE(1..16)),
-- ASN1STOP
```

OMA-LPPe-ECID-GSM-RequestAssistanceData field descriptions

requested AL

This parameter specifies the GSM E-CID assistance data requested. This is represented by a bit string, with a one-value at the bit position means the particular assistance data is requested; a zero-value means not requested. The following assistance data types are included:

bslist: include base station and cell information

bslocation: include the location of each base station if available

transmit-power: include the transmit power for each cell if available

antenna-gain: include the antenna gain for each cell if available

beam-width: include the beam width for each cell if available

transmit-direction: include the transmit direction for each cell if available

frequency-accuracy: include the frequency accuracy for each cell if available

non-serving: include information for non-serving GSM networks in addition to the serving GSM network (or include information for multiple GSM networks if the serving network is either unknown or not GSM)

6.5.6.4 GSM ECID Location Information

OMA-LPPe-ECID-GSM-ProvideLocationInformation

The OMA-LPPe-ECID-GSM-ProvideLocationInformation is used to provide ECID measurements (UE-assisted) for one or more GSM access types and at both current and historic times.

```
-- ASN1START
{\tt OMA-LPPe-ECID-GSM-ProvideLocationInformation} ::= {\tt SEQUENCE} \ \{
   OF OMA-LPPe-ECID-GSM-LocationInformationList
                                                                                   OPTIONAL,
   ecid-GSM-Error
                                       OMA-LPPe-ECID-GSM-Error
                                                                                   OPTIONAL,
OMA-LPPe-ECID-GSM-LocationInformationList ::= SEQUENCE {
   \verb| ecid-GSM-LocationInformation | OMA-LPPe-ECID-GSM-LocationInformation|, \\
                                INTEGER (0..65535) OPTIONAL,
   relativeTimeStamp
   servingFlag
                                BOOLEAN,
maxGSMECIDSize INTEGER ::= 64
-- ASN1STOP
```

OMA-LPPe-ECID-GSM-ProvideLocationInformation field descriptions

ecid-GSM-CombinedLocationInformation

This parameter provides E-CID measurements for one or more GSM networks at the current time and/or for historic times. This parameter supports part of the Location ID and Multiple Location IDs parameters in SUPL 2.0.

ecid-GSM-Error

This parameter provides error information when not all requested GSM E-CID measurements can be reported. This parameter should be included when some but not all requested measurements are reported and shall be included when no requested measurements are reported.

relative TimeStamp

This parameter shall be included for historic GSM E-CID measurements and provides the time of the historic measurements relative to current time in units of 0.01 seconds. If absent, current time is implied which is equivalent to a relativeTimeStamp of zero. Current time refers to the time when the target sends GSM E-CID measurements to the server.

servingFlag

This parameter indicates whether a set of E-CID measurements were obtained for a serving GSM access network (TRUE) or a non-serving GSM access network (FALSE). A target device capable of multiple radio support may indicate more than one type of serving access network for the same time instant.

6.5.6.5 GSM ECID Location Information Elements

OMA-LPPe-ECID-GSM-LocationInformation

The IE *OMA-LPPe-ECID-GSM-LocationInformation* is used by the target device to provide E-CID measurements for a serving or non-serving GSM network to the server.

2011 Open Mobile Alliance Ltd. All Rights Reserved.
Used with the permission of the Open Mobile Alliance Ltd. under the terms as stated in this document.

OMA-LPPe-ECID-GSM-LocationInformation field descriptions

cellGlobalIdGERAN

This field provides the GERAN global cell ID of the measured cell which is either the serving cell or a cell in a non-serving GSM network that is treated like a serving cell for the purpose of reporting measurements.

rxLevel

This field specifies the received signal level for a measured cell. Rx-level is encoded according to [45.008] as:

```
-110 dBm.
0:
          -110 dBm
                                                                                                        -109 dBm.
1:
                                                              to
          -109 dBm
                                                                                                        -108 dBm.
2:
                                                              to
           -49 dBm
                                                                                                          -48 dBm.
62:
                                                              to
          >= -48 \text{ dBm}.
63:
```

tA

This field specifies the timing advance of the measured cell in units of $48/13\mu s$ (length of a GSM bit). This provides an approximation for the round trip propagation time between the target and the base station of the measured cell.

nMR-GERAN

This field provides the GERAN Network Measurements Report for up to 15 cells.

cellNonUniqueIDGERAN

This field provides the BSIC and BCCH for a measured cell.

cellLocalIDGERAN

This field provides the location area and cell ID of a measured cell and shall be included if available.

OMA-LPPe-ECID-GSM-RequestLocationInformation

The OMA-LPPe-ECID-GSM-RequestLocationInformation is used to request GSM ECID measurements (UE-assisted).

$OMA-LPPe-ECID-GSM-Request Location Information\ field\ descriptions$

OMA-LPPe-ECID-GSM-RequestLocationInformation field descriptions

requestedMeasurements

This field specifies the GSM E-CID measurements requested. This is represented by a bit string, with a one-value at the bit position means the particular measurement is requested; a zero-value means not requested. The following measurement requests can be included.

rxLevel: RX level tA: timing advance

nMR-GERAN: network measurement report for neighboring cells

non-serving: E-CID measurements for non-serving GSM networks (in addition to a serving GSM network)

historic: historic GSM E-CID measurements (in addition to current measurements)

6.5.6.6 GSM ECID Capability Information

OMA-LPPe-ECID-GSM-ProvideCapabilities

The OMA-LPPe-ECID-GSM-ProvideCapabilites is used by the target to provide its GSM ECID capabilities to the server.

```
-- ASN1START
OMA-LPPe-ECID-GSM-ProvideCapabilities ::= SEQUENCE {
                                                          (0),
    ecid-gsm-MeasSupported BIT STRING {
                                             rxLevel
                                             tΑ
                                                          (1),
                                             nMR-GERAN
                                                          (2),
                                             non-serving (3),
                                                          (4) } (SIZE(1..8)),
                                             historic
   ecid-gsm-ADSupported
                          BIT STRING { bslist
                                                                  (0),
                                           bslocation
                                                                  (1),
                                                                  (2),
                                           transmit-power
                                           antenna-gain
                                                                  (3),
                                           beam-width
                                                                  (4),
                                           transmit-direction
                                                                  (5),
                                           frequency-accuracy
                                                                  (6),
                                           non-serving
                                                                  (7) } (SIZE(1..16)),
-- ASN1STOP
```

OMA-LPPe-ECID-GSM-ProvideCapabilities field descriptions

ecid-gsm-MeasSupported

This field specifies the E-CID measurements supported by the target device for GSM. This is represented by a bit string, with a one-value at the bit position means the particular measurement is supported; a zero-value means not supported. A zero-value in all bit positions in the bit string means only the basic Cell ID positioning method is supported by the target device for GSM. The following bits are assigned for the indicated measurements.

rxLevel: RX level tA: timing advance

nMR-GERAN: network measurement report for neighboring cells

non-serving: E-CID measurements for non-serving GSM networks (in addition to a serving GSM network)

historic: historic GSM E-CID measurements

OMA-LPPe-ECID-GSM-ProvideCapabilities field descriptions

ecid-gsm-ADSupported

This field specifies the E-CID assistance data supported by the target device for GSM. This is represented by a bit string, with a one-value at the bit position means the particular assistance data is supported; a zero-value means not supported. A zero-value in all bit positions or absence of this field means no assistance data is supported. The following bits are assigned for the indicated assistance data.

bslist: base station and cell information bslocation: location of each base station transmit-power: transmit power for each cell antenna-gain: antenna gain for each cell beam-width: beam width for each cell

transmit-direction: transmit direction for each cell frequency-accuracy: frequency accuracy for each cell

non-serving: information for non-serving GSM networks in addition to the serving GSM network (or information for multiple GSM networks if the serving network is not GSM)

6.5.6.7 GSM ECID Capability Information Request

OMA-LPPe-ECID-GSM-RequestCapabilities

The OMA-LPPe-ECID-GSM-RequestCapabilities is used to request GSM ECID capabilities information from the target.

```
-- ASN1START

OMA-LPPe-ECID-GSM-RequestCapabilities ::= SEQUENCE {
...
}

-- ASN1STOP
```

6.5.6.8 GSM ECID Error Element

OMA-LPPe-ECID-GSM-Error

The IE *OMA-LPPe-ECID-GSM-Error* is used by the location server or target device to provide GSM E-CID error reasons to the target device or location server, respectively.

OMA-LPPe-ECID-GSM-LocationServerErrorCauses

The IE *OMA-LPPe-ECID-GSM-LocationServerErrorCauses* is used by the location server to provide GSM E-CID error reasons to the target device.

```
-- ASN1START
OMA-LPPe-ECID-GSM-LocationServerErrorCauses ::= SEQUENCE {
               ENUMERATED { undefined,
                                requestedADNotAvailable,
                                notAllrequestedADAvailable,
   mandatorvDataUnavailable
                                        NULL
                                                    OPTIONAL,
                                                    OPTIONAL,
   bsLocationsUnavailable
                                        NULT.
    cellTransmitPowerUnavailable
                                        NULL
                                                    OPTIONAL,
    callAntennaGainUnavailable
                                        NULL
                                                    OPTIONAL,
    cellBeamWidthUnavailable
                                        NULL
                                                    OPTIONAL,
    cellTransmitDirectionUnavailable
                                        NULL
                                                    OPTIONAL,
    cellFrequencyAccuracyUnavailable
                                        NULL
                                                    OPTIONAL,
    nonservingADUnavailable
                                        NULL
                                                    OPTIONAL,
 - ASN1STOP
```

OMA-LPPe-ECID-GSM-LocationServerErrorCauses field descriptions

cause

This field provides a GSM ECID specific error cause for the server applicable to provision of assistance data. If the cause value is 'requestedADNotAvailable', none of the requested assistance data could be provided and no further information needs to be included. If the cause value is 'notAllRequestedADAvailable', the server was able to provide some but not all requested GSM ECID assistance data. In this case, the server should include any of the specific error indications as applicable. Note that inclusion of these fields is applicable when some of the associated information can be provided for some base stations or cells but not for all base stations and cells.

OMA-LPPe-ECID-GSM-TargetDeviceErrorCauses

The IE *OMA-LPPe-ECID-GSM-TargetDeviceErrorCauses* is used by the target device to provide GSM E-CID error reasons to the location server.

```
-- ASN1START
OMA-LPPe-ECID-GSM-TargetDeviceErrorCauses ::= SEQUENCE {
                ENUMERATED { undefined,
                                 requestedMeasurementsNotAvailable,
                                 notAllrequestedMeasurementsPossible,
    {\tt rxLevel Measurement Not Possible}
                                         NULL
                                                      OPTIONAL,
    {\tt taMeasurementNotPossible}
                                                      OPTIONAL,
    nMRMeasurementNotPossible
                                         NULL
                                                      OPTIONAL,
    non-servingMeasurementsNotAvailable NULL
                                                      OPTIONAL,
    historicMeasurementsNotAvailable
                                         NULL
                                                      OPTIONAL,
-- ASN1STOP
```

${\it OMA-LPPe-ECID-GSM-TargetDeviceErrorCauses} \ field \ descriptions$

OMA-LPPe-ECID-GSM-TargetDeviceErrorCauses field descriptions

cause

This field provides a GSM ECID specific error cause. If the cause value is 'requestedMeasurementsNotAvailable', none of the requested measurements could be provided and no further information needs to be included. If the cause value is 'notAllRequestedMeasurementsPossible', the target device was able to provide some but not all requested GSM ECID measurements. In this case, the target device should include any of the 'rxLevelMeasurementNotPossible', 'taMeasurementNotPossible', 'non-servingMeasurementsNotAvailable' or 'historicMeasurementsNotAvailable' fields, as applicable.

6.5.7 UTRA Enhanced Cell ID Positioning

This section defines support for UTRA ECID.

6.5.7.1 UTRA ECID Assistance Data

OMA-LPPe-ECID-UTRA-ProvideAssistanceData

The IE *OMA-LPPe-ECID-UTRA-ProvideAssistanceData* is used to provide assistance for UE-based and UE-assisted UTRA ECID based methods.

6.5.7.2 UTRA ECID Assistance Data Elements

OMA-LPPe-ECID-UTRA-NetworkData

The IE *OMA-LPPe-ECID-UTRA-NetworkData* is used by the location server to provide Node B and/or HNB information for one UTRA network as part of UTRA ECID assistance data.

```
-- ASN1START
OMA-LPPe-ECID-UTRA-NetworkData ::= SEQUENCE {
                  SEQUENCE {
   plmn-Identity
                              mcc
                                       SEQUENCE (SIZE (3))
                                                              OF INTEGER (0..9),
                                       SEQUENCE (SIZE (2..3)) OF INTEGER (0..9)
                               mnc
   multiple-PLMNs
                           BOOLEAN,
   reference-location
                                                                  --Cond nodeBlocations
                           OMA-LPPe-ReferencePoint
                                                       OPTIONAL,
   ecid-utra-nodeB-list
                           SEQUENCE (SIZE (1..maxUTRAnodeBs))
                                                           OF OMA-LPPe-ECID-UTRA-NodeBData OPTIONAL,
   ecid-utra-HNB-list
                           SEQUENCE (SIZE (1..maxUTRAHNBs)) OF OMA-LPPe-ECID-UTRA-HNBData OPTIONAL,
maxUTRAnodeBs
               INTEGER ::= 32
maxUTRAHNBs
               INTEGER ::= 128
```

-- ASN1STOP

Conditional presence	Explanation
nodeBlocations	The field is mandatory when one or more Node B or HNB locations are provided for the
	network and a default reference point is not provided in LPPe common IEs.

OMA-LPPe-ECID-UTRA-NetworkData field descriptions

plmn-Identity

This field identifies the PLMN as defined in [23.003]. For a network supporting multiple PLMNs, this field identifies the first listed (i.e. primary) PLMN.

multiple-PLMNs

This field indicates whether the network supports multiple PLMNs (true) or not (false).

reference-Location

This field specifies an arbitrary reference location for the UTRA network. If this field is absent, the reference location is provided by the default reference point in LPPe common IEs.

ecid-utra-nodeB-list

This parameter provides information for one or more Node Bs belonging to the indicated UTRA network. Either ecid-utra-nodeB-list or ecid-utra-HNB-list or both shall be included.

ecid-utra-HNB-list

This parameter provides information for one or more HNBs belonging to the indicated UTRA network. Either ecid-utra-nodeB-list or ecid-utra-HNB-list or both shall be included.

OMA-LPPe-ECID-UTRA-NodeBData

The IE *OMA-LPPe-ECID-UTRA-NodeBData* is used by the location server to provide information for one UTRA Node B or several collocated Node Bs as part of UTRA ECID assistance data.

OMA-LPPe-ECID-UTRA-NodeBData field descriptions

relative-location

This field provides the location and optional uncertainty in location of the antenna of the UTRA Node B relative to the reference location for the network. For a Node B with multiple antennas or a set of collocated Node Bs, the location can be averaged. This field shall be provided if requested and available.

ecid-utra-nodeB-CellData

This field provides information for one or more UTRA macro or pico cells sharing a common Node B antenna or using antennas in close proximity to one another.

[OMA-Template-Spec-20100101-I]

OMA-LPPe-ECID-UTRA-HNBData

The IE OMA-LPPe-ECID-UTRA-HNBData is used by the location server to provide information for one UTRA HNB as part of UTRA ECID assistance data.

```
-- ASN1START
OMA-LPPe-ECID-UTRA-HNBData ::= SEQUENCE {
                                   OMA-LPPe-RelativeLocation
    relative-location
                                                                    OPTIONAL,
                                    INTEGER (1..100)
    location-reliability
                                                                    OPTIONAL.
    coverageArea
                                   OMA-LPPe-WLANFemtoCoverageArea OPTIONAL,
    ecid-utra-HNB-CellData
                                    OMA-LPPe-ECID-UTRA-CellData,
-- ASN1STOP
```

OMA-LPPe-ECID-UTRA-HNBData field descriptions

relative-location

This field provides the location and optional uncertainty in location of the antenna of the HNB relative to the reference location for the network.

location-reliability

The field provides the reliability R of the HNB location. The probability that the HNB location has not changed is given as a percentage. R may be based on historic change or persistence of the HNB location over a period of time and the time interval since the HNB location was last provided to or verified by the server. Note that location reliability is distinct from location accuracy and refers to the possibility of an HNB having been moved to a new location. This field shall be provided if requested and available.

coverageArea

This parameter provides the coverage area of the HNB. This parameter shall be provided if requested and available.

ecid-utra-HNB-CellData

This field provides information for the HNB femtocell.

OMA-LPPe-ECID-UTRA-CellData

The IE OMA-LPPe-ECID-UTRA-CellData is used by the location server to provide information for one UTRA macro, pico or femto cell as part of UTRA ECID assistance data.

```
-- ASN1START
OMA-LPPe-ECID-UTRA-CellData ::= SEQUENCE {
   cellIdentity
                                   BIT STRING (SIZE (32)) OPTIONAL, -Cond AtLeastOne
   modeSpecificInfo
                                   CHOICE {
                   fdd
                       SEQUENCE {
                           primaryCPICH-Scrambling-Code
                                                          OMA-LPPe-OTDOA-UTRA-PrimaryScramblingCode.
                           primaryCPICH-Tx-Power
                                                           INTEGER (-127..128) OPTIONAL,
                           uarfcn-dl
                                                           ARFCN-ValueUTRA,
                           },
                   tdd
                       SEQUENCE {
                                                       OMA-LPPe-OTDOA-UTRA-CellParametersID.
                           cellParametersID
                           primaryCCPCH-Tx-Power
                                                       INTEGER (-127..128)
                                                                                  OPTIONAL.
                           uarfcn-nt
                                                       ARFCN-ValueUTRA,
           OPTIONAL, --Cond AtLeastOne
   antenna-gain
                                   INTEGER (-127..128)
                                                                   OPTIONAL,
   beam-width
                                   INTEGER (1..360)
                                                                   OPTIONAL.
```

```
transmit-direction INTEGER (0..360) OPTIONAL,
frequency-accuracy INTEGER (0..100) OPTIONAL,
...
}
-- ASN1STOP
```

Conditional presence	Explanation
<i>AtLeastOne</i>	At least one of the fields with the condition "AtLeastOne" must be present.

OMA-LPPe-ECID-UTRA-CellData field descriptions

cellIdentity

This field defines the identity of the cell within the context of the PLMN as defined in [25.331]. The size of the bit string allows for the 32-bit extended UTRAN cell ID; in case the cell ID is shorter, the first bits of the string are set to 0.

primaryCPICH-Scrambling-Code

This field provides the scrambling code for the primary CPICH and is applicable to FDD only.

primaryCPICH-Tx-Power

This field specifies the transmit power for the primary CPICH in dBm and is applicable to FDD only. This field shall be provided if requested and available.

uarfcn-dl

This field provides the downlink UARFCN for FDD and is encoded as defined in [25.101].

cellParametersID

This field provides the cell parameter ID (0-127) for TDD as defined in [25.331].

primaryCCPCH-Tx-Power

This field provides the transmit power for the primary CCPCH for TDD as defined in [25.331]. This field shall be provided if requsted and available.

uarfcn-nt

This field provides the UARFCN for TDD and is encoded as defined in [25.102].

antenna-gain

This field specifies the antenna gain in dBi. This field is applicable to a macro or pico cell only and shall be provided if requested and available.

beam-width

This field specifies the engineered horizontal width of the antenna beam in degrees. This field is applicable to a macro or pico cell only and shall be provided if requested and available.

transmit-direction

This field specifies the direction of the center of the main transmission lobe in degrees clockwise from north (0-359). A value of 360 indicates omnidirectional transmission. This field is applicable to a macro or pico cell only and shall be provided if requested and available.

frequency-accuracy

This field specifies the minimum frequency accuracy of the cell in units of 0.005 ppm. A value of zero indicates frequency accuracy is outside the provided range.

6.5.7.3 UTRA ECID Assistance Data Request

OMA-LPPe-ECID-UTRA-RequestAssistanceData

The *OMA-LPPe-ECID-UTRA-RequestAssistanceData* is used to request assistance for UE-based and UE-assisted UTRA ECID based methods.

```
bslocation
                                       transmit-power
                                                            (2),
                                       antenna-gain
                                                            (3),
                                       beam-width
                                                            (4),
                                       transmit-direction
                                                            (5),
                                       frequency-accuracy
                                                            (6),
                                       non-serving
                                                            (7) } (SIZE(1..16)) OPTIONAL,
 hNBrequestedAD
                      BIT STRING {
                                       bslist
                                                            (0),
                                                            (1),
                                       bslocation
                                       locationreliability (2),
                                       transmit-power
                                                            (3),
                                                            (4),
                                       frequency-accuracy
                                       coveragearea
                                       non-serving
                                                            (6) } (SIZE(1..16)) OPTIONAL,
ASN1STOP
```

OMA-LPPe-ECID-UTRA-RequestAssistanceData field descriptions

nBrequestedAD

This parameter specifies the UTRA E-CID assistance data requested for node Bs associated with macro and pico cells. This is represented by a bit string, with a one-value at the bit position means the particular assistance data is requested; a zero-value means not requested. If this parameter is absent, no assistance data is requested for macro or pico cells. The following assistance data types are included:

bslist: include mandatory Node B and cell information

bslocation: include the location of each Node B if available

transmit-power: include the transmit power for each cell if available

antenna-gain: include the antenna gain for each cell if available

beam-width: include the beam width for each cell if available

transmit-direction: include the transmit direction for each cell if available

frequency-accuracy: include the frequency accuracy for each cell if available

non-serving: include information for non-serving UTRA networks in addition to the serving UTRA network (or include information for multiple UTRA networks if the serving network is either unknown or not UTRA)

hNBrequestedAD

This parameter specifies the UTRA E-CID assistance data requested for HNBs associated with femto cells. This is represented by a bit string, with a one-value at the bit position means the particular assistance data is requested; a zero-value means not requested. If this parameter is absent, no assistance data is requested for femto cells. The following assistance data types are included:

bslist: include mandatory HNB and cell information

bslocation: include the location of each HNB if available

locationreliability: include the reliability of HNB location if available

transmit-power: include the transmit power for each cell if available

frequency-accuracy: include the frequency accuracy for each cell if available

coveragearea: include the coverage area for each HNB if available

non-serving: include information for non-serving UTRA networks in addition to the serving UTRA network (or include information for multiple UTRA networks if the serving network is either unknown or not UTRA)

6.5.7.4 UTRA ECID Location Information

OMA-LPPe-ECID-UTRA-ProvideLocationInformation

The OMA-LPPe-ECID-UTRA-ProvideLocationInformation is used to provide ECID measurements (UE-assisted) for one or more UTRA access networks and at both current and historic times.

```
-- ASN1START
OMA-LPPe-ECID-UTRA-ProvideLocationInformation ::= SEQUENCE {
    ecid-UTRA-CombinedLocationInformation
                                                 SEQUENCE (SIZE (1..maxECIDUTRASize))
                                            OF OMA-LPPe-ECID-UTRA-LocationInformationList
                                                                                              OPTIONAL,
                    OMA-LPPe-ECID-UTRA-Error
                                                OPTIONAL,
OMA-LPPe-ECID-UTRA-LocationInformationList ::= SEQUENCE {
    \verb| ecid-utra-LocationInformation| \\ | OMA-LPPe-ECID-UTRA-LocationInformation|, \\
                                        INTEGER (0..65535) OPTIONAL,
    relativeTimeStamp
    servingFlag
                                         BOOLEAN,
maxECIDUTRASize INTEGER ::= 64
-- ASN1STOP
```

OMA-LPPe-ECID-UTRA-ProvideLocationInformation field descriptions

ecid-UTRA-CombinedLocationInformation

This parameter provides E-CID measurements for one or more UTRA access networks at the current time and/or for historic times. This parameter supports part of the Location ID and Multiple Location IDs parameters in SUPL 2.0.

ecid-Error

This parameter provides error information when not all requested UTRA E-CID measurements can be reported. This parameter should be included when some but not all requested measurements are reported and shall be included when no requested measurements are reported.

relative TimeStamp

This parameter shall be included for historic UTRA E-CID measurements and provides the time of the historic measurements relative to current time in units of 0.01 seconds. If absent, current time is implied which is equivalent to a relative TimeStamp of zero. Current time refers to the time when the target sends UTRA E-CID measurements to the server.

servingFlag

This parameter indicates whether a set of E-CID measurements were obtained for a serving UTRA access network (TRUE) or non-serving access network (FALSE). A target device with multiple radio support may indicate more than one type of serving access network for the same time instant.

6.5.7.5 UTRA ECID Location Information Elements

OMA-LPPe-ECID-UTRA-LocationInformation

The IE *OMA-LPPe-ECID-UTRA-LocationInformation* is used by the target device to provide E-CID measurements for a serving or non-serving UTRA network to the server.

```
-- ASN1START
OMA-LPPe-ECID-UTRA-LocationInformation ::= SEQUENCE {
   cellGlobalIdUTRA CellGlobalIdEUTRA-AndUTRA,
                           OMA-LPPe-UTRA-FrequencyInfo
   frequencyInfo
                                                                          OPTIONAL.
   primaryScramblingCode OMA-LPPe-OTDOA-UTRA-PrimaryScramblingCode
                                                                          OPTIONAL,
                                                                                      --Cond FDD
                                                                          OPTIONAL,
   measuredResultsList OMA-LPPe-ECID-UTRA-MeasuredResultsList
                           OMA-LPPe-OTDOA-UTRA-CellParametersID
                                                                                      --Cond TDD
    cellParametersId
                                                                          OPTIONAL,
   utratimingAdvance
                           OMA-LPPe-ECID-UTRA-UTRATimingAdvance
                                                                          OPTIONAL,
                                                                                      --Cond TDD
```

```
OMA-LPPe-ECID-UTRA-UTRATimingAdvance ::= SEQUENCE {
                           INTEGER (0..8191),
   tAResolution
                           OMA-LPPe-ECID-UTRA-TAResolution
                                                                       OPTIONAL,
   chipRate
                           OMA-LPPe-ECID-UTRA-ChipRate
                                                                       OPTIONAL,
}
OMA-LPPe-ECID-UTRA-TAResolution ::= ENUMERATED {
   res1-Ochip,
   res0-5chip,
   res0-125chip,
OMA-LPPe-ECID-UTRA-ChipRate ::= ENUMERATED {
   tdd128,
   tdd384,
   tdd768,
   . . .
OMA-LPPe-UTRA-FrequencyInfo ::= SEQUENCE {
   modeSpecificInfo
                     OMA-LPPe-UTRA-ModeSpecificInfo,
OMA-LPPe-UTRA-ModeSpecificInfo ::= CHOICE {
         OMA-LPPe-UTRA-FrequencyInfoFDD,
   fdd
   tdd
               OMA-LPPe-UTRA-FrequencyInfoTDD,
OMA-LPPe-UTRA-FrequencyInfoFDD ::= SEQUENCE {
   uarfcn-UL ARFCN-ValueUTRA
                                      OPTIONAL,
                  ARFCN-ValueUTRA,
   uarfcn-DL
OMA-LPPe-UTRA-FrequencyInfoTDD ::= SEQUENCE {
   uarfcn-Nt
                 ARFCN-ValueUTRA,
OMA-LPPe-ECID-UTRA-MeasuredResultsList ::= SEQUENCE (SIZE (1..maxFreq)) OF
                                                                   OMA-LPPe-ECID-UTRA-MeasuredResults
OMA-LPPe-ECID-UTRA-MeasuredResults ::= SEQUENCE {
   rrequencyInfo OMA-LPPe-UTRA-FrequencyInfo, utra-CarrierRSSI OMA-LPPe DOTA
                               OMA-LPPe-ECID-UTRA-CarrierRSSI
                                                                              OPTIONAL,
   cellMeasuredResultsList
                              OMA-LPPe-ECID-UTRA-CellMeasuredResultsList
                                                                              OPTIONAL,
OMA-LPPe-ECID-UTRA-CellMeasuredResultsList ::= SEQUENCE (SIZE (1..utra-maxCellMeas)) OF
                                                               OMA-LPPe-ECID-UTRA-CellMeasuredResults
OMA-LPPe-ECID-UTRA-CarrierRSSI ::= INTEGER(0..127)
OMA-LPPe-ECID-UTRA-CellMeasuredResults ::= SEQUENCE {
   cellIdentity
                       BIT STRING (SIZE (32))
                                                  OPTIONAL,
   modeSpecificInfo
                     CHOICE
       fdd
               SEQUENCE {
                       primaryCPICH-Info OMA-LPPe-OTDOA-UTRA-PrimaryScramblingCode,
                       cpich-Ec-NO OMA-LPPe-ECID-UTRA-CPICH-Ec-NO OPTIONAL,
                       cpich-RSCP
                                           OMA-LPPe-ECID-UTRA-CPICH-RSCP
                                                                                   OPTIONAL,
                       pathloss
                                          OMA-LPPe-ECID-UTRA-Pathloss
                                                                                  OPTIONAL,
               },
       tdd
```

Reserved.

Rights

```
SEQUENCE {
                        cellParametersID
                                            OMA-LPPe-OTDOA-UTRA-CellParametersID.
                                           OMA-LPPe-ECID-UTRA-PrimaryCCPCH-RSCP
                                                                                     OPTIONAL,
                        primaryCCPCH-RSCP
                        pathloss
                                            OMA-LPPe-ECID-UTRA-Pathloss
                                                                                     OPTIONAL,
    },
OMA-LPPe-ECID-UTRA-PrimaryCCPCH-RSCP ::= INTEGER(0..127)
OMA-LPPe-ECID-UTRA-CPICH-Ec-N0 ::= INTEGER(0..63)
OMA-LPPe-ECID-UTRA-CPICH-RSCP ::= INTEGER(0..127)
OMA-LPPe-ECID-UTRA-Pathloss ::= INTEGER (46..173)
maxFreq INTEGER ::= 8
-- ASN1STOP
```

Conditional presence	Explanation
FDD	The field may optionally be included for FDD. The field shall be omitted for TDD.
TDD	The field may optionally be included for TDD. The field shall be omitted for FDD.

OMA-LPPe-ECID-UTRA-LocationInformation field descriptions

cellGlobalIdUTRA

This field provides the UTRAN global cell ID of the measured cell which is either the serving cell or a cell in a non-serving UTRA network that is treated like a serving cell for the purpose of reporting measurements.

frequencyInfo

For FDD, this parameter provides the downlink and optionally the uplink UARFCN which is encoded as defined in [25.101]. For TDD, this parameter provides the UARFCN which is encoded as defined in [25.102]. This information should be provided if available.

primaryScramblingCode

This field provides the scrambling code for the primary CPICH and is applicable to FDD only. This information should be provided if applicable.

measuredResultsList

This parameter provides the inter-frequency measured results list information as defined in [25.331]. It contains the following information.

List of 1 to 8 frequencies with the following optional parameters included for each frequency:

frequencyInfo: if missing this is the same as reported for the measured cell in *OMA-LPPe-ECID-UTRA-LocationInformation*

utra-CarrierRSSI: UTRA Carrier RSSI level value in the range 0-76 as defined and encoded in [25.133] for FDD and [25.123] for TDD. Values over 76 are spare (not used).

cellMeasuredResultsList: measurement results for 1 to 32 other cells

OMA-LPPe-ECID-UTRA-LocationInformation field descriptions

cellMeasuredResultsList

This parameter provides trhe following measurements for one UTRA cell.

Cell identity (28 or 32 bits, first 4 bits set to zero for a 28 bit cell ID)

For FDD the following:

primaryCPICH-Info: scrambling code (0-511) of the primary CPICH

cpich-Ec-N0: encoded value for CPICH_Ec/Io. This is the ratio of the received energy per PN chip for the CPICH to the total received power spectral density at the UE antenna connector. For a UE that is able to simultaneously receive signals from more than 1 carrier, CPICH_Ec/Io is defined for each carrier individually. The encoding is as defined in [25.133]. The value range for this field is 0-63, but values over 49 are not used. This field is optional.

cpich-RSCP: encoded value for the CPICH RSCP. Encoding is based on [25.331] and [25.133] as follows:

Value range of this field is 0-127 with values in the range 92-122 not used. This parameter is optional.

Pathloss: path loss in the range 46-158 dB. Values above 158 are spare. This field is optional.

For TDD the following:

```
cellParametersID: the cell parameter ID (0-127) as defined in [25.331]
```

primaryCCPCH-RSCP: encoded value for the primary CCPCH RSCP. Encoding is based on [25.331] and [25.123] as follows:

```
cpich-RSCP = 123 CPICH RSCP < -120 dBm
cpich-RSCP = 124 -120 \le CPICH RSCP < -119 dBm
cpich-RSCP = 125 -119 \le CPICH RSCP < -118 dBm
cpich-RSCP = 126 -118 \le CPICH RSCP < -117 dBm
cpich-RSCP = 127 -117 \le CPICH RSCP < -116 dBm
cpich-RSCP = 0
                 -116 \le CPICH RSCP < -115 dBm
cpich-RSCP = 1
                 -115 \le CPICH RSCP < -114 dBm
     . . .
cpich-RSCP = 89
                 -27 \le CPICH RSCP < -26 dBm
cpich-RSCP = 90
                 -26 \le CPICH RSCP < -25 dBm
cpich-RSCP = 91
                 -25 ≤ CPICH RSCP
```

Value range of this field is 0-127 with values in the range 92-122 not used. This parameter is optional.

pathloss: path loss in the range 46-158 dB. Values above 158 are spare. This field is optional.

OMA-LPPe-ECID-UTRA-LocationInformation field descriptions

cellParametersId

This field provides the cell parameter ID (0-127) as defined in [25.331]. This is optional for TDD and not applicable for FDD.

utra Timing Advance

This field may only be included for TDD and provides the timing advance used by the UE. This is measured as defined in [25.225] for 1.28Mcps TDD (though applies also to 3.84 and 7.68 Mcps). Encoding uses the following fields:

```
tA: timing advance in the range 0-8191

tAResolution: units for tA

res1-0chip: 1.0 chips

res0-5chip: 0.5 chips

res0-125chip: 0.125 chips (default value if absent)

chipRate : chip rate

tdd128: 1.28 Mcps (default if absent)

tdd384: 3.84 Mcps

tdd768: 7.68 Mcps
```

6.5.7.6 UTRA ECID Location Information Request

OMA-LPPe-ECID-UTRA-RequestLocationInformation

The OMA-LPPe-ECID-UTRA-RequestLocationInformation is used to request UTRA ECID measurements (UE-assisted).

```
-- ASN1START
OMA-LPPe-ECID-UTRA-RequestLocationInformation ::= SEQUENCE {
                                BIT STRING {
                                                                               (0),
    requestedMeasurements
                                                 measuredResultsList
                                                 tdd-timingAdvance
                                                                               (1),
                                                 mRL-utra-CarrierRSSI
                                                                               (2),
                                                 mRL-FDD-cpich-Ec-N0
                                                                               (3),
                                                 mRL-FDD-cpich-RSCP
                                                 mRL-FDD-pathloss
                                                                               (5),
                                                 mRL-TDD-primaryCCPCH-RSCP
                                                                               (6),
                                                                               (7),
                                                 mRL-TDD-pathloss
                                                 non-serving
                                                                               (8),
                                                 historic
                                                                               (9) } (SIZE(1..16)),
-- ASN1STOP
```

OMA-LPPe-ECID-UTRA-RequestLocationInformation field descriptions

OMA-LPPe-ECID-UTRA-RequestLocationInformation field descriptions

requestedMeasurements

This field specifies the UTRA E-CID measurements requested. This is represented by a bit string, with a one-value at the bit position means the particular measurement is requested; a zero-value means not requested. The following measurement requests can be included.

```
measuredResultsList: inter-frequency measured results list information as defined in [25.331] tdd-timingAdvance: timing advance for TDD mRL-utra-CarrierRSSI: UTRA Carrier RSSI level in the measured results list mRL-FDD-cpich-Ec-N0: CPICH Ec/Io value for FDD in the measured results list mRL-FDD-pathloss: pathloss for FDD in the measured results list mRL-FDD-primaryCCPCH-RSCP: primary CPICH RSCP for TDD in the measured results list mRL-TDD-pathloss: pathloss for TDD in the measured results list mRL-TDD-pathloss: pathloss for TDD in the measured results list non-serving: E-CID measurements for non-serving UTRA networks (in addition to a serving network) historic: historic UTRA E-CID measurements (in addition to current measurements)
```

6.5.7.7 UTRA ECID Capability Information

OMA-LPPe-ECID-UTRA-ProvideCapabilities

The OMA-LPPe-ECID-UTRA-ProvideCapabilities is used to provide the UTRA ECID capabilities of the target.

```
-- ASN1START
OMA-LPPe-ECID-UTRA-ProvideCapabilities ::= SEQUENCE {
                                             measuredResultsList
                                                                               (0),
    ecid-utra-MeasSupported BIT STRING {
                                                  tdd-timingAdvance
                                                                                (1),
                                                  mRL-utra-CarrierRSSI
                                                                                (2),
                                                  mRL-FDD-cpich-Ec-N0
                                                                               (3),
                                                  mRL-FDD-cpich-RSCP
                                                                               (4),
                                                  mRL-FDD-pathloss
                                                                               (5),
                                                  {\tt mRL-TDD-primaryCCPCH-RSCP}
                                                                               (6),
                                                  mRL-TDD-pathloss
                                                                               (7),
                                                  non-serving
                                                                               (8),
                                                                               (9) } (SIZE(1..16)),
                                                  historic
    ecid-utra-nodeB-ADSupported BIT STRING { bslist
                                                bslocation
                                                                       (1),
                                                transmit-power
                                                                       (2).
                                                antenna-gain
                                                                       (3),
                                                beam-width
                                                                       (4),
                                                transmit-direction
                                                                       (5),
                                                frequency-accuracy
                                                                       (6),
                                               non-serving
                                                                       (7) } (SIZE(1..16)),
    ecid-utra-HNB-ADSupported
                               BIT STRING { bslist
                                                                       (0),
                                                bslocation
                                                                       (1),
                                                locationreliability
                                                                       (2),
                                                                       (3),
                                                transmit-power
                                                                       (4),
                                                frequency-accuracy
                                                coveragearea
                                                                       (5),
                                                non-serving
                                                                       (6) } (SIZE(1..16)),
 - ASN1STOP
```

OMA-LPPe-ECID-UTRA-ProvideCapabilities field descriptions

OMA-LPPe-ECID-UTRA-ProvideCapabilities field descriptions

ecid-utra-MeasSupported

This field specifies the E-CID measurements supported by the target device for UTRA. This is represented by a bit string, with a one-value at the bit position means the particular measurement is supported; a zero-value means not supported. A zero-value in all bit positions in the bit string means only the basic Cell ID positioning method is supported by the target device for UTRA. The following bits are assigned for the indicated measurements..

measuredResultsList: inter-frequency measured results list information as defined in [25.331]

tdd-timingAdvance: timing advance for TDD

mRL-utra-CarrierRSSI: UTRA Carrier RSSI level in the measured results list

mRL-FDD-cpich-Ec-N0: CPICH Ec/Io value for FDD in the measured results list

mRL-FDD-cpich-RSCP: CPICH RSCP for FDD in the measured results list

mRL-FDD-pathloss: pathloss for FDD in the measured results list

mRL-TDD-primaryCCPCH-RSCP: primary CPICH RSCP for TDD in the measured results list

mRL-TDD-pathloss: pathloss for TDD in the measured results list

non-serving: E-CID measurements for non-serving UTRA networks (in addition to a serving network)

historic: historic UTRA E-CID measurements

ecid-utra-nodeB-ADSupported

This field specifies the E-CID assistance data supported by the target device for UTRA node Bs. This is represented by a bit string, with a one-value at the bit position means the particular assistance data is supported; a zero-value means not supported. A zero-value in all bit positions or absence of this field means no assistance data is supported. The following bits are assigned for the indicated assistance data.

bslist: mandatory node B and cell information

bslocation: location of each node B

transmit-power: transmit power for each cell antenna-gain: antenna gain for each cell beam-width: beam width for each cell

transmit-direction: transmit direction for each cell frequency-accuracy: frequency accuracy for each cell

non-serving: information for non-serving UTRA networks in addition to the serving UTRA network (or information for multiple UTRA networks if the serving network is not UTRA)

ecid-utra-HNB-ADSupported

This field specifies the E-CID assistance data supported by the target device for UTRA HNBs. This is represented by a bit string, with a one-value at the bit position means the particular assistance data is supported; a zero-value means not supported. A zero-value in all bit positions or absence of this field means no assistance data is supported. The following bits are assigned for the indicated assistance data.

bslist: mandatory HNB and cell information

bslocation: location of each HNB

locationreliability: location reliability of each HNB transmit-power: transmit power for each cell frequency-accuracy; frequency accuracy for each cell

coveragearea: coverage area for each HNB

non-serving: information for non-serving UTRA networks in addition to the serving UTRA network (or information for multiple UTRA networks if the serving network is not UTRA)

6.5.7.8 UTRA ECID Capability Information Request

OMA-LPPe-ECID-UTRA-RequestCapabilities

The OMA-LPPe-ECID-UTRA-RequestCapabilities is used to request UTRA ECID capabilities information from the target.

```
-- ASN1START

OMA-LPPe-ECID-UTRA-RequestCapabilities ::= SEQUENCE {
    ...
}

-- ASN1STOP
```

6.5.7.9 UTRA ECID Error Element

- OMA-LPPe-ECID-UTRA-Error

The IE *OMA-LPPe-ECID-UTRA-Error* is used by the location server or target device to provide UTRA E-CID error reasons to the target device or location server, respectively.

OMA-LPPe-ECID-UTRA-LocationServerErrorCauses

The IE *OMA-LPPe-ECID-UTRA-LocationServerErrorCauses* is used by the location server to provide UTRA E-CID error reasons to the target device.

```
-- ASN1START
OMA-LPPe-ECID-UTRA-LocationServerErrorCauses ::= SEQUENCE {
               ENUMERATED { undefined,
    cause
                                    requestedADNotAvailable,
                                    notAllrequestedADAvailable,
                                                              OPTIONAL,
                                                NULL
    nodeBMandatoryDataUnavailable
    nodeBLocationUnavailable
                                                  NULL
                                                                OPTIONAL,
    nodeBcellTransmitPowerUnavailable nodeBcallAntennaGainUnavailable
                                                               OPTIONAL,
                                                  NULL
                                                               OPTIONAL,
                                                NULL
                                                                OPTIONAL,
    nodeBcellBeamWidthUnavailable
                                                  NULL
    nodeBcellTransmitDirectionUnavailable NULL
                                                               OPTIONAL,
    nodeBcellFrequencyAccuracyUnavailable NULL nodeBnonservingADUnavailable NULL
                                                                OPTIONAL,
                                                              OPTIONAL,
    hNBMandatoryDataUnavailable
                                                  NULL
                                                               OPTIONAL,
    hNBLocationUnavailable
                                                  NULL
                                                               OPTIONAL.
    hNBLocationReliabilityUnavailable NULL hNBcellTransmitPowerUnavailable NULL hNBcellFrequencyAccuracyUnavailable NULL
                                                               OPTIONAL,
                                                                OPTIONAL,
                                                               OPTIONAL,
                                                  NULL
    hNBCoverageAreaUnavailable
                                                                OPTIONAL,
    hNBnonservingADUnavailable
                                                  NULL
                                                               OPTIONAL,
-- ASN1STOP
```

```
OMA-LPPe-ECID-UTRA-LocationServerErrorCauses field descriptions
```

OMA-LPPe-ECID-UTRA-LocationServerErrorCauses field descriptions

cause

This field provides a UTRA ECID specific error cause for the server applicable to provision of assistance data. If the cause value is 'requestedADNotAvailable', none of the requested assistance data could be provided and no further information needs to be included. If the cause value is 'notAllRequestedADAvailable', the server was able to provide some but not all requested UTRA ECID assistance data. In this case, the server should include any of the specific error indications as applicable. Note that inclusion of these fields is applicable when some of the associated information can be provided for some node Bs or HNBs but not for all node Bs and HNBs.

OMA-LPPe-ECID-UTRA-TargetDeviceErrorCauses

The IE OMA-LPPe-ECID-UTRA-TargetDeviceErrorCauses is used by the target device to provide UTRA E-CID error reasons to the location server.

```
-- ASN1START
OMA-LPPe-ECID-UTRA-TargetDeviceErrorCauses ::= SEQUENCE {
    cause
                ENUMERATED {
                                 undefined,
                                 requestedMeasurementsNotAvailable,
                                 notAllrequestedMeasurementsPossible,
    mRLMeasurementsNotPossible
                                                           NULL
                                                                       OPTIONAL,
    \verb|tdd-timingAdvanceMeasurementNotPossible|\\
                                                           NULL
                                                                        OPTIONAL,
    mRL-utra-CarrierRSSIMeasurementNotPossible
                                                           NULL
                                                                       OPTIONAL,
    mRL-FDD-cpich-Ec-NOMeasurementNotPossible
                                                           NULL
                                                                       OPTIONAL,
    mRL-FDD-cpich-RSCPMeasurementNotPossible
                                                           NULL
                                                                       OPTIONAL,
    mRL-FDD-pathlossMeasurementNotPossible
                                                           NULL
                                                                       OPTIONAL.
                                                                       OPTIONAL,
    \verb|mRL-TDD-primaryCCPCH-RSCPMeasurementNotPossible|\\
                                                           NULL
    mRL-TDD-pathlossMeasurementNotPossible
                                                           NULL
                                                                       OPTIONAL,
    non-servingMeasurementsNotAvailable
                                                           NULL
                                                                       OPTIONAL,
    historicMeasurementsNotAvailable
                                                           NULL
                                                                       OPTIONAL,
 - ASN1STOP
```

OMA-LPPe-ECID-UTRA-TargetDeviceErrorCauses field descriptions

cause

This field provides a UTRA ECID specific error cause. If the cause value is 'requestedMeasurementsNotAvailable', none of the requested measurements could be provided and no further information needs to be included. If the cause value is 'notAllRequestedMeasurementsPossible', the target device was able to provide some but not all requested UTRA ECID measurements. In this case, the target device should include any of the other fields as applicable. An error cause shall not be included for omission of TDD measurements for an FDD cell or omission of FDD measurements for a TDD cell since these are not considered to be errors.

6.5.8 WLAN Enhanced Cell ID Positioning

This section defines support for positioning using measurements related to a WLAN AP.

6.5.8.1 WLAN AP Assistance Data

OMA-LPPe-WLAN-AP-ProvideAssistanceData

The OMA-LPPe-WLAN-AP-ProvideAssistanceData is used to provide assistance for UE-based and UE-assisted WLAN AP based methods.

6.5.8.2 WLAN AP Assistance Data Elements

OMA-LPPe-WLAN-DataSet

The IE *OMA-LPPe-WLAN-DataSet* is used by the location server to provide WLAN AP information for one set of WLAN APs.

```
-- ASN1START
OMA-LPPe-WLAN-DataSet ::= SEQUENCE {
    plmn-Identity
                                  SEQUENCE {
                                       mcc
                                                 SEQUENCE (SIZE (3))
                                                                            OF INTEGER (0..9),
                                                 SEQUENCE (SIZE (2..3)) OF INTEGER (0..9)
                                        mnc
                                            OPTIONAL,
                                   OMA-LPPe-ReferencePoint
                                                                   OPTIONAL,
    reference-point
                                                                                 --Cond APlocations
    supported-channels-11a Supported-Channels-11a OPTIONAL, supported-channels-11bg Supported-Channels-11bg OPTIONAL, wlan-ap-list SEQUENCE (SIZE (1..maxWLANAPs)) OF OMA-LPPe-WLAN-AP-Data,
maxWLANAPs INTEGER ::= 128
Supported-Channels-11a ::= SEQUENCE {
    ch34 BOOLEAN,
             BOOLEAN,
    ch38 BOOLEAN,
    ch40
            BOOLEAN,
          BOOLEAN,
    ch42
           BOOLEAN,
BOOLEAN,
    ch44
    ch46
    ch48
          BOOLEAN,
    ch52
             BOOLEAN,
    ch56 BOOLEAN,
    ch60
            BOOLEAN,
          BOOLEAN,
    ch64
            BOOLEAN,
    ch149
    ch153
             BOOLEAN,
    ch157
             BOOLEAN,
    ch161
             BOOLEAN
Supported-Channels-11bg ::= SEQUENCE {
    ch1 BOOLEAN, ch2 BOOLEAN,
    ch3 BOOLEAN,
    ch4 BOOLEAN,
    ch5 BOOLEAN,
    ch6 BOOLEAN,
    ch7 BOOLEAN,
    ch8 BOOLEAN,
    ch9 BOOLEAN,
    ch10 BOOLEAN,
```

```
ch11 BOOLEAN,
ch12 BOOLEAN,
ch13 BOOLEAN,
ch14 BOOLEAN
}
-- ASN1STOP
```

Conditional presence	Explanation
APlocations	The field is mandatory when one or more WLAN AP locations are provided for the WLAN
	AP set and a default reference point is not provided in LPPe common IEs.

OMA-LPPe-WLAN-DataSet field descriptions

plmn-Identity

This field identifies any PLMN operator who manages the WLAN APs via any wide area PLMN owned by the operator and accessible from each of the WLAN APs. PLMN ID is defined in [23.003]. This field is optional.

reference-point

This field specifies a reference location for the locations of the WLAN APs in the data set. If this field is absent, the reference location is provided by the default reference point in LPPe common IEs.

supported-Channels-11a

This parameter defines the superset of all channels supported by all WLAN APs in the data set of type 801.11a. This parameter is optional.

supported-Channels-11bg

This parameter defines the superset of all channels supported by all WLAN APs in the data set of type 801.11b or 802.11g. This parameter is optional.

wlan-ap-list

This parameter provides information for one or more WLAN APs in the data set.

OMA-LPPe-WLAN-AP-Data

The IE *OMA-LPPe-WLAN-AP-Data* is used by the location server to provide information for one WLAN AP as part of WLAN AP assistance data.

```
-- ASN1START
OMA-LPPe-WLAN-AP-Data ::= SEQUENCE {
                                    OMA-LPPe-WLAN-AP-ID,
    wlan-ap-id
                                                                    OPTIONAL,
    relative-location
                                    OMA-LPPe-RelativeLocation
    location-reliability
                                    INTEGER (1..100)
                                                                    OPTIONAL,
    wlan-ap-Type-Data
                                    SEQUENCE (SIZE (1..maxWLANTypes)) OF OMA-LPPe-WLAN-AP-Type-Data,
    coverageArea
                                    OMA-LPPe-WLANFemtoCoverageArea OPTIONAL,
maxWLANTypes
                INTEGER ::= 5
-- ASN1STOP
```

Conditional presence	Explanation
Oneonly	The field shall be provided when requested and available but shall be provided once only –
	either in OMA-LPPe-WLAN-AP-Data (applicable to all WLAN types) or in OMA-LPPe-
	WLAN-AP-Type-Data (applicable to each distinct WLAN type) but not in both

OMA I DDa WI AN AD Data field descriptions		
OMA-LPPe-w LAN-AP-Data field descriptions	OMA-LPPe-WLAN-AP-Data field descriptions	

OMA-LPPe-WLAN-AP-Data field descriptions

relative-location

This field provides the location and optional uncertainty in location of the WLAN AP relative to the reference point for this data set. This field shall be provided if requested and available.

location-reliability

The field provides the reliability R of the WLAN AP location. The probability that the WLAN AP location has not changed given as a percentage. R may be based on both historic change or persistence of the AP location over a period of time and the time interval since the AP location was last provided to or verified by the server. Note that location reliability is distinct from location accuracy and refers to the possibility of a WLAN AP having been moved to a new location. This field shall be provided if requested and available.

wlan-ap -Type-Data

This field provides information for one or more WLAN AP types (e.g. for a multi-band and/or multimode device) sharing a common physical AP.

coverageArea

This parameter provides the coverage area of the WLAN AP for each WLAN type supported

OMA-LPPe-WLAN-AP-Type-Data

The IE OMA-LPPe-WLAN-AP-Type-Data is used by the location server to provide information for a particular type of WLAN AP.

Conditional presence	Explanation
Oneonly	The field shall be provided when requested and available but shall be provided once only –
	either in OMA-LPPe-WLAN-AP-Data (applicable to all WLAN types) or in OMA-LPPe-
	WLAN-AP-Type-Data (applicable to each distinct WLAN type) but not in both

OMA-LPPe-WLAN-AP-Type-Data field descriptions

wlan-AP-Type

This field provides the type of the WLAN AP.

transmit-power

This field specifies the transmit power of the WLAN AP for beacon frames in dBm. This field shall be provided if requested and available.

antenna-gain

This field specifies the antenna gain in dBi. This field shall be provided if requested and available.

coverageArea

This parameter provides the coverage area of the WLAN AP for a particular WLAN type

6.5.8.3 WLAN AP Assistance Data Request

OMA-LPPe-WLAN-AP-RequestAssistanceData

The OMA-LPPe-WLAN-AP-RequestAssistanceData is used to request assistance for UE-based and UE-assisted WLAN AP location methods.

```
-- ASN1START
OMA-LPPe-WLAN-AP-RequestAssistanceData ::= SEQUENCE {
    requestedAD
                   BIT STRING {
                                      aplist
                                                             (0),
                                      aplocation
                                                             (1),
                                      locationreliability
                                                             (2),
                                      transmit-power
                                                             (3),
                                      antenna-gain
                                                             (4),
                                      coveragearea
                                                             (5),
                                      non-serving
                                                             (6) } (SIZE(1..16)),
    requestedAPTypes
                        OMA-LPPe-WLAN-AP-Type-List,
-- ASN1STOP
```

OMA-LPPe-WLAN-AP-RequestAssistanceData field descriptions

requestedAD

This parameter specifies the WLAN AP assistance data requested. This is represented by a bit string, with a one-value at the bit position means the particular assistance data is requested; a zero-value means not requested. The following assistance data types are included:

aplist: include mandatory WLAN AP information

aplocation: include the location of each WLAN AP if available

locationreliability: include the reliability of the WLAN AP location if available

transmit-power: include the transmit power for each WLAN AP if available

antenna-gain: include the antenna gain for each WLAN AP if available

coveragearea: include the coverage area for each WLAN AP if available

non-serving: include information for WLAN APs belonging to different operators than the serving WLAN AP in addition to WLAN APs belonging to the same operator (or include information for multiple WLAN AP data sets if the serving WLAN AP is not associated with a PLMN operator or if the target device is not served by a WLAN AP)

requestedAPTypes

This parameter lists the WLAN AP types for which assistance data is requested.

6.5.8.4 WLAN AP Location Information

OMA-LPPe-WLAN-AP-ProvideLocationInformation

The OMA-LPPe-WLAN-AP-ProvideLocationInformation is used to provide measurements (UE-assisted) for one or more WLAN APs and at both current and historic times.

OMA-LPPe-WLAN-AP-ProvideLocationInformation field descriptions

wlan-AP-CombinedLocationInformation

This parameter provides measurements for one or more WLAN APs at the current time and/or for historic times. This parameter supports part of the Location ID and Multiple Location IDs parameters in SUPL 2.0.

wlan-AP-Error

This parameter provides error information when not all requested WLAN AP measurements can be reported. This parameter should be included when some but not all requested measurements are reported and shall be included when no requested measurements are reported.

relative TimeStamp

This parameter shall be included for historic WLAN AP measurements and provides the time of the historic measurements relative to current time in units of 0.01 seconds. If absent, current time is implied which is equivalent to a relative TimeStamp of zero. Current time refers to the time when the target sends WLAN AP measurements to the server.

serving Flag

This parameter indicates whether a set of WLAN AP measurements were obtained for a serving WLAN AP (TRUE) or a non-serving WLAN AP (FALSE). A target device with multiple radio support may indicate more than one type of serving access for the same time instant.

6.5.8.5 WLAN AP Location Information Elements

OMA-LPPe-WLAN-AP-LocationInformation

The IE *OMA-LPPe-WLAN-AP-LocationInformation* is used by the target device to provide measurements to the server for a serving or non-serving WLAN AP. Measurements are based on those defined in [IEEE 802.11v].

```
-- ASN1START
OMA-LPPe-WLAN-AP-LocationInformation ::= SEQUENCE {
    apMACAddress OMA-LPPe-WLAN-AP-ID,
                               OCTET STRING (SIZE (1..32))
                                                                     OPTIONAL,
    apSSID
    apSignaltoNoise INTEGER (-127..128)
apDeviceType OMA-LPPe-WLAN-AP-Type
                                                                      OPTIONAL,
                                                                     OPTIONAL,
    apPHYtype
                              OMA-LPPe-WLAN-AP-PHY-Type
                                                                     OPTIONAL,
    apSignalStrength
    apchannelFrequency INTEGER (-127..12 apchannelFrequency apRoundTripDelay OMA-LPPe-WLAN-R. ueTransmitPower INTEGER (-127..12 ueAntennaGain
                                INTEGER (-127..128)
                                                                      OPTIONAL,
                                                                     OPTIONAL,
                                OMA-LPPe-WLAN-RTD
                                                                     OPTIONAL,
                                INTEGER (-127..128)
                                                                     OPTIONAL.
                                                                      OPTIONAL,
                                INTEGER (-127..128)
    apReportedLocation
                                OMA-LPPe-WLAN-ReportedLocation OPTIONAL,
OMA-LPPe-WLAN-AP-PHY-Type ::= ENUMERATED { unknown, any, fhss, dsss, irbaseband, ofdm, hrdsss, erp,
                                                   ht, ihv, ... }
OMA-LPPe-WLAN-RTD ::= SEQUENCE {
```

```
rTDValue INTEGER(0..16777215), rTDUnits OMA-LPPe-WLAN-RTDUnits,
     rTDAccuracy INTEGER (0..255)
                                                       OPTIONAL
OMA-LPPe-WLAN-RTDUnits ::= ENUMERATED {
     microseconds,
     hundredsofnanoseconds,
     tensofnanoseconds,
     nanoseconds,
     tenthsofnanoseconds,
OMA-LPPe-WLAN-ReportedLocation ::= SEQUENCE {
     locationDataLCI
                                                 OMA-LPPe-WLAN-LocationDataLCI
                                                                                                          OPTIONAL,
OMA-LPPe-WLAN-LocationDataLCI ::= SEQUENCE {
     latitudeResolution BIT STRING (SIZE (6)),
     latitude

latitude

latitude

BIT STRING (SIZE (6)),

longitudeResolution

BIT STRING (SIZE (34)),

STRING (SIZE (34)),
     longitude BIT STRING (SIZE (34))
altitudeType BIT STRING (SIZE (4)),
altitudeResolution BIT STRING (SIZE (6)),
altitude BIT STRING (SIZE (30))
datum BIT STRING (SIZE (8)).
     longitude
                                      BIT STRING (SIZE (30)),
     datum
                                      BIT STRING (SIZE (8)),
  - ASN1STOP
```

OMA-LPPe-WLAN-AP-LocationInformation field descriptions

apMACAddress

This field provides the 48 bit MAC address of the reported WLAN AP (which is identical to the BSSID of the AP).

apSSID

This field provides the SSID of the wireless network served by the AP.

apSignaltoNoise

This field provides the AP signal to noise ratio in dB as measured at the target.

apDeviceType

This field provides the AP device type – 802.11a, 802.11b, 802.11g or 802.11n.

apPHYtype

This field provides the IEEE 802.11 PHY and media type. The enumerated values are as follows:

unknown specifies an unknown or uninitialized PHY type.

any specifies any PHY type.

specifies a frequency-hopping spread-spectrum (FHSS) PHY.

dsss specifies a direct sequence spread spectrum (DSSS) PHY type.

irbaseband specifies an infrared (IR) baseband PHY type.

ofdm specifies an orthogonal frequency division multiplexing (OFDM) PHY type.

hrdsss specifies a high-rate DSSS (HRDSSS) PHY type. erp specifies an extended rate PHY type (ERP).

ht specifies the 802.11n PHY type.

ihv specifies a PHY type that is developed by an independent hardware vendor (IHV).

OMA-LPPe-WLAN-AP-LocationInformation field descriptions

apSignalStrength

This field provides the AP signal strength (RCPI - Received Channel Power Indicator) of the Beacon frame measured at the target in dBm on the channel indicated by apChannelFrequency field.

apChannelFrequency

This field provides the AP channel number identification of the reported WLAN AP.

apRoundTripDelay

This field provides the measured round trip delay between the target and WLAN AP and optionally the accuracy expressed as the standard deviation of the delay. Units for each of these are 1000ns, 100ns, 10ns, 1ns or 0.1ns.

This field provides the transmit power used by the target to access the WLAN AP in dBm

.ueAntennaGain

This field provides the antenna gain of the target in dBi for transmission to the WLAN AP

apReportedLocation

latitude:

This field provides the location of the WLAN AP,

locationDataLCI

This field provides the reported location of the AP in form of the Location Configuration Information (LCI) defined in [IEEE 802.11k][RFC 3825] and includes the following subfields:

latitudeResolution: 6-bits indicating the number of valid bits in the fixed-point value of latitude.

> (This value is the number of high-order Latitude bits that should be considered valid. Any bits entered to the right of this limit should not be considered valid. Values above decimal 34 undefined and reserved.) are A 34-bits fixed point value consisting of 9-bits of integer and 25-bits of fraction

indicating the Latitude (+/- 90 degrees) of the AP.

6-bits indicating the number of valid bits in the fixed-point value of longitude. longitudeResolution:

(This value is the number of high-order Longitude bits that should be considered valid. Any bits entered to the right of this limit should not be considered valid.

Values above decimal 34 are undefined and reserved.)

A 34-bits fixed point value consisting of 9-bits of integer and 25-bits of fraction longitude:

indicating the Longitude (+/- 180 degrees) of the AP.

Defines the altitude Codes defined *altitudeType*: type. are:

Meters 1. of altitude 2: Building floors of altitude. altitude value 0.0 represents the floor level

associated with ground level.

altitudeResolution: 6-bits indicating the number of valid bits in the

> (This value is the number of high-order Altitude bits that should be considered valid. Any bits entered to the right of this limit should not be considered valid.

Values above decimal 30 are undefined and reserved.)

altitude: A 30-bit fixed point value consiting of 22-bits of integer and 8-bits of fraction

indicating the Altitude of the AP in units defined by *altitudeType*.

datum: Defines the map datum used for the coordinates. Codes defined are:

(WGS-84) World Geodetic System 1984 2: North American Datum 1983 (NAD-83) with North American Vertical Datum (NAVD-88)

3: North American Datum 1983 (NAD-83) with Mean Lower Low Water (MLLW)

vertical datum.

2011 Mobile Alliance I td ΔΙΙ Open Rights Reserved.

6.5.8.6 WLAN AP Location Information Request

OMA-LPPe-WLAN-AP-RequestLocationInformation

The IE *OMA-LPPe-WLAN-AP-RequestLocationInformation* is used to request WLAN AP measurements (UE-assisted).

```
-- ASN1START
OMA-LPPe-WLAN-AP-RequestLocationInformation ::= SEQUENCE {
    requestedMeasurements BIT STRING {
                                                           (1),
                                              apSN
                                                           (2),
                                              apDevType
                                              apPhyType
                                                           (3),
                                              apRSSI
                                              apChanFreq
                                                           (5),
                                              apRTD
                                                           (6),
                                              ueTP
                                                           (7),
                                                           (8),
                                              ueAG
                                              apRepLoc
                                                           (9).
                                              non-serving (10),
                                              historic
                                                           (11) } (SIZE(1..16)),
-- ASN1STOP
```

OMA-LPPe-WLAN-AP-RequestLocationInformation field descriptions

requestedMeasurements

This field specifies the WLAN AP measurements requested. This is represented by a bit string, with a one-value at the bit position means the particular measurement is requested; a zero-value means not requested. The following measurement requests can be included.

apSSID: SSID of the WLAN apSN: AP S/N received at the target apDevType: AP Device type apPhyType: AP PHY type

apRSSI: AP signal strength at the target apChanFreq: AP channel/frequency of Tx/Rx apRTD: Round Trip Delay between target and AP

ueTP: target transmit power ueAG: target antenna gain

apRepLoc: AP Location as reported by AP

non-serving: measurements for non-serving WLAN APs (in addition to a serving WLAN AP)

historic: historic WLAN AP measurements (in addition to current measurements)

6.5.8.7 WLAN AP Capability Information

OMA-LPPe-WLAN-AP-ProvideCapabilities

The IE *OMA-LPPe-WLAN-AP-ProvideCapabilites* is used by the target to provide its capabilities for WLAN AP positioning to the server.

```
-- ASN1START

OMA-LPPe-WLAN-AP-ProvideCapabilities ::= SEQUENCE {
```

```
wlan-ecid-MeasSupported BIT STRING {
                                                        (0),
                                            apSSTD
                                            apSN
                                                        (1),
                                            apDevType
                                                        (2),
                                            apPhyType
                                                        (3),
                                           apRSSI
                                                        (4),
                                            apChanFreq
                                                        (5),
                                           apRTD
                                                        (6),
                                                        (7),
                                           ueTP
                                                        (8),
                                           ueAG
                                            apRepLoc
                                                        (9),
                                           non-serving (10),
                                                               (SIZE(1..16)),
                                           historic
                                                        (11) }
    wlan-types-Supported
                               OMA-LPPe-WLAN-AP-Type-List
                                                               OPTIONAL,
   ap-Capability
                               OMA-LPPe-WLAN-AP-Capability
                                                               OPTIONAL,
                                                           (0),
    wlan-ap-ADSupported BIT STRING {aplist
                                     aplocation
                                                            (1),
                                    locationreliability
                                                            (2),
                                     transmit-power
                                                            (3),
                                    antenna-gain
                                                            (4),
                                    coveragearea
                                                            (5),
                                    non-serving
                                                            (6) } (SIZE(1..16)),
OMA-LPPe-WLAN-AP-Capability ::= SEQUENCE {
   apMACAddress OMA-LPPe-WLAN-AP-ID,
                           OMA-LPPe-WLAN-AP-Type-List,
   apTvpes
-- ASN1STOP
```

OMA-LPPe-WLAN-AP-ProvideCapabilities field descriptions

wlan-ecid-MeasSupported

This field specifies the E-CID measurements supported by the target device when accessing a WLAN AP. This is represented by a bit string, with a one-value at the bit position means the particular measurement is supported; a zero-value means not supported. A zero-value in all bit positions in the bit string means only the basic WLAN positioning method is supported by the target device which is reporting of the WLAN AP identity. The following bits are assigned for the indicated measurements.

```
apSSID: SSID of the WLAN
apSN: AP S/N received at the target
apDevType: AP Device type
apPhyType: AP PHY type
apRSSI: AP signal strength at the target
```

apChanFreq: AP channel/frequency of Tx/Rx apRTD: Round Trip Delay between target and AP

ueTP: target transmit power ueAG: target antenna gain

apRepLoc: AP Location as reported by AP

non-serving: measurements for a non-serving WLAN AP (in addition to a serving WLAN AP)

historic: historic WLAN AP measurements

wlan-types-Supported

This field provides the WLAN AP types supported by the target device when functioning as a WLAN station. This is represented by a bit string, with a one-value at the bit position means the particular WLAN type is supported; a zero-value means not supported. This field shall be provided if the supported WLAN AP types are available.

ap-Capability

This parameter if present indicates that the target can function as a WLAN AP (e.g. as a mobile broadband router). The parameter provides the MAC address of the target and the WLAN types supported when functioning as an AP.

OMA-LPPe-WLAN-AP-ProvideCapabilities field descriptions

wlan-ap-ADSupported

This field specifies the WLAN AP assistance data supported by the target device. This is represented by a bit string, with a one-value at the bit position means the particular assistance data is supported; a zero-value means not supported. A zero-value in all bit positions or absence of this field means no assistance data is supported. The following bits are assigned for the indicated assistance data.

aplist: mandatory WLAN AP data aplocation: location of each WLAN AP location reliability: reliability of WLAN AP location transmit-power: transmit power for each WLAN AP antenna-gain: antenna gain for each WLAN AP coveragearea: coverage area for each WLAN AP

non-serving: information for WLAN APs belonging to a different operator than the serving WLAN AP (or information for multiple WLAN AP data sets if the serving WLAN AP is not associated with a PLMN operator or if the target device is not served by a WLAN AP)

6.5.8.8 WLAN AP Capability Information Request

OMA-LPPe-WLAN-AP-RequestCapabilities

The IE *OMA-LPPe-WLAN-AP-RequestCapabilities* is used to request WLAN AP positioning capabilities information from the target.

```
-- ASN1START

OMA-LPPe-WLAN-AP-RequestCapabilities ::= SEQUENCE {
...
}

-- ASN1STOP
```

6.5.8.9 WLAN AP Error Element

OMA-LPPe-WLAN-AP-Error

The IE *OMA-LPPe-WLAN-AP-Error* is used by the location server or target device to provide error reasons for WLAN AP positioning to the target device or location server, respectively.

WLAN-AP-LocationServerErrorCauses

The IE WLAN-AP-LocationServerErrorCauses is used by the location server to provide error reasons for WLAN AP positioning to the target device.

```
-- ASN1START
OMA-LPPe-WLAN-AP-LocationServerErrorCauses ::= SEQUENCE {
                                        ENUMERATED
                                                   {undefined,
    cause
                                                    requestedADNotAvailable,
                                                    notAllrequestedADAvailable,
                                                    OPTIONAL,
    apMandatoryDataUnavailable
                                        NULT.
                                                   OPTIONAL,
    apLocationsUnavailable
                                        NULL
    apLocationReliabilityUnavailable
                                        NULL
                                                    OPTIONAL,
    apTransmitPowerUnavailable
                                        NULL
                                                   OPTIONAL,
    apAntennaGainUnavailable
                                                    OPTIONAL,
   apCoverageAreaUnavailable
                                        NULT.
                                                   OPTIONAL,
   nonservingADUnavailable
                                       NULL
                                                   OPTIONAL,
-- ASN1STOP
```

OMA-LPPe-WLAN-AP-LocationServerErrorCauses field descriptions

cause

This field provides a WLAN AP specific error cause for the server applicable to provision of assistance data. If the cause value is 'requestedADNotAvailable', none of the requested assistance data could be provided and no further information needs to be included. If the cause value is 'notAllRequestedADAvailable', the server was able to provide some but not all requested WLAN AP assistance data. In this case, the server should include any of the specific error indications as applicable. Note that inclusion of these fields is applicable when some of the associated information can be provided for some WLAN APs but not for all WLAN APs.

WLAN-AP-TargetDeviceErrorCauses

The IE WLAN-AP-TargetDeviceErrorCauses is used by the target device to provide error reasons for WLAN AP positioning to the location server.

```
-- ASN1START
OMA-LPPe-WLAN-AP-TargetDeviceErrorCauses ::= SEQUENCE {
                                             ENUMERATED {undefined,
                                                         requestedMeasurementsNotAvailable,
                                                         notAllrequestedMeasurementsPossible,
                                                         OPTIONAL,
                                             NULL
    apSSIDnotAvailable
                                             NULL
    apSNMeasurementNotPossible
                                                         OPTIONAL,
    apDevTypeNotAvailable
                                             NULL
                                                         OPTIONAL,
    apPhyTypeNotAvailable
                                             NULL
                                                         OPTIONAL,
    apRSSIMeasurementNotPossible
                                             NULL
                                                         OPTIONAL,
    apChanFreqNotAvailable
                                             NULL
                                                         OPTIONAL.
                                                         OPTIONAL,
    apRTDMeasurementNotPossible
                                             NULL
                                                         OPTIONAL,
    ueTPNotAvailable
                                             NULL
    ueAGNotAvailable
                                             NULL
                                                         OPTIONAL,
                                             NULL
    apRecLocNotAvailable
                                                         OPTIONAL,
    non-servingMeasurementsNotAvailable
                                             NULL
                                                         OPTIONAL,
    historicMeasurementsNotAvailable
                                             NULL
                                                         OPTIONAL,
-- ASN1STOP
```

OMA-LPPe-WLAN-AP-TargetDeviceErrorCauses field descriptions

OMA-LPPe-WLAN-AP-TargetDeviceErrorCauses field descriptions

cause

This field provides a WLAN AP specific error cause. If the cause value is 'requestedMeasurementsNotAvailable', none of the requested measurements could be provided and no further information needs to be included. If the cause value is 'notAllRequestedMeasurementsPossible', the target device was able to provide some but not all requested WLAN AP measurements. In this case, the target device should indicate those measurements that could not be obtained.

6.5.9 WiMax Enhanced Cell ID Positioning

This section defines support for WiMax ECID.

6.5.9.1 WiMax ECID Location Information

OMA-LPPe-ECID-WiMax-ProvideLocationInformation

The OMA-LPPe-ECID-WiMax-ProvideLocationInformation is used to provide ECID measurements (UE-assisted) for one or more WiMax access networks and at both current and historic times.

```
-- ASN1START
OMA-LPPe-ECID-WiMax-ProvideLocationInformation ::= SEQUENCE {
   OMA-LPPe-ECID-WiMax-LocationInformationList OPTIONAL,
                                          OMA-LPPe-ECID-WiMax-Error
                                                                                 OPTIONAL.
   ecid-wimax-Error
{\tt OMA-LPPe-ECID-WiMax-LocationInformationList} ::= {\tt SEQUENCE} \ \{
   ecid-wimax-LocationInformation
                                  OMA-LPPe-ECID-WiMax-LocationInformation,
   relativeTimeStamp
                                   INTEGER (0..65535) OPTIONAL,
   servingFlag
                                   BOOLEAN,
maxWiMaxECIDSize
                 INTEGER ::= 1264
-- ASN1STOP
```

OMA-LPPe-ECID-WiMax-ProvideLocationInformation field descriptions

ecid-wimax-CombinedLocationInformation

This parameter provides E-CID measurements for one or more WiMax networks at the current time and/or for historic times. This parameter supports part of the Location ID and Multiple Location IDs parameters in SUPL 2.0.

ecid-wimax-Error

This parameter provides error information when not all requested WiMax E-CID measurements can be reported. This parameter should be included when some but not all requested measurements are reported and shall be included when no requested measurements are reported.

relativeTimeStamp

This parameter shall be included for historic WiMax E-CID measurements and provides the time of the historic measurements relative to current time in units of 0.01 seconds. If absent, current time is implied which is equivalent to a relative TimeStamp of zero. Current time refers to the time when the target sends WiMax E-CID measurements to the server.

servingFlag

This parameter indicates whether a set of E-CID measurements were obtained for a serving WiMax access network (TRUE) or a non-serving WiMax access network (FALSE). A target device with multiple radio support may indicate more than one type of serving access network for the same time instant.

6.5.9.2 WiMax ECID Location Information Elements

· OMA-LPPe-ECID-WiMax-LocationInformation

The IE *OMA-LPPe-ECID-WiMax-LocationInformation* is used by the target device to provide E-CID measurements for a serving or non-serving WiMax network to the server.

```
-- ASN1START
OMA-LPPe-ECID-WiMax-LocationInformation ::= SEQUENCE {
   wimaxBsID OMA-LPPe-ECID-WiMax-WimaxBsID, wimaxRTD OMA-LPPe-ECID-WiMax-WimaxRTD
                                                       OPTIONAL.
    wimaxNMRList OMA-LPPe-ECID-WiMax-WimaxNMRList OPTIONAL,
OMA-LPPe-ECID-WiMax-WimaxBsID ::= SEQUENCE {
   bsID-MSB BIT STRING (SIZE(24))
                                               OPTIONAL,
   bsID-LSB
                   BIT STRING (SIZE(24)),
OMA-LPPe-ECID-WiMax-WimaxRTD ::= SEQUENCE {
           INTEGER (0..65535),
                   INTEGER (0..1023)
                                           OPTIONAL,
    rTDstd
OMA-LPPe-ECID-WiMax-WimaxNMRList ::= SEQUENCE (SIZE (1..maxWimaxBSMeas)) OF
                                                                           OMA-LPPe-ECID-WiMax-WimaxNMR
OMA-LPPe-ECID-WiMax-WimaxNMR ::= SEQUENCE {
   wimaxBsID OMA-LPPe-ECID-WiMax-WimaxBsID,
                   INTEGER (-32768..32767)
    relDelay
                                                       OPTIONAL,
    relDelaystd
                   INTEGER (0..1023)
                                                       OPTIONAL.
    rSSI
                  INTEGER (0..255)
                                                       OPTIONAL,
    rSSI
rSSIstd
                   INTEGER (0..63)
                                                       OPTIONAL,
   bSTxPower
                  INTEGER (0..255)
                                                       OPTIONAL,
                   INTEGER (0..255)
    CINR
    cINRstd
                                                       OPTIONAL.
                  INTEGER (0..63)
                                                       OPTIONAL,
   bSLocation
                  OMA-LPPe-WLAN-ReportedLocation
                                                       OPTIONAL,
maxWimaxBSMeas INTEGER ::= 32
-- ASN1STOP
```

OMA-LPPe-ECID-WiMax-LocationInformation field descriptions

wimaxBsID

This field provides the identifier for the primary WiMax base station for which measurements are being reported. The ID contains 48 bits. The least significant 24 bits (bsID-LSB) are provided and optionally the most significant 24 bits (bsID-MSB). If not provided, bsID-MSB is assumed to be identical to that for the current serving BS or camped on network value.

wimaxRTD

This field provides the Round Trip Delay (rTD) between the target device and the WiMax BS in units of 10 ns and with a range of 0 -65535. The field also optionally includes the Standard deviation of the Round Trip Delay measurement (rTDstd) in units of 10 ns and with a range of 0-1023.

OMA-LPPe-ECID-WiMax-LocationInformation field descriptions

wimaxNMRList

This field provides a network measurement report for up to 32 other neighbour WiMax base stations. For each neighbour base station, the following parameters can be included:

wimaxBsID: base station ID encoded as for wimaxBsID above. This parameter is mandatory.

relDelay: Relative Delay as measured by the target device between the neighboring BS and the primary BS in units of 10 ns. This measurement is not applicable for the primary BS. The range is -32768 to 32767. This parameter is optional.

relDelaystd: Standard deviation of the Relative delay in units of 10 ns, range 0-1023. This parameter is optional.

rSSI: received signal strength of the neighbour BS at the target device in dBm. This is expressed in steps of 0.25 dBm, starting from -103.75 dBm. Encoded range is 0 -255. This parameter is optional.

rSSIstd: standard deviation of BS signal strength received at the target device in dB. Range is 0-63.

bSTxPower: the equivalent isotropic transmit power of the neighbour BS in steps of 0.25 dBm and starting from -103.75 dBm. Encoded range is 0-255. This parameter is optional.

cINR: Carrier to Noise and Interference Ratio in dB of the neighbour BS as received at the target device. Range is 0-255. This parameter is optional.

cINRstd: standard deviation in dB of the BS Carrier to Noise and Interference Ratio as received at the target device. Range is 0-63.

bSLocation: Location of the neighbour BS as reported by the neighbour BS. This is optional and contains the following fields.

locationEncodingDescriptor: either LCI as in [RFC3825] or ASN.1 as in [X.694]

locationData: location value in the format defined in locationEncodingDescriptor and optional location accuracy in units of 0.1 meters.

6.5.9.3 WiMax ECID Location Information Request

OMA-LPPe-ECID-WiMax-RequestLocationInformation

The OMA-LPPe-ECID-WiMax-RequestLocationInformation is used to request WiMax ECID measurements (UE-assisted).

```
-- ASN1START
OMA-LPPe-ECID-WiMax-RequestLocationInformation ::= SEQUENCE
                                                                (0),
    requestedMeasurements
                           BIT STRING {
                                              rTD
                                               rTDstd
                                                                (1),
                                                                (2),
                                               nMR
                                               nMRrelDelav
                                                                (3),
                                               nMRrelDelaystd
                                                                (4),
                                               nMRrSSI
                                                                (5),
                                               nMRrSSIstd
                                               nMRbSTxPower
                                                                (7),
                                               nMRcTNR
                                                                (8),
                                               nMRcINRstd
                                                                (9).
                                               nMRbSLocation
                                                                (10),
                                               non-serving
                                                                (11),
                                               historic
                                                                (12) } (SIZE(1..16)),
-- ASN1STOP
```

OMA-LPPe-ECID-WiMax-RequestLocationInformation field descriptions

2011 Mobile Alliance Open Ltd. ΔΙΙ Rights Reserved.

OMA-LPPe-ECID-WiMax-RequestLocationInformation field descriptions

requestedMeasurements

This field specifies the WiMax E-CID measurements requested. This is represented by a bit string, with a one-value at the bit position means the particular measurement is requested; a zero-value means not requested. The following measurement requests can be included.

rTD; round trip delay to a primary (e.g. serving) BS

rTDstd: standard deviation of round trip delay

nMR: network measurement report for neighbouring BSs

nMRrelDelay: Relative Delay between the neighboring BS and the primary BS

nMRrelDelaystd: Standard deviation of the Relative delay

nMRrSSI: received signal strength of the neighbour BS

nMRrSSIstd: standard deviation of BS signal strength

nMRbSTxPower: transmit power of the neighbour BS

nMRcINR: Carrier to Noise and Interference Ratio of the neighbour BS

nMRcINRstd: standard deviation of the BS Carrier to Noise and Interference Ratio

bSLocation: Location of the neighbour BS as reported by the neighbour BS

non-serving: E-CID measurements for non-serving WiMax base stations (in addition to a serving base station)

historic: historic WiMax E-CID measurements (in addition to current measurements)

6.5.9.4 WiMax ECID Capability Information

OMA-LPPe-ECID-WiMax-ProvideCapabilities

The OMA-LPPe-ECID-WiMax-ProvideCapabilites is used by the target to provide its WiMax ECID capabilities to the server.

```
-- ASN1START
OMA-LPPe-ECID-WiMax-ProvideCapabilities ::= SEQUENCE {
    ecid-wimax-MeasSupported
                                 BIT STRING {
                                                                      (0),
                                                    rTDstd
                                                                      (1),
                                                                      (2),
                                                    nMRrelDelay
                                                                      (3),
                                                    nMRrelDelaystd
                                                                      (4),
                                                                      (5),
                                                    nMRrSST
                                                                      (6),
                                                    nMRrSSIstd
                                                    nMRbSTxPower
                                                                      (7),
                                                    nMRcINR
                                                                      (8),
                                                    {\tt nMRcINRstd}
                                                                      (9),
                                                    nMRbSLocation
                                                                      (10),
                                                    non-serving
                                                                      (11),
                                                    historic
                                                                      (12) } (SIZE(1..16)),
 - ASN1STOP
```

OMA-LPPe-ECID-WiMax-ProvideCapabilities field descriptions

OMA-LPPe-ECID-WiMax-ProvideCapabilities field descriptions

ecid-wimax- MeasSupported

This field specifies the E-CID measurements supported by the target device for WiMax. This is represented by a bit string, with a one-value at the bit position means the particular measurement is supported; a zero-value means not supported. A zero-value in all bit positions in the bit string means only the basic Cell ID positioning method is supported by the target device for WiMax. The following bits are assigned for the indicated measurements.

rTD; round trip delay to a primary (e.g. serving) BS

rTDstd: standard deviation of round trip delay

nMR: network measurement report for neighbouring BSs

nMRrelDelay: Relative Delay between the neighboring BS and the primary BS

nMRrelDelaystd: Standard deviation of the Relative delay

nMRrSSI: received signal strength of the neighbour BS

nMRrSSIstd: standard deviation of BS signal strength

nMRbSTxPower: transmit power of the neighbour BS

nMRcINR: Carrier to Noise and Interference Ratio of the neighbour BS

nMRcINRstd: standard deviation of the BS Carrier to Noise and Interference Ratio

nMRbSLocation: Location of the neighbour BS as reported by the neighbour BS

non-serving: E-CID measurements for non-serving WiMax base stations (in addition to a serving base station)

historic: historic WiMax E-CID measurements

6.5.9.5 WiMax ECID Capability Information Request

OMA-LPPe-ECID-WiMax-RequestCapabilities

The OMA-LPPe-ECID-WiMax-RequestCapabilities is used to request WiMax ECID capabilities information from the target.

```
-- ASN1START

OMA-LPPe-ECID-WiMax-RequestCapabilities ::= SEQUENCE {
...
}

-- ASN1STOP
```

6.5.9.6 WiMax ECID Error Element

OMA-LPPe-ECID-WiMax -Error

The IE *OMA-LPPe-ECID-WiMax-Error* is used by the location server or target device to provide WiMax E-CID error reasons to the target device or location server, respectively.

OMA-LPPe-ECID-WiMax-LocationServerErrorCauses

The IE *OMA-LPPe-ECID-WiMax-LocationServerErrorCauses* is used by the location server to provide WiMax E-CID error reasons to the target device.

OMA-LPPe-ECID-WiMax-TargetDeviceErrorCauses

The IE OMA-LPPe-ECID-WiMax-TargetDeviceErrorCauses is used by the target device to provide WiMax E-CID error reasons to the location server.

```
-- ASN1START
OMA-LPPe-ECID-WiMax-TargetDeviceErrorCauses ::= SEQUENCE {
                                               ENUMERATED {
                                                                undefined,
    cause
                                                                requestedMeasurementsNotAvailable,
                                                                notAllrequestedMeasurementsPossible,
    rTDMeasurementNotPossible
                                                           OPTIONAL.
                                               NUTIT
    rTDstdMeasurementNotPossible
                                               NUTIT
                                                           OPTIONAL,
    nMRMeasurementNotPossible
                                               NULL
                                                           OPTIONAL,
    nMRrelDelayMeasurementNotPossible
                                               NULL
                                                            OPTIONAL,
    {\tt nMRrelDelaystdMeasurementNotPossible}
                                                           OPTIONAL,
    nMRrSSIMeasurementNotPossible
                                               NULL
                                                           OPTIONAL,
    nMRrSSIstdMeasurementNotPossible
                                              NULL
                                                           OPTIONAL,
    nMRbSTxPowerMeasurementNotPossible
                                              NULL
                                                           OPTIONAL,
                                                           OPTIONAL,
    nMRcINRMeasurementNotPossible
                                               NULL
    {\tt nMRcINRstdMeasurementNotPossible}
                                               NULL
                                                           OPTIONAL,
    {\tt nMRbSLocationNotAvailable}
                                               NULL
                                                            OPTIONAL,
    {\tt non-serving Measurements Not Available}
                                               NULL
                                                           OPTIONAL,
    historicMeasurementsNotAvailable
                                               NULL
                                                           OPTIONAL,
-- ASN1STOP
```

OMA-LPPe-ECID-WiMax-TargetDeviceErrorCauses field descriptions

cause

This field provides a WiMax ECID specific error cause. If the cause value is 'requestedMeasurementsNotAvailable', none of the requested measurements could be provided and no further information needs to be included. If the cause value is 'notAllRequestedMeasurementsPossible', the target device was able to provide some but not all requested WiMax measurements. In this case, the target device should indicate the requested measurements that could not be provided.

6.5.10 Sensor Positioning

6.5.10.1 Sensor Assistance Data

OMA-LPPe-Sensor-ProvideAssistanceData

The OMA-LPPe-Sensor-ProvideAssistanceData is used to provide assistance for sensor-based methods.

```
-- ASN1START

OMA-LPPe-Sensor-ProvideAssistanceData ::= SEQUENCE {
...
}

-- ASN1STOP
```

6.5.10.2 Sensor Assistance Data Elements

Void.

6.5.10.3 Sensor Assistance Data Request

OMA-LPPe-Sensor-RequestAssistanceData

The OMA-LPPe-Sensor-RequestAssistanceData is used to request assistance for sensor-based methods.

```
-- ASN1START

OMA-LPPe-Sensor-RequestAssistanceData ::= SEQUENCE {
...
}

-- ASN1STOP
```

6.5.10.4 Sensor Assistance Data Request Elements

Void.

6.5.10.5 Sensor Location Information

OMA-LPPe-Sensor-ProvideLocationInformation

The OMA-LPPe-Sensor-ProvideLocationInformation is used to provide location information for sensor-based methods.

OMA-LPPe-Sensor-ProvideLocationInformation field descriptions

motionStateList

This field is used to provide one or more motion states to the server. The motion state may indicate e.g. that the target is stationary or that it is moving in a car.

sensorError

This field is used to provide error information on the sensor location information.

6.5.10.6 Sensor Location Information Elements

OMA-LPPe-Sensor-MotionStateList

The *OMA-LPPe-Sensor-MotionStateList* carries target motion state information. The list allows for reporting up to eight motion state elements. Each element contains one primary motion state (the one with the highest sustained velocity) and optionally multiple secondary motion states in order to be able to describe, say, that the person carrying the target is walking (secondary motion) in a train (primary motion). The confidence represents the confidence of <u>the primary motion state if no secondary motion state is included or</u> the combination of primary+secondary, in case the secondary motion state is included.

```
-- ASN1START
OMA-LPPe-Sensor-MotionStateList ::= SEQUENCE (SIZE(1..8)) OF OMA-LPPe-Sensor-MotionStateElement
OMA-LPPe-Sensor-MotionStateElement ::= SEQUENCE {
   primaryMotionState
                            ENUMERATED{
                                 unknown,
                                 stationary,
                                 pedestrian,
                                  running,
                                 cycling,
                                  car,
                                  train,
                                  aeroplane,
                                 boat,
                                  fidgeting,
    confidence
                             INTEGER (0..99),
    secondaryMotionState
                             BIT STRING {
                                  stationary
                                               (0).
                                 pedestrian
                                               (1),
                                  running
                                               (2),
                                  cycling
                                               (3),
                                  car
                                  train
                                               (5),
                                              (6),
                                  aeroplane
                                               (7),
                                 boat
                                              (8) } (SIZE(1..16)) OPTIONAL,
                                  fidgeting
   ASN1STOP
```

OMA-LPPe-Sensor-MotionStateList field descriptions

primaryMotionState

This field specifies the primary motion state, i.e. the one with the heighest sustained speed.

OMA-LPPe-Sensor-MotionStateList field descriptions

confidence

This field specifies the confidence that the target is in the indicated motion state (primary+secondary).

Confidence is encoded as a truncated percentage. An encoded value of 0 therefore represents a confidence C where 0% <= C < 1% percent. An encoded value of 1 represents a confidence C where 1% <= C < 2%, and so on. An encoded value of 99 represents a confidence C where 99% <= C < 100%.

secondaryMotionState

This field specifies one or more seconday motion states. Secondary motion states are indicated by the bit string, in which each bit position indicates a distinct secondary motion. The presence of two or more secondary motion states indicates that all occur simultaneously – e.g. fidgeting while stationary on a train.

Note: a secondary motion state which is set to false implies that the target is asserting that the motion state is not in effect.

6.5.10.7 Sensor Location Information Request

OMA-LPPe-Sensor-RequestLocationInformation

The OMA-LPPe-Sensor-RequestLocationInformation is used to request location information for sensor-based methods.

Conditional presence	Explanation
MotionStateReq	The field is mandatory present if the server requests for primary motion state measurements;
	otherwise it is not present.

OMA-LPPe-Sensor-RequestLocationInformation field descriptions

motionStateReq

This field is used to request the motion state of the target. The motion state may indicate e.g. that the target is stationary or that it is moving in a car.

6.5.10.8 Sensor Location Information Request Elements

OMA-LPPe-Sensor-MotionStateRequest

The OMA-LPPe-Sensor-MotionStateRequest is used to request motion state information.

OMA-LPPe-Sensor-MotionStateRequest field descriptions

OMA-LPPe-Sensor-MotionStateRequest field descriptions

secondaryMotionStateRequest

This field is used to request the secondary motion state of the target.

6.5.10.9 **Sensor Capability Information**

OMA-LPPe-Sensor-ProvideCapabilities

The OMA-LPPe-Sensor-ProvideCapabilities is used to provide capabilities for sensor-based methods.

```
-- ASN1START
OMA-LPPe-Sensor-ProvideCapabilities ::= SEQUENCE {
                                                         OPTIONAL, --Cond MotionStateSupport
OPTIONAL, --Cond SecondarySupport
                                                NULL
    motionStateSupport
    secondarySupport
                                                NULL
-- ASN1STOP
```

Conditional presence	Explanation		
MotionStateSupport	The field is mandatory present if the target supports motion state measurements; otherwise		
	is not present.		
SecondarySupport	The field is mandatory present if the target supports secondary motion state measurements;		
	otherwise it is not present.		

6.5.10.10 **Sensor Capability Information Elements**

Void.

Sensor Capability Information Request 6.5.10.11

OMA-LPPe-Sensor-RequestCapabilities

The OMA-LPPe-Sensor-RequestCapabilities is used to provide capabilities for sensor-based methods.

```
-- ASN1START
OMA-LPPe-Sensor-RequestCapabilities ::= SEQUENCE {
-- ASN1STOP
```

6.5.10.12 **Sensor Error Elements**

OMA-LPPe-Sensor-Error

The OMA-LPPe-Sensor-Error is used to provide Sensor Error Reasons to the server.

-- ASN1START

2011 Mobile Alliance Open Ltd. Rights Reserved.

OMA-LPPe-Sensor-Error field descriptions

targetError

This field is used to provide target error information to the server.

motionStateError

This field is used to provide error information on the motion state measurement to the server.

6.5.10.13 Common Sensor Information Elements

Void.

6.5.11 Short Range Node Positioning

This section defines support for positioning using measurements related to a Short Range Nodes (SRNs).

6.5.11.1 Short Range Node Assistance Data

OMA-LPPe-SRN-ProvideAssistanceData

The *OMA-LPPe-SRN-ProvideAssistanceData* is used to provide assistance data for SRN (Short Range Node) UE-based and UE-assisted positioning.

Conditional presence	Explanation			
AntennaPattReq	The field is mandatory present if the target device requests for antenna pattern information,			
	otherwise the field is not present.			

OMA-LPPe-SRN-ProvideAssistanceData field descriptions

srnGroupList

This field is used to provide information on the relative locations and optionally orientations of the SRNs. This choice shall be included, if the target device requests for SRN group information and this information is available at the server.

srnGroupUpdateResponse

This field is used to provide response to the target's SRN group information update request. This choice shall be included if the target device requests for SRN group information update and this information is available at the server.

antennaResponse

This field is used to provide the spatial response for a certain SRN antenna type.

srnError

This field is used to provide SRN error causes related to the assistance data requests.

6.5.11.2 Short Range Node Assistance Data Elements

OMA-LPPe-SRN-SRNgroupList

The IE *OMA-LPPe-SRN-SRNgroupList* is used to provide assistance data for one or more groups of positioning SRNs in the local area. For example, one SRN group might consist of all the SRNs located in one floor of a building. Up to 64 groups can be provided in the same IE.

```
-- ASN1START
OMA-LPPe-SRN-SRNgroupList ::= SEQUENCE {
   incompleteFlag
                           BOOLEAN,
   defaultReferencePoint OMA-LPPe-ReferencePoint
                                                                   OPTIONAL, -- Cond IfNoRefPoint
   groupList
                           SEQUENCE (SIZE (1..64)) OF OMA-LPPe-SRN-SRNgroup,
OMA-LPPe-SRN-SRNgroup ::= SEQUENCE {
   {\tt srnGroupID}
                                   OMA-LPPe-SRN-SRNgroupUniqueID
                                                                                       OPTIONAL,
   defaultSRNtype
                                   OMA-LPPe-SRN-SRNtype
                                                                                       OPTIONAL,
   referencePoint
                                   OMA-LPPe-ReferencePoint
                                                                                       OPTIONAL,
   globalOrientation
                                                                                       OPTIONAL,
   srnsInGroupList
                                   SEQUENCE (SIZE (1..1024)) OF OMA-LPPe-SRN-SRNinfo,
OMA-LPPe-SRN-SRNinfo ::= SEQUENCE {
             OMA-LPPe-SRN-SRNid,
   srnID
   srnType
                           OMA-LPPe-SRN-SRNtype
                                                               OPTIONAL,
                                                                           --Cond NotDefaultType
   relativePosition
                          OMA-LPPe-RelativeLocation,
                          OMA-LPPe-Orientation
                                                               OPTIONAL.
   orientation
-- ASN1STOP
```

[OMA-Template-Spec-20100101-I]

Conditional presence	Explanation			
NotDefaultType	The field is mandatory present, if the SRN is of different type than the defaultSRNtype			
	otherwise the field is not present.			
<i>IfNoRefPoint</i>	The field is mandatory present, if any of the groups is missing a reference point. Otherwis			
	is not present.			

OMA-LPPe-SRN-SRNgroupList field descriptions

incompleteFlag

This field specifes, if the server was able to provide all the groups to the target the server would have wanted to (TRUE) or not (FALSE). For example, it might happen that when the target requests for groups near to a geographic position, there are more groups nearby than can be carried in a single message if AD segmentation is not supported.

defaultReferencePoint

This field specifies the default reference location for the location of all SRNs in the groupList IE, if the groupList IE does not contain any reference point. If this field is absent, the default reference location is provided by the default reference point in LPPe common IEs.

groupList

This field specifies the assistance data for one or more SRN goups.

srnGroupID

This field identifies the SRN group.

defaultSRNType

This field, if present, specifies the type of all SRNs in srnsInGroupList IE.

referencePoint

This field, if present, specifies the reference point for this SRN group. If this field is absent, the defaultReferencePoint IE in OMA-LPPe-SRN-SRNgroupList defines the reference point.

This field, if present, indicates that the orientation given in the field orientation (in OMA-LPPe-SRN-SRNInfo) is with respect to the global coordinate system (see Appendix C.9.2). Otherwise, if this field is absent, the orientation information in OMA-LPPe-SRN-SRNinfo (if any) can only be used to deduce the relative orientation information of the SRNs.

This field is used to provide the relative positions and optionally orientations of the SRNs in the group.

srnID

This field identifies the SRN.

srn Type

This field specifies the type of the SRNs.

relativePosition

This field specifies the relative position of the SRN relative to the reference point.

This field, if present, specifies the orientations of the SRN.

In case the *orientation* field is missing in all the records of the *srnsInGroupList* sequence, the orientation is assumed to be the same for all the SRNs, or no orienation information is provided.

In case globalOrientation is included and only the first item in the srnsInGroupList sequence includes the orientation, all the SRNs are assumed to have the same global orientation.

OMA-LPPe-SRN-SRNgroupUpdateResponse

The IE OMA-LPPe-SRN-SRNgroupUpdateResponse is used only as a response to the SRN group data update request.

```
-- ASN1START
OMA-LPPe-SRN-SRNgroupUpdateResponse ::= SEQUENCE (SIZE (1..8)) OF
                                                        OMA-LPPe-SRN-SRNgroupUpdateResponseElement
OMA-LPPe-SRN-SRNgroupUpdateResponseElement ::= SEQUENCE {
                        OMA-LPPe-SRN-SRNgroupUniqueID
                                                                                 OPTIONAL,
```

Alliance Open Mobile I td Rights Reserved. Used with the permission of the Open Mobile Alliance Ltd. under the terms as stated in this document.

Conditional presence	Explanation			
InvalidAndNewDataAvailabl	The field is mandatory present if the target data is out-of-date and the server provides			
e	updated data, otherwise the field is not present.			

OMA-LPPe-SRN-SRNgroupUpdateResponse field descriptions

srnGroupID

This field specifies the group ID of which validity data is being provided. The group ID shall match with that in the request.

targetDataValidity

This field indicates if the target data is valid (value 0) or that the data is out-of-date and new data will be provided (value 1). Value 2 indicates that data is invalid but no new data will be provided – this may be due to the server not having the new data or because in the request the target indicated that the target only wishes to receive an inidication that the data is invalid (provideIndicationOnly-field in the IE OMA-LPPe-SRN-SRNGroupUpdateRequest).

updatedSRNgroup

This field provides the latest SRN group information in the case the target's current SRN group information is not valid and the server can provide up-to-date information. The updated group information overrides the previous group data. This may include replacing the previous *srnGroupID* parameter in the *OMA-LPPe-SRN-SRNgroup* with a new parameter (i.e. new group ID).

OMA-LPPe-SRN-AntennaPattern

The IE *OMA-LPPe-SRN-AntennaPattern* is used for providing the target with the complex-valued antenna response. The coordinate system definition is SRN-specific.

```
-- ASN1START
OMA-LPPe-SRN-AntennaPattern ::= SEQUENCE (SIZE (1..8)) OF OMA-LPPe-SRN-AntennaPatternElement
OMA-LPPe-SRN-AntennaPatternElement::= SEQUENCE {
                        SEQUENCE {
    identification
                                     vendorOrOperator
                                                             OMA-LPPe-VendorOrOperatorID,
                                     antennaPatternID
                                                             INTEGER (0..65535),
                                     . . .
                                 },
                        CHOICE {
    antennaData
                                                         OMA-LPPe-SRN-AntennaPatternForChannels,
                                     antennaPattern
                                     antennaContainer
                                                         OCTET STRING,
OMA-LPPe-SRN-AntennaPatternForChannels ::= SEQUENCE {
    evenGrid
                        SEQUENCE {
                                     inAzimuth
                                                    INTEGER (1..200),
                                     inElevation
                                                     INTEGER (1..150)
                                 } OPTIONAL, --Cond EvenGrid
   patternList
                        SEQUENCE (SIZE (1..maxChannels)) OF OMA-LPPe-SRN-ChannelResponse,
```

2011 Open Mobile Alliance Ltd. All Rights Reserved.
Used with the permission of the Open Mobile Alliance Ltd. under the terms as stated in this document.

Conditional presence	Explanation			
EvenGrid	The field is mandatory present if the antenna response grid spacing is even, otherwise the field			
	is not present.			
NotEven	The field is mandatory present if the antenna response grid spacing is not even, otherwise the			
	field is not present.			

OMA-LPPe-SRN-AntennaResponse field descriptions

identification

This field specifies for which SRN or group of SRNs the antenna pattern is given. It specifies the vendor specific unique antenna response ID. If the *OMA-LPPe-SRN-AntennaResponse* is provided as a response to a request, the identification shall match with the identification in the request.

antennaData

This field specifies the antenna data for the given identification IE.

evenGrid

This field defines the antenna response grid in the case that an evenly-spaced grid is used for providind the spatial response.

inAzimuth

This field defines the grid resolution in azimuth in case the antenna response is given in an evenly-spaced grid. Scale factor 0.1 degrees.

inElevation

This field defines the grid resolution in elevation in case the antenna response is given in an evenly-spaced grid. Scale factor is 0.1 degrees.

patternList

This field specifies the spatial antenna response.

channelNumber

This field indicates the channel for which the response is given.

responseInElevation

This field specifies the response at a given elevation angle.

OMA-LPPe-SRN-AntennaResponse field descriptions

elevation

In the case of a non-even grid, this field defines the elevation angle of the antenna response. Scale factor 0.1 degrees.

In case the field is not present, the first item in the *responseInElevation* sequence corresponds to the elevation angle zero with respect to the SRN axis. The second item corresponds to zero plus the elevation resolution defined in *inElevation* in *evenGrid*.

responseInAzimuth

This field specifies the response at a given azimuth.

azimuth

In the case of a non-even grid, this field defines the azimuth angle of the antenna response. Scale factor 0.1 degrees.

In case the field is not present, the first item in the *responseInAzimuth* sequence corresponds to the azimuth angle zero with respect to the SRN axis. The second item corresponds to zero plus the azimuth resolution defined in *inAzimuth* in *evenGrid*.

response

This field defines the complex-valued antenna response at the defined azimuth and elevation angles.

amplitude

This field specifies the gain in the linear scale. Normalized so that the highest amplitude is 1000 over all the channels and spatial directions.

phase

This field specifies the phase. The phase is normalized so that phase zero occurs coincides with the amplitude response of 1000 - all the other phase response values over all the channels and spatial directions are relative to this reference value. Scale factor 0.1 degrees.

6.5.11.3 Short Range Node Assistance Data Request

OMA-LPPe-SRN-RequestAssistanceData

The IE OMA-LPPe-SRN-RequestAssistanceData is used to request assistance for SRN-based positioning.

6.5.11.4 Short Range Node Assistance Data Request Elements

OMA-LPPe-SRN-SRNgroupRequest

The *OMA-LPPe-SRN-SRNgroupRequest* is used to request the relative positions and optionally orientations of the SRNs in the local SRN group. For the assistance data request purposes the target may (a) provide its approximate location to the server in either the *OMA-LPPe-CommonIEsRequestAssistanceData* parameter or in a separatethe Provide Location Information –message or (b) provide a list of observed SRN IDs in a Provide Location Information message. In case both the

location and the observed SRN IDs are provided, the server shall primarily consider the SRN IDs. Note that it is recommended to provide the server information on the target SRN capabilities prior to the SRN assistance data request especially, if SRN assistance data is requested based on target position information.

```
-- ASN1START
OMA-LPPe-SRN-SRNgroupRequest ::= SEQUENCE {
    doNotProvideList OMA-LPPe-SRN-SRNProvideList
                                                                           OPTIONAL,
    doProvideList
                           OMA-LPPe-SRN-SRNProvideList
                                                                           OPTIONAL,
OMA-LPPe-SRN-SRNProvideList ::= SEQUENCE {
    groupList SEQUENCE (SIZE (1..256)) OF OMA-LPPe-SRN-SRNgroupUniqueID categoryList SEQUENCE (SIZE (1..16)) OF OMA-LPPe-SRN-Category
                                                                                                  OPTIONAL,
    categoryList
                                                                                                  OPTIONAL,
-- ASN1STOP
```

OMA-LPPe-SRN-SRNgroupRequest field descriptions

doNotProvideList

This field specifies the list of SRN group IDs and/or SRN categories for which the target does not wish to receive assistance data. If this field and the doProvideList IE are both absent, the request is applicable to all groups available at the target location.

doProvideList

This field specifies the list of SRN group IDs and/or SRN categories for which the target requests assistance data. If this field and the doNotProvideList IE are both absent, the request is applicable to all groups available at the target location.

OMA-LPPe-SRN-SRNgroupUpdateRequest

The IE OMA-LPPe-SRN-SRNgroupUpdateRequest is used for checking if the target's current SRN group information is valid.

```
-- ASN1START
OMA-LPPe-SRN-SRNgroupUpdateRequest ::= SEQUENCE (SIZE (1..64)) OF
                                                   OMA-LPPe-SRN-SRNgroupUpdateRequestElement
OMA-LPPe-SRN-SRNgroupUpdateRequestElement ::= SEQUENCE {
   srnGroupID
                          OMA-LPPe-SRN-SRNgroupUniqueID,
   provideIndicationOnly NULL OPTIONAL,
   inTheGroup
                           SEQUENCE (SIZE (1..1024)) OF OMA-LPPe-SRN-SRNid
                                                                               OPTIONAL,
-- ASN1STOP
```

OMA-LPPe-SRN-SRNgroupUpdateRequest field descriptions

srnGroupID

This field specifies the SRN group of interest.

provideIndicationOnly

This field indicates, if included, that in case the target has out-of-date data, the target only wishes to receive an indication that the current target data is out-of-date, not updated data.

This field specifies a subset of the SRN IDs within the group. The field can be used in the server end to check that the group ID definitions in the target and server match.

2011 Alliance Open Mobile Ltd. ΔΙΙ Rights Reserved.

OMA-LPPe-SRN-AntennaPatternRequest

The OMA-LPPe-SRN-AntennaPatternRequest is used to request the complex-valued antenna response information.

```
-- ASN1START
OMA-LPPe-SRN-AntennaPatternRequest ::= SEQUENCE (SIZE (1..8)) OF
                                            OMA-LPPe-SRN-AntennaPatternRequestElement
OMA-LPPe-SRN-AntennaPatternRequestElement ::= SEQUENCE {
   antennaPatternID SEQUENCE {
                              vendorOrOperator
                                                   OMA-LPPe-VendorOrOperatorID,
                           },
-- ASN1STOP
```

OMA-LPPe-SRN-AntennaPatternRequest field descriptions

antennaPatternID

This field specifies the ID of the antenna pattern requested.

6.5.11.5 **Short Range Node Location Information**

OMA-LPPe-SRN-ProvideLocationInformation

The OMA-LPPe-SRN-ProvideLocationInformation is used to provide positioning SRN measurements. Measurements can be provided for up to 64 SRNs.

```
-- ASN1START
OMA-LPPe-SRN-ProvideLocationInformation ::= SEOUENCE {
   srnMeasurementList SEQUENCE (SIZE (1..64)) OF OMA-LPPe-SRN-MeasurementElement OPTIONAL,
   srnError
                           OMA-LPPe-SRN-Error
                                                                                       OPTIONAL,
-- ASN1STOP
```

OMA-LPPe-SRN-ProvideLocationInformation field descriptions

srnMeasurementList

This field provides the SRN measurements at the current time and/or for historic times.

This field provides the SRN measurement error information when not all requested SRN measurements can be reported. This field should be included when some but not all requested measurements are reported and shall be included when no requested measurements are reported.

6.5.11.6 **Short Range Node Location Information Elements**

OMA-LPPe-SRN-MeasurementElement

The OMA-LPPe-SRN-MeasurementElement is used to provide the server with the SRN measurements made by the target.

Open Mobile Alliance Ltd. Rights Reserved. Used with the permission of the Open Mobile Alliance Ltd. under the terms as stated in this document.

Target may provide up to 64 sets of data per SRN. The target may decide the number of sets, for example, based on the movement information.

```
-- ASN1START
OMA-LPPe-SRN-MeasurementElement ::= SEQUENCE {
     srnID OMA-LPPe-SRN-SRNid,
srnCategory OMA-LPPe-SRN-Category OPTIONAL, --Cond IfKnown
srnGroupID OMA-LPPe-SRN-SRNgroupUniqueID OPTIONAL, --Cond IfKnown
measurementList SEQUENCE (SIZE (1..64)) OF OMA-LPPe-SRN-srnMeasurementElement
                                                                                                                             OPTIONAL,
OMA-LPPe-SRN-srnMeasurementElement ::= SEQUENCE {
     relativeTimeStamp INTEGER(0..1000)
                                                                    OPTIONAL,
                                                                                      --Cond IfNotFirst
                                  INTEGER (-128..127)
     rssi
                                                                    OPTIONAL,
                                  OMA-LPPe-WLAN-RTD
                                                                    OPTIONAL,
     rtd
-- ASN1STOP
```

Conditional presence	Explanation			
IfKnown	The field is mandatory present if the target has the information; otherwise the field is not			
	present.			
<i>IfNotFirst</i>	The field is mandatory present if the measurement is not the first of the sequence; otherwise			
	the field is not present.			

the field is not present.
OMA-LPPe-SRN-MeasurementElement field descriptions

srnID

This field identfies the SRN.

srnCategory

This field specifies the category of the SRN being measured.

srnGroupID

This field specifies the group of the SRN being measured.

measurementList

This field includes up to 64 measurement sets.

relative TimeStamp

This parameter shall be included for historic SRN measurements and provides the time of the historic measurements relative to current time in units of 0.01 seconds. If absent, current time is implied which is equivalent to a relativeTimeStamp of zero.

rssi

This field provides the Received Signal Strength Indicator. The interpretation and the scale are SRN-type specific.

This field provides the measured round trip delay between the target and SRN, and optionally the accuracy expressed as the standard deviation of the delay.

6.5.11.7 **Short Range Node Location Information Request**

OMA-LPPe-SRN-RequestLocationInformation

The OMA-LPPe-SRN-RequestLocationInformation is used to request SRN measurements.

```
-- ASN1START
```

2011 Open Mobile **Alliance** ΔΙΙ Ltd. Rights Reserved.

OMA-LPPe-SRN-RequestLocationInformation field descriptions

requestInfo

This field specifies the requested measurement information, e.g., allowed SRN categories.

category

This field specifies the SRN category.

multipleMeasurements

This field specifies if the target is forbidded, allowed, or requested to provide multiple measurement sets per SRN.

allowedMeasurements

This field specifies the allowed SRN measurements.

historicMeasurementsRequested

This field indicates, if the target should return historic SRN measurements.

6.5.11.8 Short Range Node Location Information Request Elements

Void.

6.5.11.9 Short Range Node Capability Information

OMA-LPPe-SRN-ProvideCapabilities

The *OMA-LPPe-SRN-ProvideCapabilities* is used by the target to provide its LPPe SRN positioning capabilities to the server. Inclusion of an empty *OMA-LPPe-SRN-ProvideCapabilities* indicates the target does not support SRN positioning for either target assisted or target based mode.

2011 Open Mobile Alliance Ltd. All Rights Reserved.
Used with the permission of the Open Mobile Alliance Ltd. under the terms as stated in this document.

-- ASN1STOP

OMA-LPPe-SRN-ProvideCapabilitiesElement field descriptions

capabilitiesPerSRNCategory

This field specifies the target capabilities for each supported SRN category.

srnCategor_v

This field specifies the supported SRN category. When capabilities are provided for two SRN categories A and B where B is a subset of A (e.g. A defines SRN technology only and B defines the same SRN technology and a vendor ID), the capabilities for B prevail over those for A in the case of B.

supportedMeasurements

This field specifies the SRN measurements the target can provide. The field shall be included in case target-assisted mode is supported for the SRN category.

supportedAssistanceData

This field specifies the SRN assistance data types supported by the target device for target based mode. This is represented by a bit string, with a one value at the bit position means the particular assistance data type is supported; a zero value means not supported.

historicMeasurementsSupported

This field, if included, indicates support for reporting historic measurements.

6.5.11.10 Short Range Node Capability Information Elements

Void.

6.5.11.11 Short Range Node Capability Information Request

OMA-LPPe-SRN-RequestCapabilities

The IE OMA-LPPe-SRN-RequestCapabilities is used to request LPPe SRN capabilities information from the target.

```
-- ASN1START

OMA-LPPe-SRN-RequestCapabilities ::= SEQUENCE {
    capabilitiesRequestedFor SEQUENCE (SIZE (1..16)) OF OMA-LPPe-SRN-Category OPTIONAL,
    ...
}

-- ASN1STOP
```

OMA-LPPe-SRN-RequestCapabilitiesElement field descriptions

capabilitiesRequestedFor

This field specifies the SRN categories for which the target capabilities are requested. If this field is absent, the capabilities for all SRN categories supported by the target are requested.

6.5.11.12 Short Range Node Error Elements

– OMA-LPPe-SRN-Error

The IE *OMA-LPPe-SRN-Error* is used by the target or server to provide SRN Error Reasons.

```
-- ASN1START
```

```
OMA-LPPe-SRN-Error ::= CHOICE {
    srnLocationServerErrorCauses
                                    OMA-LPPe-SRN-LocationServerErrorCauses.
    srnTargetDeviceErrorCauses
                                    OMA-LPPe-SRN-TargetDeviceErrorCauses,
-- ASN1STOP
```

OMA-LPPe-SRN-Error field descriptions srnLocationServerErrorCause This field specifies the server error cause. srnLocationTargetDeviceErrorCauses This field specifies the target error cause.

OMA-LPPe-SRN-LocationServerErrorCauses

The IE OMA-LPPe-SRN-LocationServerErrorCauses is used by the server to provide SRN Error Reasons to the target in the IE OMA-LPPe-SRN-ProvideAssistanceData.

```
-- ASN1START
OMA-LPPe-SRN-LocationServerErrorCauses ::= SEQUENCE {
                       ENUMERATED {
   groupErrors
                                          undefined,
                                          \verb|someGroupOrCategoryOrSRNidUnknownOrUnsupported|,
                                          \verb|allGroupAndCategoryOrSRNidUnknownOrUnsupported|,
                                          noSRNgroupsNearby,
                                                                                                  OPTIONAL,
                                          undefined,
    groupUpdateErrors
                         ENUMERATED {
                                          allSRNgroupIDsUnknown,
                                          allSRNgroupIDsknownButSomeSRNgroupVersionsUnknown,
                                          \verb|allSRNgroupIDsknownAndAllSRNgroupVersionsUnknown|,
                                          someSRNgroupIDsUnknown,
                                          \verb|someSRNgroupVersionsUnknownAndAllSRNGroupVersionsUnknown|, \\
                                          someSRNgroupIDsAndSomeSRNgroupVersionsUnknown,
                                          inTheGroupInformationDoesNotMatchWithGroupID,
                                                                                                  OPTIONAL,
                         ENUMERATED {
                                          undefined,
    srnAntennaErrors
                                          someAntennaPatternIDsUnknown,
                                          allAntennaPatternIDsUnknown,
                                                                                                  OPTIONAL,
-- ASN1STOP
```

OMA-LPPe-SRN- LocationServerErrorCauses field descriptions groupErrors This field specifies the server error causes related to the SRN group request. group UpdateErrors This field specifies the server error causes related to the SRN group update request. srnAntennaErrors This field specifies the server error causes related to the SRN antenna pattern assistance.

OMA-LPPe-SRN-TargetDeviceErrorCauses

The IE OMA-LPPe-SRN-TargetDeviceErrorCauses is used by the target to provide SRN Error Reasons to the server in the IE *OMA-LPPe-SRN-ProvideLocationInformation*.

2011 Open Mobile Alliance ΔΙΙ Ltd. Rights Reserved.

```
-- ASN1START
OMA-LPPe-SRN-TargetDeviceErrorCauses ::= SEQUENCE {
    srnErrorsPerCategory
                                 SEQUENCE (SIZE (1..16)) OF OMA-LPPe-SRN-TargetDeviceError,
OMA-LPPe-SRN-TargetDeviceError ::= SEOUENCE {
   category OMA-LPPe-SRN-Category, srnErrors ENUMERATED( undefined,
                                  requestedMeasurementsNotAvailable,
                                 notAllrequestedMeasurementsPossible,
                                 categoryNotSupported,
                                          NULL
    rssiNotAvailable
                                                  OPTIONAL,
                                                  OPTIONAL,
    rtdNotAvailable
                                          NULL
    multipleSetsNotAvailable
                                          NULL
                                                  OPTIONAL,
    historicMeasurementsNotAvailable
                                         NULL
                                                  OPTIONAL,
-- ASN1STOP
```

OMA-LPPe-SRN-LocationServerErrorCauses field descriptions

srnErrors

This field specifies the target error cause. If the *srnErrors* value is 'requestedMeasurementsNotAvailable', none of the requested measurements could be provided and no further information needs to be included. If the *srnErrors* value is 'notAllrequestedMeasurementsPossible', the target device was able to provide some but not all requested SRN measurements. In this case, the target device should indicate those measurements that could not be obtained.

6.5.11.13 Short Range Node Common Elements

Specifies SRN common elements.

OMA-LPPe-SRN-SRNgroupUniqueID

The IE *OMA-LPPe-SRN-SRNgroupUniqueID* provides a unique ID for a SRN group.

OMA-LPPe-SRN-SRNgroupUniqueID field descriptions

providerID

This field identifies the vendor or operator or other service provider for the SRN group.

providerAssignedID

This field provides a unique ID relative to the particular provider.

srnDataVersion

This field identifies the version of the SRN group data. The change in the version indicates the change in the group (removed SRNs, added SRNs, moved SRNs, modified SRNs).

OMA-LPPe-SRN-SRNtype

The IE *OMA-LPPe-SRN-SRNtype* provides information about a particular SRN category and can be considered to be a specific instance of an SRN category.

```
-- ASN1START
OMA-LPPe-SRN-SRNtype ::= SEQUENCE {
                            OMA-LPPe-SRN-Category,
    srnCategory
                            INTEGER (-300..500)
                                                                                OPTIONAL,
    srnERP
    srnAntennaInfo
                            SEQUENCE {
                                    antennaPatternID
                                                            INTEGER (0..65535),
                                    switchingPatternID
                                                           INTEGER (0..65535)
                                                                                            OPTIONAL,
                                                                                OPTIONAL.
                                    }
 - ASN1STOP
```

OMA-LPPe-SRN-SRNtype field descriptions

srnCategory

This field identifies the SRN category.

srnERP

This field specifies the effective radiated power.

Scale factor 0.1 dB ref 1 mW.

srnAntennaInfo

This field provides information about the SRN antenna type.

antennaPatternID

This field provides a unique ID relative to the *srnVendorInformation* for the antenna pattern.

switchingPatternID

This field provides a unique ID relative to the srnVendorInformation for the antenna switching pattern.

OMA-LPPe-SRN-Category

The IE *OMA-LPPe-SRN-Category* identifies a particular SRN technology and where relevant an associated vendor. Vendors associated information can be used to further qualify the SRN technology type (e.g. in the case of "other") or indicate a specific SRN technology type supported in SRNs supplied by a particular vendor.

Conditional presence	Explanation			
other	The field is mandatory present if <i>srnTechnologyType</i> IE is set to value 'other'. Otherwise it			
	may optionally be present.			

OMA-LPPe-OMA-LPPe-SRN-SRNtype field descriptions		
srnTechnologyType		
This field identifies the SRN RF technology.		
srnVendorInformation		
This field provides information about an associated SRN vendor.		

OMA-LPPe-SRN-SRNid

The IE *OMA-LPPe-SRN-SRNid* provides an identidity for a particular SRN.

```
-- ASN1START
OMA-LPPe-SRN-SRNid ::= SEQUENCE {
    srn-id
               CHOICE {
                                        BIT STRING(SIZE(48)),
                            nfc
                                        SEQUENCE {
                                                                        BIT STRING(SIZE(8)),
                                                manufacturer
                                                uniqueNumber
                                                                        BIT STRING(SIZE(48)),
                            mobileCode SEQUENCE {
                                                registryID
                                                                       BIT STRING(SIZE(12)),
                                                                        OCTET STRING(SIZE(1..16)),
                                                remainingPart
                                                                      OCTET STRING(SIZE(1..18)),
                                                resolutionIdentifier
                            other
                                        OCTET STRING.
                        },
-- ASN1STOP
```

Comparison of the SRN for OMA Mobile Codes as defined in [OMA-MC]. ## OMA-LPPe-SRN-SRNid field descriptions ### SRN ID for a particular SRN. ### This field defines the SRN ID for a particular SRN. ### This field defines the MAC address of the SRN for BT and BT LE as per [IEEE 802.15.1] ### IEEE 802.15.1] ### IEEE 802.15.1] ### This field defines the Manufacturer and Unique Number of the SRN for NFC as per [NFC1] and [NFC2]. #### ### ### This field defines the Mobile Code Identifier (ICI) of the SRN for OMA Mobile Codes as defined in [OMA-MC]. #### Other This field defines a vendor or operator specific SRN ID. The meaning of this field may be inferred from the SRN group ID

OMA-LPPe-SRN-Technologies

The IE OMA-LPPe-SRN-Technologies defines a particular SRN technology type.

(OMA-LPPe-SRN-SRNgroupUniqueID) and/or the SRN category (OMA-LPPe-SRN-Category).

2011 Open Mobile Alliance Ltd. All Rights Reserved.
Used with the permission of the Open Mobile Alliance Ltd. under the terms as stated in this document.

[OMA-Template-Spec-20100101-I]

OMA-LPPe-SRN-Technologies field descriptions

srnTechnologies

This field spefies the particular SRN technology:

bt: specifies the SRN technology is Bluetooth [IEEE 802.15.1];

btle: specifies the SRN technology is Bluetooth Low Energy [IEEE 802.15.1];

nfc: specifies the SRN technology is Near Field Communications [NFC1], [NFC2];

mobileCode: specifies the SRN technology is OMA Mobile Codes [OMA-MC].

other: specifies an vendor or operator specific SRN type that can be further defined in OMA-LPPe-SRN-Category

OMA-LPPe-SRN-MeasurementMask

The IE OMA-LPPe-SRN-MeasurementMask defines SRN measurement types.

OMA-LPPe-SRN-MeasurementMask field descriptions

srnMeasurements

This field specifies a particular SRN measurement type. This is represented by a bit string, with a one value at the bit position means the particular measurement type is addressed (e.g., requested or supported); a zero value means not addressed (e.g., not requested or not supported).

6.6 (End of ASN.1 definition)

6.6.1 End of LPPE-PDU-Definitions

```
-- ASN1START
END
-- ASN1STOP
```

Appendix A. Change History (Informative)

A.1 Approved Version History

Reference	Date	Description
n/a	n/a	No prior version -or- No previous version within OMA

A.2 Draft/Candidate Version 1.0 History

Document Identifier	Date	Sections	Description
Draft Versions	11 May 2010	All	First empty baseline
OMA-TS-LPPe-V1_0	08 June 2010	1, 3, 4, 5 and 6	OMA-LOC-2010-0098R01-CR_LPPe1_0_TS_Baseline
	06 July 2010	2.1	OMA-LOC-2010-0154-CR_CR_LPPe1_0_TS_add_references
	13 Sept 2010	6.5, App C	OMA-LOC-2010-0108R02-CR_LPPe1_0_TS_IonosphereModels
		3.3, 6.5, App.C	OMA-LOC-2010-0109R03-CR_LPPe1_0_TS_TroposphereModels
		6.5, App C	OMA-LOC-2010-0110R02- CR_LPPe1_0_TS_AssistanceDataImprovements
		6.3 6.5	OMA-LOC-2010-0111R01-CR_LPPe1_0_TS_MotionState
		2, 6	OMA-LOC-2010-0112R02-CR_LPPe1_0_TS_CCP
		3, 6.5	OMA-LOC-2010-0113R02- CR_LPPe1_0_TS_IonosphereDelayMeasurements
		6.5	OMA-LOC-2010-0114R02-CR_LPPe1_0_TS_SurfaceMeasurements
		6 App C	OMA-LOC-2010-0115R04-CR_LPPe1_0_TS_AssistanceContainer.
		5 App C,D	OMA-LOC-2010-0116R02-CR_LPPe1_0_TS_HAgnss
		6.5	OMA-LOC-2010-0150R02- CR_LPPe1_0_TS_HighAccuracyNavModel
		6.2	OMA-LOC-2010-0192-CR_LPPe1_0_TS_AlignWith36355
		6	OMA-LOC-2010-0211R01-CR_LPPe_1.0_TS_WLAN_Measurements
		6	OMA-LOC-2010-0212R01-CR_LPPe_1.0_TS_GSM_E_CID
		6.4	OMA-LOC-2010-0213R01- CR_LPPe_1.0_TS_Provision_of_IP_Address
		6.4	OMA-LOC-2010-0214- CR_LPPe_1.0_TS_Location_Information_Container
		6	OMA-LOC-2010-0215R01-CR_LPPe_1.0_TS_E_CID_for_LTE
		5.2, 6.4	OMA-LOC-2010-0216R01- CR_LPPe_1.0_TS_Periodic_Assistance_Data_with_Update
		5.2, 6.4	OMA-LOC-2010-0217R01- CR_LPPe_1.0_TS_Periodic_Location_Information_with_Update
		5.3, 6.2	OMA-LOC-2010-0219R01-CR_LPPe_1.0_TS_Role_Swapping.
		2, 3, 6	OMA-LOC-2010-0220R01-CR_LPPe_1.0_TS_UTRA_E_CID
		4.2, 6.2	OMA-LOC-2010-0221R01-CR_LPPe_1.0_TS_Version_Negotiation
		6.3, 6.5	OMA-LOC-2010-0222R01-CR_LPPe_1.0_TS_E_CID_for_WiMax.doc
	06 Oct 2010	All	Editorial and Style clean-up
	24 Oct 2010	3,6	OMA-LOC-2010-0254R02- CR_LPPe_TS_UTRA_Base_Station_Assistance_Data
		6	OMA-LOC-2010-0255R02-CR_LPPe_TS_WLAN_AP_Data
		3, 6	OMA-LOC-2010-0256R01- CR_LPPe_TS_UE_based_OTDOA_for_E_UTRAN
		3, 6	OMA-LOC-2010-0257R02- CR_LPPe_TS_LTE_Base_Station_Assistance_Data
		3, 6	OMA-LOC-2010-0258- CR_LPPe_TS_GSM_Base_Station_Assistance_Data
		5	OMA-LOC-2010-0260-CR_LPPe_UE_Requested_Location
		6	OMA-LOC-2010-0218R01- CR LPPe 1.0 TS Relative Location Change
		3, 6	OMA-LOC-2010-0246R02-CR_LPPe1_0_TS_EOTD

2011 Open Mobile Alliance Ltd. All Rights Reserved.
Used with the permission of the Open Mobile Alliance Ltd. under the terms as stated in this document.

Document Identifier	Date	Sections	Description
		3, 6	OMA-LOC-2010-0247R01-CR_LPPe1_0_TS_OTDOAIPDL.
	24 Nov 2010	all	OMA-LOC-2010-0267R02-CR_LPPe1_0_TS_BugFixes_Editorials
		6	OMA-LOC-2010-0249R06-CR LPPe1 0 TS TagBasedPositioning
		App B	OMA-LOC-2010-0284R02- CR_LPPe1_0_TS_Conformance_Requirements
		6	OMA-LOC-2010-0269R02-CR LPPe1 0 TS Functional Updates
		6	OMA-LOC-2010-0297602CK_E11E1_0_13_Functional_optates
			CR_LPPe_1.0_TS_Assistance_Data_Segmentation
		6	OMA-LOC-2010-0280- CR_Proposal_for_removal_of_size_limit_in_ProprietaryRequestParame ters
		6	OMA-LOC-2010-0259R04- CR_LPPe_TS_Support_of_Context_Information_and_Relative_Location
	17 Dec 2010	6.4	OMA-LOC-2010-0296-CR Proprietary Data Vendor ID
	1, 200 2010	6.4	OMA-LOC-2010-0297R01-
		6.4	CR_LLPe_10_TS_Data_Vendor_ID_Ericsson OMA-LOC-2010-0301-
			CR_LPPe_1_0_TS_Data_Vendor_ID_Telcordia
		6	OMA-LOC-2010-0302R01- CR_LPPe_1.0_TS_Measurement_Scheduling
		6.4	OMA-LOC-2010-0304-CR_CR_LPPe_10_TS_Data_Vendor_ID_HTC
		6.4	OMA-LOC-2010-0311R01-
			CR_Lppe_1_0_TS_Data_Vendor_ID_Andrew.
		6.4	OMA-LOC-2010-0314-CR_LLPe_1_0_TS_Data_Vendor_ID_LGE
	04 Jan 2011	6.4	OMA-LOC-2010-0303R01-CR_LPPe_1.0_TS_Fixed_Access
		all	OMA-LOC-2010-0308R02-CR_LPPe1_0_TS_Updates
	11 Feb 2011	6.5	OMA-LOC-2011-0004-CR_LPPe1_0_TS_Fixes
		64	OMA-LOC-2011-0011-CR_LPPe_1_0_TS_Data_Vendor_ID_ZTE
		6.4	OMA-LOC-2011-0012- CR_Lppe_1.0_TS_Data_Vendor_ID_NEC_Corporation
		6.4	OMA-LOC-2011-0034-CR_LPPe_1.0_TS_Vendor_ID_ALU
	28 Apr 2011	64	OMA-LOC-2011-0059R01- CR LPPe 1.0 Relative Location ASN1 Changes
		5.1	OMA-LOC-2011-0061R01-CR LPPe CONRR B13 DuplicateInfo
		6.4.1	OMA-LOC-2011-0062R01-CR LPPe CONRR B83 BeginTime
		6.4.2	OMA-LOC-2011-0063R01-
			CR_LPPe_CONRR_B99_PeriodicWithUpdate.
		5.2, 6.2	OMA-LOC-2011-0077R01-CR_LPPe_CONRR_B024_B026_B094
		6.	OMA-LOC-2011-0078- CR LPPe 1.0 TS DATA VendorOrOperatorID SK telecom
		all	OMA-LOC-2011-0089-INP LPPe CONRR updated.
		6.4	OMA-LOC-2011-0082R01- CR_LPPe_CONRR_B85_CheckOrUpdateReq.
		6	OMA-LOC-2011-0086R01-CR LPPe CONRR TS resolutions
		6.4	OMA-LOC-2011-0087-
		6.5	CR_TS_LPPe_1.0_CONRR_locationAndArea_wording OMA-LOC-2011-0088-CR TS LPPe 1.0 CONRR Storm list
	20 Mars 2011	6.5	OMA-LOC-2011-0088-CR_1S_LPPe_1.0_CONRR_Storm_list OMA-LOC-2011-0111R01-
	20 May 2011		CR_LPPe_CONRR_Corrections_for_TS_Section_6.4.1
		6.4.1	OMA-LOC-2011-0114-CR_LPPe1.0_TS_Corrections
		6.4.1	OMA-LOC-2011-0097- CR_LPPe1_0_CONRR_TS_resolutions_1_common
		6.5.1	OMA-LOC-2011-0098R03- CR_LPPe1_0_CONRR_TS_resolutions_2_agnss
		6	OMA-LOC-2011-0099R02- CR_LPPe_CONRR_TS_resolutions_3_conditions
		6	OMA-LOC-2011-0100R02-
		U	CR_LPPe1_0_CONRR_TS_resolutions_4_otherPosMethods

2011 Open Mobile Alliance Ltd. All Rights
Used with the permission of the Open Mobile Alliance Ltd. under the terms as stated in this document.

Document Identifier	Date	Sections	Description
		Appendix	OMA-LOC-2011-0101R01- CR_LPPe1_0_CONRR_TS_resolutions_5_appendices
			OMA-LOC-2011-0064-CR_LPPe_CONRR_B100_RelLocationChange
		6.4.1	OMA-LOC-2011-0110R01- CR_LPPe_1.0_TS_CONRR_Clarification_of_Confidence
	15 Jun 2011	6.4.2	OMA-LOC-2011-0112R01- CR_LPPe_CONRR_Corrections_for_TS_Section_6.4.2
		6.5	OMA-LOC-2011-0113R02- CR_LPPe_CONRR_Corrections_to_TS_Section_6.5
	16 Jun 2011	ASN.1	OMA-LOC-2011-0122-CR_LPPe_CONRR_ASN1_Error_Corrections
		6, 6.4.1, 6.5.3.10	OMA-LOC-2011-0136- CR_LPPe_CONRR_Corrections_B052_B093_B156
		6.5.8.5	OMA-LOC-2011-0138R02-CR_LPPe_CONRR_Corrections_B189
	20 Jun 2011	ASN.1	OMA-LOC-2011-0143R01-CR_LPPe_TS_ASN1_fixes
Candidate Version	28 Jun 2011	All	TP Candidate approved via R&A:
OMA-TS-LPPe-V1_0			OMA-TP-2011-0217-INP_LPPe_1.0_ERP_for_Candidate_approval
Draft Version	08 Aug 2011	6.4.1	OMA-LOC-2011-0172-CR_LPPe_1.0_TS_Data_Vendor_ID_CSR
OMA-TS-LPPe-V1_0			Restoration of footers
	28 Sep 2011	6.4.1	OMA-LOC-2011-0275-CR_LPPe1.0_TS_OMNA_registry
Candidate Version	29 Sep 2011	n/a	TP notification:
OMA-TS-LPPe-V1_0			OMA-TP-2011-0345-INP_LPPe_1.0_ERP_for_notification

Static Conformance Requirements (Normative) Appendix B.

The notation used in this appendix is specified in [SCRRULES].

SCR for LPPe Client B.1

B.1.1 LPPe messages

Item	Function	Reference	Requirement
LPPe-MSG-C-001-M	Support message extension header	TS 6.2.2	
LPPe-MSG-C-002-M	Support version adaptation based on version and compatibility level	TS 4.2	
LPPe-MSG-C-003-M	Support of the extension to LPP Request Capabilities message	TS 6.2.2	
LPPe-MSG-C-004-M	Support of the extension to LPP Provide Capabilities message	TS 6.2.2	
LPPe-MSG-C-005-M	Support of the extension to LPP Request Assistance Data message	TS 6.2.2	
LPPe-MSG-C-006-M	Support of the extension to LPP Provide Assistance Data message	TS 6.2.2	
LPPe-MSG-C-007-M	Support of the extension to LPP Request Location Information message	TS 6.2.2	
LPPe-MSG-C-008-M	Support of the extension to LPP Provide Location Information message	TS 6.2.2	
LPPe-MSG-C-009-M	Support of the extension to LPP Error message	TS 6.2.2	
LPPe-MSG-C-010-M	Support of the extension to LPP Abort message	TS 6.2.2	
LPPe-MSG-C-011-M	Support reversed mode for Capability Exchange	TS 5.3	
LPPe-MSG-C-012-M	Support reversed mode for Location Information Exchange	TS 5.3	

B.1.2 LPPe procedures

Item	Function	Reference	Requirement
LPPe-PRO-C-001-O	Support of periodic	TS 5.2.1	
	assistance data	TS 5.2.1.1	

Item	Function	Reference	Requirement
LPPe-PRO-C-002-O	Support target update of periodic assistance data delivery parameters	TS 5.2.1.2	LPPe-PRO-C-001-O
LPPe-PRO-C-003-O	Support server update of periodic assistance data delivery parameters	TS 5.2.1.3	LPPe-PRO-C-001-O
LPPe-PRO-C-004-O	Support of periodic	TS 5.2.2	
	location information	TS 5.2.2.1	
LPPe-PRO-C-005-O	Support target update of periodic location information reporting parameters	TS 5.2.2.3	LPPe-PRO-C-004-O
LPPe-PRO-C-006-O	Support server update of periodic location information reporting parameters	TS 5.2.2.2	LPPe-PRO-C-004-O
LPP-PRO-C-007-O	Support assistance data segmentation procedures	TS 5.2.3	

B.1.3 LPPe Assistance Data

Item	Function	Reference	Requirement
LPPe-AD-C-001-O	Support of validity area	TS 6.4.1	
LPPe-AD-C-002-O	Support of validity period	TS 6.4.1	
LPPe-AD-C-003-O	Support of generic assistance container	TS 6.4.1	
LPPe-AD-C-004-O	Support of geographical coverage areas	TS 6.4.1	
LPPe-AD-C-005-O	Support of common	TS 6.5.1.1	
	AGNSS assistance data	TS 6.5.1.3	
LPPe-AD-C-006-O	Support of generic	TS 6.5.1.1	
	AGNSS assistance data	TS 6.5.1.3	
LPPe-AD-C-007-O	Support of local	TS 6.5.1.2	LPPe-AD-C-001-O
	Klobuchar ionosphere model	TS 6.5.1.4	LPPe-AD-C-002-O
LPPe-AD-C-008-O	Support of ionosphere	TS 6.5.1.2	LPPe-AD-C-001-O
	storm indication	TS 6.5.1.4	LPPe-AD-C-002-O
LPPe-AD-C-009-O	Support of wide area	TS 6.5.1.2	LPPe-AD-C-001-O
	ionosphere surface	TS 6.5.1.4	LPPe-AD-C-002-O
			LPPe-PRO-C-001-O
LPPe-AD-C-010-O	Support troposphere	TS 6.5.1.2	LPPe-AD-C-001-O
	delay	TS 6.5.1.4	LPPe-AD-C-002-O
			LPPe-AD-C-012-O
LPPe-AD-C-011-O	Support of troposphere surface parameters	TS 6.5.1.2	LPPe-AD-C-001-O

Item	Function	Reference	Requirement
		TS 6.5.1.4	LPPe-AD-C-002-O
			LPPe-AD-C-012-O
LPPe-AD-C-012-O	Support of mapping	TS 6.5.1.2	
	function	TS 6.5.1.4	
LPPe-AD-C-013-O	Support of altitude	TS 6.5.1.2	LPPe-AD-C-001-O
	assistance	TS 6.5.1.4	LPPe-AD-C-002-O
LPPe-AD-C-014-O	Support of SV	TS 6.5.1.2	
	mechanics assistance	TS 6.5.1.4	
LPPe-AD-C-015-O	Support of SV	TS 6.5.1.2	
	differential code biases	TS 6.5.1.4	
LPPe-AD-C-016-O	Support of navigation	TS 6.5.1.2	
	model degradation	TS 6.5.1.4	
LPPe-AD-C-017-O	models Support CCP assistance	TS 6.5.1.2	LPPe-AD-C-001-O
LPPe-AD-C-01/-O	Support CCP assistance	TS 6.5.1.4	LPPe-RO-C-001-O
		15 0.5.1.4	LPPe-PRO-C-002-O
			LPPe-PRO-C-003-O
			LPPe-AD-C-019-O
LPPe-AD-C-018-O	Support change of CCP	TS 6.5.1.2	LPPe-AD-C-017-O
LITC-AD-C-016-O	reference station	TS 6.5.1.4	LITC-AD-C-017-0
LPPe-AD-C-019-O	Support of antenna	6.5.1.13	
Lite-AD-C-019-0	information	0.5.1.15	
LPPe-AD-C-020-O	Support of coordinate-	TS 6.5.1.2	
	based navigation model	TS 6.5.1.4	
LPPe-AD-C-021-O	Support assistance for	TS 6.5.2.1	
	UE-based LTE OTDOA	TS 6.5.2.2	
		TS 6.5.2.3	
LPPe-AD-C-022-O	Support assistance for	TS 6.5.3.1	
	UE-based EOTD	TS 6.5.3.2	
		TS 6.5.3.3	
LPPe-AD-C-023-O	Support assistance for	TS 6.5.2.1	
	UE-assisted EOTD	TS 6.5.2.2	
		TS 6.5.2.3	
LPPe-AD-C-024-O	Support assistance for	TS 6.5.4.1	
	UE-based OTDOA- UTRA	TS 6.5.4.2	
		TS 6.5.4.3	
LPPe-AD-C-025-O	Support assistance for	TS 6.5.4.1	
	UE-assisted OTDOA- UTRA	TS 6.5.4.2	
TDD		TS 6.5.4.3	
LPPe-AD-C-026-O	Support assistance for UE-based LTE ECID for	TS 6.5.5.1	
	eNodeBs	TS 6.5.5.2	
1 PD 4 D C 227 2		TS 6.5.5.3	LDD AD COM O
LPPe-AD-C-027-O	Support assistance for UE-based LTE ECID for	TS 6.5.5.1	LPPe-AD-C-004-O
	Home eNodeBs	TS 6.5.5.2	
		TS 6.5.5.3	

2011 Open Mobile Alliance Ltd. All Used with the permission of the Open Mobile Alliance Ltd. under the terms as stated in this document.

Item	Function	Reference	Requirement
LPPe-AD-C-028-O	Support assistance for	TS 6.5.6.1	
	UE-based GSM ECID	TS 6.5.6.2	
		TS 6.5.6.3	
LPPe-AD-C-029-O	Support assistance for	TS 6.5.7.1	LPPe-AD-C-004-O
	UE-based UTRA ECID	TS 6.5.7.2	
	for Node Bs	TS 6.5.7.3	
LPPe-AD-C-030-O	Support assistance for	TS 6.5.7.1	LPPe-AD-C-004-O
	UE-based UTRA ECID	TS 6.5.7.2	
	for Home Node Bs	TS 6.5.7.3	
LPPe-AD-C-031-O	Support assistance for	TS 6.5.8.1	LPPe-AD-C-004-O
	UE-based WLAN ECID	TS 6.5.8.2	
		TS 6.5.8.3	
LPPe-AD-C-032-O	Support assistance for	TS 6.5.11.1	
	UE-based BT (E)CID	TS 6.5.11.2	
		TS 6.5.11.3	
		TS 6.5.11.4	
LPPe-AD-C-033-O	Support assistance data	TS 6.5.11.1	
	validity checking of	TS 6.5.11.2	
	assistance data for UE-	TS 6.5.11.3	
	based BT (E)CID	TS 6.5.11.4	
LPPe-AD-C-034-O	Support assistance for	TS 6.5.11.1	
	UE-based BTLE (E)CID	TS 6.5.11.2	
		TS 6.5.11.3	
		TS 6.5.11.4	
LPPe-AD-C-035-O	Support assistance data	TS 6.5.11.1	
	validity checking of	TS 6.5.11.2	
	assistance data for UE- based BTLE (E)CID	TS 6.5.11.3	
	based BTLE (E)CID	TS 6.5.11.4	
LPPe-AD-C-036-O	Support assistance for	TS 6.5.11.1	
	UE-based NFC (E)CID	TS 6.5.11.2	
	TS 6.5.11.3		
		TS 6.5.11.4	
LPPe-AD-C-037-O	Support assistance data	TS 6.5.11.1	
	validity checking of assistance data for UE-	TS 6.5.11.2	
		TS 6.5.11.3	
	based NFC (E)CID	TS 6.5.11.4	

B.1.4 LPPe Location Information

Item	Function	Reference	Requirement
LPPe-LOC-C-001-O	Support high accuracy position representation	TS 6.4.1	
LPPe-LOC-C-002-O	Support high accuracy velocity representation	TS 6.4.1	
LPPe-LOC-C-003-O	Support IP address	TS 6.4.2	

Item	Function	Reference	Requirement
	reporting		
LPPe-LOC-C-004-O	Support location information container	TS 6.4.2	
LPPe-LOC-C-005-O	Support relative location change	TS 6.4.2	
LPPe-LOC-C-006-O	Support ionosphere	TS 6.5.1.6	
	observations	TS 6.5.1.8	
LPPe-LOC-C-007-O	Support surface	TS 6.5.1.6	
	observations	TS 6.5.1.8	
LPPe-LOC-C-008-O	Support HA GNSS	TS 6.5.1.5	LPPe-PRO-C-004-O
	measurements	TS 6.5.1.8	LPPe-PRO-C-005-O
			LPPe-PRO-C-006-O
			LPPe-AD-C-018-O
LPPe-LOC-C-009-O	Support UE-based high	6.5.1.8	LPPe-LOC-C-001-O
	accuracy GNSS		LPPe-LOC-C-002-O
	positioning		LPPe-AD-C-017-O
LPPe-LOC-C-010-O	Support UE-based LTE	TS 6.5.2.4	LPPe-AD-C-021-O
	OTDOA	TS 6.5.2.5	
		TS 6.5.2.6	
LPPe-LOC-C-011-O	Support UE-based	TS 6.5.3.4	LPPe-AD-C-022-O
	EOTD	TS 6.5.3.5	
		TS 6.5.3.6	
LPPe-LOC-C-012-O	Support UE-assisted	TS 6.5.3.4	LPPe-AD-C-023-O
	EOTD	TS 6.5.3.5	
		TS 6.5.3.6	
LPPe-LOC-C-013-O	Support UE-based	TS 6.5.4.4	LPPe-AD-C-024-O
	OTDOA-UTRA	TS 6.5.4.5	
		TS 6.5.4.6	
LPPe-LOC-C-014-O	Support UE-assisted	TS 6.5.4.4	LPPe-AD-C-025-O
	OTDOA-UTRA	TS 6.5.4.5	
		TS 6.5.4.6	
LPPe-LOC-C-015-O	Support UE-based LTE	TS 6.5.5.4	LPPe-AD-C-026-O
	ECID	TS 6.5.5.5	LPPe-AD-C-027-O
		TS 6.5.5.6	
LPPe-LOC-C-016-O	Support historic reporting of LTE ECID	TS 6.5.5.4	
	measurements	TS 6.5.5.5	
I DD I OG G 017 O		TS 6.5.5.6	1 DD 4 D C 020 O
LPPe-LOC-C-017-O	Support UE-based GSM ECID	TS 6.5.6.4	LPPe-AD-C-028-O
I DD. I OC C 010 O		TS 6.5.6.5	
LPPe-LOC-C-018-O	Support UE-assisted GSM ECID	TS 6.5.6.4	
I DD. I OC C 010 O		TS 6.5.6.5	
LPPe-LOC-C-019-O	Support historic reporting of GSM ECID	TS 6.5.6.4	
	measurements	TS 6.5.6.5	
LPPe-LOC-C-020-O	Support UE-based	TS 6.5.7.4	LPPe-AD-C-029-O
	UTRA ECID	TS 6.5.7.5	LPPe-AD-C-030-O
		TS 6.5.7.6	

2011 Open Mobile Alliance Ltd. All Rights Used with the permission of the Open Mobile Alliance Ltd. under the terms as stated in this document.

Item	Function	Reference	Requirement
LPPe-LOC-C-021-O	Support UE-assisted	TS 6.5.7.4	
	UTRA ECID	TS 6.5.7.5	
		TS 6.5.7.6	
LPPe-LOC-C-022-O	Support historic	TS 6.5.7.4	
	reporting of UTRA	TS 6.5.7.5	
	ECID measurements	TS 6.5.7.6	
LPPe-LOC-C-023-O	Support UE-based	TS 6.5.8.4	LPPe-AD-C-031-O
	WLAN ECID	TS 6.5.8.5	
		TS 6.5.8.6	
LPPe-LOC-C-024-O	Support UE-assisted	TS 6.5.8.4	
	WLAN ECID	TS 6.5.8.5	
		TS 6.5.8.6	
LPPe-LOC-C-025-O	Support historic	TS 6.5.8.4	
	reporting of WLAN ECID measurements	TS 6.5.8.5	
		TS 6.5.8.6	
LPPe-LOC-C-026-O	Support UE-assisted	TS 6.5.7.1	
	WiMax ECID	TS 6.5.7.2	
		TS 6.5.7.3	
LPPe-LOC-C-027-O	Support historic reporting of WiMax	TS 6.5.7.4	
	reporting of WiMax ECID measurements	TS 6.5.7.5	
		TS 6.5.7.6	
LPPe-LOC-C-028-O	Support motion state	TS 6.5.10.5	
		TS 6.5.10.6	
1 DD 1 0 G G 000 0	g	TS 6.5.10.7	VDD - 1 D G 000 0
LPPe-LOC-C-029-O	Support UE-based BT (E)CID	TS 6.5.11.5	LPPe-AD-C-032-O
	(E)CID	TS 6.5.11.6	LPPe-AD-C-033-O
		TS 6.5.11.7 TS 6.5.11.8	
I DD- I OC C 020 O	Support UE-assisted BT		
LPPe-LOC-C-030-O	(E)CID	TS 6.5.11.5 TS 6.5.11.6	
	(E)CID	TS 6.5.11.7	
		TS 6.5.11.8	
LPPe-LOC-C-031-O	Support UE-based BTLE	TS 6.5.11.5	LPPe-AD-C-034-O
L116-L0C-C-031-0	(E)CID	TS 6.5.11.6	LPPe-AD-C-034-O
	(2)012	TS 6.5.11.7	EITC-AD-C-055-O
		TS 6.5.11.8	
LPPe-LOC-C-032-O	Support UE-assisted	TS 6.5.11.5	
D110-D00-0-032-0	BTLE (E)CID	TS 6.5.11.6	
		TS 6.5.11.7	
		TS 6.5.11.8	
LPPe-LOC-C-033-O	Support UE-based NFC	TS 6.5.11.5	LPPe-AD-C-036-O
2110 200 0 033 0	(E)CID	TS 6.5.11.6	LPPe-AD-C-037-O
		TS 6.5.11.7	
		TS 6.5.11.8	
LPPe-LOC-C-034-O	Support UE-assisted	TS 6.5.11.5	
	NFC (E)CID	TS 6.5.11.6	
	1 ' '	10 0.0.11.0	

Item	Function	Reference	Requirement
		TS 6.5.11.7	
		TS 6.5.11.8	
LPPe-LOC-C-035-O	Support UE-assisted	TS 6.5.11.5	
	Mobile Code -based	TS 6.5.11.6	
	positioning	TS 6.5.11.7	
		TS 6.5.11.8	
LPPe-LOC-C-036-O	Support historic	TS 6.5.11.5	
	measurement reporting	TS 6.5.11.6	
	for BT (E)CID	TS 6.5.11.7	
		TS 6.5.11.8	
LPPe-LOC-C-037-O	Support historic	TS 6.5.11.5	
	measurement reporting	TS 6.5.11.6	
	for BTLE (E)CID	TS 6.5.11.7	
		TS 6.5.11.8	
LPPe-LOC-C-038-O	Support historic	TS 6.5.11.5	
	measurement reporting	TS 6.5.11.6	
	for NFC (E)CID	TS 6.5.11.7	
		TS 6.5.11.8	
LPPe-LOC-C-039-O	Support historic	TS 6.5.11.5	
	measurement reporting for Mobile Codes	TS 6.5.11.6	
		TS 6.5.11.7	
		TS 6.5.11.8	

B.2 SCR for LPPe Server

B.2.1 LPPe messages

Item	Function	Reference	Requirement
LPPe-MSG-S-001-M	Support message extension header	TS 6.2.2	
LPPe-MSG-S-002-M	Support version adaptation based on version and compatibility level	TS4.2	
LPPe-MSG-S-003-M	Support of the extension to LPP Request Capabilities message	TS 6.2.2	
LPPe-MSG-S-004-M	Support of the extension to LPP Provide Capabilities message	TS 6.2.2	
LPPe-MSG-S-005-M	Support of the extension to LPP Request Assistance Data message	TS 6.2.2	
LPPe-MSG-S-006-M	Support of the extension to LPP Provide	TS 6.2.2	

Item	Function	Reference	Requirement
	Assistance Data message		
LPPe-MSG-S-007-M	Support of the extension to Request Location Information message	TS 6.2.2	
LPPe-MSG-S-008-M	Support of the extension to Provide Location Information message	TS 6.2.2	
LPPe-MSG-S-009-M	Support of the extension to LPP Error message	TS 6.2.2	
LPPe-MSG-S-010-M	Support of the extension to LPP Abort message	TS 6.2.2	
LPPe-MSG-S-011-M	Support reversed mode for Capability Exchange	TS 5.3	
LPPe-MSG-S-012-M	Support reversed mode for Location Information Exchange	TS 5.3	

B.2.2 LPPe procedures

Item	Function	Reference	Requirement
LPPe-PRO-S-001-O	Support of periodic	TS 5.2.1	
	assistance	TS 5.2.1.1	
LPPe-PRO-S-002-O	Support target update of periodic assistance parameters	TS 5.2.1.2	LPPe-PRO-S-001-O
LPPe-PRO-S-003-O	Support server update of periodic assistance parameters	TS 5.2.1.3	LPPe-PRO-S-001-O
LPPe-PRO-S-004-O	Support of periodic	TS 5.2.2	
	measurements	TS 5.2.2.1	
LPPe-PRO-S-005-O	Support target update of periodic measurement parameters	TS 5.2.2.3	LPPe-PRO-S-004-O
LPPe-PRO-S-006-O	Support server update of periodic measurement parameters	TS 5.2.2.2	LPPe-PRO-S-004-O
LPP-PRO-S-007-O	Support assistance data segmentation procedures	TS 5.2.3	

LPPe assistance data **B.2.3**

Item	Function	Reference	Requirement
LPPe-AD-S-001-O	Support of validity area	TS 6.4.1	
LPPe-AD-S-002-O	Support of validity period	TS 6.4.1	
LPPe-AD-S-003-O	Support of generic	TS 6.4.1	

Mobile Alliance Open Ltd. Rights Reserved.

Item	Function	Reference	Requirement
	assistance container		1
LPPe-AD-S-004-O	Support of geographical coverage areas	TS 6.4.1	
LPPe-AD-S-005-O	Support of common AGNSS assistance data	TS 6.5.1.1 TS 6.5.1.3	
LPPe-AD-S-006-O	Support of generic AGNSS assistance data	TS 6.5.1.1 TS 6.5.1.3	
LPPe-AD-S-007-O	Support of local Klobuchar ionosphere model	TS 6.5.1.2 TS 6.5.1.4	LPPe-AD-S-001-O LPPe-AD-S-002-O
LPPe-AD-S-008-O	Support of ionosphere storm indication	TS 6.5.1.2 TS 6.5.1.4	LPPe-AD-S-001-O LPPe-AD-S-002-O
LPPe-AD-S-009-O	Support of wide area ionosphere surface	TS 6.5.1.2 TS 6.5.1.4	LPPe-AD-S-001-O LPPe-AD-S-002-O LPPe-PRO-S-001-O LPPe-PRO-S-002-O LPPe-PRO-S-003-O
LPPe-AD-S-010-O	Support troposphere delay	TS 6.5.1.2 TS 6.5.1.4	LPPe-AD-S-001-O LPPe-AD-S-002-O LPPe-AD-S-012-O
LPPe-AD-S-011-O	Support of troposphere surface parameters	TS 6.5.1.2 TS 6.5.1.4	LPPe-AD-S-001-O LPPe-AD-S-002-O LPPe-AD-S-012-O
LPPe-AD-S-012-O	Support of mapping function	TS 6.5.1.2 TS 6.5.1.4	
LPPe-AD-S-013-O	Support of altitude assistance	TS 6.5.1.2 TS 6.5.1.4	LPPe-AD-S-001-O LPPe-AD-S-002-O
LPPe-AD-S-014-O	Support of SV mechanics assistance	TS 6.5.1.2 TS 6.5.1.4	
LPPe-AD-S-015-O	Support of SV differential code biases	TS 6.5.1.2 TS 6.5.1.4	
LPPe-AD-S-016-O	Support of navigation model degradation models	TS 6.5.1.2 TS 6.5.1.4	
LPPe-AD-S-017-O	Support CCP assistance	TS 6.5.1.2 TS 6.5.1.4	LPPe-AD-S-001-O LPPe-PRO-S-001-O LPPe-PRO-S-002-O LPPe-PRO-S-003-O LPPe-AD-S-019-O
LPPe-AD-S-018-O	Support change of CCP reference station	TS 6.5.1.2 TS 6.5.1.4	LPPe-AD-S-017-O
LPPe-AD-S-019-O	Support of antenna information	6.5.1.13	
LPPe-AD-S-020-O	Support of coordinate- based navigation model	TS 6.5.1.2 TS 6.5.1.4	
LPPe-AD-S-021-O	Support assistance for UE-based LTE OTDOA	TS 6.5.2.1 TS 6.5.2.2	

2011 Open Mobile Alliance Ltd. All Rights Reserved. [OMA-Template-Spec-20100101-I]

Item	Function	Reference	Requirement
		TS 6.5.2.3	
LPPe-AD-S-022-O	Support assistance for	TS 6.5.3.1	
	UE-based EOTD	TS 6.5.3.2	
		TS 6.5.3.3	
LPPe-AD-S-023-O	Support assistance for	TS 6.5.2.1	
	UE-assisted EOTD	TS 6.5.2.2	
		TS 6.5.2.3	
LPPe-AD-S-024-O	Support assistance for	TS 6.5.4.1	
	UE-based OTDOA-	TS 6.5.4.2	
	UTRA	TS 6.5.4.3	
LPPe-AD-S-025-O	Support assistance for	TS 6.5.4.1	
	UE-assisted OTDOA-	TS 6.5.4.2	
	UTRA	TS 6.5.4.3	
LPPe-AD-S-026-O	Support assistance for	TS 6.5.5.1	
	UE-based LTE ECID for	TS 6.5.5.2	
	eNodeBs	TS 6.5.5.3	
LPPe-AD-S-027-O	Support assistance for	TS 6.5.5.1	LPPe-AD-S-004-O
	UE-based LTE ECID for	TS 6.5.5.2	
	Home eNodeBs	TS 6.5.5.3	
LPPe-AD-S-028-O	Support assistance for UE-based GSM ECID	TS 6.5.6.1	
		TS 6.5.6.2	
		TS 6.5.6.3	
LPPe-AD-S-029-O	Support assistance for	TS 6.5.7.1	LPPe-AD-S-004-O
	UE-based UTRA ECID	TS 6.5.7.2	
	for Node Bs	TS 6.5.7.3	
LPPe-AD-S-030-O	Support assistance for	TS 6.5.7.1	LPPe-AD-S-004-O
	UE-based UTRA ECID for Home Node Bs	TS 6.5.7.2	
		TS 6.5.7.3	
LPPe-AD-S-031-O	Support assistance for	TS 6.5.8.1	LPPe-AD-S-004-O
	UE-based WLAN ECID	TS 6.5.8.2	
		TS 6.5.8.3	
LPPe-AD-S-032-O	Support assistance for	TS 6.5.11.1	
	UE-based BT (E)CID	TS 6.5.11.2	
		TS 6.5.11.3	
		TS 6.5.11.4	
LPPe-AD-S-033-O	Support assistance data	TS 6.5.11.1	
	validity checking of assistance data for UE-	TS 6.5.11.2	
	based BT (E)CID	TS 6.5.11.3	
IDD. AD C 024 O	` ´	TS 6.5.11.4	
LPPe-AD-S-034-O	Support assistance for UE-based BTLE (E)CID	TS 6.5.11.1	
	OL-Oused DILE (E)CID	TS 6.5.11.2 TS 6.5.11.3	
I DDo AD C 025 O	Cupport aggistance dete	TS 6.5.11.4	
LPPe-AD-S-035-O	Support assistance data validity checking of	TS 6.5.11.1 TS 6.5.11.2	
	assistance data for UE-	TS 6.5.11.2 TS 6.5.11.3	
	based BTLE (E)CID	13 0.3.11.3	

2011 Open Mobile Alliance Ltd. All Rights Used with the permission of the Open Mobile Alliance Ltd. under the terms as stated in this document.

Item	Function	Reference	Requirement
		TS 6.5.11.4	
LPPe-AD-S-036-O	Support assistance for	TS 6.5.11.1	
	UE-based NFC (E)CID	TS 6.5.11.2	
		TS 6.5.11.3	
		TS 6.5.11.4	
LPPe-AD-S-037-O	Support assistance data	TS 6.5.11.1	
	validity checking of	TS 6.5.11.2	
	assistance data for UE-	TS 6.5.11.3	
	based NFC (E)CID	TS 6.5.11.4	

B.2.4 LPPe location information

Item	Function	Reference	Requirement
LPPe-LOC-S-001-O	Support high accuracy position representation	TS 6.4.1	
LPPe-LOC-S-002-O	Support high accuracy velocity representation	TS 6.4.1	
LPPe-LOC-S-003-O	Support IP address reporting	TS 6.4.2	
LPPe-LOC-S-004-O	Support location information container	TS 6.4.2	
LPPe-LOC-S-005-O	Support relative location change	TS 6.4.2	
LPPe-LOC-S-006-O	Support ionosphere	TS 6.5.1.6	
	observations	TS 6.5.1.8	
LPPe-LOC-S-007-O	Support surface	TS 6.5.1.6	
	observations	TS 6.5.1.8	
LPPe-LOC-S-008-O	Support HA GNSS	TS 6.5.1.5	LPPe-PRO-S-004-O
	measurements	TS 6.5.1.8	LPPe-PRO-S-005-O
			LPPe-PRO-S-006-O
			LPPe-AD-S-018-O
LPPe-LOC-S-009-O	Support UE-based high	6.5.1.8	LPPe-LOC-S-001-O
	accuracy GNSS		LPPe-LOC-S-002-O
	positioning		LPPe-AD-S-017-O
LPPe-LOC-S-010-O	Support UE-based LTE	TS 6.5.2.4	LPPe-AD-S-021-O
	OTDOA	TS 6.5.2.5	
		TS 6.5.2.6	
LPPe-LOC-S-011-O	Support UE-based	TS 6.5.3.4	LPPe-AD-S-022-O
	EOTD	TS 6.5.3.5	
		TS 6.5.3.6	
LPPe-LOC-S-012-O	Support UE-assisted	TS 6.5.3.4	LPPe-AD-S-023-O
	EOTD	TS 6.5.3.5	
		TS 6.5.3.6	
LPPe-LOC-S-013-O	Support UE-based	TS 6.5.4.4	LPPe-AD-S-024-O
	OTDOA-UTRA	TS 6.5.4.5	
		TS 6.5.4.6	

Item	Function	Reference	Requirement
LPPe-LOC-S-014-O	Support UE-assisted	TS 6.5.4.4	LPPe-AD-S-025-O
	OTDOA-UTRA	TS 6.5.4.5	
		TS 6.5.4.6	
LPPe-LOC-S-015-O	Support UE-based LTE	TS 6.5.5.4	LPPe-AD-S-026-O
	ECID	TS 6.5.5.5	LPPe-AD-S-027-O
		TS 6.5.5.6	
LPPe-LOC-S-016-O	Support historic	TS 6.5.5.4	
	reporting of LTE ECID	TS 6.5.5.5	
	measurements	TS 6.5.5.6	
LPPe-LOC-S-017-O	Support UE-based GSM	TS 6.5.6.4	LPPe-AD-S-028-O
	ECID	TS 6.5.6.5	
LPPe-LOC-S-018-O	Support UE-assisted	TS 6.5.6.4	
	GSM ECID	TS 6.5.6.5	
LPPe-LOC-S-019-O	Support historic	TS 6.5.6.4	
	reporting of GSM ECID measurements	TS 6.5.6.5	
LPPe-LOC-S-020-O	Support UE-based	TS 6.5.7.4	LPPe-AD-S-029-O
	UTRA ECID	TS 6.5.7.5	LPPe-AD-S-030-O
		TS 6.5.7.6	
LPPe-LOC-S-021-O	Support UE-assisted	TS 6.5.7.4	
	UTRA ECID	TS 6.5.7.5	
		TS 6.5.7.6	
LPPe-LOC-S-022-O	Support historic	TS 6.5.7.4	
	reporting of UTRA	TS 6.5.7.5	
	ECID measurements	TS 6.5.7.6	
LPPe-LOC-S-023-O	Support UE-based	TS 6.5.8.4	LPPe-AD-S-031-O
	WLAN ECID	TS 6.5.8.5	
		TS 6.5.8.6	
LPPe-LOC-S-024-O	Support UE-assisted	TS 6.5.8.4	
	WLAN ECID	TS 6.5.8.5	
		TS 6.5.8.6	
LPPe-LOC-S-025-O	Support historic	TS 6.5.8.4	
	reporting of WLAN	TS 6.5.8.5	
	ECID measurements	TS 6.5.8.6	
LPPe-LOC-S-026-O	Support UE-assisted	TS 6.5.7.1	
	WiMax ECID	TS 6.5.7.2	
		TS 6.5.7.3	
LPPe-LOC-S-027-O	Support historic	TS 6.5.7.4	
	reporting of WiMax	TS 6.5.7.5	
	ECID measurements	TS 6.5.7.6	
LPPe-LOC-S-028-O	Support motion state	TS 6.5.10.5	
		TS 6.5.10.6	
		TS 6.5.10.7	
LPPe-LOC-S-029-O	Support UE-based BT	TS 6.5.11.5	LPPe-AD-S-032-O
	(E)CID	TS 6.5.11.6	LPPe-AD-S-033-O
		TS 6.5.11.7	
		TS 6.5.11.8	

2011 Open Mobile Alliance Ltd. All Used with the permission of the Open Mobile Alliance Ltd. under the terms as stated in this document.

Item	Function	Reference	Requirement
LPPe-LOC-S-030-O	Support UE-assisted BT	TS 6.5.11.5	
	(E)CID	TS 6.5.11.6	
		TS 6.5.11.7	
		TS 6.5.	
LPPe-LOC-S-031-O	Support UE-based BTLE	TS 6.5.11.5	LPPe-AD-S-034-O
	(E)CID	TS 6.5.11.6	LPPe-AD-S-035-O
		TS 6.5.11.7	
		TS 6.5.	
LPPe-LOC-S-032-O	Support UE-assisted	TS 6.5.11.5	
	BTLE (E)CID	TS 6.5.11.6	
		TS 6.5.11.7	
		TS 6.5.	
LPPe-LOC-S-033-O	Support UE-based NFC	TS 6.5.11.5	LPPe-AD-S-036-O
	(E)CID	TS 6.5.11.6	LPPe-AD-S-037-O
		TS 6.5.11.7	
		TS 6.5.	
LPPe-LOC-S-034-O	Support UE-assisted	TS 6.5.11.5	
	NFC (E)CID	TS 6.5.11.6	
		TS 6.5.11.7	
		TS 6.5.	
LPPe-LOC-S-035-O	Support UE-assisted	TS 6.5.11.5	
	Mobile Code -based	TS 6.5.11.6	
	positioning	TS 6.5.11.7	
		TS 6.5.	

Appendix C. Use of Information Elements

C.1 Use of Validity Area Parameters

RLE (Run-Length Encoding) is an efficient method to encode areas. The building element of the area definition is a region of the grid. The size of the region, i.e. the number of degrees on each side of the region, is defined by 10/RegionSizeInv, where RegionSizeInv is given in the ValidityArea IE. Regions are rectangular in spherical coordinates, i.e. as many degrees in the north-south direction as in the east-west direction. A single region is described as a red box Figure 11.

The area to be described is fixed in the global coordinate system by expressing the coordinates of the north-west corner of the area. Let RS be the size of the grid region in degrees. Then

$$regionSizeInv = 10 / RS$$

And

North-West corner latitude in degrees = RS * codedLatOfNWCorner - 90 degrees

North-West corner longitude in degrees = RS * codedLonOfNWCorner - 180 degrees

And vice versa

codedLatOfNWCorner = floor ((North-West corner latitude in degrees + 90 degrees) / RS)

codedLonOfNWCorner = floor ((North-West corner longitude in degrees + 180 degrees) / RS)

The latitude in degrees is expressed in range [-90, 90] degrees and longitude in range [-180, 180) degrees.

Further, the width of the area is expressed in terms of how many regions fit into the area, i.e.

areaWidth = Area Width in degrees / RS.

NOTE: This assumes that the area width has been chosen appropriately so that it is divisible by RS.

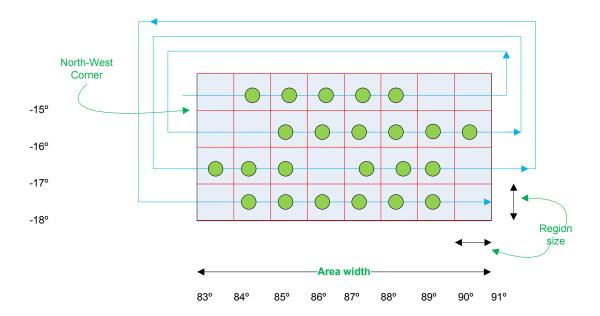


Figure 11: Run length encoding

In the example of Figure 11 RS = 1 degree, i.e. regionSizeInv = 10 / 1 = 10.

And the areaWidth = 8 degrees / RS = 8.

 $codedLatOfNWCorner = floor((-15^{\circ}+90^{\circ})/1^{\circ}) = 75. codedLonOfNWCorner = floor((83^{\circ}+180^{\circ})/1^{\circ}) = 263.$

The final aspect of the RLE encoding is to describe, in which regions the provided data is valid. In the case illustrated in Figure 11 the provided data is valid in regions marked with green dots. The blue line shows the order, in which the area is run through, i.e. always from left to right and starting from the upper left corner.

The *rleList* SHALL begin with the number of regions for which the data is not valid. Therefore, the first element in the *rleList* is "1". Note that if the data was valid in the first region (the region in the left upper corner), the first element would be "0".

Next, there are five regions for which the data is valid. Hence, the second element is "5". Next, there are four regions for which the data is not valid. Thus the next element is "4". Note that the knowing the width of the area in regions allows changing the line at the correct place. After this there are nine regions for which data is valid and the next element is "9".

The full *rleList*, therefore, is: 1; 5; 4; 9; 1; 3; 2; 6; 1.

In case there are more than 255 regions for which data is valid/non-valid, one can present this by "255; 0; x" denoting that there are 255+x regions for which data is valid/non-valid.

Finally, Figure 12 shows another example for which the *rleList* reads 0; 6; 4; 6; 1; 2; 1; 3; 2; 6; 1.

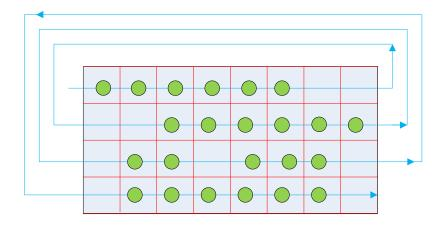


Figure 12: Run length encoding -example 2

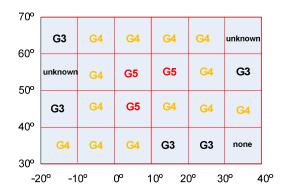
C.2 Use of lonospheric storm indications

The ionospheric storm indications are used for alerting the user on possible performance degradation due to high ionospheric activity. The storms tend to have high dynamics, and thus, the prediction may need to be divided in short validity periods, e.g. one hour periods. The prediction periods for the same area are listed in the IE StormList. The elements of StormList, OMA-LPPe-AGNSS-StormElement, comprise of the validity period and the rleListIono that indicates the ionospheric activity during the validity period, in each region in the area.

The area coding is carried out using a RLE list as above with the validity area. In this case, however, each region is assigned with an ionospheric index instead of Boolean valid/non-valid values. For example, if the first *rleIonoElement* in the *rleListIono* has the *ionoIndex* value G2 and *regionCount* value 11, it means that in the 11 first regions in the area, starting from the North-West corner as explained above, the ionospheric activity level is G2, which means negligible effect on satellite navigation.

The NOAA ionospheric storm grading is as follows: G5 is an "extreme" storm, G4 "severe" and G3 "strong". There are also G1 (minor) and G2 (moderate). Storms G3-G5 affect satellite navigation. G1 and G2 have negligible effect on satellite navigation. The values "unknown" and "none" describe the cases when there is no ionospheric data available or there is no activity, respectively. The NOAA storm definitions are available at http://www.swpc.noaa.gov/NOAAscales/ and from American Geophysical Union's Eos (weekly newspaper of geophysics) Vol. 81, No. 29, July 18, 2000, Pages 322-328.

As an example, consider the case in Figure 13. In this scenario, the field rleListIono in the IE OMA-LPPe-AGNSS-StormElement would read $\{1,G3\}$; $\{4,G4\}$; $\{2,unknown\}$; $\{1,G4\}$; $\{2,G5\}$; $\{1,G4\}$; $\{2,G3\}$; $\{1,G4\}$; $\{1,G5\}$; $\{6,G4\}$; $\{2,G3\}$; $\{1,none\}$.



2011 Open Mobile Alliance Ltd. All Rights Reserved.
Used with the permission of the Open Mobile Alliance Ltd. under the terms as stated in this document.

[OMA-Template-Spec-20100101-I]

Figure 13: Ionosphere storm region

C.3 Use of periodic wide area ionosphere corrections

The ionosphere slant delay D^i in the units of TECU ($10^{16} \, \text{e}^{-1}/\text{m}^2$) for the SV i at the target location can be given by

$$D^{i} = a_{0} + e_{1} \cdot \Delta e + n_{1} \cdot \Delta n + e_{2} \cdot (\Delta e)^{2} + n_{2} \cdot (\Delta n)^{2} + e n \cdot \Delta e \cdot \Delta n,$$

where a_0 , e_1 , n_1 , e_2 , n_2 and e_n are the model coefficients. Further, Δe and Δn are the distances from the model reference position to the target position in the east and north directions expressed in kilometres, respectively. The distances are calculated along the surface of the geoid.

C.4 Troposphere Delay Model

The tropospheric delay is divided into two components, hydrostatic (dry) and non-hydrostatic (wet). Atmospheric gases that are in hydrostatic equilibrium cause the hydrostatic delay. This is usually the case for the dry gases and part of the water vapour. The wet delay, caused by water vapour that is not in hydrostatic equilibrium, varies widely, both spatially and temporally. Although the wet component is much smaller than the hydrostatic component, the uncertainties in the wet tropospheric delay modelling limit the achievable performance of the high precision GNSS applications given that carrier phase measurements themselves have an accuracy of a few millimeters.

Each of these components can be expressed as the product of the delay experienced by the radio signals in the zenith direction, the zenith delay, and a mapping function, which models the elevation angle dependence of the tropospheric delay:

$$\Delta(\varepsilon, h_{user}) = \Delta_{z,h}(h_{user}) \cdot m_h(\varepsilon) + \Delta_{z,w}(h_{user}) \cdot m_w(\varepsilon)$$

where $\Delta(\varepsilon, h_{user})$ is the tropospheric delay at a given SV elevation angle ε and user altitude h_{user} , $\Delta_{z,h}(h_{user})$ and $\Delta_{z,w}(h_{user})$ are, respectively, the hydrostatic and wet zenith delays at the user altitude, and $m_h(\varepsilon)$ and $m_w(\varepsilon)$ are the hydrostatic and wet mapping functions, respectively.

C.4.1 Mapping Zenith Delays to Target Altitude

The hydrostatic and wet zenith delays can be determined based on numerical weather predictions or some other meteorological data. Parameters for the troposphere zenith delay model are then determined by e.g. least-squares-fit of the computed zenith delay profiles. The model parameters are referred to the reference altitude h_{ref} . The zenith delays can be scaled to the user altitude as follows:

$$\Delta_{h,z}(h_{user}) = zh_0(h_{ref}) \cdot exp(-e_h \cdot (h_{user} - h_{ref}))$$

$$\Delta_{\rm w,z} (h_{\rm user}) = zw_0(h_{\rm ref}) \cdot \exp(-e_{\rm w} \cdot (h_{\rm user} - h_{\rm ref}))$$

where $\Delta_{\rm h,z}({\rm h_{user}})$ is hydrostatic and $\Delta_{\rm w,z}({\rm h_{user}})$ wet zenith delays in meters at the user altitude $h_{\it user}$. The user altitude h_{user} is calculated with respect to the nominal sea level. The terms $zh_0(h_{ref})$ and $zw_0(h_{ref})$ are the hydrostatic and wet zenith delays at the reference altitude given in the IE OMA-LPPe-AGNSS-LocalTroposphereDelayTimeElement. Finally, the

Onen Mobile Alliance I td **Rights** Reserved. [OMA-Template-Spec-20100101-II terms e_h and e_w are the exponential fit parameters for the hydrostatic and wet zenith delays.

C.4.1.1 Gradient Parameters

The total tropospheric slant delay can be considered as a combination of the azimuthally symmetric and asymmetric parts. Consequently, the notation for the neutral delay becomes

$$\Delta(\varepsilon, \phi, h_{user}) = \Delta_{z,h}(h_{user})m_h(\varepsilon) + \Delta_{z,w}(h_{user})m_w(\varepsilon) + m_a(\varepsilon)\cot\varepsilon[G_N\cos\phi + G_E\sin\phi]$$

where the tropospheric delay is first modelled into zenith direction and then projected into the direction of the satellite using a mapping function that is not only a function of the elevation angle, but also of azimuth angle ϕ , the angle counted clockwise from the true north. The m_a , which is a specific mapping function for the gradient terms can be chosen equal to m_h . The asymmetric components are determined by a horizontal gradient model, where G_N and G_E are the path delay gradient parameters in the North and East direction, respectively, from the IE OMA-LPPe-AGNSS-LocalTroposphereDelayTimeElement. These terms describe the total horizontal gradients, including both hydrostatic and wet components.

Horizontal gradients in the refractivity field result from pressure, temperature, and humidity gradients. Path delay exhibits thus both hydrostatic and wet gradients, though of different spatial scales and temporal correlation. Gradient parameters can be modelled either deterministically or stochastically as random walks in the estimation algorithm. Typically gradients are smaller than 1mm in zenith direction, which translates to a delay of a few centimeters at 10 degrees elevation. The importance of accounting for the azimuthal asymmetry increases, when the satellite elevation angle mask, i.e. the minimum elevation angle from which the measurements are accepted, decreases. This is because then the distance travelled in the troposphere increases.

C.4.2 Mapping Function

The tropospheric delay in the direction of zenith is scaled to lower elevation angles by using a mapping function defined by:

$$m(\varepsilon) = \frac{\Delta(\varepsilon)}{\Delta_z},$$

where ε is the elevation angle of the observed satellite from the horizon, $m(\varepsilon)$ is the mapping function, Δ_z is the zenith delay and $\Delta(\varepsilon)$ the slant delay. Δ_z is either computed from the surface parameters in the IE *OMA-LPPe-AGNSS-LocalSurfaceParameterList* or given as a parameter in the IE *OMA-LPPe-AGNSS-LocalTroposphereDelay*.

The approach taken here assumes a horizontally stratified atmosphere with separated mapping functions for the hydrostatic and the wet part. The total slant delay thus becomes:

$$\Delta(\varepsilon, h_{user}) = \Delta_{zh}(h_{user}) \cdot m_h(\varepsilon) + \Delta_{zw}(h_{user}) \cdot m_w(\varepsilon)$$

where the mapping functions are presented in the continued fraction expansion form proposed by Herring (Herring, T.A. 1992. Modeling Atmospheric Delays in the Analysis of Space Geodetic Data. In proceedings of the Symposium: Refraction of the Transatmospheric Signals in Geodesy, Hague, The Netherlands):

$$m(\varepsilon) = \frac{1 + \frac{a}{1 + \frac{b}{1 + c}}}{\sin(\varepsilon) + \frac{a}{\sin(\varepsilon) + \frac{b}{\sin(\varepsilon) + c}}}$$

Three coefficients a, b, and c are enough to map zenith delays down to elevations of 3 degrees. The values for the hydrostatic and wet mapping functions can be derived from numerical weather prediction (NWP) models. The mapping function is independent of the target altitude.

The mapping function m_h is obtained using the mapping function parameters ah, bh and ch from the IE OMA-LPPe-AGNSS-MappingFunctionParameters. Likewise, m_w is obtained using the mapping function parameters aw, bw and cw from the IE OMA-LPPe-AGNSS-MappingFunctionParameters.

C.5 Satellite body-fixed coordinate frame

The satellite body fixed coordinate frame is defined as follows:

$$e_z = -\frac{\underline{r_{sat}}}{\left\|\underline{r_{sat}}\right\|}, \ \underline{e_y} = \frac{\underline{e_z \times e_{sun}}}{\left\|\underline{e_z} \times \underline{e_{sun}}\right\|}, \ \underline{e_x} = \frac{\underline{e_y} \times \underline{e_z}}{\left\|\underline{e_y} \times \underline{e_z}\right\|},$$

where $\underline{e_{sun}} = \frac{\underline{r_{sun}} - \underline{r_{sat}}}{\|\underline{r_{sun}} - \underline{r_{sat}}\|}$ is the unit vector from the satellite to the sun. The vectors $\underline{r_{sun}}$ and $\underline{r_{sat}}$ are the sun and satellite positions in Earth-centered reference frame.

Figure 14 shows the resulting Satellite-fixed coordinate system. The unit vector e_z points from the satellite center of mass to the center of the Earth. The unit vector $\underline{e_y}$ is perpendicular to both e_z and $\underline{e_{sun}}$. The $\underline{e_y}$ thus (righ-hand convention) points away from the plane. Finally, $\underline{e_x}$ is perpendicular to both e_y and e_z and thus lies in the plane.

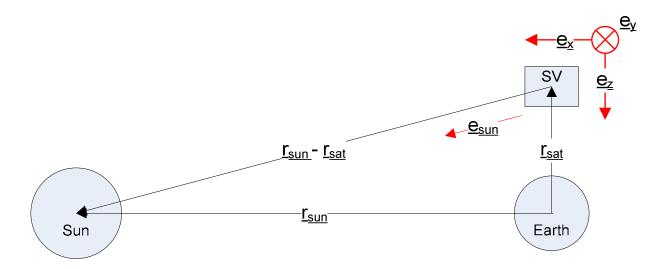


Figure 14: Satellite-fixed coordinate system

C.6 Navigation Degradation Models

C.6.1 Clock model Degradation Model

The clock model degradation at time t is modelled with the first-order polynomial

$$RMS_{CLOCK}(t) = cRMS_0 + cRMS_1(t - t_{oe})$$
,

where t_{oe} is the time of ephemeris given in the Navigation Model parameters.

C.6.2 Orbit Model Degradation Model

The orbit model degradation at time t is modelled with the first-order polynomial

$$RMS_{ORBIT}(t) = oRMS_0 + oRMS_1(t - t_{oe}),$$

where t_{oe} is the time of ephemeris given in the Navigation Model parameters.

C.7 Solar radiation pressure

The acceleration a_{solar} due to the solar radiation experienced by the SV can be computed from

$$a_{solar} \sim P_{solar} \cdot (eA)_{eff} \cdot \frac{1}{m}$$

where P_{solar} is the solar radiation intensity at the Earth orbit, and $(eA)_{eff}$ the effective combined reflectivity and area. Lastly, m is the SV mass.

C.8 CRC16-IBM

The CRC16-IBM is calculated from an array of bytes using the polynomial $x^{16}+x^{15}+x^2+1$. The following code (in C) shows the reference implementation for calculating the CRC16-IBM.

```
#define WIDTH 16 /* Width of polynomial */
#define POLY 0x8005 /* Polynomial Bit #16 is set and hidden */
#define BYTE_BITS 8 /* Number of bits in byte */
#define TABLE SIZE (1 << BYTE BITS) /* Size of table */
#define MSB MASK (1 << (WIDTH - 1)) /* Mask for high order bit in a word */
/* Table generated by 'crc16init()' */
typedef uint16 Crc16;
static Crc16 table[TABLE_SIZE];
/* Initializes the table. Should be called once before the first call to 'crc16()' */
void crc16init(void)
               {
               Crc16 i;
               int j;
               for(i = 0; i < TABLE SIZE; ++i)
                   Crc16 val = i \ll (WIDTH - BYTE BITS);
                   for (j = 0; j < BYTE\_BITS; ++j)
                                      val = (val << 1) ^ ((val & MSB_MASK) ? POLY : 0);
                   table[i] = val;
/* Calculates CRC16 of 'cnt' bytes from 'src' and returns result */
/* Initial value of CRC16 is supplied by caller in 'crc' */
 Crc16 crc16(Crc16 crc, void const* src, int cnt)
```

```
unsigned char const* s = (unsigned char const*)src;
while(cnt--)
    crc = (crc << BYTE_BITS)^ table[(crc >> (WIDTH - BYTE_BITS)) ^ *s++];
return crc;
}
```

C.9 Antenna information

LPPe allows for defining the antenna orientation with respect to the Earth-Fixed system with Euler Angles (α , β and γ).

C.9.1 Antenna reference frame

Figure 15 shows the reference coordinate system associated with the antenna. The coordinate system is defined so that the Z-axis co-incidences with the Antenna Plane normal vector and the Y-axis co-incidences with the Antenna Reference Direction. The X-axis is chosen so that the resulting X-Y-Z system is right-handed.

The plane and reference direction definitions are antenna vendor-specific.

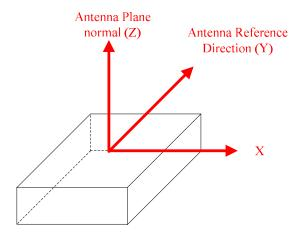


Figure 15: Antenna reference frame

C.9.2 Euler angles

Figure 16 shows the Euler Angles α , β and γ and their positive counter clock-wise directions (right-hand convention) with respect to the Earth-fixed East-North-Up right-handed coordinate system (blue axes).

The β denotes the counter-clockwise angle between the vertical direction and the antenna plane normal vector (Z). The β ranges from 0° (Vertical and Z parallel) to 180° (Vertical and Z anti-parallel).

The α denotes the counter-clockwise angle between East and Line of Nodes. The α ranges from 0° (East and Line of Nodes parallel) to 359°.

The γ denotes the counter-clockwise angle between X and Line of Nodes. The γ ranges from 0° (X and Line of Nodes

parallel) to 359°.

Line of Nodes is shown in Figure 16 as being the line of intersection for the horizontal and antenna planes. Line of Nodes is perpendicular to both Vertical and Z axes.

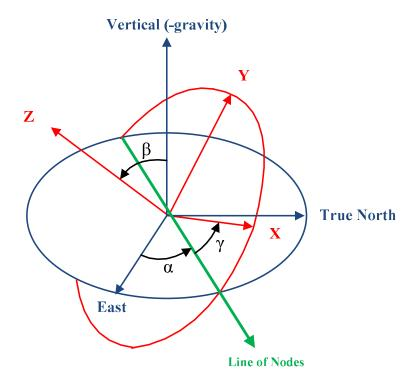


Figure 16: Euler Angles

Going from global coordinate system (East, True North, Vertical) to XYZ system in Figure 16 (extrinsic rotations):

- Rotate XYZ system about Vertical by γ . The X axis now makes angle γ with the East axis
- Rotate XYZ system about the East axis by β . The Z-axis now makes angle β with the Vertical
- Rotate XYZ system about the Vertical by α .

Alternatively, going from global coordinate system (East, True North, Vertical) to XYZ system in Figure 16 (intrinsic rotations):

- Rotate XYZ system about the Z-axis b α . The X-axis now lies on the Line of Nodes.
- Rotate XYZ system about the now-rotated X-axis b β . The Z-axis is now in its final direction. The X-axis is still on the Line of Node.
- Rotate the XYZ system about the new Z-axis by γ .

Note that in the gimbal lock situation (Z parallel or anti-parallel to β) the values of α and γ are not meaningful (non-

unique) by themselves, but one considers the value of $\alpha + \gamma$ (when Z parallel to β) or $\alpha - \gamma$ (when Z anti-parallel to β), which are uniquely defined, respectively.

Appendix D. Example flows (informative)

- D.1 Exemplary periodic data flows
- D.1.1 CCP Assistance Data Transfer procedure nominal case

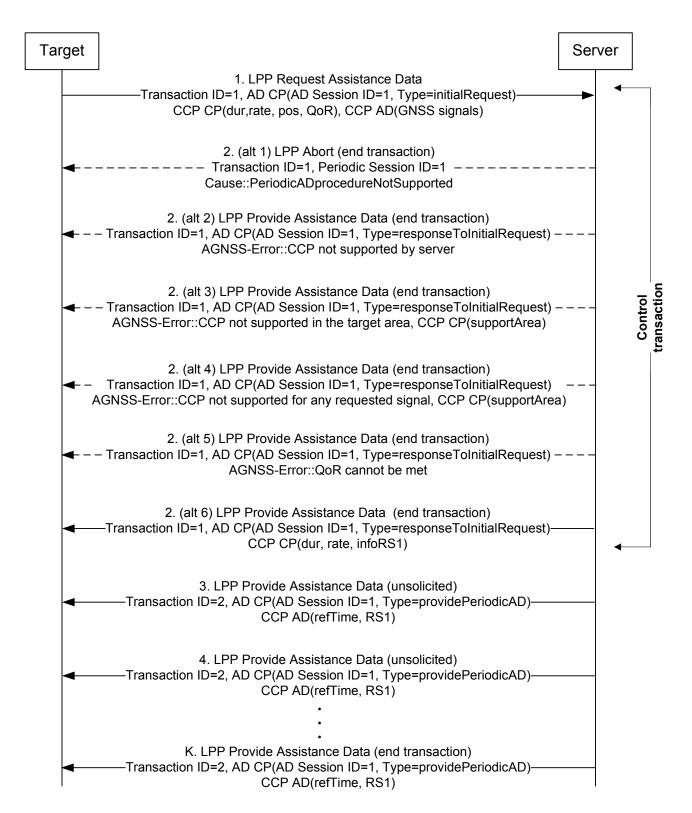


Figure 17: Assistance data transfer – nominal case

1. The target requests for the periodic AD and within that CCP assistance. The request contains the Periodic AD session ID in the AD control parameters (AD CP) and the requested duration, rate, QoR (quality-of-reference-

station) and the target position in the CCP-specific control parameters (CCP CP). Furthermore, the generic part of the AGNSS AD request carries the information for which GNSS signals the CCP AD is being requested.

The Periodic AD session ID (1 in this flow) in the AD CP allows for modifying the periodic AD session parameters (stopping, changing duration and rate of delivery) as well as changing reference stations within the CCP assistance session. The Periodic AD session ID binds the messaging associated with the single Periodic AD session together by making the Periodic AD session-related message exchange independent of the LPP transaction handling.

- 2. (alternative 1) In case the server does not support periodic AD, the server shall abort the ongoing procedure.
- 2. (alternative 2) In case the server does not support CCP assistance, the server shall send back LPP Provide Assistance Data with AGNSS error code "CCP not supported by server". The transaction gets terminated.
- 2. (alternative 3) In case the server does not support CCP assistance for the target area, the server shall send back LPP Provide Assistance Data with AGNSS error code "CCP not supported in the target area" as well as the CCP support area assistance. The transaction gets terminated.
- 2. (alternative 4) In case the server cannot provide the target with a CCP assistance for any requested GNSS signal, the server shall send back LPP Provide Assistance Data with AGNSS error code "CCP not supported for any requested signal". The transaction gets terminated.
- (alternative 5) In case the server cannot provide the target with a CCP assistance at the requested QoR, the server shall send back LPP Provide Assistance Data with AGNSS error code "QoR cannot be met". The transaction gets terminated
- 2. (alternative 6) The server sends LPP Provide AD message with the AD CP as well as the CCP-specific control parameters (CCP CP) in the common part of the AGNSS AD. The AD CP carries the periodic AD session ID. In the CCP CP the server provides back at least the duration, rate and information on the reference station RS1 for which CCP AD will be provided. The duration and rate may or may not be the same as requested. In case multi-reference support is indicated (in the capabilities), the server may provide CCP AD also for multiple reference stations.
- 3. Server starts to provide periodic CCP AD to the target for RS1. The common CCP AD carries the reference time and the generic CCP AD the assistance for the GNSS signals and for the reference stations in use.

The actual CCP AD is provided to the target in a new transaction (ID=2). The AD session ID stays at ID=1.

- 4. The server continues to provide the target with periodic CCP AD.
- K. Periodic session terminates, when the duration of the session expires.

D.1.2 CCP Assistance Data Transfer procedure – session abort by target/server

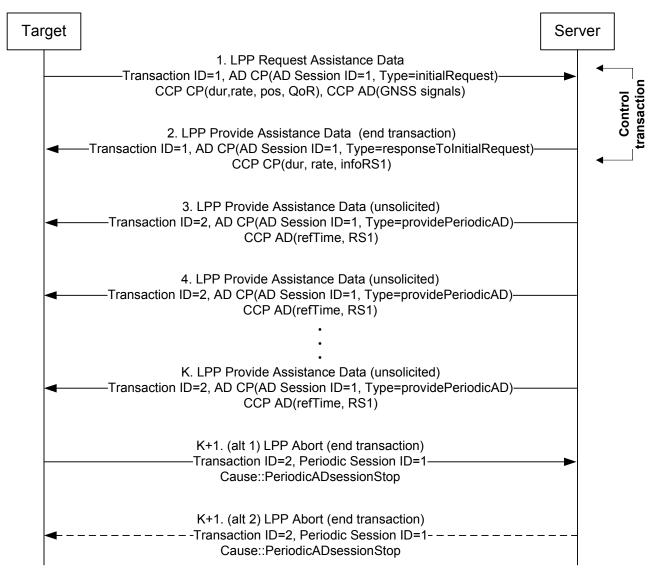
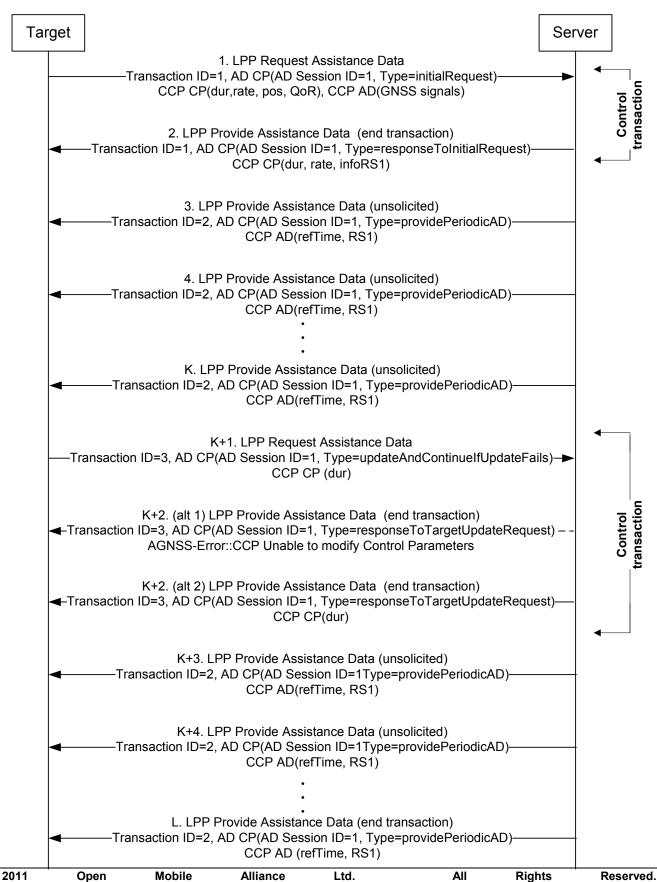


Figure 18: CCP assistance data transfer - session stop

- 1 4. As in the previous flow.
- K. The server continues to provide the target with periodic CCP AD.
- K+1. (alt 1) The target aborts the session prematurely.
- K+1. (alt 2) The server aborts the session prematurely.

D.1.3 CCP Assistance Data Transfer procedure - session modification (target)



Used with the permission of the Open Mobile Alliance Ltd. under the terms as stated in this document.

Figure 19: CCP assistance data transfer – session parameter modification (target)

- 1 K. As in the previous flow.
- K+1. The target requests the modification of the CCP CP (duration in this example). The request launches a new LPP transaction (ID=3), but the period AD session ID does not change (ID=1).
- K+2. (alt 1) In case the server is unable to modify the CCP CP, the server shall return the error code "Unable to modify control parameters".
 - Note that in case the target had indicated "updateAndAbortIfUpdateFails" the provision of AD would have been aborted by server without any further Provide AD (or Abort/Error) messages.
- K+2. (alt 2) The server sends LPP Provide AD message with the modified CCP Control Parameter (duration). The modified duration may or may not be the same as requested by the target.
- K+3. The server continues to provide the target with periodic CCP AD in the transaction with ID=2 and periodic session ID=1.
- K+4. The server continues to provide the target with periodic CCP AD in the transaction with ID=2 and periodic session ID=1.
- L. The session terminates, when the duration expires.

Reserved.

D.1.4 CCP Assistance Data Transfer procedure - session modification (server)

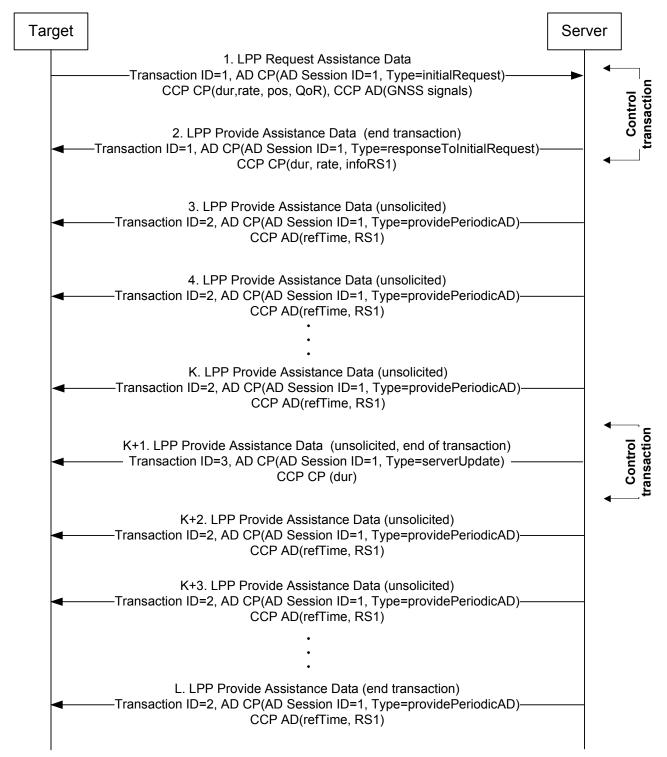
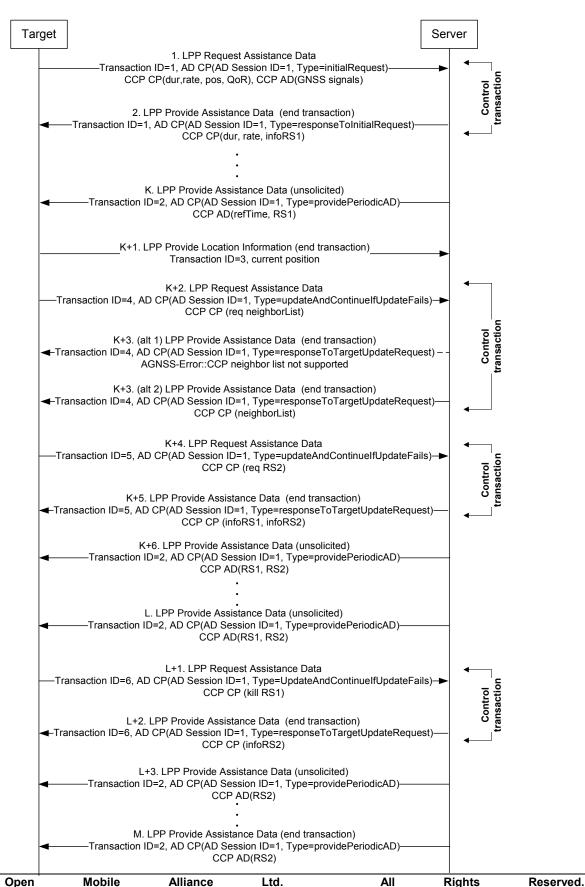


Figure 20: CCP assistance data transfer – session parameter modification (server)

- 1 K. As in the previous flow.
- K+1. The server sends LPP Provide AD message with the new CCP Control Parameters (duration in this example). The new duration overrides the previous duration.
 - The new duration is provided in a new LPP transaction (ID=3), but the periodic AD session ID does not change (ID=1).
- K+2. The server continues to provide the target with periodic CCP AD in the transaction with ID=2 and periodic AD session ID=1.
- K+3. The server continues to provide the target with periodic CCP AD in the transaction with ID=2 and periodic AD session ID=1.
- L. The session terminates, when the duration expires.

D.1.5 CCP Assistance Data Transfer procedure - change of reference station



Used with the permission of the Open Mobile Alliance Ltd. under the terms as stated in this document.

2011

Figure 21: CCP assistance data transfer – change of reference station

- 1 K. As in the previous flow
- K+1. The target provides its current location to the server in the new transaction with ID=3
- K+2. The target request for the neighbor list in the new transaction with ID=4
- K+3. (alternative 1) The server indicates that the neighbor list is not supported. The session continues, but the target does not obtain the neighbor list. Note that in the further steps shown it is assumed that the target did receive the neighbor list, i.e. the rest of the call flow assumes alternative 2 in the step K+3.

Note that in case the target had indicated "updateAndAbortIfUpdateFails" the provision of AD would have been aborted by server without any further Provide AD (or Abort/Error) messages.

- K+3. (alternative 2) The server provides the neighbor list
- K+4. The target request for CCP AD for the RS2 in the new transaction with ID=5
- K+5. The server provides the reference station information for the RS1 and RS2. This indicates that the server starts provide AD for the both reference stations.

Note that the call flow assumes that the AD update request is a successful one. See D.1.6 for a failure case.

K+6. The server provides CCP AD for RS1 and RS2

(target performs operations required to change the reference station)

- L. The server provides CCP AD for RS1 and RS2
- L+1. The target request for killing the CCP AD delivery for the RS1 in the new transaction with ID=6
- L+2. The server confirms the change by providing the RS information only for the RS2 in the CCP CP
- L+3. The server provides CCP AD for RS2 in the transaction with ID=2. The periodic AD session ID has stayed the same throughout the session.
- M. The periodic AD assistance session terminates, when the duration expires.

D.1.6 CCP Assistance Data Transfer procedure - change of reference station (fail)

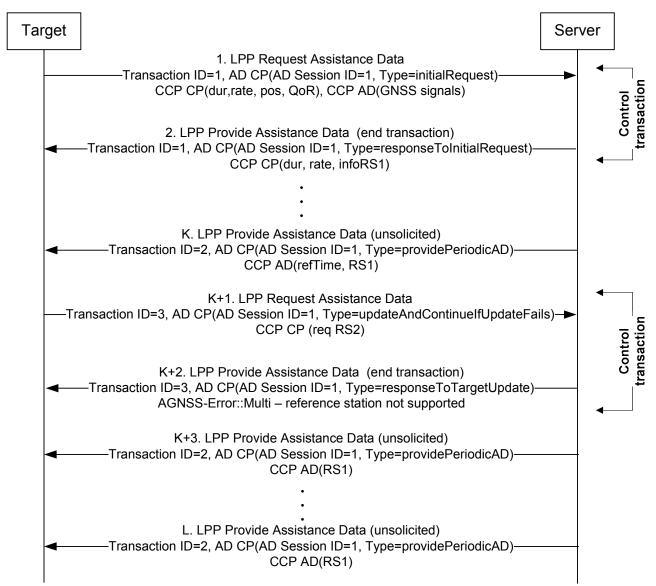


Figure 22: CCP assistance data transfer - failure in the change of reference station

1 - K. As in the previous flow

K+1. The target request for CCP AD for RS2 in the new transaction with ID=3

Note that the target might have requested for the neighbor list as in the previous case prior to this step.

In case the neighbor list is empty, the target may still request for another reference station based on position, i.e. the empty neighbor list does not indicate that the server is not capable of providing CPP AD for multiple reference stations.

K+2. The server responds with the AGNSS-Error "multi-reference station not supported" in LPP Provide AD indicating

that the server cannot provide CCP AD for multiple reference stations at the same time.

Note that in case the target requested for the neighbor list and it was returned non-empty, the server may still be unable to provide CPP AD for multiple reference stations (see next step). In this case the target might decide to continue with the current reference station. Alternatively the target may abort the current session and start another CCP AD session based on the knowledge (from the neighbor list) that there are potential reference stations nearby.

Note that in case the target had indicated "updateAndAbortIfUpdateFails" the provision of AD would have been aborted by server without any further Provide AD (or Abort/Error) messages.

- K+3. The server continues to provide CCP AD for RS1 in the transaction with ID=1 and periodic AD session ID=1
- L. The periodic AD assistance session terminates, when the duration expires.

D.1.7 CCP Assistance Data Transfer procedure – unsolicited

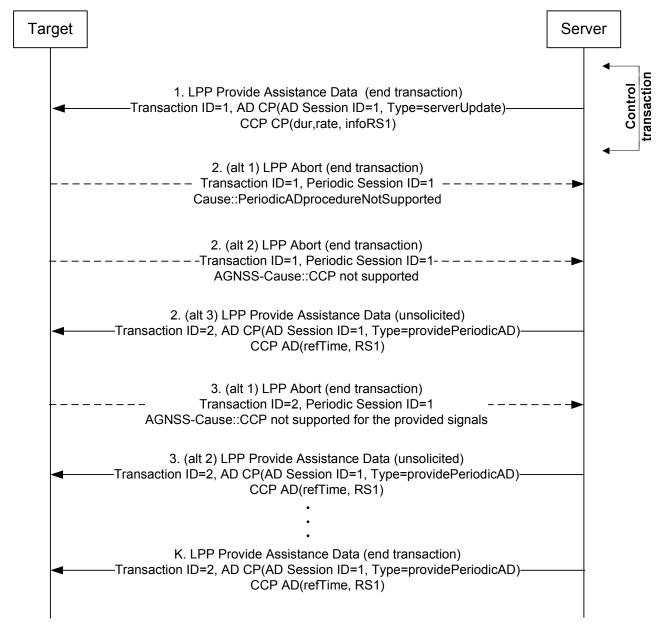


Figure 23: CCP assistance data transfer - unsolicited

- 1. The server sends LPP Provide AD message with the Periodic AD control parameters (AD CP) as well as the CCP-specific control parameters (CCP CP).
- 2. (alternative 1) The target aborts the session, because the target does not support periodic AD procedure.
- 2. (alternative 2) The target aborts the session, because the target does not support CCP AD.
- 2. (alternative 3) Server starts to provide periodic CCP AD to the target for RS1.
- 3. (alternative 1) The target aborts the session, because the target does not support CCP AD for the provided

GNSSs/signals

- 3. (alternative 2) Server provides periodic CCP AD to the target for RS1
- K. Periodic session terminates, when the duration of the session expires.

D.2 Periodic High Accuracy GNSS examples

D.2.1 Nominal case

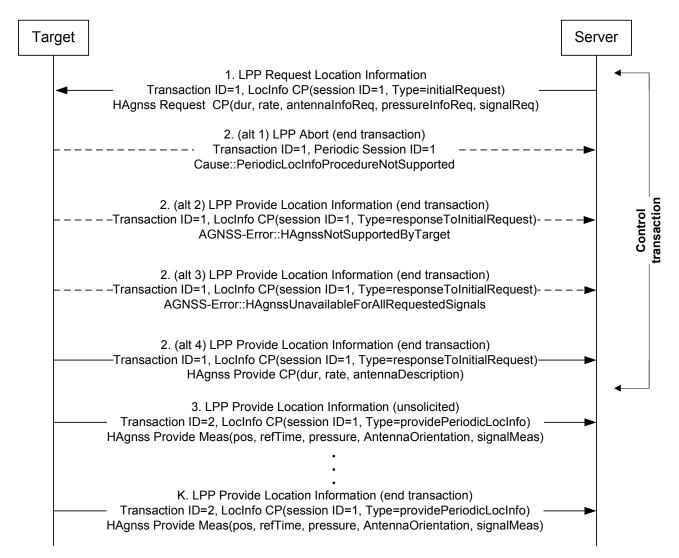


Figure 24: Periodic HA GNSS – nominal case

1. The server requests the periodic HA GNSS measurements from the target. The common part of the Location Information request carries the periodic session ID, which stays the same throughout the HA GNSS session.

Alliance 2011 Open Mobile I td **Rights** Reserved. The HA GNSS CP (Control Parameter) request carries the requested duration of the session, rate of the measurement deliveries, information if pressure information is to be provided and GNSS signals requested. Moreover, the request also defines if the antenna information is to be provided.

- 2. (alternative 1) In case the target does not support periodic Location Information delivery, the target shall abort the session by the cause "Periodic Location Information Procedure Not Supported".
- (alternative 2) In case the target does not support HA GNSS, the target shall reply with the AGNSS Error "HA GNSS Not Supported By Target". The session gets terminated without further message exchange.
- 2. (alternative 3) In case the target does not support HA GNSS for any requested GNSS signal, the target shall reply with AGNSS Error "HA GNSS not unavailable for all requested signals". The session gets terminated without further message exchange.
- 2. (alternative 4) In case the target can support the request the HA GNSS CP provide IE carries the confirmation for the duration of the session and the rate of the message deliveries. The duration and rate may or may not be the same as requested. In case antenna description was requested and supported, it shall be provided in the provide CP.
- 3. The target starts to provide Periodic Location Information messages from the server to the target in a new (unsolicited) transaction with ID=2. The provide message carry at least the signal measurements. The pressure information is carried, if requested and supported. The position and reference time information is carried unless forbidden by the LPP proper AGNSS measurement control. The antenna orientation information is provided, if requested and supported.
- K. The session terminates, when the duration expires.

D.2.2 Server-side session modification

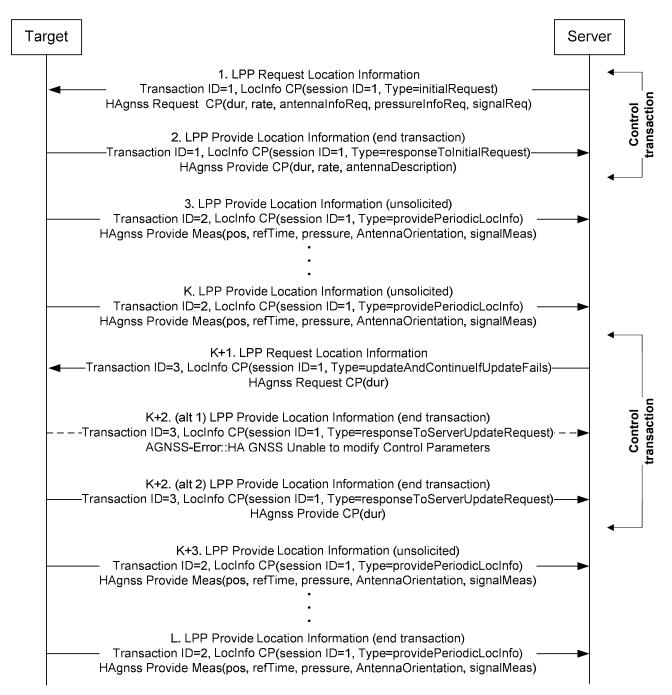


Figure 25: Periodic HA GNSS - nominal case

- 1 3. As in the previous flow.
- K. The target continues to provide periodic HA GNSS measurements to the server according to the control parameters.
- K+1. The server requests for a new duration for the periodic HA GNSS in HA GNSS CP Request. The request launches a new transaction with ID=3.

- K+2. (alternative 1) In case the target cannot update the HA GNSS CP, the target shall reply with the error code "Unable to Modify Control Parameters". The session continues without abruption, because the server indicated in the request "Continue If Update Fails". In case, however, the server indicated "Abort If Update Fails" then the target would have aborted the session without further messages to the server.
- K+2. (alternative 2) The target confirms the new duration in the HA GNSS CP Provide. The duration may or may not be the same as requested by the server.
- K+3. The target continues to provide HA GNSS measurements to the server in the transaction with ID=2 according to the updated control parameters.
- L. The session terminates, when the duration expires.

D.2.3 Target/server-side abort

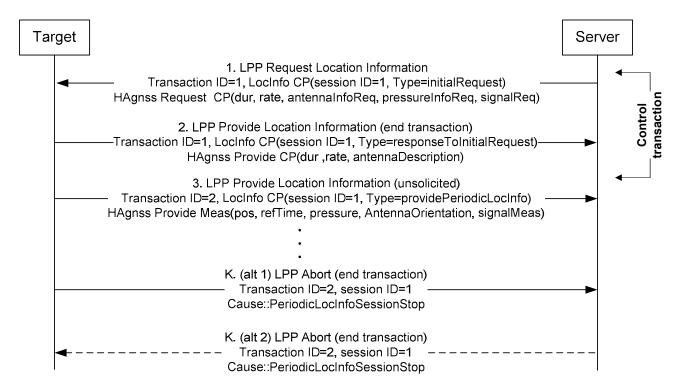


Figure 26: Periodic HA GNSS - abort

- 1 3. As in the previous flow.
- K. (alternative 1) The target aborts the session with the cause Periodic Location Information Session Stop
- K. (alternative 2) The server aborts the session with the cause Periodic Location Information Session Stop

D.3 Periodic wide area ionosphere corrections procedure

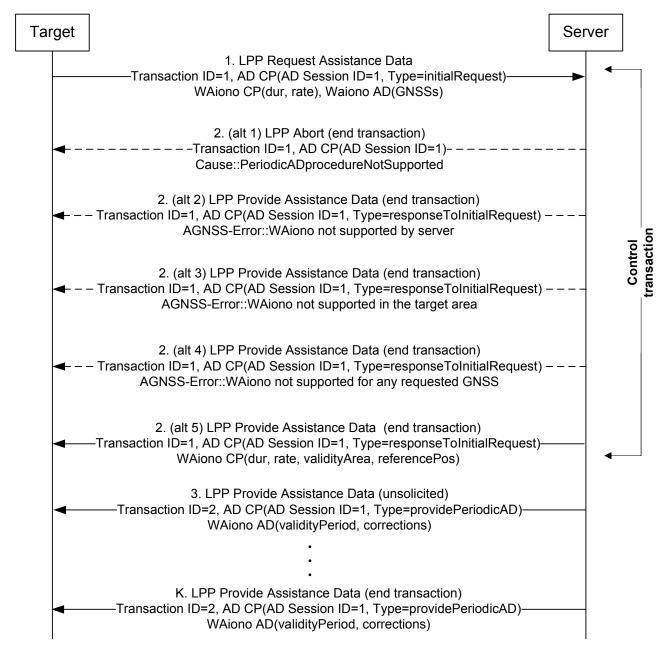


Figure 27: Periodic procedure in the context of wide area ionosphere surface corrections

- 1. The target requests for the periodic AD for WA Ionosphere Surface AD. The request contains the requested WA Iono Control Parameters (duration, rate) and the list of GNSSs for which the corrections are being requested for.
- 2. (alternative 1) In case the server does not support periodic AD, the server shall abort the ongoing procedure.
- 2. (alternative 2) In case the server does not support WA Ionosphere Surface assistance, the server shall send back LPPe Provide Assistance Data with AGNSS error code "WA iono not supported by server". The transaction gets terminated.

- 2. (alternative 3) In case the server does not support WA Ionosphere Surface assistance for the target area, the server shall send back LPPe Provide Assistance Data with AGNSS error code "WA iono not supported in the target area". The transaction gets terminated.
- 2. (alternative 4) In case the server cannot provide the target with WA Ionosphere Surface assistance for any requested GNSS, the server shall send back LPP Provide Assistance Data with AGNSS error code "WA iono not supported for any requested GNSS". The transaction gets terminated.
- 2. (alternative 5) The server sends LPP Provide AD message with the WA Iono Control. The first message carries the duration, rate, validity area and the model reference position. Note that the duration and/or rate may or may not be the same as requested by the target.
 - All the control parameters may be updated in a later phase either unsolicited by server or based on the target request using the periodic AD update procedure.
- 3. Server starts to provide periodic WA Ionosphere Surface AD to the target. The actual WA Ionosphere Surface AD is provided to the target in a new transaction (ID=2). The AD session ID stays at ID=1.
- K. Periodic session terminates, when the duration of the session expires.