

# LPP Extensions Specification Candidate Version 1.0 – 14 Jul 2016

**Open Mobile Alliance** OMA-TS-LPPe-V1\_0-20160714-C

Use of this document is subject to all of the terms and conditions of the Use Agreement located at http://www.openmobilealliance.org/UseAgreement.html.

Unless this document is clearly designated as an approved specification, this document is a work in process, is not an approved Open Mobile Alliance<sup>TM</sup> specification, and is subject to revision or removal without notice.

You may use this document or any part of the document for internal or educational purposes only, provided you do not modify, edit or take out of context the information in this document in any manner. Information contained in this document may be used, at your sole risk, for any purposes. You may not use this document in any other manner without the prior written permission of the Open Mobile Alliance. The Open Mobile Alliance authorizes you to copy this document, provided that you retain all copyright and other proprietary notices contained in the original materials on any copies of the materials and that you comply strictly with these terms. This copyright permission does not constitute an endorsement of the products or services. The Open Mobile Alliance assumes no responsibility for errors or omissions in this document.

Each Open Mobile Alliance member has agreed to use reasonable endeavors to inform the Open Mobile Alliance in a timely manner of Essential IPR as it becomes aware that the Essential IPR is related to the prepared or published specification. However, the members do not have an obligation to conduct IPR searches. The declared Essential IPR is publicly available to members and non-members of the Open Mobile Alliance and may be found on the "OMA IPR Declarations" list at <a href="http://www.openmobilealliance.org/ipr.html">http://www.openmobilealliance.org/ipr.html</a>. The Open Mobile Alliance has not conducted an independent IPR review of this document and the information contained herein, and makes no representations or warranties regarding third party IPR, including without limitation patents, copyrights or trade secret rights. This document may contain inventions for which you must obtain licenses from third parties before making, using or selling the inventions. Defined terms above are set forth in the schedule to the Open Mobile Alliance Application Form.

NO REPRESENTATIONS OR WARRANTIES (WHETHER EXPRESS OR IMPLIED) ARE MADE BY THE OPEN MOBILE ALLIANCE OR ANY OPEN MOBILE ALLIANCE MEMBER OR ITS AFFILIATES REGARDING ANY OF THE IPR'S REPRESENTED ON THE "OMA IPR DECLARATIONS" LIST, INCLUDING, BUT NOT LIMITED TO THE ACCURACY, COMPLETENESS, VALIDITY OR RELEVANCE OF THE INFORMATION OR WHETHER OR NOT SUCH RIGHTS ARE ESSENTIAL OR NON-ESSENTIAL.

THE OPEN MOBILE ALLIANCE IS NOT LIABLE FOR AND HEREBY DISCLAIMS ANY DIRECT, INDIRECT, PUNITIVE, SPECIAL, INCIDENTAL, CONSEQUENTIAL, OR EXEMPLARY DAMAGES ARISING OUT OF OR IN CONNECTION WITH THE USE OF DOCUMENTS AND THE INFORMATION CONTAINED IN THE DOCUMENTS.

© 2016 Open Mobile Alliance All Rights Reserved.

Used with the permission of the Open Mobile Alliance under the terms set forth above.

# **Contents**

1. SC	COPE	12
2. RI	EFERENCES	13
2.1	Normative References	
2.2	INFORMATIVE REFERENCES.	
	ERMINOLOGY AND CONVENTIONS	
3.1	CONVENTIONS	
3.1	DEFINITIONS	
3.3	ABBREVIATIONS	
	TRODUCTION	
4.1	Version 1.0	
4.1	VERSION 1.U	
	PPE FUNCTIONALITY	
5.1 5.2	INTEGRATION WITH 3GPP LPPLPPE PROCEDURES	
	2.1 Periodic/Triggered Assistance Data Transfer with Update	
	5.2.1.1 Initiating and Terminating the Procedure	
	5.2.1.2 Target Update	
	5.2.1.3 Server Update	
	2.2 Periodic/Triggered Location Information Transfer with Update	
	5.2.2.1 Initiating and Terminating the Procedure	
	5.2.2.2       Server Update         5.2.2.3       Target Update	
	2.3 Segmented Assistance Data Transfer	
	5.2.3.1 Basic Procedure	
	5.2.3.2 Procedure with Resume Capability	
	2.4 Segmented Location Information Transfer	
	5.2.4.1 Basic Procedure	
5.3	5.2.4.2 Procedure with Resume Capability	
	FORMATION ELEMENT ABSTRACT SYNTAX DEFINITION	
6.1	GENERAL	
6.2	LPPE MESSAGE EXTENSION	
6.2	2.1 LPP data type imports	
6.3	MESSAGE EXTENSION IES	
<b>0.3</b> 6.3		
6.3	1 1	
6.3	<u>.</u>	
6.3	*	
6.3		
6.3	3.6 Provide Location Information	
6.3		
6.3		
6.4	LPPE COMMON IES	
6.4		
	<ul> <li>OMA-LPPe-AssistanceContainer-DataSerialNumber</li> <li>OMA-LPPe-AssistanceContainerID</li> </ul>	
	<ul><li>OMA-LPPe-AssistanceContainerID</li><li>OMA-LPPe-AssistanceContainerProvideList</li></ul>	
	- OMA-LPPe-AssistanceContainerRequestList	
-	– OMA-LPPe-CellLocalIdGERAN	44
-	- OMA-LPPe-CellNonUniqueIdGERAN	
-	- OMA-LPPe-CharArray	
	<ul><li>OMA-LPPe-CivicLocation</li><li>OMA-LPPe-Duration</li></ul>	
	1 v 2 m mm m m m m m m m m m m m m m m m	

	OMA-LPPe-FixedAccessTypes	
_	OMA-LPPe-HighAccuracy3Dposition	46
_	OMA-LPPe-HighAccuracy3Dvelocity	49
_	OMA-LPPe-LocationInformationContainerID	
_	OMA-LPPe-LocationInformationContainer	
_	OMA-LPPe-LocationInformationContainerRequest	
	OMA-LPPe-MapDataReference	
	OMA-LPPe-Orientation	
_		
_	OMA-LPPe-ReferencePoint	
_	OMA-LPPe-ReferencePointUniqueID	
_	OMA-LPPe-RelativeLocation	
_	OMA-LPPe-Session-ID	
_	OMA-LPPe-Uri	
_	OMA-LPPe-ValidityArea	59
_	OMA-LPPe-ValidityPeriod	
_	OMA-LPPe-VendorOrOperatorAssistanceDataIdentifier	60
_	OMA-LPPe-VendorOrOperatorID	
_	OMA-LPPe-WirelessAccessTypes	
_	OMA-LPPe-WLAN-AP-ID	
	OMA-LPPe-WLAN-AP-Type	
_	OMA-LPPe-WLAN-AP-Type-List	
_		
_	OMA-LPPe -WLANFemtoCoverageArea	
6.4.2	6	
_	OMA-LPPe-CommonIEsRequestCapabilities	
_	OMA-LPPe-CommonIEsProvideCapabilities	66
_	OMA-LPPe-CommonIEsRequestAssistanceData	70
_	OMA-LPPe-CommonIEsProvideAssistanceData	72
_	OMA-LPPe-CommonIEsRequestLocationInformation	
_	OMA-LPPe-CommonIEsProvideLocationInformation	
_	OMA-LPPe-CommonIEsAbort	81
	OMA-LPPe-CommonIEsError	
<i>(</i>	POSITIONING METHOD IES	
<b>6.5</b> ]		
1	A CONTROL DE LILLE LE	
6.5.1		
	5.1.1 AGNSS Assistance Data	82
	5.1.1 AGNSS Assistance DataOMA-LPPe-AGNSS-ProvideAssistanceData	82 82
	5.1.1 AGNSS Assistance Data	82 82
	5.1.1 AGNSS Assistance Data OMA-LPPe-AGNSS-ProvideAssistanceData OMA-LPPe-AGNSS-CommonAssistData	82 82 82
6.5 - - -	5.1.1 AGNSS Assistance Data	82 82 82 83
6.5 - - -	5.1.1 AGNSS Assistance Data	
6.5 - - -	5.1.1 AGNSS Assistance Data	
6.5 - - -	5.1.1 AGNSS Assistance Data	
6.5 - - -	5.1.1 AGNSS Assistance Data	
6.5 - - -	5.1.1 AGNSS Assistance Data	
6.5 - - -	5.1.1 AGNSS Assistance Data	
6.5 - - -	5.1.1 AGNSS Assistance Data	
6.5 - - -	5.1.1 AGNSS Assistance Data	
6.5 - - -	5.1.1 AGNSS Assistance Data	
6.5 - - -	5.1.1 AGNSS Assistance Data	
6.5 - - -	5.1.1 AGNSS Assistance Data	
6.5 - - -	5.1.1 AGNSS Assistance Data	
6.5 - - -	5.1.1 AGNSS Assistance Data	
6.5 - - -	5.1.1 AGNSS Assistance Data	
6.5 - - -	5.1.1 AGNSS Assistance Data  OMA-LPPe-AGNSS-ProvideAssistanceData  OMA-LPPe-AGNSS-CommonAssistData  OMA-LPPe-AGNSS-GenericAssistData  5.1.2 AGNSS Assistance Data Elements  OMA-LPPe-AGNSS-IonosphericModel  OMA-LPPe-AGNSS-LocalKlobucharModelList  OMA-LPPe-AGNSS-IonoStormIndication  OMA-LPPe-AGNSS-WideAreaIonoSurfaceControlParametersProvide  OMA-LPPe-AGNSS-WideAreaIonoSurfaceCommon  OMA-LPPe-AGNSS-WideAreaIonoSurfacePerSVlist  OMA-LPPe-AGNSS-TroposphereModel  OMA-LPPe-AGNSS-LocalTroposphereDelayList  OMA-LPPe-AGNSS-LocalSurfaceParametersList  OMA-LPPe-AGNSS-MappingFunctionParameters  OMA-LPPe-AGNSS-AltitudeAssistanceList  OMA-LPPe-AGNSS-SolarRadiation  OMA-LPPe-AGNSS-MechanicsForAllSVs	
6.5 - - -	5.1.1 AGNSS Assistance Data  OMA-LPPe-AGNSS-ProvideAssistanceData  OMA-LPPe-AGNSS-CommonAssistData  OMA-LPPe-AGNSS-GenericAssistData  5.1.2 AGNSS Assistance Data Elements  OMA-LPPe-AGNSS-IonosphericModel.  OMA-LPPe-AGNSS-LocalKlobucharModelList  OMA-LPPe-AGNSS-IonoStormIndication.  OMA-LPPe-AGNSS-WideAreaIonoSurfaceControlParametersProvide.  OMA-LPPe-AGNSS-WideAreaIonoSurfaceCommon  OMA-LPPe-AGNSS-WideAreaIonoSurfacePerSVlist.  OMA-LPPe-AGNSS-WideAreaIonoSurfacePerSVlist.  OMA-LPPe-AGNSS-LocalTroposphereModel.  OMA-LPPe-AGNSS-LocalToposphereDelayList  OMA-LPPe-AGNSS-LocalSurfaceParametersList  OMA-LPPe-AGNSS-AltitudeAssistanceList.  OMA-LPPe-AGNSS-SolarRadiation.  OMA-LPPe-AGNSS-MechanicsForAllSVs.	
6.5 - - -	5.1.1 AGNSS Assistance Data	82 82 83 83 83 83 84 85 86 87 87 88 90 91 92 93
6.5 - - -	5.1.1 AGNSS Assistance Data  OMA-LPPe-AGNSS-ProvideAssistanceData  OMA-LPPe-AGNSS-CommonAssistData  OMA-LPPe-AGNSS-GenericAssistData  5.1.2 AGNSS Assistance Data Elements  OMA-LPPe-AGNSS-IonosphericModel  OMA-LPPe-AGNSS-LocalKlobucharModelList  OMA-LPPe-AGNSS-IonostormIndication.  OMA-LPPe-AGNSS-WideAreaIonoSurfaceControlParametersProvide.  OMA-LPPe-AGNSS-WideAreaIonoSurfaceCommon  OMA-LPPe-AGNSS-WideAreaIonoSurfacePerSVlist  OMA-LPPe-AGNSS-TroposphereModel  OMA-LPPe-AGNSS-LocalTroposphereDelayList  OMA-LPPe-AGNSS-LocalSurfaceParametersList  OMA-LPPe-AGNSS-AltitudeAssistanceList  OMA-LPPe-AGNSS-AltitudeAssistanceList  OMA-LPPe-AGNSS-MechanicsForAllSVs  OMA-LPPe-AGNSS-Doss-ForAllSVs  OMA-LPPe-AGNSS-NavModelDegradationModelList  OMA-LPPe-AGNSS-NavModelDegradationModelList  OMA-LPPe-AGNSS-CCPassistCommonProvide	
6.5 - - -	5.1.1 AGNSS Assistance Data OMA-LPPe-AGNSS-ProvideAssistanceData OMA-LPPe-AGNSS-CommonAssistData OMA-LPPe-AGNSS-GenericAssistData 5.1.2 AGNSS Assistance Data Elements OMA-LPPe-AGNSS-IonosphericModel OMA-LPPe-AGNSS-IonosphericModellist OMA-LPPe-AGNSS-IonoStormIndication OMA-LPPe-AGNSS-WideAreaIonoSurfaceControlParametersProvide OMA-LPPe-AGNSS-WideAreaIonoSurfaceCommon OMA-LPPe-AGNSS-WideAreaIonoSurfacePerSVlist OMA-LPPe-AGNSS-TroposphereModel OMA-LPPe-AGNSS-LocalTroposphereDelayList OMA-LPPe-AGNSS-LocalSurfaceParametersList OMA-LPPe-AGNSS-AltitudeAssistanceList OMA-LPPe-AGNSS-AltitudeAssistanceList OMA-LPPe-AGNSS-SolarRadiation OMA-LPPe-AGNSS-DCBsForAllSVs OMA-LPPe-AGNSS-NechanicsForAllSVs OMA-LPPe-AGNSS-NechanicsForAllSVs OMA-LPPe-AGNSS-CPassistCommonProvide OMA-LPPe-AGNSS-CCPassistCommonProvide OMA-LPPe-AGNSS-CCPsupportArea	
6.5 - - -	5.1.1 AGNSS Assistance Data OMA-LPPe-AGNSS-ProvideAssistanceData. OMA-LPPe-AGNSS-CommonAssistData OMA-LPPe-AGNSS-ConericAssistData. 5.1.2 AGNSS Assistance Data Elements. OMA-LPPe-AGNSS-IonosphericModel. OMA-LPPe-AGNSS-IonosphericModellist. OMA-LPPe-AGNSS-IonoStormIndication. OMA-LPPe-AGNSS-IonoStormIndication. OMA-LPPe-AGNSS-WideAreaIonoSurfaceCommon. OMA-LPPe-AGNSS-WideAreaIonoSurfaceCommon. OMA-LPPe-AGNSS-WideAreaIonoSurfacePerSVlist. OMA-LPPe-AGNSS-TroposphereModel. OMA-LPPe-AGNSS-LocalTroposphereDelayList. OMA-LPPe-AGNSS-LocalSurfaceParametersList. OMA-LPPe-AGNSS-LocalSurfaceParametersList. OMA-LPPe-AGNSS-AltitudeAssistanceList. OMA-LPPe-AGNSS-SolarRadiation. OMA-LPPe-AGNSS-SolarRadiation. OMA-LPPe-AGNSS-MechanicsForAllSVs. OMA-LPPe-AGNSS-NavModelDegradationModelList. OMA-LPPe-AGNSS-CCPssiptortArea. OMA-LPPe-AGNSS-CCPsupportArea. OMA-LPPe-AGNSS-CCPreferenceStationList.	82 82 83 83 83 83 84 85 86 87 87 88 90 91 92 93 93 95
6.5 - - -	5.1.1 AGNSS Assistance Data OMA-LPPe-AGNSS-ProvideAssistanceData OMA-LPPe-AGNSS-CommonAssistData OMA-LPPe-AGNSS-GenericAssistData 5.1.2 AGNSS Assistance Data Elements OMA-LPPe-AGNSS-IonosphericModel OMA-LPPe-AGNSS-LocalKlobucharModelList OMA-LPPe-AGNSS-IonoStormIndication OMA-LPPe-AGNSS-WideAreaIonoSurfaceControlParametersProvide OMA-LPPe-AGNSS-WideAreaIonoSurfaceCommon OMA-LPPe-AGNSS-WideAreaIonoSurfacePerSVlist OMA-LPPe-AGNSS-WideAreaIonoSurfacePerSVlist OMA-LPPe-AGNSS-TroposphereModel OMA-LPPe-AGNSS-LocalTroposphereDelayList OMA-LPPe-AGNSS-LocalSurfaceParametersList OMA-LPPe-AGNSS-MappingFunctionParameters OMA-LPPe-AGNSS-MappingFunctionParameters OMA-LPPe-AGNSS-SolarRadiation OMA-LPPe-AGNSS-SolarRadiation OMA-LPPe-AGNSS-DCBsForAllSVs OMA-LPPe-AGNSS-DCBsForAllSVs OMA-LPPe-AGNSS-CCPassistCommonProvide OMA-LPPe-AGNSS-CCPassistCommonProvide OMA-LPPe-AGNSS-CCPreferenceStationList OMA-LPPe-AGNSS-CCPreferenceStationList OMA-LPPe-AGNSS-CCPreferenceStationList OMA-LPPe-AGNSS-CCPassistGenericProvide OMA-LPPe-AGNSS-CCPassistGenericProvide	82 82 83 83 83 83 84 85 86 87 87 88 90 91 92 93 93 95 95
6.5 - - -	5.1.1 AGNSS Assistance Data  OMA-LPPe-AGNSS-ProvideAssistanceData.  OMA-LPPe-AGNSS-CommonAssistData  OMA-LPPe-AGNSS-GenericAssistData.  5.1.2 AGNSS Assistance Data Elements.  OMA-LPPe-AGNSS-JonosphericModel.  OMA-LPPe-AGNSS-LocalKlobucharModelList.  OMA-LPPe-AGNSS-IonoStormIndication.  OMA-LPPe-AGNSS-WideArealonoSurfaceControlParametersProvide.  OMA-LPPe-AGNSS-WideArealonoSurfaceCommon.  OMA-LPPe-AGNSS-WideArealonoSurfacePerSVlist.  OMA-LPPe-AGNSS-TroposphereModel.  OMA-LPPe-AGNSS-TroposphereModel.  OMA-LPPe-AGNSS-LocalTroposphereDelayList.  OMA-LPPe-AGNSS-LocalSurfaceParametersList.  OMA-LPPe-AGNSS-MappingFunctionParameters.  OMA-LPPe-AGNSS-AltitudeAssistanceList.  OMA-LPPe-AGNSS-SolarRadiation.  OMA-LPPe-AGNSS-DCBsForAllSVs.  OMA-LPPe-AGNSS-DCBsForAllSVs.  OMA-LPPe-AGNSS-CCPassistCommonProvide.  OMA-LPPe-AGNSS-CCPassistCommonProvide.  OMA-LPPe-AGNSS-CCPreferenceStationList.  OMA-LPPe-AGNSS-CCPreferenceStationList.  OMA-LPPe-AGNSS-CCPassistGenericProvide.  OMA-LPPe-AGNSS-CCPassistGenericProvide.  OMA-LPPe-AGNSS-CCPassistGenericProvide.  OMA-LPPe-AGNSS-CCPassistGenericProvide.  OMA-LPPe-AGNSS-CCPassistGenericProvide.	
6.5	5.1.1 AGNSS Assistance Data.  OMA-LPPe-AGNSS-ProvideAssistanceData.  OMA-LPPe-AGNSS-CommonAssistData  OMA-LPPe-AGNSS-GenericAssistData  5.1.2 AGNSS Assistance Data Elements  OMA-LPPe-AGNSS-IonosphericModel.  OMA-LPPe-AGNSS-LocalKlobucharModelList  OMA-LPPe-AGNSS-IonoStormIndication.  OMA-LPPe-AGNSS-WideArealonoSurfaceControlParametersProvide.  OMA-LPPe-AGNSS-WideArealonoSurfaceCommon  OMA-LPPe-AGNSS-WideArealonoSurfacePerSVlist  OMA-LPPe-AGNSS-WideArealonoSurfacePerSVlist  OMA-LPPe-AGNSS-TroposphereModel.  OMA-LPPe-AGNSS-LocalTroposphereDelayList  OMA-LPPe-AGNSS-LocalSurfaceParametersList  OMA-LPPe-AGNSS-MappingFunctionParameters  OMA-LPPe-AGNSS-MappingFunctionParameters  OMA-LPPe-AGNSS-MappingFunctionParameters  OMA-LPPe-AGNSS-SolarRadiation.  OMA-LPPe-AGNSS-DCBsForAllSVs  OMA-LPPe-AGNSS-DCBsForAllSVs  OMA-LPPe-AGNSS-DCBsForAllSVs  OMA-LPPe-AGNSS-CCPassistCommonProvide.  OMA-LPPe-AGNSS-CCPassistCommonProvide.  OMA-LPPe-AGNSS-CCPassistGenericProvide  OMA-LPPe-AGNSS-CCPassistGenericProvide  OMA-LPPe-AGNSS-NavModelList  OMA-LPPe-AGNSS-NavModelList  OMA-LPPe-AGNSS-NavModelList  OMA-LPPe-AGNSS-NavModelList  OMA-LPPe-AGNSS-NavModel-CoordinateBased	
6.5	5.1.1 AGNSS Assistance Data OMA-LPPe-AGNSS-ProvideAssistanceData OMA-LPPe-AGNSS-CommonAssistData OMA-LPPe-AGNSS-GenericAssistData 5.1.2 AGNSS Assistance Data Elements OMA-LPPe-AGNSS-IonosphericModel OMA-LPPe-AGNSS-IonosphericModel OMA-LPPe-AGNSS-IonoStormIndication OMA-LPPe-AGNSS-WideAreaIonoSurfaceControlParametersProvide OMA-LPPe-AGNSS-WideAreaIonoSurfaceCommon OMA-LPPe-AGNSS-WideAreaIonoSurfacePerSVlist OMA-LPPe-AGNSS-WideAreaIonoSurfacePerSVlist OMA-LPPe-AGNSS-TroposphereModel OMA-LPPe-AGNSS-LocalSurfaceParametersList OMA-LPPe-AGNSS-LocalSurfaceParametersList OMA-LPPe-AGNSS-MappingFunctionParameters OMA-LPPe-AGNSS-AltitudeAssistanceList OMA-LPPe-AGNSS-SolarRadiation OMA-LPPe-AGNSS-SolarRadiation OMA-LPPe-AGNSS-DCBsForAllSVs OMA-LPPe-AGNSS-CCPassistCommonProvide OMA-LPPe-AGNSS-CCPassistCommonProvide OMA-LPPe-AGNSS-CCPassistGenericProvide OMA-LPPe-AGNSS-CCPassistGenericProvide OMA-LPPe-AGNSS-CCPassistGenericProvide OMA-LPPe-AGNSS-NavModelList OMA-LPPe-AGNSS-NavModel-LoordinateBased 5.1.3 AGNSS Assistance Data Request	
6.5	5.1.1 AGNSS Assistance Data.  OMA-LPPe-AGNSS-ProvideAssistanceData.  OMA-LPPe-AGNSS-CommonAssistData  OMA-LPPe-AGNSS-GenericAssistData  5.1.2 AGNSS Assistance Data Elements  OMA-LPPe-AGNSS-IonosphericModel.  OMA-LPPe-AGNSS-LocalKlobucharModelList  OMA-LPPe-AGNSS-IonoStormIndication.  OMA-LPPe-AGNSS-WideArealonoSurfaceControlParametersProvide.  OMA-LPPe-AGNSS-WideArealonoSurfaceCommon  OMA-LPPe-AGNSS-WideArealonoSurfacePerSVlist  OMA-LPPe-AGNSS-WideArealonoSurfacePerSVlist  OMA-LPPe-AGNSS-TroposphereModel.  OMA-LPPe-AGNSS-LocalTroposphereDelayList  OMA-LPPe-AGNSS-LocalSurfaceParametersList  OMA-LPPe-AGNSS-MappingFunctionParameters  OMA-LPPe-AGNSS-MappingFunctionParameters  OMA-LPPe-AGNSS-MappingFunctionParameters  OMA-LPPe-AGNSS-SolarRadiation.  OMA-LPPe-AGNSS-DCBsForAllSVs  OMA-LPPe-AGNSS-DCBsForAllSVs  OMA-LPPe-AGNSS-DCBsForAllSVs  OMA-LPPe-AGNSS-CCPassistCommonProvide.  OMA-LPPe-AGNSS-CCPassistCommonProvide.  OMA-LPPe-AGNSS-CCPassistGenericProvide  OMA-LPPe-AGNSS-CCPassistGenericProvide  OMA-LPPe-AGNSS-NavModelList  OMA-LPPe-AGNSS-NavModelList  OMA-LPPe-AGNSS-NavModelList  OMA-LPPe-AGNSS-NavModelList  OMA-LPPe-AGNSS-NavModel-CoordinateBased	
6.5	5.1.1 AGNSS Assistance Data OMA-LPPe-AGNSS-ProvideAssistanceData OMA-LPPe-AGNSS-CommonAssistData OMA-LPPe-AGNSS-GenericAssistData 5.1.2 AGNSS Assistance Data Elements OMA-LPPe-AGNSS-IonosphericModel OMA-LPPe-AGNSS-IonosphericModel OMA-LPPe-AGNSS-IonoStormIndication OMA-LPPe-AGNSS-WideAreaIonoSurfaceControlParametersProvide OMA-LPPe-AGNSS-WideAreaIonoSurfaceCommon OMA-LPPe-AGNSS-WideAreaIonoSurfacePerSVlist OMA-LPPe-AGNSS-WideAreaIonoSurfacePerSVlist OMA-LPPe-AGNSS-TroposphereModel OMA-LPPe-AGNSS-LocalSurfaceParametersList OMA-LPPe-AGNSS-LocalSurfaceParametersList OMA-LPPe-AGNSS-MappingFunctionParameters OMA-LPPe-AGNSS-AltitudeAssistanceList OMA-LPPe-AGNSS-SolarRadiation OMA-LPPe-AGNSS-SolarRadiation OMA-LPPe-AGNSS-DCBsForAllSVs OMA-LPPe-AGNSS-CCPassistCommonProvide OMA-LPPe-AGNSS-CCPassistCommonProvide OMA-LPPe-AGNSS-CCPassistGenericProvide OMA-LPPe-AGNSS-CCPassistGenericProvide OMA-LPPe-AGNSS-CCPassistGenericProvide OMA-LPPe-AGNSS-NavModelList OMA-LPPe-AGNSS-NavModel-LoordinateBased 5.1.3 AGNSS Assistance Data Request	
6.5	5.1.1 AGNSS Assistance Data OMA-LPPe-AGNSS-ProvideAssistanceData OMA-LPPe-AGNSS-CommonAssistData OMA-LPPe-AGNSS-GenericAssistData 5.1.2 AGNSS Assistance Data Elements OMA-LPPe-AGNSS-LocalKlobucharModelList OMA-LPPe-AGNSS-LocalKlobucharModelList OMA-LPPe-AGNSS-LocalKlobucharModelList OMA-LPPe-AGNSS-WideArealonoSurfaceControlParametersProvide OMA-LPPe-AGNSS-WideArealonoSurfaceCommon OMA-LPPe-AGNSS-WideArealonoSurfacePerSVlist OMA-LPPe-AGNSS-WideArealonoSurfacePerSVlist OMA-LPPe-AGNSS-TroposphereModel OMA-LPPe-AGNSS-LocalTroposphereDelayList OMA-LPPe-AGNSS-LocalTroposphereDelayList OMA-LPPe-AGNSS-LocalTroposphereDelayList OMA-LPPe-AGNSS-NappingFunctionParameters OMA-LPPe-AGNSS-AltitudeAssistanceList OMA-LPPe-AGNSS-AltitudeAssistanceList OMA-LPPe-AGNSS-MechanicsForAllSVs OMA-LPPe-AGNSS-NawModelDegradationModelList OMA-LPPe-AGNSS-CCPassistCommonProvide OMA-LPPe-AGNSS-CCPassistGenericProvide OMA-LPPe-AGNSS-CCPassistGenericProvide OMA-LPPe-AGNSS-NavModelList	82 82 82 83 84 84 85 86 86 87 87 87 87 87 87 87 87 87 87 87 87 87

6.5	5.1.4 AGNSS Assistance Data Request Elements	
_	OMA-LPPe-AGNSS-IonosphericModelReq	
_	OMA-LPPe-AGNSS-WideAreaIonoSurfaceControlParametersRequest	
_	OMA-LPPe-AGNSS-TroposphereModelReq	
_	OMA-LPPe-AGNSS-AltitudeAssistanceReq	108
_	OMA-LPPe-AGNSS-SolarRadiationReq	109
_	OMA-LPPe-AGNSS-WaIonoSurfaceRequest	109
_	OMA-LPPe-AGNSS-NavModelDegradationModelReq	
_	OMA-LPPe-AGNSS-DCBreq	
_	OMA-LPPe-AGNSS-MechanicsReq	
_	OMA-LPPe-AGNSS-CCPrequestControlParameters	
	OMA-LPPe-AGNSS-CCP requesteoration arameters  OMA-LPPe-AGNSS-CCP assistGenericReq	
	OMA-LPPe-AGNSS-NavigationModelReq	
- 6 5	5.1.5 AGNSS Location Information	
0.5		
_	OMA-LPPe-AGNSS-ProvideLocationInformation	
6.5	5.1.6 AGNSS Location Information Elements	
_	OMA-LPPe-AGNSS-HAgnssProvide	
_	OMA-LPPe-AGNSS-IonosphereMeasurements	
_	OMA-LPPe-AGNSS-LocalSurfaceMeasurements	
6.5	5.1.7 AGNSS Location Information Request	
_	OMA-LPPe-AGNSS-RequestLocationInformation	
6.5	5.1.8 AGNSS Location Information Request Elements	118
_	OMA-LPPe-AGNSS-PositioningInstructions	118
_	OMA-LPPe-AGNSS-LocalSurfaceMeasurementsReq	
_	OMA-LPPe-AGNSS-HAgnssRequestControlParameters	
6.5	5.1.9 AGNSS Capability Information	
-	OMA-LPPe-AGNSS-ProvideCapabilities	
6.5	5.1.10 AGNSS Capability Information Element	
0.5	OMA-LPPe-AGNSS-EnvironmentObservationSupportList	
_	OMA-LPPe-AGNSS-CommonAssistanceDataSupport	
_	OMA-LPPe-AGNSS-CommonAssistanceDataSupportOMA-LPPe-AGNSS-IonosphericModelSupport	
_		
_	OMA-LPPe-AGNSS-TroposphereModelSupport	
_	OMA-LPPe-AGNSS-AltitudeAssistanceSupport	
_	OMA-LPPe-AGNSS-SolarRadiationSupport	
_	OMA-LPPe-AGNSS-CCPsupport	
_	OMA-LPPe-AGNSS-GenericAssistanceDataSupport	
_	OMA-LPPe-AGNSS-MechanicsSupport	
_	OMA-LPPe-AGNSS-DCBsupport	
_	OMA-LPPe-AGNSS-NavModelAccuracyModelDegradationSupport	125
_	OMA-LPPe-AGNSS-NavModelSupport	125
_	OMA-LPPe-AGNSS-HAgnssSupport	125
6.5	5.1.11 AGNSS Capability Information Request	
_	OMA-LPPe-AGNSS-Request Capabilities	
6.5	5.1.12 AGNSS Error Elements	
_	OMA-LPPe-AGNSS-Error	
_	OMA-LPPe-AGNSS-LocationServerErrorCauses	
	OMA-LPPe-AGNSS-TargetDeviceErrorCauses	
- 65	5.1.13 Common AGNSS Information Elements	
0.5	OMA-LPPe-AGNSS-CCPreferenceStationID	
_	Ţ.	
	OMA-LPPe-AGNSS-AntennaDescription	
0.5	5.1.14 AGNSS Abort Elements	
-	OMA-LPPe-AGNSS-Abort	
6.5.2	$\epsilon$	
6.5	5.2.1 OTDOA Assistance Data	
_	OMA-LPPe-OTDOA-ProvideAssistanceData	129
6.5	5.2.2 OTDOA Assistance Data Elements	129
_	OMA-LPPe-OTDOA-ReferenceCellInfo	129
_	OMA-LPPe-OTDOA-PositionCalculationInfoRef	
_	OMA-LPPe-OTDOA-NeighbourCellInfoList	
_	OMA-LPPe-OTDOA-NeighbourCellInfoElement-eNB	
_	OMA-LPPe-OTDOA-NeighbourCellInfoElement-HeNB	
_	OMA-LPPe-OTDOA-CellData	
_	OMA-LI PPe-OTDOA-CEUDatal	133

	Assistance Data Request	
	TDOA-RequestAssistanceData	
	Location Information	
<ul><li>OMA-LPPe-OTI</li></ul>	TDOA-ProvideLocationInformation	
6.5.2.5 OTDOA La	Location Information Elements	
<ul><li>OMA-LPPe-OTI</li></ul>	TDOA-LocationInformation	
6.5.2.6 OTDOA La	Location Information Request	135
	TDOA-RequestLocationInformation	
	Capability Information	
	DOA-ProvideCapabilities	
	Capability Information Request	
	DOA-RequestCapabilities	
	Error Elements	
	TOOA-Error	
	TDOA-LocationServerErrorCauses.	
	DOA-LocationserverErrorCauses	
	itioning	
	sistance Data	
	OTD-ProvideAssistanceData	
	sistance Data Elements	
	OTD-ReferenceBTSForAssistance	
- OMA-LPPe-EO	OTD-MsrAssistDataList	
- OMA-LPPe-EO	OTD-SystemInfoAssistDataList	139
- OMA-LPPe-EO	OTD-CalcAssistanceBTS	140
6.5.3.3 EOTD Assi	sistance Data Request	141
	OTD-RequestAssistanceData	
	cation Information	
	OTD-ProvideLocationInformation	
	cation Information Elements	
	OTD-MsrElement	
	OTD-MeasurementWithID	
	cation Information Request	
	OTD-RequestLocationInformation	
	pability Information	
	OTD-ProvideCapabilities	
	pability Information Request	
	OTD-RequestCapabilities	
	ror Elements	
	OTD-Error	
	OTD-LocationServerErrorCauses	
	OTD-TargetDeviceErrorCauses	
6.5.3.10 EOTD C	Common Information	146
	OTD-TimeSlotScheme	
- OMA-LPPe-EO	OTD-MultiFrameOffset	147
	OTD-RoughRTD	
- OMA-LPPe-EO	OTD-ExpectedOTD	148
	OTD-ModuloTimeSlot	
	TRA Positioning	
	UTRA Assistance Data	
	TDOA-UTRA-ProvideAssistanceData	
	UTRA Assistance Data Elements	
	TDOA-UTRA-ReferenceCellInfo	
	TDOA-UTRA-NeighborCellList	
	TDOA-UTRA-IPDL-parameters	
	UTRA Assistance Data Request	
	TDOA-UTRA-RequestAssistanceData	
	UTRA Location Information	
	TDOA-UTRA-ProvideLocationInformation	
6.5.4.5 OTDOA-U	UTRA Location Information Elements	154
<ul><li>OMA-LPPe-OTI</li></ul>	TDOA-UTRA-Measurement	154
<ul><li>OMA-LPPe-OTI</li></ul>	TDOA-UTRA-TimeStampData	156
	UTRA Location Information Request	
	TDOA-UTRA-RequestLocationInformation	

(	6.5.4.7 OTDOA-UTRA Capability Information	157
	- OMA-LPPe-OTDOA-UTRA-ProvideCapabilities	157
	6.5.4.8 OTDOA-UTRA Capability Information Request	
	- OMA-LPPe-OTDOA-UTRA-RequestCapabilities	
	6.5.4.9 OTDOA-UTRA Error Elements	
	- OMA-LPPe-OTDOA-UTRA-Error	
	- OMA-LPPe-OTDOA-UTRA-LocationServerErrorCauses	
	- OMA-LPPe-OTDOA-UTRA-TargetDeviceErrorCauses	
(	6.5.4.10 OTDOA-UTRA Common Elements	
	- OMA-LPPe-OTDOA-UTRA-PrimaryCPICH-Info	
	- OMA-LPPe-OTDOA-UTRA-PrimaryScramblingCode	159
	- OMA-LPPe-OTDOA-UTRA-CellAndChannelIdentity	159
6.5	5.5 LTE Enhanced Cell ID Positioning	160
	6.5.5.1 LTE ECID Assistance Data	
	- OMA-LPPe-ECID-LTE-ProvideAssistanceData	
•		
	- OMA-LPPe-ECID-LTE-NetworkData	
	- OMA-LPPe-ECID-LTE-eNodeBData	
	- OMA-LPPe-ECID-LTE-HeNBData	
	- OMA-LPPe-ECID-LTE-CellData	
(	6.5.5.3 LTE ECID Assistance Data Request	163
	- OMA-LPPe- ECID-LTE-RequestAssistanceData	
	6.5.5.4 LTE ECID Location Information	
	- OMA-LPPe-ECID-LTE-ProvideLocationInformation	
	6.5.5.5 LTE ECID Location Information Elements	
	- OMA-LPPe-ECID-LTE-LocationInformation	
	6.5.5.6 LTE ECID Location Information Request	
'		
	- OMA-LPPe-ECID-LTE-RequestLocationInformation	
•	6.5.5.7 LTE ECID Capability Information	
-	- OMA-LPPe-ECID-LTE-ProvideCapabilities	
(	6.5.5.8 LTE ECID Capability Information Request	
	- OMA-LPPe-ECID-LTE-RequestCapabilities	
	6.5.5.9 LTE ECID Error Element	168
	- OMA-LPPe-ECID-LTE-Error	168
	- OMA-LPPe-ECID-LTE-LocationServerErrorCauses	168
	- OMA-LPPe-ECID-LTE-TargetDeviceErrorCauses	
6 5	5.6 GSM Enhanced Cell ID Positioning	
	6.5.6.1 GSM ECID Assistance Data	
	- OMA-LPPe-ECID-GSM-ProvideAssistanceData	
	- OMA-LFF e-ECID-GSM-FrovideAssistanceData. 6.5.6.2 GSM ECID Assistance Data Elements	
•		
	- OMA-LPPe-ECID-GSM-NetworkData	
	- OMA-LPPe-ECID-GSM-BaseStationData	
	- OMA-LPPe-ECID-GSM-CellData	
(	6.5.6.3 GSM ECID Assistance Data Request	
	- OMA-LPPe-ECID-GSM-RequestAssistanceData	173
(	6.5.6.4 GSM ECID Location Information	172
	- OMA-LPPe-ECID-GSM-ProvideLocationInformation	
	6.5.6.5 GSM ECID Location Information Elements.	
	- OMA-LPPe-ECID-GSM-LocationInformation	
	- OMA-LPPe-ECID-GSM-RequestLocationInformation	
	6.5.6.6 GSM ECID Capability Information	
•	1 , 3	
	- OMA-LPPe-ECID-GSM-ProvideCapabilities	
(	6.5.6.7 GSM ECID Capability Information Request	
	- OMA-LPPe-ECID-GSM-RequestCapabilities	
(	6.5.6.8 GSM ECID Error Element	
	- OMA-LPPe-ECID-GSM-Error	
	- OMA-LPPe-ECID-GSM-LocationServerErrorCauses	
	- OMA-LPPe-ECID-GSM-TargetDeviceErrorCauses	176
6.5	5.7 UTRA Enhanced Cell ID Positioning	177
	6.5.7.1 UTRA ECID Assistance Data	
	- OMA-LPPe-ECID-UTRA-ProvideAssistanceData	
	6.5.7.2 UTRA ECID Assistance Data Elements	
	- OMA-LPPe-ECID-UTRA-NetworkData	
		, 1 / /

	_	OMA	-LPPe-ECID-UTRA-NodeBData I	78
	_	OMA	-LPPe-ECID-UTRA-HNBData 1	78
	_		-LPPe-ECID-UTRA-CellData	
	6.5.7		UTRA ECID Assistance Data Request	
	0.5.7		-LPPe-ECID-UTRA-RequestAssistanceData	
	6.5.7		UTRA ECID Location Information	
			-LPPe-ECID-UTRA-ProvideLocationInformation	
	6.5.7		UTRA ECID Location Information Elements	
	_		-LPPe-ECID-UTRA-LocationInformation 1	
	6.5.7	.6	UTRA ECID Location Information Request	86
	_	OMA	-LPPe-ECID-UTRA-RequestLocationInformation	86
	6.5.7	7.7	UTRA ECID Capability Information	87
	_		-LPPe-ECID-UTRA-ProvideCapabilities 1	
	657		UTRA ECID Capability Information Request	
	0.5.7		-LPPe-ECID-UTRA-RequestCapabilities	
	6.5.7		UTRA ECID Error Element	
	0.5.7			
	_		-LPPe-ECID-UTRA-Error	
	_		-LPPe-ECID-UTRA-LocationServerErrorCauses	
	-		-LPPe-ECID-UTRA-TargetDeviceErrorCauses 1	
6.	5.8		LAN Enhanced Cell ID Positioning	
	6.5.8	1.1	WLAN AP Assistance Data	90
	_	OMA	-LPPe-WLAN-AP-ProvideAssistanceData1	90
	6.5.8	2.2	WLAN AP Assistance Data Elements	90
	_		-LPPe-WLAN-DataSet	
	_		-LPPe-WLAN-AP-Data	
			-LPPe-WLAN-AP-Type-Data	
	6.5.8		WLAN AP Assistance Data Request	
	0.5.0		-LPPe-WLAN-AP-RequestAssistanceData	
	- 650		WLAN AP Location Information	
	0.5.0			
	-		-LPPe-WLAN-AP-ProvideLocationInformation	
	6.5.8		WLAN AP Location Information Elements	
	-		-LPPe-WLAN-AP-LocationInformation	
	0.5.8		WLAN AP Location Information Request	
	_		-LPPe-WLAN-AP-RequestLocationInformation	
	6.5.8		WLAN AP Capability Information	
	_		-LPPe-WLAN-AP-ProvideCapabilities 1	
	6.5.8		WLAN AP Capability Information Request	
	_		-LPPe-WLAN-AP-RequestCapabilities2	
	6.5.8	.9	WLAN AP Error Element2	01
	_	OMA	-LPPe-WLAN-AP-Error	01
	_		N-AP-LocationServerErrorCauses 2	
	_		N-AP-TargetDeviceErrorCauses2	
6	5.9		iMax Enhanced Cell ID Positioning	
<b>O.</b> .			WiMax ECID Location Information	
	0.5.9			
	-		-LPPe-ECID-WiMax-ProvideLocationInformation2	
	6.5.9		WiMax ECID Location Information Elements	
	_		-LPPe-ECID-WiMax-LocationInformation	
	6.5.9		WiMax ECID Location Information Request	
	_		-LPPe-ECID-WiMax-RequestLocationInformation2	05
	6.5.9	). <i>4</i>	WiMax ECID Capability Information	06
	_	OMA	-LPPe-ECID-WiMax-ProvideCapabilities	06
	6.5.9	.5	WiMax ECID Capability Information Request	07
	_	OMA	-LPPe-ECID-WiMax-RequestCapabilities2	07
	6.5.9		WiMax ECID Error Element	
	_		-LPPe-ECID-WiMax -Error	
	_		-LPPe-ECID-WiMax-LocationServerErrorCauses2	
	_		-LPPe-ECID-WiMax-TargetDeviceErrorCauses	
6	5.10		ensor Positioning	
<b>U.</b> .	6.5.1		Sensor Assistance Data	
	0.5.1		Sensor Assistance Data	
	- 6.5.1		-LPPe-Sensor-ProvideAssistanceData	
	0.5.1			
	-		-LPPe-AtmosphericPressureAD. 2 Sensor Assistance Data Request 2	09 10
	$n \rightarrow I$	113	Sensor Assistance Data Reguest	11

A.2	DRAFT/CANDIDATE VERSION 1.0 HISTORY	
A.1	APPROVED VERSION HISTORY	232
APPENI	DIX A. CHANGE HISTORY (INFORMATIVE)	232
6.6.		
6.6	(END OF ASN.1 DEFINITION)	
-	OMA-LPPe-SRN-MeasurementMask	
_	OMA-LPPe-SRN-Technologies	
_	OMA-LPPe-SRN-SRNid	
_	OMA-LPPe-SRN-Category	
_	OMA-LPPe-SRN-SRNtype	
- -	OMA-LPPe-SRN-SRNgroupUniqueID	
-	OMA-LPPe-SRN-1argetDeviceErrorCauses	
_	OMA-LPPe-SRN-LocationServerErrorCauses OMA-LPPe-SRN-TargetDeviceErrorCauses	
_	OMA-LPPe-SRN-ErrorOMA-LPPe-SRN-LocationServerErrorCauses	
6.	.5.11.12 Short Range Node Error Elements	
_	OMA-LPPe-SRN-RequestCapabilities	
6.	.5.11.11 Short Range Node Capability Information Request	
	.5.11.10 Short Range Node Capability Information Elements	
_	OMA-LPPe-SRN-ProvideCapabilities	225
	.5.11.9 Short Range Node Capability Information	225
6.	.5.11.8 Short Range Node Location Information Request Elements	224
- -	OMA-LPPe-SRN-RequestLocationInformation	
- 6	.5.11.7 Short Range Node Location Information Request	
0. -	.3.11.0 Short Range Node Location Information Elements	
- 6	OMA-LPPe-SRN-ProvideLocationInformation	
6.	.5.11.5 Short Range Node Location Information	
_	OMA-LPPe-SRN-AntennaPatternRequest	
_	OMA-LPPe-SRN-SRNgroupUpdateRequest	
_	OMA-LPPe-SRN-SRNgroupRequest	22
6.	.5.11.4 Short Range Node Assistance Data Request Elements	
-	OMA-LPPe-SRN-RequestAssistanceData	
6.	.5.11.3 Short Range Node Assistance Data Request	
_	OMA-LPPe-SRN-AntennaPattern	
_	OMA-LPPe-SRN-SRNgroupUsi OMA-LPPe-SRN-SRNgroupUpdateResponse	
0.	.5.11.2 Short Range Node Assistance Data Elements	
- 6	OMA-LPPe-SRN-ProvideAssistanceData	
6.	.5.11.1 Short Range Node Assistance Data	
6.5.	- · · · · · · · · · · · · · · · · · · ·	
	.5.10.13 Common Sensor Information Elements	
_	OMA-LPPe-Sensor-Error	
6.	.5.10.12 Sensor Error Elements	
_	OMA-LPPe-Sensor-RequestCapabilities	210
	.5.10.11 Sensor Capability Information Request	
6.	.5.10.10 Sensor Capability Information Elements	
- -	OMA-LPPe-Sensor-ProvideCapabilities	
- 6.	5.10.9 Sensor Capability Information	
_	OMA-LPPe-AtmosphericPressureRequest	
0.	.5.10.8 Sensor Location Information Request Elements	
- 6	OMA-LPPe-Sensor-RequestLocationInformation	
6.	.5.10.7 Sensor Location Information Request	
_	OMA-LPPe-PressureMeasurement	
_	OMA-LPPe-AtmosphericPressure	
_	OMA-LPPe-Sensor-MotionStateList	21
6.	.5.10.6 Sensor Location Information Elements	
- -	OMA-LPPe-Sensor-ProvideLocationInformation	
	5.10.5 Sensor Location Information	
-	OMA-LPPe-Sensor-RequestAssistanceData	
	OMA I DDa Cansor PaguastAssistancaData	21/

APPENDI	X B. STATIC CONFORMANCE REQUIREMENTS (NORMATIVE)	236
B.1 S	CR FOR LPPE CLIENT	236
B.1.1	LPPe messages	236
B.1.2	LPPe procedures	236
B.1.3	LPPe Assistance Data	237
B.1.4	LPPe Location Information	239
<b>B.2</b> S	CR FOR LPPE SERVER	
B.2.1	LPPe messages	
B.2.2	LPPe procedures	
B.2.3	LPPe assistance data	
B.2.4	LPPe location information	245
APPENDI		
	SE OF VALIDITY AREA PARAMETERS	
	SE OF IONOSPHERIC STORM INDICATIONS	
	SE OF PERIODIC WIDE AREA IONOSPHERE CORRECTIONS	
	ROPOSPHERE DELAY MODEL	
C.4.1	Mapping Zenith Delays to Target Altitude	
	1.1 Gradient Parameters	
C.4.2	Mapping Function	
	ATELLITE BODY-FIXED COORDINATE FRAME	
	AVIGATION DEGRADATION MODELS	
C.6.1	Clock model Degradation Model	
C.6.2	Orbit Model Degradation Model	
	OLAR RADIATION PRESSURE	
	RC16-IBM	
<b>C.9</b> A C.9.1	NTENNA INFORMATIONAntenna reference frame	
C.9.1 C.9.2	Euler angles	
APPENDI		
	XEMPLARY PERIODIC DATA FLOWS	
D.1.1	CCP Assistance Data Transfer procedure – nominal case	
D.1.2	CCP Assistance Data Transfer procedure – session abort by target/server	
D.1.3	CCP Assistance Data Transfer procedure - session modification (target)	
D.1.4	CCP Assistance Data Transfer procedure - session modification (server)	
D.1.5	CCP Assistance Data Transfer procedure - change of reference station	
D.1.6	CCP Assistance Data Transfer procedure - change of reference station (fail)	
D.1.7	CCP Assistance Data Transfer procedure – unsolicited	
	ERIODIC HIGH ACCURACY GNSS EXAMPLES	
D.2.1	Nominal case	
D.2.2	Server-side session modification	
D.2.3	Target/server-side abort	
D.3 P	ERIODIC WIDE AREA IONOSPHERE CORRECTIONS PROCEDURE	276
Eiaur	25	
Figur	<b>62</b>	
Figure 1: I	.PPe Periodic/Triggered Assistance Data transfer procedure with Update	20
_		
_	PPe Periodic/Triggered Assistance Data transfer procedure with Server Update	
	PPe Periodic/Triggered Location Information transfer procedure with Update	
Figure 5: I	PPe Periodic/Triggered Location Information transfer procedure with Server Update	25
Figure 6 :	LPPe Periodic/Triggered Location Information transfer procedure with Target Update	27

Figure 7: LPPe Segmented Assist ance Data Transfer	28
Figure 8: LPPe Segmented Assistance Data Transfer with Resume Capability	30
Figure 9: LPPe Segmented Location Information Transfer	32
Figure 10: LPPe Segmented Location information Transfer with Resume Capability	33
Figure 11: Run length encoding	249
Figure 12: Run length encoding –example 2	250
Figure 13: Ionosphere storm region	251
Figure 14: Satellite-fixed coordinate system	253
Figure 15: Antenna reference frame	256
Figure 16: Euler Angles	257
Figure 17: Assistance data transfer – nominal case	259
Figure 18: CCP assistance data transfer – session stop	261
Figure 19: CCP assistance data transfer – session parameter modification (target)	263
Figure 20: CCP assistance data transfer – session parameter modification (server)	265
Figure 21: CCP assistance data transfer – change of reference station	268
Figure 22: CCP assistance data transfer – failure in the change of reference station	269
Figure 23: CCP assistance data transfer – unsolicited	271
Figure 24: Periodic HA GNSS – nominal case	272
Figure 25: Periodic HA GNSS – nominal case	274
Figure 26: Periodic HA GNSS – abort	275
Figure 27: Periodic procedure in the context of wide area ionosphere surface corrections	276
Tables	
Table 1: LPPe Compatibility Levels and Major Versions	18
Table 2: LPPe Modes	35
Table 3: Restriction on use of an LPP/LPPe Request Location Information in Reversed Mode	35
Table 4: Restriction on use of an LPP/LPPe Provide Location Information in Reversed Mode	36

# 1. Scope

The present document specifies OMA LPP Extensions (LPPe) Release 1.0.

# 2. References

# 2.1 Normative References

[23.003]	3GPP TS 23.003, "Numbering, addressing and identification" <u>URL:http://www.3gpp.org/ftp/specs/html-info/23003.htm</u>
[25.101]	3GPP TS 25.101, "User Equipment (UE) radio transmission and reception (FDD)" URL:http://www.3gpp.org/ftp/specs/html-info/25101.htm
[25.102]	3GPP TS 25.102, "User Equipment (UE) radio transmission and reception (TDD)" URL:http://www.3gpp.org/ftp/specs/html-info/25102.htm
[25.123]	3GPP TS 25.123, "Requirements for support of radio resource management (TDD)" URL:http://www.3gpp.org/ftp/specs/html-info/25123.htm
[25.133]	3GPP TS 25.133, "Requirements for support of radio resource management (FDD)" <u>URL:http://www.3gpp.org/ftp/specs/html-info/25133.htm</u>
[25.214]	3GPP TS 25.214: "Physical layer procedures (FDD)" <u>URL:http://www.3gpp.org/ftp/specs/html-info/25214.htm</u>
[25.224]	3GPP TS 25.224: "Physical Layer Procedures (TDD)" <u>URL:http://www.3gpp.org/ftp/specs/html-info/25224.htm</u>
[25.225]	3GPP TS 25.225, "Physical layer; Measurements (TDD)" <u>URL:http://www.3gpp.org/ftp/specs/html-info/25225.htm</u>
[25.331]	3GPP TS 25.331, "Radio Resource Control (RRC)" <u>URL:http://www.3gpp.org/ftp/specs/html-info/25331.htm</u>
[36.101]	3GPP TS 36.101, "Evolved Universal Terrestrial Radio Access (E-UTRA); User Equipment (UE) radio transmission and reception" <a href="http://www.3gpp.org/ftp/specs/html-info/36101.htm"><u>URL:http://www.3gpp.org/ftp/specs/html-info/36101.htm</u></a>
[36.213]	3GPP TS 36.213, "Evolved Universal Terrestrial Radio Access (E-UTRA); Physical layer procedures" <a href="http://www.3gpp.org/ftp/specs/html-info/36213.htm"><u>URL:http://www.3gpp.org/ftp/specs/html-info/36213.htm</u></a>
[36.314]	3GPP TS 36.213, "Evolved Universal Terrestrial Radio Access (E-UTRA); Layer 2 – Measurements" <u>URL:http://www.3gpp.org/ftp/specs/html-info/36314.htm</u>
[36.331]	3GPP TS 36.331, "Evolved Universal Terrestrial Radio Access (E-UTRA); Radio Resource Control (RRC); Protocol specification" <a href="https://www.3gpp.org/ftp/specs/html-info/36331.htm"><u>URL:http://www.3gpp.org/ftp/specs/html-info/36331.htm</u></a>
[45.001]	3GPP TS 45.001, "Physical layer on the radio path; General description" <u>URL:http://www.3gpp.org/ftp/specs/html-info/45001.htm</u>
[45.008]	3GPP TS 45.008, "Radio subsystem link control" <u>URL:http://www.3gpp.org/ftp/specs/html-info/45008.htm</u>
[ASN.1]	ITU-T Recommendation X.680: "Information technology – Abstract Syntax Notation One, (ASN.1): Specification of basic notation", <a href="http://www.itu.int/ITU-T/"><u>URL:http://www.itu.int/ITU-T/</u></a>
[IEEE 802.11]	IEEE 802.11
[IEEE 802.15.1]	Wireless Medium Access Control (MAC) and Physical Layer (PHY) Specifications for Wireless Personal Area Networks (WPANs)
[LPP]	3GPP TS 36.355, LTE Positioning Protocol, <u>URL:http://www.3gpp.org/ftp/specs/html-info/36355.htm</u>
[NFC1]	NFC Forum Type 1 Tag Operation Specification, NFCForum-TS-Type-1-Tag_1.0
[NFC2]	NFC Forum Type 2 Tag Operation Specification, NFCForum-TS-Type-2-Tag_1.0
[OMA-MC]	OMA Mobile Codes, Version 1.0, Open Mobile Alliance <sup>TM</sup> , OMA-TS-MC-V1_0, <u>URL:http://www.openmobilealliance.org/</u>
[OMNA]	URL:http://www.openmobilealliance.org/Tech/OMNA/
[RFC2119]	IETF RFC 2119, "Key words for use in RFCs to Indicate Requirement Levels", S. Bradner, March 1997, URL:http://www.ietf.org/rfc/rfc2119.txt

[RFC3825] IETF RFC 3825, "Dynamic Host Configuration Protocol Option for Coordinate-based Location

Configuration Information" <u>URL: http://www.ietf.org/rfc/rfc3825.txt</u>

[RFC3986] IETF RFC 3986, "Uniform Resource Identifier (URI): Generic Syntax". T. Berners-Lee, R. Fielding.

January 2005,

URL:http://www.ietf.org/rfc/rfc3986.txt

[RFC4234] IETF RFC 4234, "Augmented BNF for Syntax Specifications: ABNF". D. Crocker, Ed., P. Overell.

October 2005,

URL:http://www.ietf.org/rfc/rfc4234.txt

[RFC4776] IETF RFC 4776, Dynamic Host Configuration Protocol (DHCPv4 and DHCPv6) Option for Civic

Addresses Configuration Information

[SCRRULES] "SCR Rules and Procedures", Open Mobile Alliance™, OMA-ORG-SCR\_Rules\_and\_Procedures,

URL:http://www.openmobilealliance.org/

[X.694] ITU-T X.694, "Information technology – ASN.1 encoding rules: Mapping W3C XML schema definitions

into ASN.1"

## 2.2 Informative References

[GPS-ICD-200D] Navstar Global Positioning System Interface Control Specification 200-D

[OMADICT] "Dictionary for OMA Specifications", Version 2.9, Open Mobile Alliance™,

OMA-ORG-Dictionary-V2\_9, URL:http://www.openmobilealliance.org/

[RTCM 10403.1] Differential GNSS (Global Navigation Satellite Systems) Services - Version 3 + Amendments 1, 2, and 3

to RTCM 10403.1, June 2009, Radio Technical Commission for Maritime Services,

URL:http://www.rtcm.org/

[SP3-C] The Extended Standard Product 3 Orbit Format SP3-c. National Geodetic Survey, National Ocean Service,

NOAA. 12th February 2007

# 3. Terminology and Conventions

### 3.1 Conventions

The key words "MUST", "MUST NOT", "REQUIRED", "SHALL", "SHALL NOT", "SHOULD", "SHOULD NOT", "RECOMMENDED", "MAY", and "OPTIONAL" in this document are to be interpreted as described in [RFC2119].

All sections and appendixes, except "Scope" and "Introduction", are normative, unless they are explicitly indicated to be informative.

### 3.2 Definitions

Baseline Vector between antenna reference points

Relative Position See baseline

Relative Velocity First time derivative of the baseline

Server Termination point of LPP
Target Termination point of LPP

## 3.3 Abbreviations

AD Assistance Data
AP Access Point

ARFCN Absolute Radio Frequency Channel Number

BCCH Broadcast Control Channel

**BSIC** Base transceiver Station Identity Code

**BSSID** Basic Service Set Identifier

BT Bluetooth

BT LE Bluetooth Low Energy
BTS Base Transceiver System
CCP Continuous Carrier Phase

CCPCH Common Control Pilot Channel

CPICH Common Pilot Channel

DSL Digital Subscriber Line

ECID Enhanced Cell ID

ECID Elinancea Cen ib

**EDGE** Enhanced Data rates for Global Evolution

**EGM** Earth Gravity Model

**E-OTD** Enhanced Observed Time Difference

**EPPU** External Protocol Data Unit **EPRE** Energy Per Resource Element

**E-UTRAN** Evolved UTRAN

**FDD** Frequency-Division Duplex

GERAN GSM/EDGE RAN

GNSS Global Navigation Satellite System, collective name for a variety of satellite positioning systems including GPS,

Galileo and GLONASS

**GSM** Global System for Mobile communications

HA GNSS High Accuracy GNSS. Refers to using continuous carrier phase measurements to deduce the accurate location of the

target device.

HeNB Home eNodeB
HNB Home Node B

ICI Indirect Code Identifier

IPDL Idle Period Downlink

LAN Local Area Network

LBS Location-Based Services

LCS Location Services

**LPP** LTE Positioning Protocol, defined in 3GPP TS 36.355

LPPe OMA LPP Extensions
LTE Long Term Evolution

NAT Network Address Translation
NFC Near Field Communications
OMA Open Mobile Alliance

OTD Observed Time Difference

OTDOA Observed Time Difference of Arrival

P-CPICH Primary Control Pilot Channel
QoR Quality of Reference station

RAN Radio Access Network
RLE Run-Length Encoding
RS Reference Signal

RSSI Received Signal Strength Indicator

RTD Real Time Difference
SLP SUPL Location Platform

SRN Short Range Node
SSID Service Set Identifier

SUPL Secure User Plane Location

SV Space Vehicle

TA Timing Advance

TDD Time-Division Duplex

TEC Total Electron Content

**TECU** TEC Unit, 10<sup>16</sup> electrons per square meter

**TOA** Time Of Arrival

UARFCN UTRA Absolute Radio Frequency Channel Number

UE User Equipment

UMTS Universal Mobile Telecommunication System

**URI** Uniform Resource Identifier [#B073]

UTC Universal Time Coordinated

UTRA UMTS Terrestrial Radio Access

UTRAN UMTS Terrestrial RAN

WA Wide Area

WGS World Geodetic System

WLAN Wireless Local Area Network

# 4. Introduction

## 4.1 **Version 1.0**

LTE Positioning Protocol LPP is a positioning protocol for E-UTRAN control plane. However, LPP has been designed in such a way that it can also be utilized outside the control plane domain such as in the user plane in the context of SUPL.

LPP elementary messages (Request and Provision of Capabilities and Location Information and Assistance Data) each include a container, an EPDU, which can be used by standardization for outside 3GPP to define their own extensions to LPP messages. OMA LPP Extensions take advantage of this option.

A variety of known and emerging positioning technologies are not in the scope of 3GPP work. This is natural, because control plane deployments are bandwidth-constrained and limited to access types that are part of the control plane system. However, the user plane does not have any such limitations and, hence, new positioning technologies improving accuracy, availability and integrity can be realized in the user plane.

The advantages resulting from OMA building LPPe on top of the 3GPP-defined LPP include the convergence of control and user plane positioning protocols, reduced work load and being able to use the same LPP and LPPe protocol stack both in the control and user plane.

# 4.2 Version Negotiation

Each LPPe message segment indicates the version of the LPPe protocol that was used to encode it. The version includes a major version number (0-255) and a minor version number (0-255). Later major versions of LPPe should be backward compatible at both a procedural level and an encoding level with earlier versions. Later minor versions shall be backward compatible with previous minor versions for the same major version number.

To allow for possible non-backward compatibility between different major LPPe versions, an LPPe message segment also carries a compatibility level (0-15). The compatibility level for this version of LPPe is zero. The compatibility level shall be increased in any new major version of LPPe that is non-backward compatible with the previous major version. A receiver shall discard any received LPPe message that indicates a compatibility level different to all those supported and may return an LPP/LPPe Error message indicating the highest LPPe compatibility level supported.

If a receiver supports the LPPe compatibility level indicated in a received LPPe message but supports a higher major and/or minor version of LPPe than indicated in the message, it may either use the higher major/minor version in subsequent LPPe messages that it sends and allow for the possibility that not all information will be understood or fallback to the lower major/minor version. If a receiver supports the compatibility level indicated in a received LPPe message but supports only a lower major and/or minor version of LPPe than indicated, it shall use the highest major/minor version of LPPe that it supports in subsequent LPPe messages. Once either end has sent an LPPe message to the other end, it shall continue to use the same major/minor version of LPPe in subsequent messages belonging to the same LPP session. Version adaptation is thus applicable only to a receiver that has not yet sent an LPPe message on any new session.

Table 1: shows the association between compatibility levels and major LPPe versions.

Compatibility Level	Major Version
0	1

Table 1: LPPe Compatibility Levels and Major Versions

# 5. LPPe functionality

The LPPe protocol functionality builds on the 3GPP LPP procedure and transaction handling.

# 5.1 Integration with 3GPP LPP

The extension of 3GPP LPP messages is based on the EPDU-Sequence (External Protocol Data Unit) included in the following 3GPP messages:

- LPP Provide / Request Capabilities (from 3GPP Rel-9 or later)
- LPP Provide / Request Assistance Data (from 3GPP Rel-9 or later)
- LPP Provide / Request Location Information (from 3GPP Rel-9 or later)
- LPP Abort (from 3GPP Rel-9 or later)
- LPP Error (from 3GPP Rel-9 or later)

The LPP transaction control is handled by the LPP messaging and, thus, LPPe message extensions do not need to carry a LPP transaction ID.

EPDU is defined in Chapter 6.4.1 of [LPP]:

```
EPDU-Sequence ::= SEQUENCE (SIZE (1..maxEPDU)) OF EPDU
maxEPDU INTEGER ::= 16
EPDU ::= SEQUENCE {
  ePDU-Identifier
                        EPDU-Identifier.
  ePDU-Body
                         EPDU-Body
EPDU-Identifier ::= SEQUENCE {
  ePDU-ID
                         EPDU-ID,
  ePDU-Name
                          EPDU-Name
                                          OPTIONAL,
EPDU-ID ::= INTEGER (1..256)
EPDU-Name ::= VisibleString (SIZE (1..32))
EPDU-Body ::= OCTET STRING
```

#### **EPDU-Sequence** field descriptions

#### EPDU-ID

This field provides a unique integer ID for the external positioning method.

#### EPDU-Name

This field provides an optional character encoding which can be used to provide a quasi-unique name for an external PDU - e.g., by containing the name of the defining organization and/or the name of the associated public or proprietary standard for the EPDU.

#### EPDU-Body

The content and encoding of this field are defined externally to LPP.

#### **External PDU Identifier Definition**

EPDU-ID	EPDU Defining entity	Method name	Reference
1	OMA LOC	OMA LPP extensions (LPPe)	OMA-TS-LPPe_V1_0

LPPe specifies an extension to each of the eight messages. When encoding the LPP/LPPe message, it is expected that the

LPPe extension for the message is first parsed and the resulting ASN.1-coded binary stream is included in the EPDU-Body of the EPDU in the appropriate message.

Duplication of information in LPP and LPPe layer within an "LPP Request" message SHOULD be avoided. If contradicting information is received in LPP and LPPe layer within an "LPP Provide" message the recipient SHALL use the information in LPPe layer.

### 5.2 LPPe Procedures

<u>Procedures defined in [LPP] carry over to use of LPP with LPPe.</u> The additional procedures defined in this section apply to LPPe only and extend the LPP procedures defined in [LPP].

# 5.2.1 Periodic/Triggered Assistance Data Transfer with Update

This procedure enables a target to request a server to send assistance data periodically either at defined intervals or when specific triggering criteria are met. The procedure also allows a target or a server to modify the type of assistance data and/or the periodicity and triggering criteria while the delivery procedure is ongoing. The procedure shall not be combined with the support of any other assistance data and shall thus use LPP transactions that are dedicated to starting, transferring or updating one specific type of Periodic/Triggered Assistance Data.

### 5.2.1.1 Initiating and Terminating the Procedure

Figure 1 shows how a Periodic/Triggered Assistance Data Transfer with Update may be initiated and terminated.

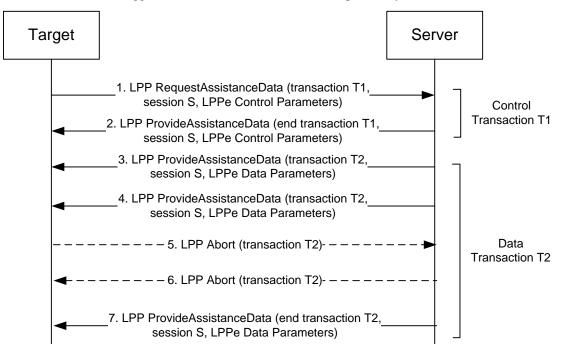


Figure 1: LPPe Periodic/Triggered Assistance Data transfer procedure with Update

1. The target sends an LPP RequestAssistanceData message to the server using some available transaction ID T1. The message contains a periodic/triggered session ID S (different to any other LPPe periodic/triggered session ID currently in use between the target and server), an indication that this is an initial request for a Periodic/Triggered Assistance Data transfer and LPPe control parameters identifying the type of assistance data being requested, the triggering or periodicity conditions for sending it and either a duration or other specific conditions for ending the assistance data transfer.

- 2. The server responds with an LPP *ProvideAssistanceData* message to the target. The message uses the transaction ID T1 in step 1 and indicates the end of this transaction. The message contains the periodic/triggered session ID S, an indication that this is a response to an initial request, and LPPe control parameters indicating whether or not the request in step 1 can be supported. If the request can be supported, the LPPe control parameters may explicitly confirm or redefine the type of assistance data, the triggering or periodicity parameters and the duration or other conditions for ending the assistance data transfer. Further characteristics of the assistance data to be delivered may also be provided. If the procedure cannot be supported, an error reason shall be provided at the LPPe level and remaining steps are then not performed.
- 3. When the first triggering or periodicity condition occurs, the server sends an unsolicited LPP *ProvideAssistanceData* message to the target containing the periodic/triggered session ID S, an indication that this is a periodic/triggered assistance data delivery, and LPPe data parameters containing the assistance data confirmed or defined in step 2. The message uses some available transaction ID T2 that may be different to T1.
  - NOTE: LPPe control parameters and LPPe data parameters applicable to this procedure shall be explicitly distinguished from one another in the message encoding definitions in section 6.
- 4. The server may continue to send further LPP *ProvideAssistanceData* messages to the target containing the assistance data confirmed or redefined in step 2 when each additional triggering or periodicity condition occurs.
- 5. If an error condition occurs at the target that requires the session to end, the target sends an LPP Abort to the server for transaction T2 that may optionally include LPP and/or LPPe error codes. Remaining steps are then omitted. Error conditions that may induce an abort include an attempt by either end to update the assistance data transfer, as described in sections 5.2.1.2 and 5.2.1.3, where the final control parameters provided by the server are not acceptable to the target.
- 6. If an error condition occurs at the server that requires the session to end without the delivery of further assistance data, the server sends an LPP Abort to the target for transaction T2 that may optionally include LPP and/or LPPe error codes. Remaining steps are then omitted.
- 7. When the duration or other conditions for ending the assistance data transfer occur, the last LPP *ProvideAssistanceData* message transferred indicates the end of transaction T2. Terminating the transfer as in this step is preferred over the use of an abort (as in step 6) where possible, since additional termination information specific to the assistance data transfer may then be included.

### 5.2.1.2 Target Update

Figure 2: shows how the target may update an ongoing a Periodic/Triggered Assistance Data Transfer that was started according to section 5.2.1.1.

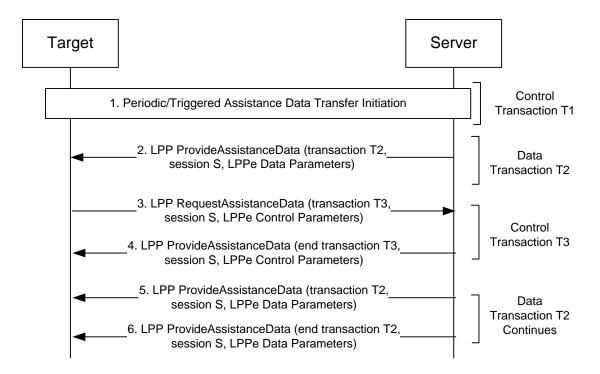


Figure 2: LPPe Periodic/Triggered Assistance Data transfer procedure with Target Update

- 1. Steps 1 and 2 of Figure 1 are performed to start an LPPe Periodic/Triggered Assistance Data transfer procedure with Update and using a periodic/triggered session ID S.
- 2. The server may send zero, one or more LPP ProvideAssistanceData messages to the target containing the assistance data agreed in step 1 and using a transaction ID T2.
- 3. If, before the delivery of assistance data has terminated, the target needs to update the type of assistance data and/or the triggering and periodicity conditions and/or the duration or conditions for termination, the target sends an LPP RequestAssistanceData message to the server using some available transaction ID T3. The ID T3 shall be different to T2 (if T2 has been started). The message contains the periodic/triggered session ID S, an indication that this is an update request for a Periodic/Triggered Assistance Data transfer and LPPe control parameters identifying any new type of assistance data being requested, any new triggering or periodicity conditions for sending it and any new duration or specific conditions for ending the assistance data transfer. The request also indicates whether the previous assistance data delivery shall continue or be aborted if the new request cannot be supported.
- 4. The server responds with an LPP ProvideAssistanceData message to the target. The message uses the transaction ID T3 and indicates the end of this transaction. The message contains the periodic/triggered session ID S and an indication that this is a response to an update request. The message also contains LPPe control parameters indicating whether or not the update request in step 3 can be supported. If the request can be supported, the control parameters may explicitly confirm or redefine any new type of assistance data, and new triggering or periodicity parameters and any new duration or other conditions for ending the assistance data transfer. Further characteristics of the assistance data to be delivered may also be provided. If the request in step 3 cannot be supported, then, if requested in step 3, the earlier request agreed in step 1 shall continue via further repetitions of step 2 until it ends normally or is modified by a repetition of step 3 or is aborted. But if requested otherwise in step 3, the earlier request (including transaction T2) shall be aborted at the server without the sending of any further assistance data to the target. In either case, steps 5 and 6 are then omitted.
- 5. If the server can support the request in step 3, it ceases to support the request in step 1 following step 4. Note that due to race conditions, one or more repetitions of step 2 may be perceived to occur by the target following step 3 and prior to step 4. When the first updated triggering or periodicity condition occurs following step 4, the server sends an unsolicited LPP ProvideAssistanceData message to the target containing the session ID S, an indication that this is periodic/triggered assistance data and LPPe data parameters containing the new assistance data confirmed or defined

- in step 4. The message continues to uses transaction ID T2.
- 6. The server may continue to send further LPP ProvideAssistanceData messages to the target containing the session ID S and LPPe data parameters containing the new assistance data confirmed or redefined in step 4 when each additional triggering or periodicity condition occurs. If the duration or other conditions for ending the assistance data transfer occur, the last LPP *ProvideAssistanceData* message transferred indicates the end of transaction T2. If before this occurs the target needs to update the type of assistance data, triggering or periodicity conditions and/or duration or other conditions for terminating the transfer, steps 3 and 4 are repeated.

### 5.2.1.3 Server Update

Figure 3: shows how the server may update an ongoing a Periodic/Triggered Assistance Data Transfer that was started according to section 5.2.1.1.

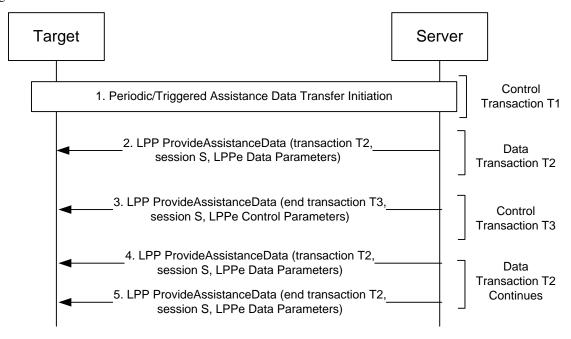


Figure 3: LPPe Periodic/Triggered Assistance Data transfer procedure with Server Update

- 1. Steps 1 and 2 of Figure 1 are performed to start an LPPe Periodic/Triggered Assistance Data transfer procedure with Update and using a periodic/triggered session ID S.
- 2. The server may send zero, one or more LPP ProvideAssistanceData messages to the target containing the assistance data agreed in step 1 and using a transaction ID T2.
- 3. If, before the delivery of assistance data has terminated, the server needs to update the type of assistance data and/or the triggering and periodicity conditions and/or the duration or conditions for termination, the server sends an unsolicited LPP ProvideAssistanceData message to the target using some available transaction ID T3. The ID T3 shall be different to T2. The message contains the periodic/triggered session ID S, an indication this is a server update for a Periodic/Triggered Assistance Data transfer and LPPe control parameters identifying any new type of assistance data to be provided, any new triggering or periodicity conditions for sending it and any new duration or specific conditions for ending the assistance data transfer. After sending this message, the server ceases to transfer assistance data according to step 2.
- 4. When the first updated triggering or periodicity condition occurs (as defined in step 3) following step 3, the server sends an unsolicited LPP ProvideAssistanceData message to the target containing the periodic/triggered session ID S, an indication that this is periodic/triggered assistance data and LPPe data parameters containing the new assistance data defined in step 3. The message continues to uses transaction ID T2.
- 5. The server may continue to send further LPP ProvideAssistanceData messages to the target containing the periodic/triggered session ID S and LPPe data parameters containing the new assistance data defined in step 3 when

each additional triggering or periodicity condition occurs. If the duration or other conditions for ending the assistance data transfer occur, the last LPP *ProvideAssistanceData* message transferred indicates the end of transaction T2. If before this the server needs to update the type of assistance data, triggering or periodicity conditions and/or duration or other conditions for terminating the transfer, step 3 is repeated.

# 5.2.2 Periodic/Triggered Location Information Transfer with Update

This procedure enables a server to request a target to send location information periodically either at defined intervals or when specific triggering criteria are met. The procedure also allows a target or a server to modify the type of location information and/or the periodicity and triggering criteria while the delivery procedure is ongoing. The procedure shall not be combined with the support of any other location information and shall thus use LPP transactions that are dedicated to starting, transferring or updating one specific type of Periodic/Triggered Location Information.

## 5.2.2.1 Initiating and Terminating the Procedure

Figure 4: shows how a Periodic/Triggered Location Information Transfer with Update may be initiated and terminated.

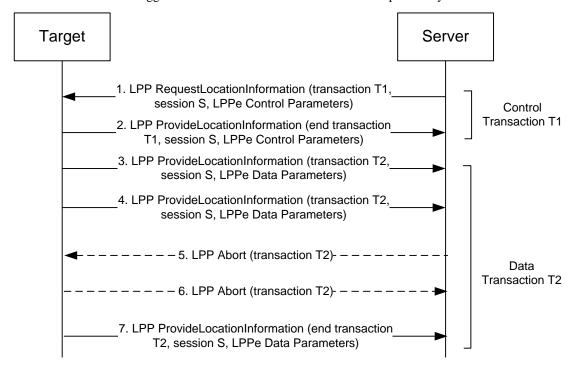


Figure 4: LPPe Periodic/Triggered Location Information transfer procedure with Update

- 1. The server sends an LPP RequestLocationInformation message to the target using some available transaction ID T1. The message contains a periodic/triggered session ID S (different to any other LPPe periodic/triggered session ID currently in use between the target and server), an indication that this is an initial request for a Periodic/Triggered Location Information transfer and LPPe control parameters identifying the type of location information being requested, the triggering or periodicity conditions for sending it and either a duration or other specific conditions for ending the location information transfer.
- 2. The target responds with an LPP ProvideLocationInformation message to the server. The message uses the transaction ID T1 in step 1 and indicates the end of this transaction. The message contains the periodic/triggered session ID S, an indication that this is a response to an initial request, and LPPe control parameters indicating whether or not the request in step 1 can be supported. If the request can be supported, the control parameters may explicitly confirm or redefine the type of location information, the triggering or periodicity parameters and the duration or other conditions for ending the location information transfer. Further characteristics of the location information to be delivered may also be provided. If the procedure cannot be supported, an error reason shall be provided at the LPPe level and remaining steps are then not performed.

- 3. When the first triggering or periodicity condition occurs, the target sends an unsolicited LPP ProvideLocationInformation message to the server containing the periodic/triggered session ID S, an indication that this is a periodic/triggered location information delivery, and LPPe data parameters containing the location information confirmed or defined in step 2. The message uses some available transaction ID T2 that may be different to T1.
- 4. The target may continue to send further LPP ProvideLocationInformation message to the server containing the location information confirmed or redefined in step 2 when each additional triggering or periodicity condition occurs.
- 5. If an error condition occurs at the server that requires the session to end, the server sends an LPP Abort to the target for transaction T2 that may optionally include LPP and/or LPPe error codes. Remaining steps are then omitted. Error conditions that may induce an abort include an attempt by either end to update the location information transfer, as described in sections 5.2.2.2 and 5.2.2.3, where the final control parameters provided by the target are not acceptable to the server.
- 6. If an error condition occurs at the target that requires the session to end without the delivery of further location information, the target sends an LPP Abort to the server for transaction T2 that may optionally include LPP and/or LPPe error codes. Remaining steps are then omitted.
- 7. When the duration or other conditions for ending the location information transfer occur, the last LPP *ProvideLocationInformation* message transferred indicates the end of transaction T2. Terminating the transfer as in this step is preferred over the use of an abort (as in step 6) where possible, since additional termination information specific to the location information transfer may then be included.

### 5.2.2.2 Server Update

Figure 5: shows how the server may update an ongoing a Periodic/Triggered Location Information Transfer that was started according to section 5.2.2.1.

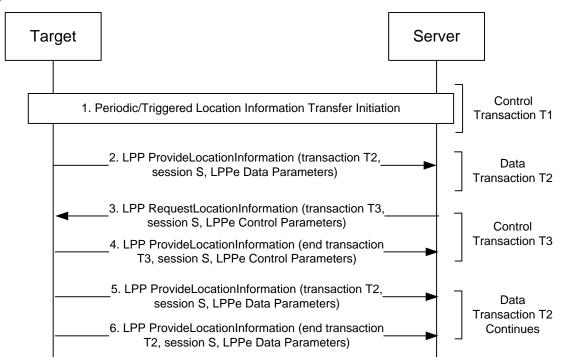


Figure 5: LPPe Periodic/Triggered Location Information transfer procedure with Server Update

- 1. Steps 1 and 2 of Figure 4 are performed to start an LPPe Periodic/Triggered Location Information transfer procedure with Update and using a session ID S.
- 2. The target may send zero, one or more LPP ProvideLocationInformation messages to the server containing the location information agreed in step 1 and using a transaction ID T2.

- 3. If, before the delivery of location information has terminated, the server needs to update the type of location information and/or the triggering and periodicity conditions and/or duration or conditions for termination, the server sends an LPP RequestLocationInformation message to the target using some available transaction ID T3. The ID T3 shall be different to T2 (if T2 has been started). The message contains the periodic/triggered session ID S, an indication that this is an update request for a Periodic/Triggered Location Information transfer and LPPe control parameters identifying any new type of location information being requested, any new triggering or periodicity conditions for sending it and any new duration or specific conditions for ending the location information transfer. The control parameters shall also indicate whether the previous location information delivery shall continue or be aborted if the new request cannot be supported.
- 4. The target responds with an LPP ProvideLocationInformation message to the server. The message uses the transaction ID T3 and indicates the end of this transaction. The message contains the periodic/triggered session ID S and an indication that this is a response to an update request. The message also contains LPPe control parameters indicating whether or not the update request in step 3 can be supported. If the request can be supported, the control parameters may explicitly confirm or redefine any new type of location information, and new triggering or periodicity parameters and any new duration or other conditions for ending the location information transfer. Further characteristics of the location information to be delivered may also be provided. If the request in step 3 cannot be supported, then, if requested in step 3, the earlier request in step 1 shall continue via further repetitions of step 2 until it ends normally or is modified by a repetition of step 3 or is aborted. But if requested otherwise in step 3, the earlier request (including transaction T2) shall be aborted at the target without the sending of any further location information to the server. In either case, steps 5 and 6 are then omitted.
- 5. If the target can support the request in step 3, it ceases to support the request in step 1 following step 4. Note that due to race conditions, one or more repetitions of step 2 may be perceived to occur by the server following step 3 and prior to step 4. When the first updated triggering or periodicity condition occurs following step 4, the target sends an unsolicited LPP ProvideLocationInformation message to the server containing the periodic/triggered session ID S, an indication that this is periodic/triggered location information and LPPe data parameters containing the new location information confirmed or defined in step 4. The message continues to uses transaction ID T2.
- 6. The target may continue to send further LPP ProvideLocationInformation messages to the server containing the periodic/triggered session ID S and LPPe data parameters containing the new location information confirmed or redefined in step 4 when each additional triggering or periodicity condition occurs. If the duration or other conditions for ending the location information transfer occur, the last LPP ProvideLocationInformation message transferred indicates the end of transaction T2. If before this occurs the server needs to update the type of location information, triggering or periodicity conditions and/or duration or other conditions for terminating the transfer, steps 3 and 4 are repeated.

#### 5.2.2.3 Target Update

Figure 6 shows how the target may update an ongoing a Periodic/Triggered Location Information Transfer that was started according to section 5.2.2.1.

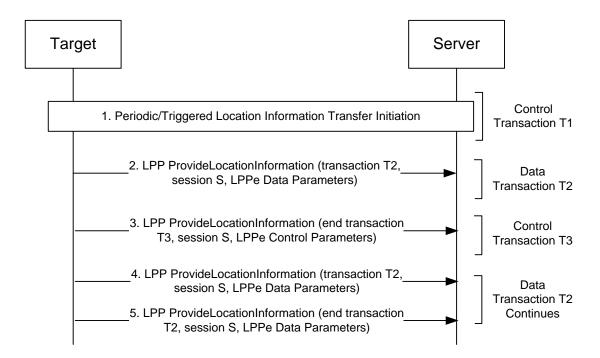


Figure 6: LPPe Periodic/Triggered Location Information transfer procedure with Target Update

- 1. Steps 1 and 2 of Figure 4 are performed to start an LPPe Periodic/Triggered Location Information transfer procedure with Update and using a session ID S.
- 2. The target may send zero, one or more LPP ProvideLocationInformation messages to the server containing the location information agreed in step 1 and using a transaction ID T2.
- 3. If, before the delivery of location information has terminated, the target needs to update the type of location information and/or the triggering and periodicity conditions and/or duration or conditions for termination, the target sends an unsolicited LPP ProvideLocationInformation message to the server using some available transaction ID T3. The ID T3 shall be different to T2 (if T2 has been started). The message contains the periodic/triggered session ID S, an indication that this is a target update for a Periodic/Triggered Location Information transfer and LPPe control parameters identifying any new type of location information to be provided, any new triggering or periodicity conditions for sending it and any new duration or specific conditions for ending the location information transfer. After sending this message, the target ceases to transfer location information according to step 2.
- 4. When the first updated triggering or periodicity condition occurs (as defined in step 3) following step 3, the target sends an unsolicited LPP ProvideLocationInformation message to the server containing the periodic/triggered session ID S, an indication that this is periodic/triggered location information and LPPe data parameters containing the new location information defined in step 3. The message continues to uses transaction ID T2.
- 5. The target may continue to send further LPP ProvideLocationInformation messages to the server containing the periodic/triggered session ID S and LPPe data parameters containing the new location information defined in step 3 when each additional triggering or periodicity condition occurs. If the duration or other conditions for ending the location information transfer occur, the last LPP ProvideLocationInformation message transferred indicates the end of transaction T2. If before this occurs the target needs to update the type of location information, triggering or periodicity conditions and/or duration or other conditions for terminating the transfer, step 3 is repeated.

# 5.2.3 Segmented Assistance Data Transfer

This procedure enables a server to transfer a large volume of assistance data (e.g. several Mbytes or more) in separate LPP/LPPe messages at a rate convenient to both the server and target. The procedure may be used to avoid target and server congestion including avoiding interference with other location activities being performed by the target and server. The procedure may be optionally used by a server to transfer any type of assistance data to a target and applies to both solicited and unsolicited transfer. The procedure may be used to transfer assistance data when the amount of assistance data would

otherwise result in an LPPe message too large to transfer using the underlying transport protocol or location protocol. For example, the maximum message size for SUPL is restricted to less than 65535 octets. The maximum positioning payload carried within a SUPL message is limited to a size of 60,000 octets. For an LPP/LPPe message larger than this and to be transferred in a SUPL message, segmented assistance data transfer can be used. The procedure makes use of the LPP reliable transport capabilities defined in [LPP].

#### 5.2.3.1 Basic Procedure

The basic procedure supports transfer of assistance data using a connection and, where applicable, a location session between the target and server that remain established during the whole transfer procedure.

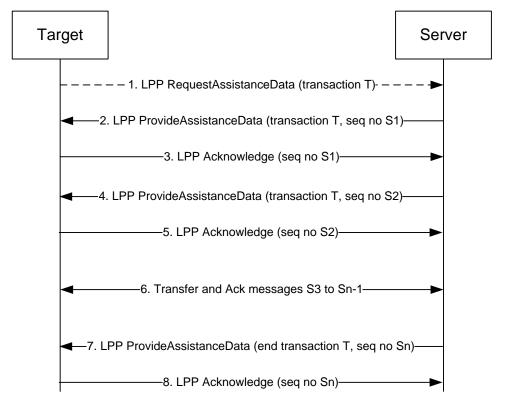


Figure 7: LPPe Segmented Assist ance Data Transfer

- 1. Optionally, the target sends an LPP request for assistance data to the server as part of a new transaction with transaction ID T. The target may include a preference to transfer the assistance data in a segmented form. Note that such a preference is not mandatory on the server (i.e. can be ignored).
- 2. The server divides the assistance data to be transferred to the target into n portions. If step 1 was performed, the assistance data comprises everything requested by the target that is available to the server. Each portion of assistance data must be capable of being transferred in a well formed LPP/LPPe Provide Assistance Data message (i.e. a message that can be decoded and interpreted independently of any other message). Assistance data that is part of an octet string can be split between consecutive messages with the target required to concatenate the different portions received into a single octet string. Some assistance data may be duplicated in two or more messages if portions of assistance data that are transferred in different messages must be accompanied by the same mandatory parameters. In that case all appearances of the same mandatory parameter must contain identical data. Optional parameters that appear in more than one segment shall include the same values in each appearance. Other assistance data may need to be split into different messages carrying the same parameters but with different data e.g. assistance data related to different GNSS SVs. The server sends the first portion of assistance data in an LPP message carrying a reliable transport sequence number S1. The message includes a transaction ID T that is the same as in step 1 if step 1 occurred and does not indicate that transaction T is ended. The message requests an LPP reliable transport acknowledgment.

- 3. The target recognizes that the assistance data will be transferred in a sequence of LPP messages from the indication in step 2 that the transaction T is not ended. The target acknowledges receipt of the message in step 2 by returning an LPP reliable transport acknowledgment (which shall not be piggybacked on a normal LPP message). The target may use the LPP acknowledgment to flow control the server e.g. may delay sending the acknowledgment until the target is ready to receive the next message. Note, that the LPP acknowledgment only confirms receipt of the message in step 2 and does not confirm that the message was necessarily correct (e.g. decodable).
- 4. After and only after receiving the acknowledgment in step 3, the server sends the second portion of assistance data in an LPP message carrying a new sequence number S2 and requesting acknowledgment. If the server does not receive the acknowledgment in step 3 after some timeout period, the server may retransmit the LPP message in step 2 as described in [LPP]. The target discards any duplicate LPP messages (recognized by use of the same sequence number) but still returns an acknowledgment.
- 5. The target acknowledges receipt of the message in step 4 with an LPP acknowledgment.
- 6. The server transfers and the target acknowledges assistance data contained in LPP messages with sequence numbers S3 to Sn-1 by repeating steps 4 and 5. At any time during the transfer, either end may abort the transfer by sending an LPP Abort message to the other end. If the target detects an error in any received LPP message from the server, it may return an LPP Error message indicating the error. This shall also terminate the transfer.
- 7. The server transfers the last (nth) portion of assistance data in an LPP message with sequence number Sn and requesting an acknowledgment. The server includes an indication that this message ends transaction T.
- 8. The target acknowledges the message in step 7.

## 5.2.3.2 Procedure with Resume Capability

With the resume capability, segmented assistance data transfer can be successful even when the connection and/or session between the target and server are released and later reestablished before the transfer is complete.

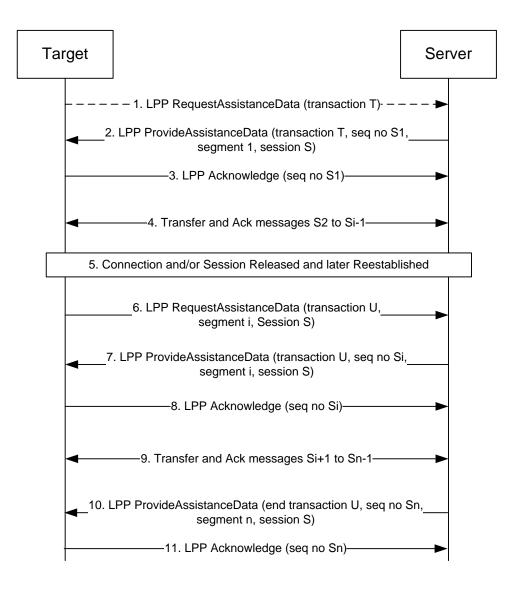


Figure 8: LPPe Segmented Assistance Data Transfer with Resume Capability

- 1. Optionally, the target sends an LPP request for assistance data to the server as part of a new transaction with transaction ID T. The target may include a preference to transfer the assistance data in a segmented form with resume capability.
- 2. This step is the same as step 2 for Figure 7 except that the server assigns a unique session ID S and includes this in the first LPP Provide Assistance Data message together with an indication that this is the first segment of assistance data.
- 3. This step is the same as step 3 for Figure 7.
- 4. The server continues to transfer more assistance data to the target as described for Figure 7. The server shall include the session ID S and the segment number in each subsequent Provide Assistance Data message. The server sends segments 2 to i-1. Note that if retransmission occurs, message contents remain the same as for the first transmission (including the sequence number and segment number).
- 5. The connection (e.g. secure IP connection) and/or session (e.g. SUPL session) between the target and server are released or fail prematurely. The connection and/session are later re-established e.g. in order to complete the assistance data transfer or for other reasons.
- 6. When the target recognizes that the session and/or connection have been restored, it sends an LPP Request Assistance Data message to the server containing the session ID S and the segment number i of the next expected LPP Provide

- Assistance Data message. The message shall contain no request for other assistance data. The transaction ID U for this message need not be the same as the previous transaction ID T.
- 7. The server resumes the assistance data transfer interrupted by step 5 by sending the i.th portion of assistance data in an LPP Provide Assistance Data message carrying the transaction ID U, a sequence number Si, the session ID S and an indication that this is the i.th segment. The message also requests an acknowledgment. If the server does not receive the request in step 6 (e.g. because the target is not aware that the connection and/or session have been restored to the same server), it may resume the assistance transfer unsolicited. In that case, the server shall begin by sending or resending either LPP message i if message i-1 was acknowledged before step 5 or message i-1 if the acknowledgment for i-1 did not reach the server before step 5. If the server had aborted the transfer (e.g. due to a long timeout period during step 5), it returns an LPP Error message instead of the next assistance data segment and the remaining steps are omitted. If steps 6 and 7 occur in parallel, the server returns an LPP Error for step 6 and the target continues from step 7.
- 8. The target returns an acknowledgment for the message in step 7 and discards the message if this was already received just before step 5. If the target had aborted the transfer (e.g. due to a long timeout period in step 5), it instead returns an LPP Error message to the server and the remaining steps are omitted.
- 9. The server transfers segments i+1 to n-1 to the target as in step 4.
- 10. This step is the same as step 7 for Figure 7 except that the server may include the session ID S and the segment number n.
- 11. The target acknowledges the message in step 10.

# 5.2.4 Segmented Location Information Transfer

This procedure enables a target to transfer a large volume of location information in separate LPP/LPPe messages at a rate convenient to both the target and server. The procedure may be used to avoid server and target congestion including avoiding interference with other location activities being performed by the server and target. The procedure may be optionally used by a target to transfer any type of location information to a server and applies to both solicited and unsolicited transfer. The procedure may be used to transfer location information when the amount of location information would otherwise result in an LPPe message too large to transfer using the underlying transport protocol or location protocol. For example, the maximum message size for SUPL is restricted to less than 65335 octets. For an LPP/LPPe message larger than this and to be transferred in a SUPL message, segmented location information transfer can be used. The procedure makes use of the LPP reliable transport capabilities defined in [LPP].

#### 5.2.4.1 Basic Procedure

The basic procedure supports transfer of Location information using a connection and, where applicable, a location session between the server and target that remain established during the whole transfer procedure.

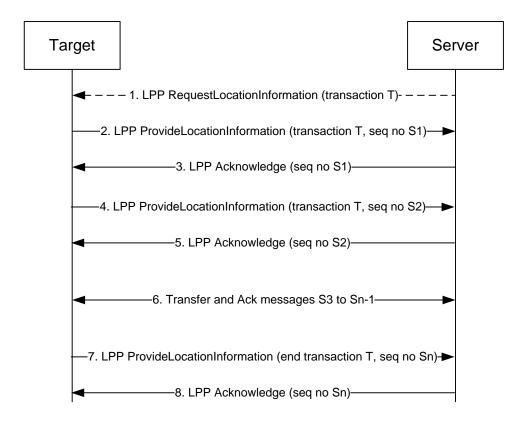


Figure 9: LPPe Segmented Location Information Transfer

- 1. Optionally, the server sends an LPP request for Location information to the target as part of a new transaction with transaction ID T. The server may include a preference to transfer the location information in a segmented form. Note that such a preference is not mandatory on the target (i.e. can be ignored).
- 2. The target divides the location information to be transferred to the server into n portions. If step 1 was performed, the location information comprises everything requested by the server that is available to the target Each portion of location information must be capable of being transferred in a well formed LPP/LPPe Provide Location information message (i.e. a message that can be decoded and interpreted independently of any other message). Location information that is part of an octet string can be split between consecutive messages with the server required to concatenate the different portions received into a single octet string. Some location information may be duplicated in two or more messages if portions of location information that are transferred in different messages must be accompanied by the same mandatory parameters. In that case all appearances of the same mandatory parameter must contain identical data. Optional parameters that appear in more than one segment shall include the same values in each appearance. Other location information may need to be split into different messages carrying the same parameters but with different data e.g. location information related to different GNSS SVs. The target sends the first portion of location information in an LPP message carrying a reliable transport sequence number S1. The message includes a transaction ID T that is the same as in step 1 if step 1 occurred and does not indicate that transaction T is ended. The message requests an LPP reliable transport acknowledgment.
- 3. The server recognizes that the location information will be transferred in a sequence of LPP messages from the indication in step 2 that the transaction T is not ended. The server acknowledges receipt of the message in step 2 by returning an LPP reliable transport acknowledgment (which shall not be piggybacked on a normal LPP message). The server may use the LPP acknowledgment to flow control the target e.g. may delay sending the acknowledgment until the server is ready to receive the next message. Note, that the LPP acknowledgment only confirms receipt of the message in step 2 and does not confirm that the message was necessarily correct (e.g. decodable).
- 4. After and only after receiving the acknowledgment in step 3, the target sends the second portion of location information in an LPP message carrying a new sequence number S2 and requesting acknowledgment. If the target does not receive the acknowledgment in step 3 after some timeout period, the target may retransmit the LPP message

- in step 2 as described in [LPP]. The server discards any duplicate LPP messages (recognized by use of the same sequence number) but still returns an acknowledgment.
- 5. The server acknowledges receipt of the message in step 4 with an LPP acknowledgment.
- 6. The target transfers and the server acknowledges location information contained in LPP messages with sequence numbers S3 to Sn-1 by repeating steps 4 and 5. At any time during the transfer, either end may abort the transfer by sending an LPP Abort message to the other end. If the server detects an error in any received LPP message from the target, it may return an LPP Error message indicating the error. This shall also terminate the transfer.
- 7. The target transfers the last (nth) portion of location information in an LPP message with sequence number Sn and requesting an acknowledgment. The target includes an indication that this message ends transaction T.
- 8. The server acknowledges the message in step 7.

### 5.2.4.2 Procedure with Resume Capability

With the resume capability, segmented location information transfer can be successful even when the connection and/or session between the server and target are released and later reestablished before the transfer is complete.




Figure 10: LPPe Segmented Location information Transfer with Resume Capability

1. Optionally, the server sends an LPP request for location information to the target as part of a new transaction with

- transaction ID T. The server may include a preference to transfer the location information in a segmented form with resume capability.
- 2. This step is the same as step 2 for Figure 9except that the target assigns a unique session ID S and includes this in the first LPP Provide Location information message together with an indication that this is the first segment of location information.
- 3. This step is the same as step 3 for Figure 9.
- 4. The target continues to transfer more location information to the server as described for Figure 9. The target shall include the session ID S and the segment number in each subsequent Provide Location information message. The target sends segments 2 to i-1. Note that if retransmission occurs, message contents remain the same as for the first transmission (including the sequence number and segment number).
- 5. The connection (e.g. secure IP connection) and/or session (e.g. SUPL session) between the server and target are released or fail prematurely. The connection and/session are later re-established e.g. in order to complete the location information transfer or for other reasons.
- 6. When the server recognizes that the session and/or connection have been restored, it sends an LPP Request Location information message to the target containing the session ID S and the segment number i of the next expected LPP Provide Location information message. The message shall contain no request for other location information. The transaction ID U for this message need not be the same as the previous transaction ID T.
- 7. The target resumes the location information transfer interrupted by step 5 by sending the i.th portion of location information in an LPP Provide Location information message carrying the transaction ID U, a sequence number Si, the session ID S and an indication that this is the i.th segment. The message also requests an acknowledgment. If the target does not receive the request in step 6 (e.g. because the server is not aware that the connection and/or session have been restored to the same target), it may resume the location information transfer unsolicited. In that case, the target shall begin by sending or resending either LPP message i if message i-1 was acknowledged before step 5 or message i-1 if the acknowledgment for i-1 did not reach the target before step 5. If the target had aborted the transfer (e.g. due to a long timeout period during step 5), it returns an LPP Error message instead of the next location information segment and the remaining steps are omitted. If steps 6 and 7 occur in parallel, the target returns an LPP Error for step 6 and the server continues from step 7.
- 8. The server returns an acknowledgment for the message in step 7 and discards the message if this was already received just before step 5. If the server had aborted the transfer (e.g. due to a long timeout period in step 5), it instead returns an LPP Error message to the target and the remaining steps are omitted.
- 9. The target transfers segments i+1 to n-1 to the server as in step 4.
- 10. This step is the same as step 7 for Figure 9 except that the target includes the session ID S and the segment number n.
- 11. The server acknowledges the message in step 10.

### 5.3 LPPe Mode

According to 3GPP TS 36.355 [LPP], LPP is always used between a target device and a server and supports three types of procedures each with a specific directionality. Thus, capabilities may only be requested by a server from a target and are only sent from the target to the server; assistance data may only be requested by a target from a server and is only sent from a server to a target; and location information may only be requested by a server from a target and is only sent from a server. These limitations are compatible with a control plane solution between a network server and wireless terminal device but become restrictive for a user plane solution between arbitrary end points. In order to retain compliance to the procedures in [LPP] but enable wider flexibility among LPPe supporting endpoints, a mode is introduced that qualifies how a particular LPP/LPPe procedure is being used. In this version of LPPe, the following modes are supported.

Mode	Description	Applicable LPP Procedures
Normal (default)	The server and target roles are as defined in the LPP transaction ID	All
Reversed	The server and target roles are temporarily reversed in the LPP transaction. Thus, the	Solicited and Unsolicited Provide

real server indicates it is the target in the	Capabilities.
LPP transaction ID and the real target indicates it is the server. Normal LPP rules are then followed concerning the directionality of transactions – e.g. the real server may send an LPP Provide Capabilities to the real target because at an LPPe level the real server appears to be the target for which such a transfer is allowed.	Solicited and Unsolicited Provide Location Information

**Table 2: LPPe Modes** 

In this version of LPPe, the reversed mode is applicable to a solicited or unsolicited provision of capabilities from a real server to a real target and to a solicited or unsolicited provision of location information from a real server to a real target. In the first case, the capabilities being requested or provided are those of the server to support the corresponding capabilities in the target (e.g. if the real server indicates a capability C, it means the target can make use of C if the target supports C). In the second case, the location being requested or provided is that of the real target device. Since in LPP and LPPe, the Request and Provide Location Information messages can indicate measurements as well as a location estimate, some restrictions are needed for reversed mode usage as shown in Table 3 and Table 4.

LPP/LPPe Parameter Type	Parameter(s)	Restrictions
LPP Position Method Parameters (A-GNSS, OTDOA, ECID)	All	Not Allowed
LPP Common Parameters	Location Information Type	Shall indicate "Location Estimate Required"
	QoS	Allowed (if not included server may assume any QoS unless high accuracy AGNSS is requested)
	Location Coordinate Types	Allowed
	Velocity Types	Allowed
	All other parameters	Not Allowed
LPPe Position Method Parameters	AGNSS: High Accuracy Method Requested (Boolean set to TRUE)	Allowed
	All other parameters	Not Allowed
LPPe Common Parameters	All	Not Allowed

Table 3: Restriction on use of an LPP/LPPe Request Location Information in Reversed Mode

LPP/LPPe Parameter Type	Parameter(s)	Restrictions
LPP Position Method Parameters (A-GNSS, OTDOA, ECID)	All	Not Allowed
LPP Common Parameters	Location Estimate	Allowed
	Velocity Estimate	Allowed
	Location Error	Allowed

	All other parameters	Not Allowed
LPPe Position Method Parameters	All	Not Allowed
LPPe Common Parameters	High Accuracy Location Estimate	Allowed
	High Accuracy Velocity Estimate	Allowed
	All other parameters	Not Allowed

Table 4: Restriction on use of an LPP/LPPe Provide Location Information in Reversed Mode

An endpoint may only use the Reversed mode when it is known that the other end also supports LPPe. This is to avoid LPP errors for an endpoint receiver that supports LPP but not LPPe.

# 6. Information Element Abstract Syntax Definition

# 6.1 General

The contents of each LPPe payload and message extensions are specified in Chapters 6.2 and 6.3, respectively, using ASN.1 to specify the syntax and using tables, when needed, to provide information on the fields and parameters in the message. The information elements carried within the message extensions are specified as type definitions in Chapters 6.4 and 6.5.

When necessary, appendices are used to provide further information, such as formulae, on the usage of the data content.

LPPe re-uses as far as possible the data definitions from [LPP] in order to avoid duplication.

The ASN.1 in this section uses the same format and coding conventions as described in [LPP].

# 6.2 LPPe Message Extension

# 6.2.1 LPP data type imports

LPPe uses as far as possible the data definitions from the [LPP] in order to avoid duplication. This ASN.1 snippet defines the imports from [LPP].

```
-- ASN1START

OMA-LPPE DEFINITIONS AUTOMATIC TAGS ::=
BEGIN

IMPORTS GNSS-ID, GNSS-SignalID, GNSS-SignalIDs, GNSS-SystemTime, SV-ID,
ECID-SignalMeasurementInformation, CellGlobalIdGERAN, CellGlobalIdEUTRA-AndUTRA,
OTDOA-ReferenceCellInfo, OTDOA-NeighbourCellInfoElement, maxFreqLayers, ARFCN-ValueEUTRA,
Ellipsoid-Point, EllipsoidPointWithAltitude, EllipsoidPointWithAltitudeAndUncertaintyEllipsoid,
NetworkTime, GNSS-ID-Bitmap, ARFCN-ValueUTRA, ARFCN-ValueEUTRA-v9a0, Velocity FROM LPP-PDU-Definitions;
-- ASN1STOP
```

# 6.2.2 Message extension definitions

The IE *OMA-LPPe-MessageExtension* carries version information and the actual data carried in the extension. A single *OMA-LPPe-MessageExtension* carries one extension message and all the LPPe information associated with that type.

```
-- ASN1START
OMA-LPPe-MessageExtension ::= SEQUENCE {
   lppeCompatibilityLevel OMA-LPPe-LPPeCompatibilityLevel,
                                  OMA-LPPe-LPPeVersion,
   lppeVersion
   lppeMode
                                  OMA-LPPe-LPPeMode,
   messageExtensionBody
                                  OMA-LPPe-MessageExtensionBody,
OMA-LPPe-LPPeCompatibilityLevel ::= INTEGER (0..15)
OMA-LPPe-LPPeVersion ::= SEQUENCE {
   majorVersion INTEGER(0..255),
   minorVersion
                       INTEGER (0..255)
OMA-LPPe-LPPeMode ::= ENUMERATED {
   normal.
   reversed,
```

```
OMA-LPPe-MessageExtensionBody ::= CHOICE {
                                    OMA-LPPe-RequestCapabilities,
        requestCapabilities
                                    --Shall only be used in the EPDU in LPP RequestCapabilities
        provideCapabilities
                                    OMA-LPPe-ProvideCapabilities,
                                    --Shall only be used in the EPDU in LPP ProvideCapabilities
        requestAssistanceData
                                   OMA-LPPe-RequestAssistanceData,
                                    --Shall only be used in the EPDU in LPP RequestAssistanceData
        provideAssistanceData
                                    OMA-LPPe-ProvideAssistanceData,
                                    --Shall only be used in the EPDU in LPP ProvideAssistanceData
        requestLocationInformation OMA-LPPe-RequestLocationInformation,
                                    --Shall only be used in the EPDU in LPP RequestLocationInformation
        provideLocationInformation OMA-LPPe-ProvideLocationInformation,
                                    --Shall only be used in the EPDU in LPP ProvideLocationInformation
                                    {\tt OMA-LPPe-Error}, --Shall only be used in the EPDU in LPP Error
        error
                                    OMA-LPPe-Abort, --Shall only be used in the EPDU in LPP Abort
        abort
-- ASN1STOP
```

#### LPPe-Message Extension field descriptions

#### lppeCompatibilityLevel

This field provides the compatibility level of the OMA LPP Extensions Release. The compatibility level in this version of LPPe is zero.

#### majorVersion

This field provides the major version of the OMA LPP Extensions Release, i.e. in the version notation x.y the major version is x. The major version in this version of LPPe is one.

#### minorVersion

This field provides the minor version of the OMA LPP Extensions Release, i.e. in the version notation x.y the minor version is y The minor version in this version of LPPe is zero.

#### lppeMode

This field qualifies the server and target roles defined in the LPP transaction ID.

# 6.3 Message extension IEs

The present chapter details the message extensions provided by LPPe for the 3GPP-defined LPP.

# 6.3.1 Request Capabilities

The *OMA-LPPe-RequestCapabilities* message extension requests capability information on LPPe-defined assistance data and individual positioning methods.

```
-- ASN1START
OMA-LPPe-RequestCapabilities ::= SEQUENCE {
   commonIEsRequestCapabilities
                                           OMA-LPPe-CommonIEsRequestCapabilities
                                                                                  OPTIONAL,
   agnss-RequestCapabilities
                                          OMA-LPPe-AGNSS-RequestCapabilities
                                                                                  OPTIONAL.
   otdoa-RequestCapabilities
                                          OMA-LPPe-OTDOA-RequestCapabilities
                                                                                  OPTIONAL,
   eotd-RequestCapabilities
                                          OMA-LPPe-EOTD-RequestCapabilities
                                                                                  OPTIONAL.
   otdoa-utra-RequestCapabilities
                                           OMA-LPPe-OTDOA-UTRA-RequestCapabilities OPTIONAL,
   ecid-lte-RequestCapabilities
                                          OMA-LPPe-ECID-LTE-RequestCapabilities OPTIONAL,
   ecid-gsm-RequestCapabilities
                                          OMA-LPPe-ECID-GSM-RequestCapabilities OPTIONAL,
   ecid-utra-RequestCapabilities
                                          OMA-LPPe-ECID-UTRA-RequestCapabilities OPTIONAL,
   wlan-ap-RequestCapabilities
                                          OMA-LPPe-WLAN-AP-RequestCapabilities
                                                                                  OPTIONAL,
   ecid-wimax-RequestCapabilities
                                          OMA-LPPe-ECID-WiMax-RequestCapabilities OPTIONAL,
                                          OMA-LPPe-Sensor-RequestCapabilities
                                                                                  OPTIONAL,
   sensor-RequestCapabilities
   srn-RequestCapabilities
                                          OMA-LPPe-SRN-RequestCapabilities
                                                                                  OPTIONAL,
-- ASN1STOP
```

# 6.3.2 Provide Capabilities

The *OMA-LPPe-ProvideCapabilities* message extension provides capability information on LPPe-defined assistance data and individual positioning methods.

```
-- ASN1START
OMA-LPPe-ProvideCapabilities::= SEQUENCE {
    commonIEsProvideCapabilities
                                                    OMA-LPPe-CommonIEsProvideCapabilities
                                                                                                          OPTIONAL,
    agnss-ProvideCapabilities
                                                    OMA-LPPe-AGNSS-ProvideCapabilities
                                                                                                         OPTIONAL.
                                                   OMA-LPPe-OTDOA-ProvideCapabilities
                                               OMA-LPPe-EOTD-ProvideCapabilities
OMA-LPPe-OTDOA-LUTBA
    otdoa-ProvideCapabilities
                                                                                                        OPTIONAL,
                                                                                                        OPTIONAL,
    eotd-ProvideCapabilities
    otdoa-utra-ProvideCapabilities
                                                    OMA-LPPe-OTDOA-UTRA-ProvideCapabilities
                                                                                                         OPTIONAL,
                                                  OMA-LPPe-ECID-LTE-ProvideCapabilities
                                                                                                        OPTIONAL,
    ecid-lte-ProvideCapabilities
    ecid-gsm-ProvideCapabilities
                                                  OMA-LPPe-ECID-GSM-ProvideCapabilities
                                                                                                        OPTIONAL,
    ecid-gsm-ProvideCapabilities
wlan-ap-ProvideCapabilities
ecid-wimax-ProvideCapabilities
sensor-ProvideCapabilities
                                                    OMA-LPPe-ECID-UTRA-ProvideCapabilities
                                                                                                         OPTIONAL,
                                                 OMA-LPPe-ECID-UTRA-ProvideCapabilities OPTIONAL,
OMA-LPPe-WLAN-AP-ProvideCapabilities OPTIONAL,
OMA-LPPe-ECID-WiMax-ProvideCapabilities OPTIONAL,
OMA-LPPe-Sensor-ProvideCapabilities OPTIONAL,
                                                    OMA-LPPe-Sensor-ProvideCapabilities
    srn-ProvideCapabilities
                                                    OMA-LPPe-SRN-ProvideCapabilities
                                                                                                         OPTIONAL,
-- ASN1STOP
```

# 6.3.3 Request Assistance Data

The OMA-LPPe-RequestAssistanceData message extension requests assistance data for the individual positioning methods.

```
-- ASN1START
OMA-LPPe-RequestAssistanceData ::= SEQUENCE {
      commonIEsRequestAssistanceData
                                                                  OMA-LPPe-CommonIEsRequestAssistanceData
                                                                                                                                       OPTIONAL,
      agnss-RequestAssistanceData
                                                                   OMA-LPPe-AGNSS-RequestAssistanceData
                                                                                                                                       OPTIONAL,
     otdoa-RequestAssistanceData
     otdoa-RequestAssistanceData OMA-LPPe-OTDOA-RequestAssistanceData otdoa-utra-RequestAssistanceData OMA-LPPe-OTDOA-UTRA-RequestAssistanceData otdoa-utra-RequestAssistanceData OMA-LPPe-ECID-LTE-RequestAssistanceData
                                                                                                                                     OPTIONAL,
                                                                                                                                      OPTIONAL,
                                                                  OMA-LPPe-OTDOA-UTRA-RequestAssistanceData OPTIONAL,
      ecid-lte-RequestAssistanceData
     ecid-lte-RequestAssistanceData
ecid-gsm-RequestAssistanceData
ecid-utra-RequestAssistanceData
wlan-ap-RequestAssistanceData
sensor-RequestAssistanceData
OMA-LPPe-ECID-UTRA-RequestAssistanceData
OMA-LPPe-WLAN-AP-RequestAssistanceData
OMA-LPPe-Sensor-RequestAssistanceData
OMA-LPPe-Sensor-RequestAssistanceData
OMA-LPPe-Sensor-RequestAssistanceData
                                                                                                                                      OPTIONAL,
                                                                                                                                      OPTIONAL,
                                                                                                                                       OPTIONAL,
                                                                                                                                      OPTIONAL,
                                                                                                                                      OPTIONAL,
      srn-RequestAssistanceData
                                                                  OMA-LPPe-SRN-RequestAssistanceData
                                                                                                                                       OPTIONAL,
-- ASN1STOP
```

## 6.3.4 Provide Assistance Data

The OMA-LPPe-ProvideAssistanceData message extension provides assistance data for the individual positioning methods.

```
-- ASN1START
OMA-LPPe-ProvideAssistanceData ::= SEOUENCE {
    commonIEsProvideAssistanceData OMA-LPPe-CommonIEsProvideAssistanceData
                                                                                                 OPTIONAL.
    agnss-ProvideAssistanceData
                                                OMA-LPPe-AGNSS-ProvideAssistanceData
                                                                                                 OPTIONAL,
                                             OMA-LPPe-OTDOA-ProvideAssistanceData OPTIONAL,
OMA-LPPe-EOTD-ProvideAssistanceData OPTIONAL,
OMA-LPPe-OTDOA-UTRA-ProvideAssistanceData OPTIONAL,
    otdoa-ProvideAssistanceData
    eotd-ProvideAssistanceData
                                                                                                OPTIONAL,
    otdoa-utra-ProvideAssistanceData
ecid-lte-ProvideAssistanceData
ecid-gsm-ProvideAssistanceData
                                                OMA-LPPe-ECID-LTE-ProvideAssistanceData
                                                                                                  OPTIONAL,
                                               OMA-LPPe-ECID-GSM-ProvideAssistanceData
                                                                                                OPTIONAL,
                                              OMA-LPPe-ECID-UTRA-ProvideAssistanceData OPTIONAL,
    ecid-utra-ProvideAssistanceData
    wlan-ap-ProvideAssistanceData
                                                OMA-LPPe-WLAN-AP-ProvideAssistanceData
                                                                                                 OPTIONAL,
                                                OMA-LPPe-Sensor-ProvideAssistanceData
    sensor-ProvideAssistanceData
                                                                                                  OPTIONAL.
    srn-ProvideAssistanceData
                                                OMA-LPPe-SRN-ProvideAssistanceData
                                                                                                 OPTIONAL,
-- ASN1STOP
```

# 6.3.5 Request Location Information

The OMA-LPPe-RequestLocationInformation requests position estimates and measurements.

```
-- ASN1START
OMA-LPPe-RequestLocationInformation ::= SEQUENCE {
   commonIEsRequestLocationInformation
                                       OMA-LPPe-CommonIEsRequestLocationInformation
   agnss-RequestLocationInformation
                                       OMA-LPPe-AGNSS-RequestLocationInformation
                                                                                   OPTIONAL,
   otdoa-RequestLocationInformation
                                       OMA-LPPe-OTDOA-RequestLocationInformation
                                                                                   OPTIONAL,
   eotd-RequestLocationInformation
                                       OMA-LPPe-EOTD-RequestLocationInformation
                                                                                   OPTIONAL,
   ecid-lte-RequestLocationInformation
                                       OMA-LPPe-ECID-LTE-RequestLocationInformation
                                                                                   OPTIONAL,
   ecid-gsm-RequestLocationInformation
                                       OMA-LPPe-ECID-GSM-RequestLocationInformation
                                                                                   OPTIONAL.
                                       OMA-LPPe-ECID-UTRA-RequestLocationInformation
   ecid-utra-RequestLocationInformation
                                                                                   OPTIONAL,
   wlan-ap-RequestLocationInformation
                                       OMA-LPPe-WLAN-AP-RequestLocationInformation
                                                                                   OPTIONAL,
   \verb|ecid-wimax-RequestLocationInformation| OMA-LPPe-ECID-WiMax-RequestLocationInformation| OPTIONAL, \\
   sensor-RequestLocationInformation
                                       OMA-LPPe-Sensor-RequestLocationInformation
                                                                                   OPTIONAL,
   srn-RequestLocationInformation
                                       OMA-LPPe-SRN-RequestLocationInformation
                                                                                   OPTIONAL,
-- ASN1STOP
```

## 6.3.6 Provide Location Information

The OMA-LPPe-ProvideLocationInformation provides position estimates and measurements.

```
-- ASN1START
OMA-LPPe-ProvideLocationInformation ::= SEQUENCE {
   commonIEsProvideLocationInformation
                                          OMA-LPPe-CommonIEsProvideLocationInformation
                                                                                         OPTIONAL,
   agnss-ProvideLocationInformation
                                          OMA-LPPe-AGNSS-ProvideLocationInformation
                                                                                         OPTIONAL.
   otdoa-ProvideLocationInformation
                                          OMA-LPPe-OTDOA-ProvideLocationInformation
                                                                                         OPTIONAL,
   eotd-ProvideLocationInformation
                                          OMA-LPPe-EOTD-ProvideLocationInformation
                                                                                         OPTIONAL,
   otdoa-utra-ProvideLocationInformation OMA-LPPe-OTDOA-UTRA-ProvideLocationInformation OPTIONAL,
   ecid-lte-ProvideLocationInformation
                                          OMA-LPPe-ECID-LTE-ProvideLocationInformation
                                                                                         OPTIONAL,
   ecid-gsm-ProvideLocationInformation
                                          OMA-LPPe-ECID-GSM-ProvideLocationInformation
                                          OMA-LPPe-ECID-UTRA-ProvideLocationInformation
   ecid-utra-ProvideLocationInformation
                                                                                         OPTIONAL,
   wlan-ap-ProvideLocationInformastion
                                          OMA-LPPe-WLAN-AP-ProvideLocationInformation
                                                                                         OPTIONAL,
   ecid-wimax-ProvideLocationInformastion OMA-LPPe-ECID-WiMax-ProvideLocationInformation OPTIONAL,
   sensor-ProvideLocationInformation
                                          OMA-LPPe-Sensor-ProvideLocationInformation
                                                                                         OPTIONAL,
   srn-ProvideLocationInformation
                                          OMA-LPPe-SRN-ProvideLocationInformation
                                                                                         OPTIONAL,
-- ASN1STOP
```

## 6.3.7 Abort

The *OMA-LPPe-Abort* carries a request to abort the on-going LPPe procedure.

## 6.3.8 Error

The OMA-LPPe-Error carries information regarding the error in the received LPPe message.

```
-- ASN1START

OMA-LPPe-Error ::= SEQUENCE {
```

```
commonIEsError OMA-LPPe-CommonIEsError OPTIONAL,
...
}
-- ASN1STOP
```

# 6.4 LPPe common IEs

The present chapter defines common IEs that are applicable to more than one LPP positioning methods.

## 6.4.1 LPPe Common low level IEs

## OMA-LPPe-AssistanceContainer-DataSerialNumber

The OMA-LPPe-AssistanceContainer-DataSerialNumber is used to identify the version of the vendor-/operator-specific assistance data.

## OMA-LPPe-AssistanceContainerID

The OMA-LPPe-AssistanceContainerID is used to identify vendor-operator-specific assistance data.

## OMA-LPPe-AssistanceContainerProvideList

The *OMA-LPPe-AssistanceContainerProvideList* is a black-box data container meant for carrying vendor-/operator-specific assistance data.

```
-- ASN1START
OMA-LPPe-AssistanceContainerProvideList ::= SEQUENCE (SIZE(1.. maxAssistanceContainerList)) OF
                                                                   OMA-LPPe-AssistanceContainerProvide
maxAssistanceContainerList INTEGER ::= 16
OMA-LPPe-AssistanceContainerProvide ::= SEQUENCE {
   dataIdentifier
                       OMA-LPPe-VendorOrOperatorAssistanceDataIdentifier,
   checkOrUpdateOrError
                         ENUMERATED
                               targetHasLatestData,
                               targetDataNotLatest,
                               targetDataNotLatestButServerCannotProvideLatestData,
                                targetHasValidData,
                                targetDataInvalidButServerCannotProvideValidData,
                               serverHasRequestedDataButUnableToProvideTemporarily,
                               serverDoesNotHaveRequestedData,
                               serverDoesNotRecognizeRequestedData,
                               undefined,
                                                               OPTIONAL,
                                                                            --Cond CheckorUpdate
                                ...}
    dataResult
                           CHOICE
                               simulationResult
                                                   INTEGER(0..5000),
```

```
data
                                                  OMA-LPPe-AssistanceContainerData,
                                  OPTIONAL,
                           OMA-LPPe-AssistanceContainerProvideError OPTIONAL,
   errorCode
OMA-LPPe-AssistanceContainerData ::= SEQUENCE {
   dataSerialNumber OMA-LPPe-AssistanceContainer-DataSerialNumber
                                                                                  OPTIONAL.
                           OCTET STRING,
   data
   validityPeriod
                          OMA-LPPe-ValidityPeriod
                                                          OPTIONAL,
   validityArea
                         OMA-LPPe-ValidityArea
                                                         OPTIONAL.
OMA-LPPe-AssistanceContainerProvideError ::= SEQUENCE {
   serverError ENUMERATED { assistanceContainerUnknownDataIdentifier,
                                assistanceContainerUnknownDataSerialNumber.
                                assistanceContainerDataTemporarilyUnavailable,
                                assistanceContainerDataNoLongerSupported,
                                assistanceContainerVendorOrOperatorNotSupported,
                               ... } OPTIONAL,
 - ASN1STOP
```

Conditional presence	Explanation
CheckOrUpdate	The field is mandatory present if the target requested <i>CheckOrUpdate</i> , otherwise it is not
	present.

#### OMA-LPPe-AssistanceContainerProvideList field descriptions

## dataIdentifier

This field identifies the data being provided.

#### checkOrUpdateOrError

This field is used to carry the result of comparison between the *dataSerialNumber* of the target's data and of the server's data.

In case updated data shall be provided to the target, the field shall be set either to "targetDataNotLatest" or "targetDataInvalid" depending upon the request parameters.

#### data Result

This field carries either the size of data (in simulated case) or the actual data (in data-request case).

In case of simulated case, the approximate size of the payload rounded upwards is returned. The scale factor is 1024 OCTETS. Thus in case the payload size is x octets, the number to be returned is ceil(x/1024). A value 5000 means >= 5120000 OCTETS.

In case simulation was requested together with Check-Or-Update, the 'simulationResult' parameter is used to carry information on the payload size in case the check-or-update request would be fulfilled. Thus, for instance in case the target has the latest data, then the checkOrUpdate field indicates 'targetHasLatestData' and the payload size is 0 octets. On the other hand, for example, in case the target data is invalid, the checkOrUpdate field indicates 'targetDataInvalid' and the 'simulationResult' indicates the would-be payload size.

In a special case that the target requests for updated data and the target data is not the latest, but the server only knows that the data is not the latest but does not have it, the server shall indicate

'targetDataNotLatestButServerCannotProvideLatestData' in checkOrUpdate field and does not provide dataResult. Similarly, in case the target requests for updated data in case the target data is invalid, but the server only knows the data is invalid but does not have valid data, the server shall indicate 'targetDataInvalidButServerCannotProvideValidData' in checkOrUpdate field and does not provide dataResul.

#### dataSerialNumber

This field is used to indicate the version of the assistance data. When the server updates the assistance data, it labels the data with a new serial number. The combination of *OMA-LPPe-VendorOrOperatorID*, *dataIdentifier* and *dataSerialNumber* should uniquely and precisely identify the assistance data.

#### data

This field contains the actual data.

## OMA-LPPe-AssistanceContainerProvideList field descriptions

#### validityPeriod

This field is used to indicate when (in time) the assistance data is valid.

## validityArea

This field is used to indicate the geographical area where the assistance data is valid. If this field is missing, the validity area is either self-evident from the data (e.g. a local map) or the data is global.

## OMA-LPPe-AssistanceContainerRequestList

The OMA-LPPe-AssistanceContainerRequestList is used by the target to request for vendor-/operator-specific assistance data.

```
-- ASN1START
OMA-LPPe-AssistanceContainerRequestList ::= SEQUENCE (SIZE(1..maxAssistanceContainerList)) OF
                                                                     OMA-LPPe-AssistanceContainerRequest
OMA-LPPe-AssistanceContainerRequest ::= SEQUENCE {
   dataIdentifier
                                   OMA-LPPe-VendorOrOperatorAssistanceDataIdentifier,
                                   BOOLEAN,
    simulatedReq
                                  OMA-LPPe-AssistanceContainerCheckOrUpdateReq
OMA-LPPe-ValidityPeriod
    checkOrUpdateReq
                                                                                      OPTIONAL,
    validityTimeRequest
                                                                                      OPTIONAL.
   proprietaryRequestParameters OCTET STRING
                                                                                      OPTIONAL,
OMA-LPPe-AssistanceContainerCheckOrUpdateReq ::= SEQUENCE {
    dataSerialNumber OMA-LPPe-AssistanceContainer-DataSerialNumber,
    checkLatest
                        ENUMERATED {returnLatestIfCurrentNotLatest,
                                     returnUpdateOnlyIfCurrentInvalid,
}
-- ASN1STOP
```

## $OMA-LPPe-Assistance Container Request List\ field\ descriptions$

## dataIdentifier

This field identifies the data being requested.

#### simulatedReg

This field is used for indicating if the target only requests information of the approximate size of the generic assistance data instead of requesting the actual data set. TRUE means request for data size and FALSE means request for the actual data.

#### *checkOrUpdateReq*

This field can be used to request comparison of the *dataSerialNumber* of the target's current data with the *dataSerialNumber* of the server's data.

#### validityTimeRequest

This field can be used for requesting the desired validity period for the data. This field may only be included for assistance data that has limited validity (e.g. shall not be included for a map data request).

## proprietaryRequestParameters

This field can be used to carry non-standardized extensions to the request parameters. These are vendor/operator-specific and are associated with the *dataIdentifier*.

#### data Serial Number

This field is used to indicate the version of the assistance data. When the server updates the assistance data, it labels the data with a new serial number. The combination of OMA-LPPe-VendorOrOperatorID, dataIdentifier and dataSerialNumber should uniquely and precisely identify the assistance data.

## OMA-LPPe-AssistanceContainerRequestList field descriptions

#### checkLatest

This field can be used to indicate action when comparing the data version of the target's current data with the server's data. The target can choose the option *ReturnLatestIfCurrentNotLatest* to indicate that if there is more recent data available than that of the target's, that latest data shall be returned. On the other hand, option

ReturnUpdateOnlyIfCurrentInvalid indicates that if the target's data is still valid, no update should be returned, even if the server would have a new issue of the data.

## OMA-LPPe-CellLocalIdGERAN

The IE OMA-LPPe-CellLocalIdGERAN specifies the local identity of a cell in GERAN.

```
-- ASN1START

OMA-LPPe-CellLocalIdGERAN ::= SEQUENCE {
   locationAreaCode     BIT STRING (SIZE (16)),
   cellIdentity     BIT STRING (SIZE (16)),
   ...
}

-- ASN1STOP
```

## OMA-LPPe-CellLocalIdGERAN field descriptions

#### locationAreaCode

This field is a fixed length code identifying the location area within a PLMN.

## cellIdentity

This field specifies the cell identifier which is unique within the context of the GERAN location area.

## OMA-LPPe-CellNonUniqueldGERAN

The IE OMA-LPPe-CellNonUniqueIdGERAN specifies a non-unique Cell Identifier for GERAN.

#### OMA-LPPe-CellNonUniqueIdGERAN field descriptions

#### bsic

This field identifies the Base Station Identity Code of the cell.

#### bcch

This field identifies the Absolute Radio Frequency Channel Number (ARFCN) for the Broadcast Control Channel of the cell.

## OMA-LPPe-CharArray

The IE *OMA-LPPe-CharArray* is used to specify a character array.

```
-- ASN1START

OMA-LPPe-CharArray ::= VisibleString(FROM ("a".."z" | "A".."Z" | "0".."9" | ".-"))(SIZE (1..31))

-- ASN1STOP
```

#### OMA-LPPe-CharArray IE field descriptions

## charArray

This type defines a character array.

## OMA-LPPe-CivicLocation

The IE OMA-LPPe-CivicLocation provides a civic location based on [RFC4776].

## OMA-LPPe-CivicLocation field descriptions

#### countryCode

This parameter provides the two-letter ISO 3166 country code in capital ASCII letters, e.g., DE or US.

#### caType

This field defines the civic address type. Values 0 to 255 are defined in [RFC4776], and values greater than 255 are OMA defined civic address types.

## caValue

This field defines the civic address value, as described in [RFC4776]. As defined in [RFC4776], this shall be encoded as UTF-8 and may employ mixed case.

## – OMA-LPPe-Duration

The *OMA-LPPe-Duration* is used to provide information on / request the duration.

## **OMA-LPPe-Duration** field descriptions

#### duration

The scale factor is 15 min. Range [15, 945 min], i.e. upto 16 hours.

## 2016 Open Mobile Alliance All Rights Reserved.

# OMA-LPPe-Duration field descriptions durationLSB Finer granularity duration. The scale factor is 10 seconds. Range [10, 890] seconds.

## OMA-LPPe-FixedAccessTypes

The IE OMA-LPPe-FixedAccessTypes provides a list of fixed access types.

```
-- ASN1START

OMA-LPPe-FixedAccessTypes ::= BIT STRING { cable (0), dsl (1), lan (2), pstn (3), other (4) } (SIZE(1..16))
```

## OMA-LPPe-FixedAccessTypes field descriptions

## OMA-LPPe-FixedAccessTypes

This field provides a list of one or more fixed access types. A type is present if the associated bit is set one and absent if set to zero.

## OMA-LPPe-HighAccuracy3Dposition

The OMA-LPPe-HighAccuracy3Dposition provides the IE to carry high accuracy 3D position information.

```
-- ASN1START
OMA-LPPe-HighAccuracy3Dposition ::= SEQUENCE {
                           INTEGER(-2147483648..2147483647),
    latitude
                             INTEGER(-2147483648..2147483647),
    longitude
                            INTEGER(0..255)
                                                                  OPTIONAL,
                                                                              --Cond NoEllipse
    uncertainty-semimajor INTEGER(0..255)
                                                                  OPTIONAL, --Cond NoCEP
    uncertainty-semiminor INTEGER(0..255)
                                                                  OPTIONAL, --Cond NoCEP
OPTIONAL, --Cond NoCEP
    offset-angle
                             INTEGER(0..179)
    confidenceHorizontal INTEGER(0...99)
                                                                  OPTIONAL,
   altitude
uncertainty-altitude
    altitude
                            INTEGER(-64000..1280000),
                             INTEGER(0..255),
    confidenceVertical
                            INTEGER(0..99)
                                                                  OPTIONAL,
                             BOOLEAN
    extUncertRange
                                                                   OPTIONAL
-- ASN1STOP
```

Conditional presence	Explanation
NoEllipse	The field is mandatory present, if no uncertainty ellipse is present.
	The field shall not be present, if uncertainty ellipse present.
NoCEP	The field is mandatory present, if no CEP is present.
	The field shall not be present, if CEP present.

## OMA-LPPe-HighAccuracy3Dposition field descriptions

#### latitude

Latitude based on WGS84 [GPS-ICD-200D] datum. The relation between the latitude X in range  $[-90^{\circ}, 90^{\circ}]$  and the coded number N is

$$N = floor(\frac{X}{90^{\circ}}2^{31}),$$

where value  $N=2^{31}$  is coded as  $N=2^{31}$ -1. Resolution 4.7 mm.

## longitude

Longitude based on WGS84 [GPS-ICD-200D] datum. The relation between the longitude X in range [-180 $^{\circ}$ , 180 $^{\circ}$ ) and the coded number N is

$$N = floor(\frac{X}{180^{\circ}}2^{31}).$$

Worst-case resolution (at the Equator) 9.3 mm.

## OMA-LPPe-HighAccuracy3Dposition field descriptions

#### cep

Default uncertainty range:

Horizontal uncertainty expressed as Circular Error Probable expressed as the coded number N (with N from 0..255). The relation between the CEP and N is given by

 $CEP = 0.3*((1+0.02)^{N}-1)$  meters with N=255 meaning CEP > 45.6,

Range [0, 45.6) meters. The following table shows exemplary mappings from the coded number N to the component:

N	component-value, m
0	0
1	0.006
2	0.121
100	1.8734
200	15.4455
254	45.6
255	>45.6

## Extended uncertainty range:

Horizontal uncertainty expressed as Circular Error Probable expressed as the coded number N (with N from 0..255). The relation between the CEP and N is given by:

 $CEP = 0.3*((1+0.02594)^{N}-1)$  meters with N=255 meaning CEP > 200m,

Range [0, 200) meters. The following table shows exemplary mappings from the coded number N to the component:

N	component-value, m
0	0
1	0.008
2	0.016
100	3.58
200	50.0
254	200
255	>200

## uncertainty-semimajor

Default uncertainty range:

The semi-major axis of the horizontal uncertainty ellipse expressed as the coded number N (with N from 0..255). The relation between the semi-major axis and N is given by:

semi-major axis =  $0.3*((1+0.02)^N-1)$  meters with N=255 meaning semi-major axis uncertainty > 45.6m, Range [0, 45.6) meters.

#### Extended uncertainty range:

The semi-major axis of the horizontal uncertainty ellipse expressed as the coded number N (with N from 0..255). The relation between the semi-major axis and N is given by:

semi-major axis =  $0.3*((1+0.02594)^N-1)$  meters with N=255 meaning semi-major axis uncertainty > 200m, Range [0, 200) meters.

## OMA-LPPe-HighAccuracy3Dposition field descriptions

#### uncertainty-semiminor

Default uncertainty range:

The semi-minor axis of the horizontal uncertainty ellipse expressed as the coded number N (with N from 0..255). The relation between the semi-minor axis and N is given by:

semi-minor axis =  $0.3*((1+0.02)^N-1)$  meters with N=255 meaning semi-minor axis uncertainty > 45.6m, Range [0, 45.6) meters.

#### Extended uncertainty range:

The semi-minor axis of the horizontal uncertainty ellipse expressed as the coded number N (with N from 0..255). The relation between the semi-minor axis and N is given by:

semi-minor axis =  $0.3*((1+0.02594)^N-1)$  meters with N=255 meaning semi-minor axis uncertainty > 200m, Range [0, 200) meters.

## offset-angle

The angle of semi-major axis measured clockwise with respect to True North in steps of 1 degree.

## confidenceHorizontal

This field specifies the horizontal confidence percentage associated with the CEP or Uncertainty Ellipse depending upon which is included.

In case horizontal confidence is not included, the confidence is either 68% (in case of CEP) or 39% (in case of ellipse). Note that in case the ellipse represents Gaussian 2D error distribution, 39% corresponds to 1σ confidence.

Confidence is encoded as a truncated percentage. An encoded value of 0 therefore represents a confidence C where 0% <=C <1% percent. An encoded value of 1 represents a confidence C where 1%<=C<2%, and so on. An encoded value of 99 represents a confidence C where 99%<=C<100%.

#### altitude

Altitude with respect to WGS84 [GPS-ICD-200D] ellipsoid.

Scale factor 2<sup>-7</sup> meters. Range [-500, 10000] meters,

#### uncertainty-altitude

Default uncertainty range:

The altitude uncertainty expressed as the coded number N (with N from 0..255). The relation between the altitude uncertainty and N is given by:

altitude uncertainty=  $0.3*((1+0.02)^N-1)$  meters with N=255 meaning altitude uncertainty is unknown and unlimited, Range [0, 45.6) meters.

## Extended uncertainty range:

The altitude uncertainty expressed as the coded number N (with N from 0..255). The relation between the altitude uncertainty and N is given by:

altitude uncertainty=  $0.3*((1+0.02594)^N-1)$  meters, with N=255 meaning altitude uncertainty is unknown and unlimited Range [0, 200) meters.

#### confidenceVertical

This field specifies the confidence percentage associated with the altitude uncertainty. In case vertical confidence is not included, the confidence is 68% corresponding to  $1\sigma$  value in case of 1D Gaussian error distribution.

Confidence is encoded as a truncated percentage. An encoded value of 0 therefore represents a confidence C where 0% <=C <1% percent. An encoded value of 1 represents a confidence C where 1%<=C<2%, and so on. An encoded value of 99 represents a confidence C where 99%<=C<100%.

## extUncertRange

This field indicates whether the extended uncertainty range is used (TRUE). This field is optional. Absence of this field indicates that the default uncertainty range is used.

## OMA-LPPe-HighAccuracy3Dvelocity

The OMA-LPPe-HighAccuracy3Dvelocity provides the IE to carry high accuracy 3D velocity information.

#### 2016 Open Mobile Alliance All Rights Reserved.

```
negative-sign-east
                                NULL
                                                                     OPTIONAL,
                                                                                 --Cond West
                                INTEGER(0..511),
   north-component
   negative-sign-north
                                                                     OPTIONAL,
                                                                                 --Cond South
                                INTEGER(0..511),
   up-component
   negative-sign-up
                                NULL
                                                                     OPTIONAL,
                                                                                 --Cond Down
                                                                     OPTIONAL,
                                INTEGER(0..255)
                                                                                 --Cond NoEllipse
   cep
   uncertainty-semimajor uncertainty-semiminor
                                                                                 --Cond NoCEP,
                                INTEGER(0..255)
                                                                     OPTIONAL,
                                                                     OPTIONAL,
                              INTEGER(0..255)
                                                                                 --Cond NoCEP,
                                INTEGER(0..179)
                                                                     OPTIONAL,
   confidenceHorizontal
                                                                                 --Cond NoCEP,
                                INTEGER(0..99)
                                                                     OPTIONAL,
                                INTEGER(0..255),
   uncertainty-up-component
   confidenceUp
                               INTEGER(0..99)
                                                                     OPTIONAL,
-- ASN1STOP
```

Conditional presence	Explanation
West	The field is mandatory present, if the speed component is towards West.
South	The field is mandatory present, if the speed component is towards South.
Down	The field is mandatory present, if the speed component is down.
NoEllipse	The field is mandatory present, if no uncertainty ellipse is present.
	The field shall not be present, if uncertainty ellipse present.
NoCEP	The field is mandatory present, if no CEP is present.
	The field shall not be present, if CEP present.

## OMA-LPPe-HighAccuracy3Dvelocity field descriptions

#### enu-origin

Origin of the east-north-up coordinate system, in which the velocity is represented.

#### east-component

Eastward-speed expressed as the coded number N. The relation between the component and the coded number is given by component = $0.04*((1+0.016)^N-1) \text{ m/s}$ ,

Range [0, 133.24) m/s. The following table shows exemplary mappings from the coded number N to the speed component:

N	component-value, m/s
0	0
1	0.00064
2	0.0013
100	0.1556
200	0.9168
300	4.6392
400	22.8446
500	111.8816
509	129.0692
510	131.1350
511	133.2338

## OMA-LPPe-HighAccuracy3Dvelocity field descriptions

#### north-component

Northward-speed expressed as the coded number N. The relation between the component and the coded number is given by

component = 
$$0.04*((1+0.016)^{N}-1)$$
 m/s,

Range [0, 133.24) m/s.

#### up-component

Upward-speed expressed as the coded number N. The relation between the component and the coded number is given by component = $0.04*((1+0.016)^{N}-1)$  m/s,

Range [0, 133.24) m/s.

#### cep

Uncertainty of the horizontal speed expressed as Circular Error Probable expressed as the coded number N. The relation between the CEP and the coded number is given by

$$CEP = 0.02*((1+0.025)^{N}-1) \text{ m/s}.$$

Range [0, 10.84) m/s.

## uncertainty-semimajor

The semi-major axis of the horizontal speed uncertainty ellipse expressed as the coded number N. The relation between the semi-major axis and the coded number is given by

semi-major axis =
$$0.02*((1+0.025)^N-1)$$
 m/s,

Range [0, 10.84) m/s.

#### uncertainty-semiminor

The semi-minor axis of the horizontal speed uncertainty ellipse expressed as the coded number N. The relation between the semi-minor axis and the coded number is given by

semi-minor axis = $0.02*((1+0.025)^{N}-1)$  m/s,

Range [0, 10.84) m/s.

## offset-angle

The clock-wise angle of the semi-major axis with respect to True North in steps of 1 degree.

#### confidenceHorizontal

This field specifies the horizontal confidence percentage associated with the speed CEP or Velocity Uncertainty Ellipse depending upon which is included.

In case horizontal confidence is not included, the confidence is either 68% (in case of CEP) or 39% (in case of ellipse). Note that in case the ellipse represents Gaussian 2D error distribution, 39% corresponds to  $1\sigma$  confidence.

Confidence is encoded as a truncated percentage. An encoded value of 0 therefore represents a confidence C where 0% <=C <1% percent. An encoded value of 1 represents a confidence C where 1%<=C<2%, and so on. An encoded value of 99 represents a confidence C where 99%<=C<100%.

## $uncertainty\hbox{-}up\hbox{-}component$

The upward speed uncertainty expressed as the coded number N. The relation between the uncertainty and the coded number is given by

uncertainty= $0.02*((1+0.025)^{N}-1)$  m/s,

Range [0, 10.84) m/s.

#### confidenceUp

This field specifies the confidence percentage associated with the upward speed uncertainty. In case upward confidence is not included, the confidence is 68% corresponding to 1 $\sigma$  value in case of 1D Gaussian error distribution.

Confidence is encoded as a truncated percentage. An encoded value of 0 therefore represents a confidence C where 0% <=C <1% percent. An encoded value of 1 represents a confidence C where 1%<=C<2%, and so on. An encoded value of 99 represents a confidence C where 99%<=C<100%.

#### OMA-LPPe-LocationInformationContainerID

The OMA-LPPe-LocationInformationContainerID is used to identify vendor-/operator-specific location information.

```
}
-- ASN1STOP
```

## OMA-LPPe-LocationInformationContainer

The OMA-LPPe-LocationInformationContainer is a black-box data container meant for carrying vendor-/operator-specific location information.

## OMA-LPPe-LocationInformationContainer field descriptions

#### vendorOrOperatorID

This field defines the vendor/operator providing the location data definition.

#### locationInformationContainerDataList

This parameter specifies a list of location information containers for the specified vendor or operator containing proprietary location information.

#### container ID

This field defines the vendor/operator specific location data.

#### containerData

This field contains proprietary location information.

## OMA-LPPe-LocationInformationContainerRequest

The *OMA-LPPe-LocationInformationContainerRequest* is used by the server to request for vendor-/operator-specific location information.

```
-- ASN1START
OMA-LPPe-LocationInformationContainerRequest ::= SEQUENCE {
   vendorOrOperatorID
                                              OMA-LPPe-VendorOrOperatorID,
   {\tt locationInformationContainerRequestList}
                                               OMA-LPPe-LocationInformationContainerRequestList,
OMA-LPPe-LocationInformationContainerRequestList ::= SEQUENCE
                                                (SIZE (1.. maxLocationInformationContainerDataList)) OF
                                                       OMA-LPPe-LocationInformationContainerRequestItem
maxLocationInformationContainerDataList INTEGER ::= 10
OMA-LPPe-LocationInformationContainerRequestItem ::= SEQUENCE {
                           OMA-LPPe-LocationInformationContainerID,
   containerID
    additionalInformation OCTET STRING
                                                                OPTIONAL,
}
```

-- ASN1STOP

#### OMA-LPPe-LocationInformationContainerRequest field descriptions

#### vendorOrOperatorID

This field defines the vendor/operator providing the location data definition.

#### containerID

This field defines the vendor/operator specific location data.

#### additionalInformation

This field contains optional additional and proprietary positioning instructions.

# OMA-LPPe-MapDataReference

The IE *OMA-LPPe-Map-Data-Reference* provides a reference to map data that can be obtained from the server using the *OMA-LPPe-AssistanceContainerRequest*.

## OMA-LPPe-MapDataReference field descriptions

#### dataID

This field provides the value for the assistanceDataID parameter in OMA-LPPe-

VendorOrOperatorAssistanceDataIdentifier. The value may be used to indicate that map data is being requested.

#### mapReference

This field indicates the precise map data being requested and provides either the entire content or the first set of octets in the proprietaryRequestParameters field in the *OMA-LPPe-AssistanceContainerRequest*.

## mapSize

This field indicates the total size of the map data in units of 1024 octets after rounding up to a multiple of 1024. This field shall be provided if available. Value 5000 denotes that the data size  $\geq 5$  120 000 octets.

#### OMA-LPPe-Orientation

The OMA-LPPe-Orientation is used to provide information on the object orientation in space.

## OMA-LPPe-Orientation field descriptions

#### alpha, beta, gamma

The three Euler angles specifying the object orientation with respect to the global coordinate system. See Appendix C.9 for further information.

## OMA-LPPe-ReferencePoint

The IE *OMA-LPPe-ReferencePoint* provides a well defined location and set of associated attributes relative to which other locations may be defined both in indoor and outdoor environments.

```
-- ASN1START
OMA-LPPe-ReferencePoint ::= SEQUENCE {
   referencePointUniqueID
                                        OMA-LPPe-ReferencePointUniqueID
                                                                            OPTIONAL,
                                        CHOICE {
   referencePointGeographicLocation
                                                EllipsoidPointWithAltitude,
        location3D
        location3DwithUncertainty
                                                EllipsoidPointWithAltitudeAndUncertaintyEllipsoid,
        locationwithhighaccuracy
                                                OMA-LPPe-HighAccuracy3Dposition,
                                                                                    OPTIONAL,
   referencePointCivicLocation
                                     OMA-LPPe-CivicLocation
                                                                                    OPTIONAL,
   referencePointFloorLevel
                                        INTEGER (-20..235)
                                                                                    OPTIONAL,
                                        SEQUENCE (SIZE (1..8)) OF
   relatedReferencePoints
                                           OMA-LPPe-ReferencePointRelationship
                                                                                    OPTIONAL,
                                        OMA-LPPe-MapDataInformation
   mapDataInformation
                                                                                    OPTIONAL.
}
OMA-LPPe-MapDataInformation ::= SEQUENCE (SIZE (1..16)) OF OMA-LPPe-MapDataReferenceElement
OMA-LPPe-MapDataReferenceElement ::= SEQUENCE {
   mapDataUrl
                 CHOICE {
       mapDataUrl
                                    OMA-LPPe-Uri,
       mapDataRef
                                    OMA-LPPe-MapDataReference
    },
   mapProvider
                 CHOICE {
        sameAsRefPointProvider
                                   NULL,
        notSameAsRefPointProvider OMA-LPPe-VendorOrOperatorID,
                                                                                OPTIONAL,
   mapAssociation CHOICE {
       referencePointUniqueID
                                    VisibleString (SIZE (1..64)),
        otherID
        mapOffset
                                   OMA-LPPe-RelativeLocation,
       origin
                                   NULL,
   mapHorizontalOrientation
                                           INTEGER (0..359)
                                                                                OPTIONAL.
OMA-LPPe-ReferencePointRelationship ::= SEQUENCE {
   {\tt referencePointUniqueID} \qquad {\tt OMA-LPPe-ReferencePointUniqueID},
   relativeLocation
                               OMA-LPPe-RelativeLocation,
-- ASN1STOP
```

## OMA-LPPe-ReferencePoint field descriptions

## referencePointUniqueID

This field provides a unique ID for the reference point, which allows reference points to be referred to in different messages and different parts of the same message without repeating the complete definition. This also allows target devices and servers to reliably indicate the same reference point (e.g. when several reference points have almost the same location).

## referencePointGeographicLocation

This field provides the geodetic location of the reference point. Either referencePointGeographicLocation or referencePointCivicLocation or both shall be present unless either referencePointUniqueID or relatedReferencePoints is present and can be used to determine location (e.g. using a separate definition provided or available for the referencePointUniqueID or by making use of information provided for another reference point in relatedReferencePoints).

## referencePointCivicLocation

This field provides a civic location information description of the reference point. Either referencePointGeographicLocation or referencePointCivicLocation or both shall be present unless either referencePointUniqueID or relatedReferencePoints is present and can be used to determine location (e.g. using a separate definition provided or available for the referencePointUniqueID or by making use of information provided for another reference point in relatedReferencePoints).

## reference Point Floor Level

This field provide the floor level or basement level of a reference point that is inside a building or other man made structure (e.g. parking garage) that has well defined floor levels. A value of zero corresponds to ground level, positive values are above ground level and negative values below ground level. Note that this information may duplicate part of *referencePointCivicLocation* (if this is provided) for the benefit of a recipient unable to decode the latter.

## relatedReferencePoints

This parameter provides a list of other reference points that are related to the reference point being defined. For each related reference point, the unique ID is provided and the relative location with respect to the location of the reference point being defined. Related reference points can be used to relate different sets of assistance data that are each provided in association with a distinct reference point or points.

#### mapDataInformation

This field provides a map reference for the reference point. The reference can include one or more URLs.

#### mapDataUrl

This field is formatted in accordance with [RFC3986] and provides a reference to map data information. The map data information could be an image or dataset that represents a map, floor plan, layout of a building or buildings, layout of a town or city, or any other form of representation/data understood by both the sender and recipient. Map data may be 2D or 3D.

## mapDataRef

This field provides a map reference specific to a particular map provider that may be used to obtain the map directly from the LPPe server.

#### *mapProvider*

This parameter identifies the map provider which may be the same as the provider of the reference point or not the same. This parameter is optional. If absent, the map provider is not explicitly defined – e.g. but may be provided as part of the map data or may be inferred from the mapDataUrl.

#### mapAssociation

This parameter provides an exact association between the reference point and a particular location on the map. The choices are:

**referencePointUniqueID**: a location identified by the unique ID is defined within the map. Note that the conventions for such identification may be specific to the map provider

**otherID**: a location corresponding to the provided visible string is defined within the map. The conventions for such identification may be specific to the map provider.

**mapOffset**: the relative location is provided of the origin of the map coordinate system from the reference point. **origin**: the reference point coincides with the map origin.

## mapHorizontalOrientation

This field specifies the orientation (in degrees clockwise from North) of the map coordinate system with respect to North. If this field is absent, the North direction at the reference point coincides with the North direction of the map coordinate system.

## OMA-LPPe-ReferencePointUniqueID

The IE OMA-LPPe-ReferencePointUniqueID provides a unique ID for a reference point.

## OMA-LPPe-ReferencePointUniqueID field descriptions

#### providerID

This field identifies the vendor or operator or other service provider with jurisdiction over the reference point.

#### *providerAssignedID*

This field provides a unique ID relative to the particular provider.

#### version

This field provides the version of the reference point. The initial version of any reference point shall be 1. In case data associated with a given reference point is updated, the version shall be incremented by 1. A target device shall delete all data associated with any previous version of a particular reference point when receiving data associated with a more recent version. For reference points without a unique ID, versioning is not applicable and the reference point cannot be uniquely referred to in any context where it is not completely defined.

#### OMA-LPPe-RelativeLocation

The *OMA-LPPe-RelativeLocation* IE provides a location, referred to here as the subject location, relative to some known reference location. This can be used to define any of the following:

- (a) a fixed location (e.g. of a base station) relative to some other known fixed location
- (b) a temporary location (e.g. of a target device) relative to a known fixed or known temporary location (e.g. of another target device)
- (c) the change in location of a target device in moving from an initial known reference location to a new subject location.

```
-- ASN1START
OMA-LPPe-RelativeLocation ::= SEQUENCE {
                      ENUMERATED (cm,dm, m10, ...)
    units
    arc-second-units
relativeNorth
relativeEast
relativeAltitude
                             ENUMERATED {as0-0003, as0-003, as0-03, as0-3, ...} OPTIONAL,
                              INTEGER (-524288..524287),
                             INTEGER (-524288..524287),
                                                                                         OPTIONAL.
                              OMA-LPPe-RelativeAltitude
    horizontalUncertainty OMA-LPPe-HorizontalUncertaintyAndConfidence
                                                                                         OPTIONAL,
OMA-LPPe-HorizontalUncertaintyAndConfidence ::= SEQUENCE {
    uncShape CHOICE {
                                     INTEGER (0..127),
                           circle
                           ellipse
                                           SEQUENCE {
                              semimajor INTEGER (0..127),
semiminor INTEGER (0..127),
offsetAngle INTEGER (0..179)
    confidence INTEGER (0..99) OPTIONAL,
```

```
}
OMA-LPPe-RelativeAltitude ::= SEQUENCE {
   geodeticRelativeAltitude OMA-LPPe-GeodeticRelativeAltitude OPTIONAL, civicRelativeAltitude OMA-LPPe-CivicRelativeAltitude OPTIONAL,
OMA-LPPe-GeodeticRelativeAltitude ::= SEQUENCE {
    geodetic-height-depth INTEGER (-32768..32767)
    geodetic-uncertainty-and-confidence OMA-LPPe-GeodeticUncertaintyAndConfidence
                                                                                        OPTIONAL,
OMA-LPPe-GeodeticUncertaintyAndConfidence ::= SEQUENCE {
   uncertainty INTEGER (0..127),
                    INTEGER (0..99)
    confidence
                                             OPTIONAL,
OMA-LPPe-CivicRelativeAltitude ::= SEQUENCE {
   civic-floors INTEGER (-255..256),
   civic-uncertainty-and-confidence OMA-LPPe-CivicUncertaintyAndConfidence OPTIONAL,
OMA-LPPe-CivicUncertaintyAndConfidence ::= SEQUENCE {
    uncertainty
                    INTEGER (0..127),
    confidence
                     INTEGER (0..99)
                                             OPTIONAL,
 - ASN1STOP
```

#### OMA-LPPe-RelativeLocation field descriptions

#### units

This field specifies the units for vertical and optionally horizontal distances. The choices are 1 cm, 1 dm, 1 meter and 10 meters. This field is optional. A unit of 1 meter is specified by the absence of the field.

#### arc-second-unit]

If arc-second-units is present, this field provides the difference in the latitude coordinates of the reference and subject locations. Otherwise, the field provides the equivalent distance along any line of longitude over the surface of the WGS 84 ellipsoid between the reference and subject latitude circles. Note that for distances less than 20 kilometers, a straight line approximation may be used since the error will be less than 2 centimeters. A positive value indicates the subject is north of the reference.

## relativeNorth

If arc-second-units is present, this field provides the difference in the latitude coordinates of the reference and subject locations. Otherwise, the field provides the equivalent distance along any line of longitude over the surface of the WGS 84 ellipsoid between the reference and subject latitude circles. Note that for distances less than 20 kilometers, a straight line approximation may be used since the error will be less than 2 centimeters. A positive value indicates the subject is north of the reference.

#### relativeEast

If arc-second-units is present, this field provides the difference in the longitude coordinates of the reference and subject locations. Otherwise, the field provides the equivalent distance along the line of latitude for the reference location over the surface of the WGS 84 ellipsoid between the reference and subject longitude circles. Note that for distances less than 10 kilometers, a straight line approximation may be used except near the poles (e.g. greater than 80° latitude). A positive value indicates the subject is east of the reference.

#### OMA-LPPe-RelativeLocation field descriptions

#### units

This field specifies the units for vertical and optionally horizontal distances. The choices are 1 cm, 1 dm, 1 meter and 10 meters. This field is optional. A unit of 1 meter is specified by the absence of the field.

#### arc-second-unit]

If arc-second-units is present, this field provides the difference in the latitude coordinates of the reference and subject locations. Otherwise, the field provides the equivalent distance along any line of longitude over the surface of the WGS 84 ellipsoid between the reference and subject latitude circles. Note that for distances less than 20 kilometers, a straight line approximation may be used since the error will be less than 2 centimeters. A positive value indicates the subject is north of the reference.

## OMA-LPPe-horizontalUncertaintyAndConfidence

This parameter provides the uncertainty in the relative horizontal location and is expressed either as a circle with given radius or as an ellipse with given semi major axis, semi minor axis and offset angle (0-179 degrees) subtended clockwise from North to the semi major axis. The center of the circle or ellipse is given by a location with the provided relative location to the reference location and the area enclosed defines possible values of the actual subject location. The encoded value N for the length L of the radius of the circle or the semi major axis or semi minor axis of the ellipse satisfies:

 $L = 5*(1.1^{N}-1)$  units (range is 0-903314 units for N in the range 0-127)

```
e.g. for 1 meter units, (N=1, L=0.5m), (N=2, L=1.05m), (N=10, L=8.0m), (N=20, L=28.6m), (N=40, L=221m), (N=60, L=1517m)
```

Associated with the uncertainty is an optional confidence parameter which gives the confidence that the actual subject location lies within the circle or ellipse defined by the horizontal Uncertainty. The default value if confidence is absent is 68 %.

Horizontal uncertainty and confidence shall be provided if available.

Confidence is encoded as a truncated percentage. An encoded value of 0 therefore represents a confidence C where 0% <=C <1% percent. An encoded value of 1 represents a confidence C where 1%<=C<2%, and so on. An encoded value of 99 represents a confidence C where 99%<=C<100%.

## geodeticRelativeAltitude

This parameter provides the difference in the altitude coordinates of the reference and subject locations and contains these fields.

```
geodetic-height-depth (GH): altitude of subject less altitude of reference in the given units uncertainty (U): uncertainty in GH encoded as an integer N (0-127) with:
```

 $U = 10*(1.05^{N}-1)$  units (range is 0-4900 units for N in the range 0-127)

e.g. for 1 meter units, (N=1, U=0.5m), (N=2, U=1.025m), (N=10, U=6.3m), (N=20, U=16.5m), (N=40, U=60.4m), (N=60, U=176.8m)

confidence: confidence that the actual difference GD of altitude is in the range

 $GH-U \le GD \le GH+U$ . The default if confidence is absent is 68%. A confidence value shall be provided if available.

Confidence is encoded as a truncated percentage. An encoded value of 0 therefore represents a confidence C where 0% <=C <1% percent. An encoded value of 1 represents a confidence C where 1%<=C<2%, and so on. An encoded value of 99 represents a confidence C where 99%<=C<100%.

#### civicRelativeAltitude

This parameter provides the difference in the floor levels between the reference and subject locations and may only be present for a reference location that contains an explicit floor level (either as part of a civic location or as defined separately). It contains these fields.

civic-floors (CF): floor level of subject less floor level of reference in the given units uncertainty (U): uncertainty in CF in units of floors

confidence: confidence (1-99%) that the actual difference CD of floor level is in the range

CF-U  $\leq$  CD  $\leq$  CF+U. The default if confidence is absent is 68%. A confidence value shall be provided if available.

#### OMA-LPPe-Session-ID

The OMA-LPPe-Session-ID is used to identify a Periodic/Triggered Assistance Data Transfer with Update procedure.

```
OMA-LPPe-Session-ID field descriptions

provider-ID

Vendor or operator who owns or operates the server.

server-ID

Server ID unique to the provider.

session-ID

Session ID unique to the server.
```

## OMA-LPPe-Uri

The IE OMA-LPPe-Uri defines a Uniform Resource Identifier (URI) according to [RFC3986]

```
-- ASN1START

OMA-LPPe-Uri ::= VisibleString (FROM ( "a".."z" | "A".."Z" | "0".."9" | ":" | "/" | "?" | "#" | "[" |
"]" | "@" | "!" | "$" | "&" | "'" | "(" | ")" | "*" | "+" | "," | ";" | "=" | "-" | "." | "-" | "~" |
"%" ))

-- ASN1STOP
```

## – OMA-LPPe-ValidityArea

The IE *OMA-LPPe-ValidityArea* is used to define the area in which the given data (e.g. a local troposphere model or a local ionosphere model) are valid. The validity area is constructed with grid regions using Run-Length Encoding as specified in Appendix C.1. The parameters *areaWidth* and *rleList* are optional. If these parameters are left out, the validity area gets its simplest form: a rectangle in spherical coordinates.

## OMA-LPPe-ValidityArea field descriptions

#### regionSizeInv

This field specifies the inverse of the size of each side of the region in degrees.

For value N the size is 10/N degrees.

#### area Width

This field specifies the number of regions in the area in East-West direction. If the field is not present, the value is 1.

## codedLatOfNWCorner

This field specifies the latitude of the North-West corner of the area, encoded as explained in Appendix C.1.

#### codedLonOfNWCorner

This field specifies the longitude of the North-West corner of the area, encoded as explained in Appendix C.1.

#### rleList

This field lists the regions in which the data is valid. If the field is not present, the data is valid in all the regions in the area. The field is not valid (not included or ignored), when the IE *OMA-LPPe-ValidityArea* is included in the IE *OMA-LPPe-AGNSS-IonoStormIndication*.

## OMA-LPPe-ValidityPeriod

The IE OMA-LPPe-ValidityPeriod is used to define the validity time of the given assistance data.

## OMA-LPPe-ValidityPeriod field descriptions

#### beginTime

This field specifies the start time of the validity period.

#### beginTimeAlt

This field specifies the alternative start time. It may be used by target if it lacks information of the current GNSS-SystemTime. The start time is relative the time the message was received.

The scale factor is 15 min. Range from 0 minutes to 43215 min = 30 days.

#### duration

This field specifies the duration of the validity period after the beginTime.

The scale factor is 15 min. Range from 15 minutes to 43215 min = 30 days.

# OMA-LPPe-VendorOrOperatorAssistanceDataIdentifier

The OMA-LPPe-VendorOrOperatorAssistanceDataIdentifier is used to identify vendor-/operator-specific assistance data.

## OMA-LPPe-VendorOrOperatorAssistanceDataIdentifier field descriptions

#### vendorOrOperatorID

This field specifies the identification of the vendor/operator of the proprietary data.

#### assistanceDataID

This field identifies the proprietary data. Data IDs are managed by the vendor/operator.

## OMA-LPPe-VendorOrOperatorID

The *OMA-LPPe-VendorOrOperatorID* is used to identify the vendor/operator using the proprietary data content. Two methods are provided. The first is a method, in which the vendor/operator identifier is standardized. The alternative method is not to use the standardized vendor/operator identifier, but the generalized method based on the CRC sum of the vendor/operator name.

## OMA-LPPe-VendorOrOperatorID field descriptions

## standard-VendorOrOperatorID

This field identifies the vendor/operator of the proprietary data. The ID allocations are maintained by OMNA [OMNA] and the up-to-date allocations are available at http://www.openmobilealliance.org/Tech/OMNA/OMNA-vendor-operator-ID.aspx.

## nonStandard-VendorOrOperatorID

This field provides one method of identifying the vendor/operator in the absence of the standard ID.

#### encodedID

This field specifies the CRC-16 IBM encoded name of the vendor written in lower case. CRC-16 IBM is described in Appendix C.8.

## $visible {\it Identification}$

This field specifies the vendor/operator visible identification.

## OMA-LPPe-WirelessAccessTypes

The IE *OMA-LPPe-WirelessAccessTypes* provides a list of wireless access types.

```
-- ASN1START

OMA-LPPe-WirelessAccessTypes ::= BIT STRING { gsm (0), utra (1), lte (2), wimax (3), wifi (4), other (5) } (SIZE(1..16))

-- ASN1STOP
```

## OMA-LPPe-WirelessAccessTypes field descriptions

## OMA-LPPe-WirelessAccessTypes

This field provides a list of one or more wireless access types. A type is present if the associated bit is set to one and absent if set to zero.

## OMA-LPPe-WLAN-AP-ID

The IE OMA-LPPe-WLAN-AP-ID defines the identity of a WLAN access point.

## OMA-LPPe-WLAN-AP-ID field descriptions

#### apMacAddress

This field provides the 48-bit MAC address of the WLAN AP.

## OMA-LPPe-WLAN-AP-Type

The IE OMA-LPPe-WLAN-AP-Type defines the type of a particular WLAN access point.

```
-- ASN1STOP

OMA-LPPe-WLAN-AP-Type ::= ENUMERATED {
    ieee802-11a,
    ieee802-11b,
    ieee802-11g,
    ieee802-11n,
    ...,
    ieee802-11ac,
    ieee802-11ad
}
```

# OMA-LPPe-WLAN-AP-Type-List

The IE OMA-LPPe-WLAN-AP-Type-List provides a list of one or more WLAN AP types.

```
-- ASN1START

OMA-LPPe-WLAN-AP-Type-List ::= BIT STRING {
   ieee802-11a (0),
   ieee802-11b (1),
   ieee802-11g (2),
   ieee802-11n (3),
   ieee802-11ac (4),
   ieee802-11ad (5)} (SIZE (1..16))

-- ASN1STOP
```

## OMA-LPPe-WLAN-AP-Type-List field descriptions

## OMA-LPPe-WLAN-AP-Type-List

This field provides a list of one or more WLAN AP types. A type is present if the associated bit is set one and absent if set to zero.

## OMA-LPPe -WLANFemtoCoverageArea

The IE *OMA-LPPe-WLANFemtoCoverageArea* provides information on the coverage area of a WLAN AP or Femto. The coverage area may be the coverage area of radio signals from the WLAN AP or Femto or may be defined according to the expected distribution of users within the coverage area.

```
-- ASN1START
OMA-LPPe-WLANFemtoCoverageArea ::= SEQUENCE {
    truncation INTEGER(-127..128) OPTIO
areaType ENUMERATED { gaussian, binaryDistribution, ...} OPTIO
confidence INTEGER (0..99),
componentList SEQUENCE (SIZE (1..16)) OF OMA-LPPe-WLANFemtoCoverageAreaElement,
                                                                                                                OPTIONAL.
                                                                                                                OPTIONAL,
OMA-LPPe-WLANFemtoCoverageAreaElement ::= SEOUENCE {
     refPointAndArea SEQUENCE {
          referenceLocation ENUMERATED {antenna,
                                                     referencePoint,
                                                      ... },
          referencePoint OMA-LPPe-ReferencePointUniqueID locationAndArea OMA-LPPe-RelativeLocation,
                                                                                     OPTIONAL,
           },
                                     ENUMERATED {indoor (0),
     type
                                                     outdoor (1),
                                                      mixed (2),
                                                                                     OPTIONAL.
     weight
                                     INTEGER (0..100)
                                                                                     OPTIONAL,
   ASN1STOP
```

#### OMA-LPPe-WLANFemtoCoverageArea field descriptions

#### truncation

This field specifies if the coverage area is truncated using a specified signal strength level (i.e. with any point within the area experiencing a signal level greater than or equal to the truncation level). This field shall be included if a truncation condition has been used.

Scale factor 1 dBm.

## areaType

This field specifies, if the coverage area is described in terms of a bivariate (gaussian) distribution or as a hard boundary (binary) for which no particular distribution of signal strength can be assumed. The default value (if missing) is a uniform binary distribution.

## confidence

This field gives the confidence level as a percentage that a target device that can detect signals from the WLAN AP or Femto is within the defined coverage area.

Confidence is encoded as a truncated percentage. An encoded value of 0 therefore represents a confidence C where 0% <=C <1% percent. An encoded value of 1 represents a confidence C where 1%<=C<2%, and so on. An encoded value of 99 represents a confidence C where 99%<=C<100%.

#### componentList

This field specifies the coverage area components. Each coverage area component is a 2 dimensional area. Different coverage area components may have the same or different altitudes.

OMA-LPPe-WLANFemtoCoverageArea field descriptions	
refPointAndArea	
This field provides the covera	ge area component description in terms of a relative location and area
referenceLocation	indicates if location is relative to the WLAN AP or Femto antenna or relative to a reference point
referencePoint	provides a reference point for location relative to a reference point; if absent, the reference point is the same one used to define the WLAN AP or Femto location
locationAndArea	provides the location of a center point for the area relative to the reference point. The area is defined by the horizontal uncertainty in <i>OMA-LPPe-RelativeLocation</i> ; horizontal confidence, uncertainty of altitude and confidence of altitude shall not be included.

#### type

This field specifies if the coverage area component is indoors, outdoors or mixed. This field shall be included if available.

#### weight

This field specifies the weight of the coverage area component in percent and provides the probability that a target is within the area component given that it is within one of the area components. The sum of the weights over all the coverage area components for a given AP must be 100%. A weight of 0% signifies a probability of <1% and a weight of 99% signifies a probability of >99%.

If weight is missing, an equal weight is assumed for all the components.

# 6.4.2 LPPe Common Positioning IEs

Common positioning information elements are IEs that are included in the corresponding message extensions.

## OMA-LPPe-CommonlEsRequestCapabilities

The OMA-LPPe-CommonIEsRequestCapabilities carries common IEs for a Request Capabilities message extension.

```
-- ASN1START
OMA-LPPe-CommonIEsRequestCapabilities ::= SEQUENCE {
                                    OMA-LPPe-IP-Address-RequestCapabilities
    iP-Address-RequestCapabilities
                                                                                             OPTIONAL,
   assistanceContainerSupportReg
                                               OMA-LPPe-AssistanceContainerSupportReg
                                                                                             OPTIONAL,
   {\tt locationInformationContainerSupportReq} \qquad {\tt OMA-LPPe-LocationInformationContainerSupportReq}
                                                                                             OPTIONAL,
   relativeLocationChange-RequestCapabilities OMA-LPPe-RelativeLocationChange-RequestCapabilities
                                                                                            OPTIONAL,
                                                OMA-LPPe-HighAccuracyFormatCapabilitiesReq OPTIONAL,
   highAccuracyFormatCapabilitiesReg
   segmentedAssistanceData-RegCapabilities
                                                OMA-LPPe-SegmentedAssistanceData-RegCapabilities
                                                                                             OPTIONAL,
   referencePointCapabilitiesReq
                                                OMA-LPPe-ReferencePointCapabilitiesReq
                                                                                            OPTIONAL,
   scheduledLocation-RequestCapabilities
                                                OMA-LPPe-ScheduledLocation-RequestCapabilities
                                                                                             OPTIONAL,
   accessCapabilitiesReq
                                                OMA-LPPe-AccessCapabilitiesReq
                                                                                             OPTIONAL,
   segmentedLocationInformation-ReqCapabilities
                                                {\tt OMA-LPPe-SegmentedLocationInformation-ReqCapabilities}
                                                                                             OPTIONAL,
OMA-LPPe-IP-Address-RequestCapabilities ::= SEQUENCE {
OMA-LPPe-AssistanceContainerSupportReq ::= SEQUENCE {
                                                OMA-LPPe-VendorOrOperatorIDList
                                                                                             OPTIONAL,
   vendorOrOperatorIDList
OMA-LPPe-LocationInformationContainerSupportReq ::= SEQUENCE {
   vendorOrOperatorIDList
                                                OMA-LPPe-VendorOrOperatorIDList
                                                                                             OPTIONAL.
OMA-LPPe-VendorOrOperatorIDList ::= SEQUENCE (SIZE(1..maxVendorOrOperatorIDList)) OF
                                                                             OMA-LPPe-VendorOrOperatorID
```

#### OMA-LPPe-CommonIEsRequestCapabilities field descriptions

## iP-Address-RequestCapabilities

This parameter is included by the server to request the target capabilities to report its local IP address(es).

#### assistanceContainerSupportReq

This field is used to request for the proprietary data capabilities. The following parameters may be optionally included with this request:

vendorOrOperatorIDList This parameter provides a list of vendor or operators IDs. If present, the target shall only report its capabilities to support assistance containers associated with these vendors and operators. If absent, the target shall report its capabilities to support assistance containers for all vendors and operators.

## OMA-LPPe-CommonIEsRequestCapabilities field descriptions

## iP-Address-RequestCapabilities

This parameter is included by the server to request the target capabilities to report its local IP address(es).

## location Information Container Support Req

This presence of this parameter indicates a request for the level of support by the target for the Location Information Container. The following parameters may be optionally included with this request:

vendorOrOperatorIDList This parameter provides a list of vendor or operators IDs. If present, the target shall only report its capabilities to support location information containers associated with these vendors and operators. If absent, the target shall report its capabilities to support location information containers for all vendors and operators.

## relativeLocationChange-RequestCapabilities

This parameter is included by the server to request the target capabilities to report relative change of location.

## highAccuracyFormatCapabilitiesReq

This parameter is included by the server to request the target capabilities to report position in high accuracy format.

## segmentedAssistanceData-ReqCapabilities

This parameter is included by the server to request the target capabilities to support segmented transfer of assistance data.

## referencePointCapabilitiesReq

This parameter is included by the server to request the reference point capabilities of the target.

#### scheduledLocation-RequestCapabilities

This parameter is included by the server to request the target capabilities to support scheduled location.

#### access Capabilities Req

This parameter is included by the server to request the access type capabilities of the target.

#### segmentedLocationInformation-ReqCapabilities

This parameter is included by the server to request the target capabilities to support segmented transfer of location information.

#### vendorOrOperatorIDList

This parameter is used to request vendor-/operator-specific assistance data / location information capabilties.

#### referencePointProviderSupportListReq

This field lists the reference point provider IDs for which the support indication is requested. If absent, a support indication is requested for all reference point provider IDs that are supported by the target.

## OMA-LPPe-CommonlEsProvideCapabilities

The OMA-LPPe-CommonIEsProvideCapabilities carries common IEs for a Provide Capabilities message extension.

```
-- ASN1START
OMA-LPPe-CommonIEsProvideCapabilities ::= SEQUENCE {
   iP-Address-Capabilities
                                         OMA-LPPe-IP-Address-Capabilities
                                                                                        OPTIONAL,
   assistanceContainerSupport
                                         OMA-LPPe-AssistanceContainerSupport
                                                                                        OPTIONAL.
   locationInformationContainerSupport OMA-LPPe-LocationInformationContainerSupport
                                                                                       OPTIONAL,
   relativeLocationChange-Capabilities OMA-LPPe-RelativeLocationChange-Capabilities
                                                                                       OPTIONAL,
   highAccuracyFormatCapabilities
                                         OMA-LPPe-HighAccuracyFormatCapabilities
                                                                                        OPTIONAL,
   segmentedAssistanceData-ProvideCapabs OMA-LPPe-SegmentedAssistanceData-ProvideCapabs OPTIONAL,
   referencePointCapabilities
                                         OMA-LPPe-ReferencePointCapabilities
                                                                                       OPTIONAL,
   scheduledLocation-Capabilities
                                         OMA-LPPe-ScheduledLocation-Capabilities
                                                                                        OPTIONAL,
   accessCapabilities
                                         OMA-LPPe-AccessCapabilities
                                                                                        OPTIONAL,
   segmentedLocationInformation-ProvideCapabs
                                          {\tt OMA-LPPe-SegmentedLocationInformation-ProvideCapabs}
                                                                                        OPTIONAL,
OMA-LPPe-IP-Address-Capabilities ::= SEQUENCE {
   (0),
                                         iPv6
                                                     (1),
                                          nat
                                                     (2) } (SIZE(1..8))
                                                                            OPTIONAL,
OMA-LPPe-AssistanceContainerSupport
                                                           (SIZE(1..maxVendorOrOperatorIDList))
                                                                                                  OF
                                                 {\tt OMA-LPPe-VendorOrOperatorAssistanceContainerList}
```

```
OMA-LPPe-VendorOrOperatorAssistanceContainerList ::= SEQUENCE {
                        OMA-LPPe-VendorOrOperatorID,
   vendorOrOperatorID
   assistanceContainerList
                             OMA-LPPe-AssistanceContainerList,
OMA-LPPe-AssistanceContainerList ::= SEQUENCE (SIZE(1.. maxAssistanceContainerList))OF
                                                                     OMA-LPPe-AssistanceContainerID
OMA-LPPe-LocationInformationContainerSupport ::= SEQUENCE (SIZE(1..maxVendorOrOperatorIDList))
                                          OMA-LPPe-VendorOrOperatorLocationInformationContainerList
OMA-LPPe-VendorOrOperatorLocationInformationContainerList ::= SEQUENCE {
   vendorOrOperatorID
                                     OMA-LPPe-VendorOrOperatorID,
   locationInformationContainerList
                                      OMA-LPPe-LocationInformationContainerList,
OMA-LPPe-LocationInformationContainerList ::= SEQUENCE (SIZE(1..maxLocationInformationContainerList))OF
                                                             OMA-LPPe-LocationInformationContainerID
maxLocationInformationContainerList INTEGER ::= 64
OMA-LPPe-RelativeLocationChange-Capabilities ::= SEQUENCE {
   numberOfChanges INTEGER (1..5)
                                           OPTIONAL,
OMA-LPPe-HighAccuracyFormatCapabilities ::= BIT STRING {
                                                         hAposition(0),
                                                         hAvelocity(1) } (SIZE(1..8))
OMA-LPPe-SegmentedAssistanceData-ProvideCapabs ::= SEQUENCE {
   maxSegments INTEGER (2..4096) OPTIONAL,
   maxSize
                   INTEGER (1..5000)
                                         OPTIONAL,
   minSize
                 INTEGER (1..5000)
                                         OPTIONAL,
   resume
                  NULL
                                         OPTIONAL,
OMA-LPPe-ReferencePointCapabilities ::= SEQUENCE {
   relativeLocationReportingSupport BIT STRING {
                                                     qeo
                                                                     (0),
                                                     civic
                                                                     (1),
                                                     otherProviders (2) } (SIZE (1..8)),
   referencePointProviderSupportList SEQUENCE (SIZE (1..128)) OF
                                         OMA-LPPe-ReferencePointProviderSupportElement OPTIONAL,
{\tt OMA-LPPe-ReferencePointProviderSupportElement} \ ::= \ {\tt SEQUENCE} \ \{
   referencePointProvider
                                  OMA-LPPe-VendorOrOperatorID,
                                  SEQUENCE {
   mapDataSupport
                                      mapDataFormat
                                                        OCTET STRING
                                                                            OPTIONAL.
                                              OPTIONAL,
}
OMA-LPPe-ScheduledLocation-Capabilities ::= SEQUENCE {
   minimumWindow INTEGER (1..1024) OPTIONAL, gnssTimeReference GNSS-ID-Bitmap OPTIONAL,
   servingOrNonServing,
                                      ...}
                                               OPTIONAL.
   . . .
}
OMA-LPPe-AccessCapabilities ::= SEQUENCE {
   accessTypeUnknown NULL
                                                             OPTIONAL,
   fixedAccessTypes
                              OMA-LPPe-FixedAccessTypes
                                                             OPTIONAL,
   wirelessAccessTypes OMA-LPPe-WirelessAccessTypes
                                                             OPTIONAL,
}
```

## OMA-LPPe-CommonIEsProvideCapabilities field descriptions

## iP-Address-Capabilities

This parameter is included to report the capabilities of a target to provide its local IP addresses. The parameter is not included if the target does not support IP address reporting. The parameter contains a bit string, with a one-value at any bit position meaning a particular capability is supported and a zero-value meaning not supported. The assigned bits and corresponding capabilities are as follows.

iPv4: the target supports and can report IPv4 addresses

iPv6: the target supports and can report IPv6 addresses

nat: the target may be able to determine and then report whether an IP address is subject to NAT

## assistance Container Support

This field lists the vendor-/operator-specific data IDs for the vendor-/operator-specific assistance data sets that the target supports.

## location Information Container Support

This field lists the vendor-/operator-specific data IDs for the vendor-/operator-specific location information types that the target supports.

## OMA-LPPe-CommonIEsProvideCapabilities field descriptions

## relativeLocationChange-Capabilities

This parameter is included by the target to indicate its capabilities to report relative change of location.

## highAccuracyFormatCapabilities

This parameter is included by the server to request the target capabilities to report position in high accuracy format. The assigned bits and corresponding capabilities are:

HAposition: the target supports and can report *OMA-LPPe-HighAccuracy3Dposition* HAvelocity: the target supports and can report OMA-LPPe-HighAccuracy3Dvelocity

#### segmentedAssistanceData-ProvideCapabs

This parameter is included by the target to indicate support of segmented transfer of assistance data. The target may optionally include the following fields:

maxSegments maximum number of separate LPP messages into which assistance data should be segmented

by the server

maxSize maximum overall size of all assistance data that is transferred for segmented transfer that is

supported by the target in multiples of 1024 octets after rounding up to a multiple of 1024. A

value of 5000 for maxSize indicates that the maximum overall size is not limited.

minimum overall size of all assistance data for which segmented assistance data transfer minSize

should be used by the server in preference to sending all assistance data in a single LPP

message

resume included if the target can support segmented transfer with the resume capability

## referencePointCapabilities

This parameter is included if the target supports assistance data or location reporting relative to a reference point.

#### scheduledLocation-Capabilities

This parameter is included by the target to indicate its capabilities to schedule location at a requested time. The following fields can be provided:

minimumWindow minimum time window in units of 10 ms within which the target is capable of

scheduling location measurements

gnssTimeReference indicates the target can use GNSS time to schedule location measurements and

provides the GNSS IDs that can be supported for this

networkTimeReference indicates the target can use network time to schedule location measurements and

indicates whether network time can be supported only relative to a serving cell or

relative to a serving or non-serving cell

#### access Capabilities

This parameter provides the access capabilities of the target device. The following fields can be included:

accessTypeUnknown this field shall be included if the target cannot determine the access types it supports

- e.g. if the target is using a separate wireless or wireline modem of unknown type. fixedAccessTypes

this field indicates the fixed access types supported by the target and shall be

included if the target can support one or more fixed access types.

this field indicates the wireless access types supported by the target and shall be wirelessAccessTypes

included if the target can support one or more wireless access types.

Note that the capabilities refer to access types that can be supported by the target device as opposed to access types that may currently be in use.

## segmentedLocationInformation-ProvideCapabs

This parameter is included by the target to indicate support of segmented transfer of location information. The target may optionally include the following fields:

maxSegments maximum number of separate LPP messages into which location information can be

segmented

maxSize maximum overall size of all location information that can be transferred using segmented

transfer in multiples of 1024 octets after rounding up to a multiple of 1024. A value of 5000

for maxSize indicates that the maximum overall size is not limited.

minimum overall size of all location information for which segmented transfer is preferred by minSize

the target in preference to sending all location information in a single LPP message

included if the target can support segmented transfer with the resume capability resume

## OMA-LPPe-CommonIEsProvideCapabilities field descriptions

#### assistanceContainerList

This parameter provides a list of the assistance data containers that a target supports for a particular vendor or operator. Each location assistance data container is identified by an integer in the range 0 to 65535. The identification is vendor or operator specific and may refer to a particular type of assistance data, a particular version of assistance data or to a combination of these or to some other characteristics.

## locationInformationContainerList

This parameter provides a list of the location information containers that a target supports for a particular vendor or operator. Each location information container is identified by an integer in the range 0 to 65535. The identification is vendor or operator specific and may refer to a particular type of location information, a particular version of location information or to a combination of these or to some other characteristics.

## numberOfChanges

This field indicates the maximum number of relative changes of location that can be reported by the target. The default if absent is one.

## relativeLocationReportingSupport

This parameter indicates that the target supports location reporting relative to a reference point. The bit map indicates the reference point location type (geographic, or civic) supported for relative location reporting and whether the target is able to support location reporting relative to other reference point providers not listed in referencePointProviderSupportList. A one value at the bit position indicates support and a zero value no support.

NOTE: location reporting relative to other providers includes the ability to report information associated with a reference point that is not dependent on proprietary assistance data from the provider of the reference point (e.g. includes an ability to use a reference point simply to report relative location).

#### referencePointProviderSupportList

This parameter provides a list of reference point provider IDs that the target supports for location reporting and associated attributes that the target supports within reference point assistance data for these provider IDs. This parameter shall not be included if no reference point provider IDs are specifically supported.

#### mapDataSupport

This field, if present, indicates whether the target supports map data information for this reference point provider and may include additional information specific to the provider in mapDataFormat about the supported map data format(s). If this field is absent, no map data information is supported for this reference point provider.

## OMA-LPPe-CommonlEsRequestAssistanceData

The OMA-LPPe-CommonIEsRequestAssistanceData carries common IEs for a Request Assistance Data message extension.

```
-- ASN1START
OMA-LPPe-CommonIEsRequestAssistanceData ::= SEQUENCE
   approximate-location
                         EllipsoidPointWithAltitudeAndUncertaintyEllipsoid OPTIONAL,
   assistanceContainerRequestList OMA-LPPe-AssistanceContainerRequestList
                                                                                    OPTIONAL,
   requestPeriodicADwithUpdate
                                  OMA-LPPe-RequestPeriodicADwithUpdate
                                                                                     OPTIONAL.
                                                                  --Cond RequestPeriodicADWithUpdate
                                  ENUMERATED {useBasic, useResume, ...}
   segmentedADpreference
                                                                                    OPTIONAL,
   segmentedADResume
                                  OMA-LPPe-SegmentedADResume
                                                                                     OPTIONAL.
                                                                 --Cond segmentedTransferResume
                                  OMA-LPPe-ReferencePointAssistanceReq
   referencePointAssistanceReq
                                                                                     OPTIONAL.
OMA-LPPe-RequestPeriodicADwithUpdate ::= SEQUENCE {
   periodicAD-session-ID
                                OCTET STRING (SIZE(4)),
   typeOfADRequest TypeOfADRequest,
TypeOfADRequest ::= ENUMERATED {
   initialRequest,
   updateAndContinueIfUpdateFails,
   updateAndAbortIfUpdateFails,
```

Conditional presence	Explanation
RequestPeriodicADWithU	The parameter shall be present in a new request or modified request for Periodic/Triggered
pdate	Assistance Data Transfer with Target Update. The field shall be omitted in other cases.
segmentedTransfeResume	This parameter shall be included when the target requests resumption of a segmented
	transfer of assistance data. No other assistance data shall then be requested.

OMA-LPPe-CommonIEsRequestAssistanceData field descriptions	
approximate-location	
This parameter provides an approximate location for the target device.	
assistanceContainerRequestList	
This field is used by the target to request proprietary assistance data.	

## OMA-LPPe-CommonIEsRequestAssistanceData field descriptions

#### approximate-location

This parameter provides an approximate location for the target device.

## request Periodic AD with Update

This field is used to request periodic/triggered assistance data session (accompanied by the request for the actual data).

## periodicAD-session-ID

This field provides the periodic/triggered session ID assigned to the Periodic/Triggered Assistance Data Transfer with Update procedure.

## segmented AD preference

This field shall be included if the target prefers the server to use segmented transfer of assistance data. Values can indicate "use the basic method" or "use the basic method with resume capability".

## segmentedADResume

The parameter is used to request resumption of an LPPe segmented transfer of assistance data following realease or failure and later restoration of the connection and any location session between the server and the target. The parameter includes the following fields:

segmentedAD-session-ID session ID assigned by the server for the segmented transfer next-segment-number segment number of next expected LPP Provide Assistance Data

#### referencePointAssistanceReq

This field is used by the target to specify the target preference for particular types of reference point in any subsequent assistance data sent by the server that includes one or more reference points.

#### tvpeOfADReauest

This field indicates whether this is an initial request for a new procedure, an update request where the previously agreed assistance delivery will continue if the request cannot be supported or an update request where the previously agreed assistance data delivery will be aborted if the request cannot be supported.

#### referencePointReq

This field provides a list of reference point types, in the order of preference. The first reference point type in the list is the most preferred type, etc.

#### referencePointProvider

This field defines the preferred reference point provider.

#### mapDataReq

This field, if present, indicates that map data is requested for any reference point assistance data provided later by the server to the target for the indicated provider. The content of the field is specific to the reference point provider and may indicate additional information on the map format or data requested.

#### OMA-LPPe-CommonlEsProvideAssistanceData

The OMA-LPPe-CommonIEsProvideAssistanceData carries common IEs for a ProvideAssistance Data message extension.

```
-- ASN1START
OMA-LPPe-CommonIEsProvideAssistanceData ::= SEQUENCE {
    assistanceContainerList OMA-LPPe-AssistanceContainerProvideList providePeriodicADwithUpdate OMA-LPPe-ProvidePeriodicADwithUpdate
                                                                                         OPTIONAL,
                                                                                         OPTIONAL,
                                                                     --Cond ProvidePeriodicADWithUpdate,
    segmentedADTransfer
                                          OMA-LPPe-SegmentedADTransfer
                                                                                         OPTIONAL,
                                                                     --Cond segmentedTransferWithResume
    default-reference-point
                                          OMA-LPPe-ReferencePoint
                                                                                          OPTIONAL,
}
OMA-LPPe-ProvidePeriodicADwithUpdate ::= SEQUENCE {
    periodicAD-session-ID OCTET STRING (SIZE(4)),
    typeOfADProvide OMA-LPPe-TypeOfADProvide,
OMA-LPPe-TypeOfADProvide ::= ENUMERATED {
    responseToInitialRequest,
    providePeriodicAD,
    responseToTargetUpdateRequest,
    serverUpdate,
```

Conditional presence	Explanation
ProvidePeriodicADWith	The parameter shall be present in a Provide Assistance Data for Periodic/Triggered Assistance
Update	Data Transfer with Update. The field shall be omitted in other cases.
segmentedTransferWithR	This parameter shall be present in each LPP Provide Assistance Data message sent to a target
esume	when a segmented transfer of assistance data with resume capability is either started or
	resumed.

# OMA-LPPe-CommonIEsProvideAssistanceData field descriptions

# assistanceContainerList

This field is used to deliver the requested vendor-/operator-specific assistance data.

# provide Periodic AD with Update

This field is used in the periodic/triggered assistance data procedure to provide the session ID and the reason for providing the assistance data.

#### segmentedADTransfer

This parameter provides the following fields to support segmented transfer of assistance data with a resume capability.

segmentedAD-session-ID session ID assigned by the server which should be unique across all servers segment-number segment number starting from 1 and incremented by 1 in each successive LPP Provide

Assistance Data message

#### default-reference-point

This field includes a default reference point applicable to other assistance data for which a reference point is associated. Usage of the default reference point is specified in the description of other applicable assistance data. The default reference point can also be provided to support location reporting relative to a reference point.

#### periodicAD-session-ID

This field provides the session ID assigned to the Periodic/Triggered Assistance Data Transfer with Update procedure.

#### *typeOfADProvide*

This field indicates whether this is a response to an initial request for a new procedure, normal delivery of periodic/triggered assistance data, a response to an update request from the target or an unsolicited server update.

# OMA-LPPe-CommonlEsRequestLocationInformation

The OMA-LPPe-CommonIEsRequestLocationInformation carries common IEs for a Request Location Information message extension.

```
-- ASN1START
OMA-LPPe-CommonIEsRequestLocationInformation ::= SEQUENCE {
                                                      OMA-LPPe-IP-Address-Request
      iP-Address-Request
                                                                                                                                                               OPTIONAL.
      locationInformationContainerRequest OMA-LPPe-LocationInformationContainerRequest OPTIONAL, requestPeriodicLocInfoWithUpdate OMA-LPPe-RequestPeriodicLocInfoWithUpdate OPTIONAL,
                                                                                                         --Cond RequestPeriodicLocInfoWithUpdate
     relativeLocationChange-Request
localPositionRequest
scheduledLocation-Request
accessTypeRequest
oMA-LPPe-AccessTypeRequest
oMA-LPPe-AccessTypeRequest
segmentedLIpreference
segmentedLIpreference
segmentedLIPresume
oMA-LPPe-SegmentedLIPresume
oma-LPPe-SegmentedLIPresume
oma-LPPe-SegmentedLIPresume
oma-LPPe-SegmentedLIPresume
oma-LPPe-SegmentedLIPresume
oma-LPPe-SegmentedLIPresume
                                                                                                                                                              OPTIONAL,
                                                                                                                                                               OPTIONAL,
                                                                                                                                                                OPTIONAL,
                                                                                                                                                               OPTIONAL,
                                                                                                                                                               OPTIONAL,
      segmentedLIResume
                                                                     OMA-LPPe-SegmentedLIResume
                                                                                                                                                               OPTIONAL.
                                                                                                         --Cond segmentedTransferResume
```

```
}
OMA-LPPe-IP-Address-Request ::= SEQUENCE {
OMA-LPPe-RequestPeriodicLocInfoWithUpdate ::= SEQUENCE {
    session-ID OCTET STRING (SIZE(4)), typeOfLocInfoRequest OMA-LPPe-TypeOfLocInfoRequest,
OMA-LPPe-TypeOfLocInfoRequest ::= ENUMERATED {
    initialRequest,
    updateAndContinueIfUpdateFails,
    updateAndAbortIfUpdateFails,
OMA-LPPe-RelativeLocationChange-Request ::= SEQUENCE {
    numberOfChanges INTEGER (1..5)
                                             OPTIONAL,
OMA-LPPe-LocalPositionRequest ::= SEQUENCE {
    typeOfRequest ENUMERATED { localOptional, localMandatory, localOnly, ... }, referencePointReq SEQUENCE (SIZE (1..8)) OF
                                                  OMA-LPPe-ReferencePointUniqueID
                                                                                                OPTIONAL,
OMA-LPPe-ScheduledLocation-Request ::= SEQUENCE {
   gnssTime GNSS-SystemTime OPTIONAL, networkTime NetworkTime OPTIONAL,
                                                                       --Cond AtLeastOne
   networkTime NetworkTime OPTIONAL, relativeTime INTEGER (1..1024) OPTIONAL, windowSize INTEGER (1..1024) OPTIONAL,
                                                                         --Cond AtLeastOne
                                                                         --Cond AtLeastOne
}
OMA-LPPe-AccessTypeRequest ::= SEQUENCE {
OMA-LPPe-SegmentedLIResume ::= SEQUENCE {
    segmentedLI-session-ID INTEGER (1..256), next-segment-number INTEGER (1..4096)}
-- ASN1STOP
```

Conditional presence	Explanation
RequestPeriodicLocInfo	The parameter shall be present in a new request or modified request for Periodic/Triggered
WithUpdate	Location Information Transfer with Target Update. The field shall be omitted in other cases.
AtLeastOne	At least one of these parameters shall be present
segmentedTransferResu	This parameter shall be included when the server requests resumption of a segmented transfer
me	of location information. No other location information shall then be requested.

# OMA-LPPe-CommonIEsRequestLocationInformation field descriptions

# iP-Address-Request

This parameter is included by the server to request the target to report its local IP addresses.

#### locationInformationContainerRequest

This parameter specifies the list of location information containers for a specified vendor or operator that the target should provide.

# OMA-LPPe-CommonIEsRequestLocationInformation field descriptions

# requestPeriodicLocInfoWithUpdate

This field is used to request periodic/triggered location information session (accompanied by the request for the actual location information).

#### relativeLocationChange-Request

This parameter is included by the server to request the target to report its relative change of location.

#### localPositionRequest

This field is included by the server to request or permit the target to report its location relative to a reference point. This request only applies when the target has information on one or more reference points and is reporting a location estimate and shall be ignored by the target when the target has no information on reference points or reports location measurements but not a location estimate.

#### scheduledLocation-Request

This parameter is included by the server to request the target to perform all requested location measurements and obtain any other requested location information (except for information that can be computed from other information) within a scheduled time window (see note) defined by the following parameters:

gnssTime absolute GNSS time of the start of the time window networkTime network time of the start of the time window

relativeTime relative Time in seconds from current time to the start of the time window. Current time is

defined as the time the message was received.

windowSize width of the time window in units of 10 ms; absence of this parameter implies best effort to

perform all measurements as close to the start time as possible

This parameter should not be included by the server and shall if present be ignored by the target if other LPP or LPPe parameters are present that require repeated (e.g. periodic or triggered) location information reporting by the target or if qos is present containing responseTime in *CommonIEsRequestLocationInformation* in the LPP Request Location Information. When gnssTime and networkTime are both present, the target shall give precedence to gnssTime if the referenced GNSS time is known to within 1ms but shall other otherwise give precedence to networkTime. The target shall give lowest preference to relativeTime when another start time is present that can be used (e.g. gnssTime is present and the target knows the associated GNSS time).

NOTE: it is required that measurement time be within the scheduled window. Measurement time refers to the time or times at which a measurement is valid – e.g. the time a measurement was completed or the time to which a measurement can reliably and accurately be adjusted.

#### accessTypeRequest

This parameter is included by the server to request the access type or types currently in use by the target device.

# segmentedLIpreference

This field shall be included if the server prefers the target to use segmented transfer of location information. Values can indicate "use the basic method" or "use the basic method with resume capability".

#### segmentedLIResume

The parameter is used to request resumption of an LPPe segmented transfer of location information following realease or failure and later restoration of the connection and any location session between the server and the target. The parameter includes the following fields:

segmentedLI-session-ID session ID assigned by the target for the segmented transfer next-segment-number segment number of next expected LPP Provide Location Information

#### session-ID

This field provides the periodic/triggered session ID assigned to the Periodic/Triggered Location information Transfer with Update procedure.

#### typeOfLocInfoRequest

This field indicates whether this is an initial request for a new procedure, an update request where the previously agreed location information delivery will continue if the request cannot be supported or an update request where the prevuiously agreed location information delivery will be aborted if the request cannot be supported.

#### numberOfChanges

This field indicates the number of relative changes of location to be reported by the target. The default if absent is one. The target shall report the indicated number of changes if available or, if not available, the number of changes that are available.

# OMA-LPPe-CommonIEsRequestLocationInformation field descriptions

# typeOfRequest

This field indicates whether local position reporting is an optional addition to reporting of absolute location, a mandatory addition to reporting of absolute location, or a mandatory alternative to absolute location (which shall then not be reported).

# referencePointReq

This field, if included, specifies a list of desired reference points relative to which the subject location is requested in the order of preference. The first reference point in the list is the most preferred reference point, etc. Details of the reference points would have been provided to the target in previous assistance data. If no reference points are specified, the target may reports its location using any available reference point.

# OMA-LPPe-CommonlEsProvideLocationInformation

The OMA-LPPe-CommonIEsProvideLocationInformation carries common IEs for a Provide Location Information message extension.

```
-- ASN1START
OMA-LPPe-CommonIEsProvideLocationInformation ::= SEQUENCE {
    highAccuracy3Dposition OMA-LPPe-HighAccuracy3Dposition
                                                                                           OPTIONAL.
                                                                    --Cond HighAccuracy
    localPosition
                                         OMA-LPPe-LocalPosition
                                                                                          OPTIONAL,
   highAccuracy3Dvelocity
                                         OMA-LPPe-HighAccuracy3Dvelocity
                                                                                         OPTIONAL.
                                                                     --Cond HighAccuracy
   iP-Address-List OMA-LPPe-IP-Address-List OPTIONAL, locationInformationContainer OMA-LPPe-LocationInformationContainer OPTIONAL, providePeriodicLocInfoWithUpdate OMA-LPPe-ProvidePeriodicLocInfoWithUpdate OPTIONAL,
                                                                      --Cond ProvidePeriodicLocInfoWithUpdate
    relativeLocationChangeList
                                          OMA-LPPe-RelativeLocationChangeList OPTIONAL,
                                           OMA-LPPe-ScheduledLocation
    scheduledLocation
                                                                                          OPTIONAL.
                                                                     --Cond ScheduledLocationRequested
    accessTypes
                                           OMA-LPPe-AccessTypes
                                                                                          OPTIONAL.
    segmentedLITransfer
                                           OMA-LPPe-SegmentedLITransfer
                                                                                          OPTIONAL,
                                                                 --Cond segmentedTransferWithResume
                                           OMA-LPPe-TimeStamp
    locationInformationTimeStamp
                                                                                          OPTIONAL,
    locationSource
                                                                                          OPTIONAL
                                           OMA-LPPe-LocationSource
                                                                     --Cond LocationSource
OMA-LPPe-LocalPosition ::= SEOUENCE {
    referencePoint OMA-LPPe-ReferencePointUniqueID, subjectLocation OMA-LPPe-RelativeLocation
                                                                                      OPTIONAL,
OMA-LPPe-IP-Address-List ::= SEQUENCE (SIZE (1..maxIPAddress)) OF OMA-LPPe-IP-Address
maxIPAddress INTEGER ::= 5
OMA-LPPe-IP-Address ::= SEQUENCE {
    local-IP-Address
                         CHOICE
       iPv4 BIT STRING (SIZE(32)),
        iPv6 BIT STRING (SIZE(128)),
        . . .
    bearer
                OMA-LPPe-Bearer,
                BOOLEAN
    nat
                                      OPTIONAL,
OMA-LPPe-Bearer ::= ENUMERATED {
    qsm,
    utran,
    lte,
    wlan,
```

```
wimax,
   dsl,
    pktcable,
    other,
OMA-LPPe-ProvidePeriodicLocInfowithUpdate ::= SEQUENCE {
                                OCTET STRING (SIZE(4)),
   session-ID
    typeOfLocInfoProvide
                                OMA-LPPe-TypeOfLocInfoProvide,
}
OMA-LPPe-TypeOfLocInfoProvide ::= ENUMERATED {
   responseToInitialRequest,
   providePeriodicLocInfo,
    responseToServerUpdateRequest,
    targetUpdate,
OMA-LPPe-RelativeLocationChangeList ::= SEQUENCE (SIZE (1..maxRelativeLocation)) OF
                                                                         OMA-LPPe-RelativeLocationChange
OMA-LPPe-RelativeLocationChange ::= SEQUENCE {
                   INTEGER (0..65535)
   relativeTime
                                                         OPTIONAL,
                                INTEGER (0..255)
   transactionID
                                                         OPTIONAL,
   relativeLocation
                               OMA-LPPe-RelativeLocation,
                       INTEGER ::= 5
maxRelativeLocation
OMA-LPPe-ScheduledLocation ::= SEQUENCE {
    disposition ENUMERATED {withinWindow,
                                outsideWindowOrNoWindow,
                                notSupportedDueToNoCapability,
                                notSupportedDueToNoTimeReference,
                                {\tt notSupportedDueToConflictWithAnotherRequest},
                                {\tt notSupportedForOtherReasons},\\
                  SEQUENCE {
    actualWindow
                  INTEGER (-512..511),
       start
        duration INTEGER (0..2047)
                                            OPTIONAL,
}
OMA-LPPe-AccessTypes ::= SEQUENCE {
   accessTypeUnknown NULL fixedAccessTypes OMA-
                                                                 OPTIONAL.
                                OMA-LPPe-FixedAccessTypes
                                                                 OPTIONAL,
   wirelessAccessTypes
                               OMA-LPPe-WirelessAccessTypes
                                                                 OPTIONAL,
}
OMA-LPPe-SegmentedLITransfer ::= SEQUENCE {
    segmentedLI-session-ID
                                   INTEGER (1..256),
    segment-number INTEGER (1..4096),
OMA-LPPe-TimeStamp ::= CHOICE {
   gnssTime GNSS-SystemTime, networkTime NetworkTime, relativeTime INTEGER (0..1024),
OMA-LPPe-LocationSource ::= SEQUENCE {
                       NULL OPTIONAL,
   otdoa
                       NULL
                                OPTIONAL,
    eotd
                        NULL
                                OPTIONAL,
   otdoaUTRA
                       NULL
                              OPTIONAL,
```

```
ecidLTE NULL OPTIONAL,
ecidGSM NULL OPTIONAL,
ecidUTRA NULL OPTIONAL,
wlanAP NULL OPTIONAL,
srn NULL OPTIONAL,
sensors NULL OPTIONAL,
...
}
-- ASN1STOP
```

Conditional presence	Explanation
HighAccuracy	This field shall be present, when providing high accuracy position/velocity, i.e. when the
	highAccuracyMethodRequested is set true in AGNSS-PositioningInstructions.
ProvidePeriodicLocInfo	The parameter shall be present in a Provide Location Information for Periodic/Triggered
WithUpdate	Assistance Data Transfer with Target Update. The field shall be omitted in other cases.
ScheduledLocationReque	The parameter shall be present in the first or only response to an LPP Request Location
sted	Information if scheduledLocation-Request was included by the server in OMA-LPPe-
	CommonIEsRequestLocationInformation.
segmentedTransferWithR	This parameter shall be present in each LPP Provide Location Information message sent to a
esume	server when a segmented transfer of location information with resume capability is either
	started or resumed.
LocationSource	This parameter shall be present in each LPP Provide Location Information message sent to a
	server when a location estimate is sent in either low accuracy format in LPP (as part of LPP
	CommonIEsProvideLocationInformation) or in high accuracy format in LPPe (as part of LPPe
	OMA-LPPe-CommonIEsProvideLocationInformation).

# OMA-LPPe-CommonIEsProvideLocationInformation field descriptions

#### highaccuracy3Dposition

This field provides a high accuracy location estimate. This field shall be used to deliver the location estimate in case the server requested high accuracy GNSS method.

#### localPosition

This field provides a subject location in a local coordinate system, whose origin is defined by a reference point. This field may only be included when a target provides a location estimate (e.g. shall not be provided when a target provides location measurements). The field may be provided in addition to or instead of an absolute location estimate as specified in an *OMA-LPPe-CommonIEsRequestLocationInformation* message in the case of a solicited response.

# highaccuracy3Dvelocity

This field provides a high accuracy velocity estimate. This field shall be used to deliver the velocity estimate in case the server requested high accuracy GNSS method.

#### iP-Address-List

This parameter provides a list of one or more local IP addresses assigned to the target for a particular bearer.

# location Information Container

This parameter carries vendor-/operator-specific location information.

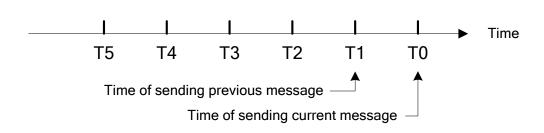
#### providePeriodicLocInfoWithUpdate

This field is used to provide periodic/triggered location information session (accompanied by the provide for the actual data).

#### relativeLocationChangeList

This parameter provides a list of one or more consecutive relative changes in the location of the target device. The changes are relative to the times T0, T1, T2, T3 etc. when the target previously sent LPP Provide Location Information messages to the server. Here T0 represents the time of sending of the most recent LPP Provide Location Information message – i.e. the one carrying the relative changes in location; T1 represents the time of sending of the previous LPP Provide Location Information message – i.e. the one sent by the target immediately prior to T0; T2 represents the time of sending of the LPP Provide Location message sent by the target immediately prior to T1 etc.. A segmented series of LPP Location Information messages sent by the target at almost the same time counts as one message and one time. The list of location changes sent by the target is ordered with the first change giving the target location at T0 relative to the reference location of the target at T1, the second change giving the target location at T1 relative to the reference location of the target at T2 etc. This information can be used by the server to obtain or improve the absolute location of the target – e.g. when the target is unable to provide other location information for some temporary duration.

LocChangeList=(LocChange (T0-T1), LocChange (T1-T2), ....)



# OMA-LPPe-CommonIEsProvideLocationInformation field descriptions

#### scheduledLocation

This parameter indicates the degree to which a scheduled location request was supported and contains the following fields.

disposition indicates whether all returned location information was obtained within the requested time

window or was obtained outside the window (including the case where no window was provided) or whether the request could not be supported due to no capability, no available time

reference, conflict with another request or for some other reason.

actualWindow indicates the precise window within which all measurements and location were actually

obtained when a disposition value of "outsideWindowOrNoWindow" is provided. The window is defined by a start time relative to the requested start time in units of 10 ms and a duration rounded up to a multiple of 10 ms with zero indicating interpolation or extrapolation to the exact start time. This field shall be provided if applicable and available and if the actual window can be accurately encoded. The field shall be omitted if the window start time or duration falls outside the allowed range.

#### access Types

This parameter provides the access type or types currently being used by the target device. The following fields can be included:

accessTypeUnknown this field shall be included if the target cannot determine the access type in use – e.g.

if the target is using a separate wireless or wireline modem of unknown type.

fixedAccessTypes this field indicates the fixed access type or types currently in use by the target and

shall be included if the target is using one or more fixed access types

wirelessAccessTypes this field indicates the wireless access type or types currently in use by the target

and shall be included if the target is using one or more wireless access types

#### segmentedLITransfer

This parameter provides the following fields to support segmented transfer of location information with a resume capability.

segmentedLI-session-ID session ID assigned by the target which should be unique within the target segment-number segment number starting from 1 and incremented by 1 in each successive LPP Provide Location Information message

#### referencePoint

This field identifies the reference point for the subject location.

#### subjectLocation

This field defines the subject location relative to the reference point. If this field is absent, the subject location coincides with the reference point location.

# local-IP-Address

This parameter provides a local IPv4 or IPv6 address assigned to the target.

#### bearer

This parameter provides the bearer associated with a particular IP address.

#### nat

This parameter indicates whether Network Address Translation (NAT) is used or may be used for a particular IP address (TRUE) or whether NAT is not used (FALSE). The default if not included is FALSE.

#### session-ID

This field provides the periodic/triggered session ID assigned to the Periodic/Triggered Location Information Transfer with Update procedure.

#### typeOfLocInfoProvide

This field indicates whether this is a response to an initial request for a new procedure, normal delivery of periodic/triggered location information, a response to an update request from the server or a unsolicited target update.

# relative Time

This field indicates the timespan in units of 0.1 seconds over which a reported relative change in location is measured. When multiple relative changes in location are reported, the corresponding timespans shall be contiguous (i.e. each time span shall begin at the instant that the previous timespan ends).

# OMA-LPPe-CommonIEsProvideLocationInformation field descriptions

#### transactionID

This field provides the LPP transaction ID that was used for the first or only LPP Provide Location Information message that was sent by the target when it occupied the reference location for a reported relative change in location. The indicated LPP Provide Location Information may have provided the server with the absolute value of this reference location (either directly or via measurements). Providing the transaction ID may help the server identify the particular Provide Location Information message (and hence the reference location) if there may otherwise be ambiguity. This parameter is optional and shall be provided if available.

#### relativeLocation

This parameter provides the relative change in location,

#### locationInformationTimestamp

This parameter provides the time or, when a time period is applicable, the most recent time for which the provided measurements or location estimate are valid. The parameter allows the following alternatives listed in priority order (highest priority first) with the highest priority alternative that is available being provided:

gnssTime absolute GNSS time

networkTime network time for network known by the target to be associated with the server. In all other

cases network time shall have lowest priority.

relativeTime time interval in seconds between the measurement(s) and the transmission of this information

by the target

This parameter should not be included when all the included measurements and/or location estimate include their own timestamp(s). If the parameter is included and an included measurement or location estimate has its own timestamp, the latter shall have precedence. If the parameter is not included and an included measurement or location estimate does not have its own timestamp, the timestamp shall be assumed to be the time of location information transmission from the target.

#### locationSource

This parameter indicates the positioning technologies involved in calculating a UE-based position estimate sent by the target to the server. The parameter is encoded as a bitmap and lists the following positioning technologies:

agnss: Assisted-GNSS otdoa: OTDOA on LTE E-OTD (GSM) eotd: otdoaUTRA: OTDOA on UTRA ecidLTE: E-CID on LTE ecidGSM: E-CID on GSM ecidUTRA: E-CID on UTRA wlanAP: WLAN AP srn: SRN sensors: Sensors

If more than one positioning technology is indicated, the target calculated a final position result reported to the server by appropriately combining individual position results (hybrid positioning).

#### OMA-LPPe-CommonlEsAbort

The OMA-LPPe-CommonIEsAbort carries common IEs for an Abort message extension.

```
-- ASN1STOP
```

Conditional presence	Explanation
periodicWithUpdate	The parameter shall be present when a procedure for either Periodic/Triggered Transfer of
	Assistance Data with Update or Periodic/Triggered Transfer of Location Information with
	Update is aborted.

# – OMA-LPPe-CommonlEsError

The OMA-LPPe-CommonIEsError carries common IEs for an Error message extension.

```
-- ASN1START

OMA-LPPe-CommonIEsError ::= SEQUENCE {
    ...
}

-- ASN1STOP
```

# 6.5 Positioning method IEs

Positioning method information elements are IEs included in the positioning method specific IEs in the corresponding messages.

# 6.5.1 AGNSS Positioning

# 6.5.1.1 AGNSS Assistance Data

# OMA-LPPe-AGNSS-ProvideAssistanceData

The *OMA-LPPe-AGNSS-ProvideAssistanceData* is used to provide assistance for UE-based and UE-assisted AGNSS-based methods.

# OMA-LPPe-AGNSS-CommonAssistData

The OMA-LPPe-AGNSS-CommonAssistData is used to provide GNSS-independent assistance for UE-based and UE-assisted AGNSS-based methods.

#### OMA-LPPe-AGNSS-GenericAssistData

The OMA-LPPe-AGNSS-GenericAssistanceData is used to provide GNSS-dependent assistance for UE-based and UE-assisted AGNSS-based methods.

```
-- ASN1START
OMA-LPPe-AGNSS-GenericAssistData ::= SEQUENCE (SIZE (1..16)) OF OMA-LPPe-AGNSS-GenericAssistDataElement
OMA-LPPe-AGNSS-GenericAssistDataElement ::= SEQUENCE {
                                  GNSS-TD.
   anss-ID
   wideAreaIonoSurfacePerSVlist
                                   OMA-LPPe-AGNSS-WideAreaIonoSurfacePerSVlist OPTIONAL,
                                  OMA-LPPe-AGNSS-MechanicsForAllSVs
                                                                               OPTIONAL.
   mechanicsForAllSVs
   dcbsForAllSVs
                                  OMA-LPPe-AGNSS-DCBsForAllSVs
                                                                               OPTIONAL,
   navModelDegradationModel
ccpAssistProvide
                                   OMA-LPPe-AGNSS-NavModelDegradationModelList OPTIONAL,
                                   OMA-LPPe-AGNSS-CCPassistGenericProvide OPTIONAL, --Cond CCP
                                   OMA-LPPe-AGNSS-NavModelList
   navModelList
                                                                          OPTIONAL,
  ASN1STOP
```

Conditional presence	Explanation
CCP	The field is mandatory present, when providing continuous carrier phase assistance and
	reference time is included in the IE AGNSS-CCPassistCommonProvide. Otherwise the field
	shall not be present.

# OMA-LPPe-AGNSS-GenericAssistData field descriptions gnss-ID This field specifies the GNSS ID of the satellite system for which data is being provided.

# 6.5.1.2 AGNSS Assistance Data Elements

# OMA-LPPe-AGNSS-lonosphericModel

The IE *OMA-LPPe-AGNSS-IonosphericModel* is used by the location server to provide local parameters to model the propagation delay of the GNSS signals through the ionosphere. Proper use of these fields allows a single-frequency GNSS receiver to remove parts of the ionospheric delay from the pseudorange measurements. The well-known Klobuchar ionospheric model is supported with the fields for the spatial and temporal validity. The parameters of the model can be localized where appropriate. The ionospheric storm indication reports the level of ionospheric activity in the region.

Periodic models, on the other hand, are based on the real-time GNSS observations and thus updated frequently to the target. The supported models include Wide Area Ionosphere Surface corrections that are provided to the target using the periodic AD procedure.

```
-- ASN1START
OMA-LPPe-AGNSS-IonosphericModel ::= CHOICE {
    staticModels
                   SEQUENCE {
                        localKlobucharModelList OMA-LPPe-AGNSS-LocalKlobucharModelList
                                                                                           OPTIONAL,
                        ionoStormIndication
                                              OMA-LPPe-AGNSS-IonoStormIndication
                                                                                           OPTIONAL,
                        . . .
    waIono
                   CHOICE {
                       controlParameters OMA-LPPe-AGNSS-WideAreaIonoSurfaceControlParametersProvide,
                        commonProvide
                                         OMA-LPPe-AGNSS-WideAreaIonoSurfaceCommon,
-- ASN1STOP
```

# OMA-LPPe-AGNSS-IonosphericModel field descriptions

#### localKlobucharModelList

This field carries parameters related to localized Klobuchar model.

#### ionoStormIndication

This field carries information on the ionosphere conditions in the area.

#### waIono

This field carries the periodic wide area ionosphere corrections. The field carries

controlParameters: Control parameters of the periodic wide area ionosphere correction surface. This is a response

to the IE OMA-LPPe-AGNSS-WideAreaIonoSurfaceControlParametersRequest or a server-

side update to the control parameters.

commonProvide: Common part of the WA Iono assistance data

# OMA-LPPe-AGNSS-LocalKlobucharModelList

The *OMA-LPPe-AGNSS-LocalKlobucharModelList* consists of multiple local Klobuchar models. The list can consist of up to 16 models. For instance, seven subsequent models, each with validity time of one hour, would result in totally seven hours of valid ionospheric model.

The local ionospheric model is given for the last known location of the target. It's possible that there are several valid models for the target location, or that the target location uncertainty area is so large that the area includes more than one model. In this case, the server can provide the target with multiple models, and the target makes the decision which model to use.

```
-- ASN1START
OMA-LPPe-AGNSS-LocalKlobucharModelList ::= SEQUENCE (SIZE(1..16)) OF
                                               OMA-LPPe-AGNSS-LocalKlobucharModelElement
OMA-LPPe-AGNSS-LocalKlobucharModelElement ::= SEQUENCE {
   validityArea OMA-LPPe-ValidityArea,
   klobucharModel SEQUENCE (SIZE(1..8)) OF OMA-LPPe-AGNSS-LocalKlobucharModel,
OMA-LPPe-AGNSS-LocalKlobucharModel ::= SEQUENCE {
   validityPeriod OMA-LPPe-ValidityPeriod,
   alfa0
                   INTEGER (-128..127),
   alfa1
                  INTEGER (-128..127),
   alfa2
                   INTEGER (-128..127),
   alfa3
                   INTEGER (-128..127),
   beta0
                  INTEGER (-128..127),
   beta1
                  INTEGER (-128..127),
                   INTEGER (-128..127),
   beta2
                   INTEGER (-128..127),
   beta3
-- ASN1STOP
```

# OMA-LPPe-AGNSS-LocalKlobucharModel field descriptions

# validityArea

This field specifies the validity area of the local Klobuchar model parameters. Representation of the validity area is described in Appendix C.1. The interpretation of the validity area is such that in case the target is within the validity area, the target may utilize the model.

## validityPeriod

This field specifies the start time and duration of the model validity period.

#### alpha0

This field specifies the  $\alpha_0$  parameter of the Klobuchar model.

Scale factor 2<sup>-30</sup> seconds.

#### alpha1

This field specifies the  $\alpha_1$  parameter of the Klobuchar model.

Scale factor 2<sup>-27</sup> seconds/semi-circle.

#### alpha2

This field specifies the  $\alpha_2$  parameter of the Klobuchar model.

Scale factor 2<sup>-24</sup> seconds/semi-circle<sup>2</sup>.

# alpha3

This field specifies the  $\alpha_3$  parameter of the Klobuchar model.

Scale factor 2<sup>-24</sup> seconds/semi-circle<sup>3</sup>.

#### beta0

This field specifies the  $\beta_0$  parameter of the Klobuchar model.

Scale factor 2<sup>11</sup> seconds.

#### heta 1

This field specifies the  $\beta_1$  parameter of the Klobuchar model.

Scale factor 2<sup>14</sup> seconds/semi-circle.

#### beta2

This field specifies the  $\beta_2$  parameter of the Klobuchar model.

Scale factor 2<sup>16</sup> seconds/semi-circle<sup>2</sup>.

#### beta3

This field specifies the  $\beta_3$  parameter of the Klobuchar model.

Scale factor 2<sup>16</sup> seconds/semi-circle<sup>3</sup>.

#### OMA-LPPe-AGNSS-IonoStormIndication

The IE *OMA-LPPe-AGNSS-IonoStormIndication* provides the capability to carry ionospheric activity warnings to the target. In the IE *OMA-LPPe-AGNSS-IonoStormIndication* the area is given as a grid, coded in the same way as the IE *OMA-LPPe-ValidityArea*, but instead of valid/non-valid –indications for the regions, the level of ionospheric activity in the region is indicated. The usage and the NOAA scale are explained in Appendix C.2. The ionospheric storm indication should be given for a sufficiently large area around the target.

In case the server provides several models, each for a different time period, the validity area stays the same.

# OMA-LPPe-AGNSS-IonoStormIndication field descriptions

#### area

This field specifies the area for which ionosphere storm indications are given. See Appendix C.1. and C.2 for further information.

#### stormlist

This field provides information on the ionospheric activity in the area defined by *area*.

#### validityPeriod

This field specifies the time interval over which the storm data is valid.

#### rle I ist Iono

This field specifies the ionospheric activity in the region.

#### ionoIndex

This field specifies the level of ionospheric activity as explained in Appendix C.2.

#### regionCount

This field indicates the number of subsequent regions with the same level of ionospheric activity. See Appendix C.2 for further information.

# – OMA-LPPe-AGNSS-WideArealonoSurfaceControlParametersProvide

The IE *OMA-LPPe-AGNSS-WideAreaIonoSurfaceControlParametersProvide* carries the control parameters of the periodic Wide Area ionosphere surface corrections.

Wide Area Ionosphere correction surface is another approach for providing ionosphere correction data to the target. Here real time ionosphere corrections are estimated by, say, a wide area reference station network. Ionosphere delay is calculated for each satellite by all the stations and a second-order interpolation model is estimated. The model is exploited by the target to estimate the ionosphere delay at the target position. The wide area corrections approach reduces the ionosphere residual to the decimetre-level.

The wide area ionosphere corrections are provided using the periodic AD framework. The framework handles the periodic AD session control by the inclusion of periodic AD session ID in each LPPe provide/request AD message that carries periodic AD. The WA Iono level control, on the other hand, provides the request mechanism as well the provision of the duration of the session, rate of the deliveries, the model reference position and the validity area.

The model is provided to the vicinity of the target so that the model reference position is as close to the last known location of the target as possible. The target location must at least lie within the validity area of the model. In case the target is moving out of the validity area, the target may update its location to the server, in which case the server may update the WA iono model control parameters to the target using the update procedure.

model.

Conditional presence	Explanation
FirstOrDurModify	This field is mandatory present, when providing a first message of a new WA Iono AD
	session or when providing the modification of the duration. Otherwise it is not present.
FirstOrRateModify	This field is mandatory present, when providing a first message of a new WA Iono AD
	session or when providing the modification of the rate. Otherwise it is not present.
FirstOrPosModify	This field is mandatory present, when providing a first message of a new WA Iono AD
	session or when providing the modification of the reference position. Otherwise it is not
	present.
FirstOrAreaModify	This field is mandatory present, when providing a first message of a new WA Iono AD
	session or when providing the modification of the validity area. Otherwise it is not present.

OMA-LPPe-AGNSS-WideAreaIonoSurfaceControlParametersProvide field desccription	
duration	
This field specifies the length of the continuous periodic assistance session.	
rate	
This field specifies the interval between the assistance data deliveries in seconds.	
referencePosition	
This field specifies the reference postion of ionospheric delay model according to WGS84 coordinates system	
validityArea	
This field specifies the validity area of the ionospheric interpolation model estimated by a wide area reference network.	
The interpretation of the validity area is such that in case the target is within the validity area, the target may utilize the	

# OMA-LPPe-AGNSS-WideArealonoSurfaceCommon

The IE *OMA-LPPe-AGNSS-WideAreaIonoSurfaceCommon* carries the common parameters of the periodic Wide Area ionosphere surface AD.

```
OMA-LPPe-AGNSS-WideAreaIonoSurfaceCommon field desccription

validityPeriod

This field defines the validity period of the widea area ionosphere correction.
```

# OMA-LPPe-AGNSS-WideArealonoSurfacePerSVlist

The *OMA-LPPe-AGNSS-WideAreaIonoSurfacePerSVlist* consist of second order correction surface coefficients for each visible SV. The use of the model is explained in Appendix C.3. For more information on the usage, refer to *OMA-LPPe-AGNSS-WideAreaIonoSurfaceControlParametersProvide*. Calculating the delay using the parameters and the formula presented in Appendix C.3, yields the slant delay directly, i.e. there is no need to apply further scaling factors.

Wide Area Ionosphere Correction Surface is provided for each visible SV in each GNSS constellation for which corrections are requested. Visible in this context means an SV that can be observed within the validity area of the correction surface.

This IE is always accompanied by the IE *OMA-LPPe-AGNSS-WideAreaIonoSurfaceCommon* in the common part of the AGNSS AD delivery.

```
-- ASN1START
OMA-LPPe-AGNSS-WideAreaIonoSurfacePerSVlist ::=
                           SEQUENCE (SIZE (1..64)) OF OMA-LPPe-AGNSS-WideAreaIonoSurfacePerSVelement
OMA-LPPe-AGNSS-WideAreaIonoSurfacePerSVelement ::= SEQUENCE {
   svID
           SV-ID.
           INTEGER (0..8191),
   a0
   e1
          INTEGER (-4096..4095),
           INTEGER (-4096..4095),
   n1
          INTEGER (-4096..4095) OPTIONAL, --Cond SecondOrder
   e2
   n2
         INTEGER (-4096..4095) OPTIONAL, --Cond SecondOrder
           INTEGER (-4096..4095) OPTIONAL, --Cond SecondOrder
   en
  ASN1STOP
```

Conditional presence	Explanation
SecondOrder	The field is mandatory present if the 2 <sup>nd</sup> -order model is being provided, otherwise it is not
	present.

OMA-LPPe-AGNSS-WideAreaIonoSurfacePerSVelement field desccription	
svID	
This field specifies the SV for which correction is applicable.	
a0	
This parameter specifies the ionospheric delay for the SVat the reference position.	
Scale factor 0.1 TECU.	
e1	
This parameter describes the ionosphere first order dependency eastward from the origin.	
Scale factor 0.001 TECU/km.	
n1	
This parameter describes the ionosphere first order dependency northward from the origin.	
Scale factor 0.001 TECU/km.	
e2	
This parameter describes the ionosphere second order dependency eastward from the origin.	
Scale factor $10^{-5}$ TECU/km <sup>2</sup> .	
n2	
This parameter describes the ionosphere second order dependency northward from the origin.	
Scale factor $10^{-5}$ TECU/km <sup>2</sup> .	
en	
This parameter describes the ionosphere second order dependency cross-term.	
Scale factor 10 <sup>-5</sup> TECU/km <sup>2</sup> .	
Scale factor 10 <sup>-3</sup> TECU/km <sup>2</sup> .	

# OMA-LPPe-AGNSS-TroposphereModel

The IE *OMA-LPPe-AGNSS-TroposphereModel* is used by the location server to provide local parameters to model the propagation delay of the GNSS signals through the troposphere. Proper use of these fields allows a GNSS receiver to remove parts of the tropospheric delay from the pseudorange measurements.

There are two different parameter set options: One that provides the zenith troposphere delay components determined in a given location and the needed parameters to adjust the delay to the target's altitude. The other parameter set provides the surface pressure and optionally temperature that allow the target to compute the tropospheric delay using one of the known atmosphere models, such as the Hopfield or Saastamoinen model. Both parameter sets include the mapping function parameters that are used to map the zenith delay into the slant delay according to the satellite elevation angle.

Up to 64 parameter sets can be provided. For instance, if the target indicates that it supports multiple grid points, data can be provided for four different grid points around the target, and for four different time periods for each of the locations. If only one grid point is provided, it shall be the grid point that is closest to the last known position of the target. For the case of multiple grid points, the server chooses the points in the order of growing distance from the last known position.

# OMA-LPPe-AGNSS-LocalTroposphereDelayList

The IE *OMA-LPPe-AGNSS-LocalTropospherDelayList* is used to remove the troposphere delay from the pseudorange measurements. The main component of the local troposphere delay is the hydrostatic zenith delay. Optionally, also wet zenith delay and parameters to adjust these delay components to the user level can be given to provide a higher accuracy. Also gradients to North- and East- directions can be provided to compensate for azimuthal asymmetry of the tropospheric delay. The use of the parameters and of the mapping function are explained in Appendix C.4.

```
-- ASN1START
OMA-LPPe-AGNSS-LocalTroposphereDelayList ::= SEQUENCE (SIZE(1..8)) OF
                                                         OMA-LPPe-AGNSS-LocalTroposphereDelayAreaElement
OMA-LPPe-AGNSS-LocalTroposphereDelayAreaElement ::= SEQUENCE {
   validitvArea
                               OMA-LPPe-ValidityArea,
   refAltitude
                                INTEGER (-1000..8192)
                                                         OPTIONAL,
   gradientReferencePosition Ellipsoid-Point
                                                         OPTIONAL.
   delayList
                                SEQUENCE (SIZE(1..8)) OF
                                        OMA-LPPe-AGNSS-LocalTroposphereDelayTimeElement,
OMA-LPPe-AGNSS-LocalTroposphereDelayTimeElement ::= SEQUENCE {
   validityPeriod
                                OMA-LPPe-ValidityPeriod,
   zh0
                                INTEGER (0..4095),
                                                        OPTIONAL,
   eh
                                INTEGER (0..4095)
                                INTEGER (0..4095)
INTEGER (0..4095)
    zw0
                                                        OPTIONAL,
   ₽W
                                                        OPTIONAL.
                                INTEGER (-8192..8191) OPTIONAL,
                                INTEGER (-8192..8191)
   gE
                                                        OPTIONAL,
   mappingFunctionParameters OMA-LPPe-AGNSS-MappingFunctionParameters,
  ASN1STOP
```

# OMA-LPPe-AGNSS-LocalTroposphereDelayList field descriptions

# validityArea

This field specifies the geographical validity area of the local troposphere model parameters.

#### refAltitude

This field specifies the reference altitude (from nominal sea level, EGM96) at which the delay measurements are made. The field is optional, and if it is not included, the reference altitude is the zero nominal sea level.

The scale factor is 1m.

#### gradientReferencePosition

This field specifies the origion for the spatial gradients gN and gE. If absent, the origin is taken as the middle point of the validity area.

# OMA-LPPe-AGNSS-LocalTroposphereDelayList field descriptions

# delayList

This field species the troposphere delays.

# validityPeriod

This field specifies the start time and duration of the local troposphere parameters validity period.

#### 7h0

Parameter Z<sub>h0</sub> is the hydrostatic zenith delay (meters), measured at the reference altitude level.

The scale factor is 2<sup>-10</sup> m.

#### eh

Parameter  $e_h$  is the exponential fit parameter (1/m) for scaling  $Z_{h0}$  to the target altitude.

The scale factor is  $2^{-20}$  (1/m).

#### zw0

Parameter Z<sub>w0</sub> is the wet zenith delay (meters), measured at the reference altitude level.

The scale factor is 2<sup>-10</sup> m.

#### en

Parameter  $e_w$  is the exponential fit parameter (1/m) for scaling  $Z_{w0}$  to the target altitude.

The scale factor is  $2^{-20}$  (1/m).

#### gN

 $G_N$  is the gradient parameter (m) in North direction of the azimuthally asymmetric part of the tropospheric slant delay. The scale factor is  $2^{-7}$  m.

#### gE

 $G_E$  is the gradient parameter (m) in East direction of the azimuthally asymmetric part of the tropospheric slant delay. The scale factor is  $2^{-7}$  m.

# mapping Function Parameters

Coefficients of the mapping functions.

# OMA-LPPe-AGNSS-LocalSurfaceParametersList

The IE *OMA-LPPe-AGNSS-LocalSurfaceParametersList* is used for providing the target with the surface atmospheric pressure and optionally temperature at a location close to the target. These parameters are the input to a chosen troposphere delay model, such as the Hopfield or Saastamoinen model, to calculate the zenith tropospheric delay. The mapping function parameters are used as described in Appendix C.4.

```
-- ASN1START
OMA-LPPe-AGNSS-LocalSurfaceParametersList ::= SEQUENCE (SIZE(1..8)) OF
                                                          OMA-LPPe-AGNSS-LocalSurfaceParametersAreaElement
OMA-LPPe-AGNSS-LocalSurfaceParametersAreaElement ::= SEQUENCE {
    validityArea
                                OMA-LPPe-ValidityArea,
    refAltitude
                                INTEGER (-1000..8192)
                                                          OPTIONAL,
    gradientReferencePosition Ellipsoid-Point
                                                         OPTIONAL,
    parameterList SEQUENCE (SIZE(1..8)) OF
                                         OMA-LPPe-AGNSS-LocalSurfaceParametersTimeElement,
OMA-LPPe-AGNSS-LocalSurfaceParametersTimeElement ::= SEQUENCE {
    validityPeriod
                                OMA-LPPe-ValidityPeriod,
    pressure
                                 INTEGER (-1024..1023),
                                 INTEGER (-128..127),
    pressureRate
   qN-pressure
                                 INTEGER (-128..127)
                                                          OPTIONAL,
                                 INTEGER (-128..127)
    gE-pressure
                                                          OPTIONAL,
                               INTEGER (-64..63)
INTEGER (-16..16)
    temperature
                                                          OPTIONAL,
   temperatureRate INTEGER (-16..16)
gN-temperature INTEGER (-8..7)
gE-temperature INTEGER (-8..7)
                                                         OPTIONAL,
                                                         OPTIONAL,
    gE-temperature
                                 INTEGER (-8..7)
                                                          OPTIONAL,
    \verb|mappingFunctionParameters| & OMA-LPPe-AGNSS-MappingFunctionParameters|,
-- ASN1STOP
```

#### OMA-LPPe-AGNSS-LocalSurfaceParametersList field descriptions

# validityArea

This field specifies the geographical validity area of the local troposphere model parameters.

#### refAltitude

This field specifies the reference altitude (from nominal sea level, EGM96) at which the surface measurements are made. The field is optional, and if it is not included, the reference altitude is the zero nominal sea level EGM96.

The scale factor is 1m.

# gradientReferencePosition

This field specifies the origion for the spatial gradients gN and gE. If absent, the origin is taken as the middle point of the validity area.

#### parameterList

This field species the surface parameters.

#### validityPeriod

This field specifies the start time and duration of the surface parameter validity period.

#### pressure

Local atmospheric pressure measurement (hPa) at the altitude given by refAltitude.

The scale factor is 0.1 hPa. The value is added to the nominal pressure of 1013hPa.

#### pressureRate

Rate of change of pressure. When calculating the pressure, the origin of time is the begin time of the validity period. The scale factor is 10 Pa/hour,

# gN-pressure

This field specifies the northward gradient of the atmospheric pressure. If this field is present, but gE is not given, the Eastward gradient is zero.

Scale factor 10 Pa/km.

#### gE-pressure

This field specifies the eastward gradient of the atmospheric pressure. If this field is present, but gN is not given, the Nothward gradient is zero.

Scale factor 10 Pa/km.

#### temperature

Local temperature measurement at the reference altitude *refAltitude*.

The scale factor 1K. The value is added to 273K.

#### temperatureRate

Local temperature change rate.

The scale factor 1K/hour.

#### gN-temperature

This field specifies the northward gradient of the temperature. If this field is present, but gE is not given, the Eastward gradient is zero.

Scale factor 1 K/km.

#### gE-temperature

This field specifies the eastward gradient of the temperature. If this field is present, but gN is not given, the Nothward gradient is zero.

Scale factor 1 K/km.

#### mappingFunctionParameters

Coefficients of the mapping functions.

# OMA-LPPe-AGNSS-MappingFunctionParameters

The IE *OMA-LPPe-AGNSS-MappingFunctionParameters* is used for scaling the tropospheric zenith delay to the slant delay given by the satellite elevation angle. The mapping function parameters are used as described in Appendix C.4.2.

```
aw INTEGER (0..16383) OPTIONAL,
bw INTEGER (0..16383) OPTIONAL,
cw INTEGER (0..16383) OPTIONAL,
...
}
-- ASN1STOP
```

```
ah
ah is the a-coefficient of the hydrostatic mapping function.
Scale factor 2<sup>-14</sup>.

bh
bh is the b-coefficient of the hydrostatic mapping function.
Scale factor 2<sup>-14</sup>.

ch
ch
ch is the c-coefficient of the hydrostatic mapping function.
Scale factor 2<sup>-14</sup>.

aw
aw is the a-coefficient of the wet mapping function.
Scale factor 2<sup>-14</sup>.

bw
bw is the b-coefficient of the wet mapping function.
Scale factor 2<sup>-14</sup>.

cw
cw is the c-coefficient of the wet mapping function.
Scale factor 2<sup>-14</sup>.

cw
cw is the c-coefficient of the wet mapping function.
Scale factor 2<sup>-14</sup>.
```

# OMA-LPPe-AGNSS-AltitudeAssistanceList

The IE *OMA-LPPe-AGNSS-AltitudeAssistanceList* is used for providing the target device with the surface atmospheric pressure and reference altitude measured in a location close to the target. A target device equipped with a barometer can use these values to deduce its own altitude. When multiple Area Elements are provided, they shall all have different validity areas (overlap of validity areas is allowed, though) or shall carry pressure assistance for different validity periods.

```
{\tt OMA-LPPe-AGNSS-AltitudeAssistanceList} \ ::= \ {\tt SEQUENCE} \ ({\tt SIZE}(1..8)) \ {\tt OF}
                                                       OMA-LPPe-AGNSS-AltitudeAssistanceAreaElement
OMA-LPPe-AGNSS-AltitudeAssistanceAreaElement ::= SEQUENCE {
   validityArea
                    OMA-LPPe-ValidityArea,
   gradientReferencePosition EllipsoidPointWithAltitudeAndUncertaintyEllipsoid
                                                                                   OPTIONAL,
   refAltitude
                      INTEGER (-1000..8192)
                                                                                   OPTIONAL,
                              SEQUENCE (SIZE(1..16)) OF OMA-LPPe-AGNSS-PressureAssistanceElement,
   pressureAssistanceList
OMA-LPPe-AGNSS-PressureAssistanceElement ::= SEQUENCE{
   validityPeriod
                              OMA-LPPe-ValidityPeriod,
   pressure
                               INTEGER (-1024..1023),
                               INTEGER (-128..127)
   pressureRate
                                                       OPTIONAL,
                               INTEGER (-128..127)
   gΝ
                                                       OPTIONAL.
   gЕ
                               INTEGER (-128..127)
                                                      OPTIONAL,
-- ASN1STOP
```

# OMA-LPPe-AGNSS-AltitudeAssistanceList field descriptions

# validityArea

This field specifies the geographical validity area of the altitude assistance.

# gradientReferencePosition

This field specifies the origin for the spatial gradients gN and gE. If absent, the origin is taken as the middle point of the validity area.

#### refAltitude

This field specifies the reference altitude (from nominal sea level, [EGM96]) at which the surface measurements are made. The field is optional, and if it is left out, the reference altitude is the zero nominal sea level.

The scale factor is 1m.

#### pressureAssistanceList

This field specifies the set of pressure assistance elements for different periods of time.

#### validityPeriod

This field specifies the start time and duration of the altitude assistance validity period.

#### pressure

Local atmospheric pressure measurement (hPa) at the altitude given by *refAltitude*.

The scale factor is 10 Pa. The value is added to the nominal pressure of 1013hPa.

#### pressureRate

Rate of change of pressure. When calculating the pressure, the origin of time is the begin time of the validity period. The scale factor is 10 Pa/hour,

#### $\varrho N$

This field specifies the northward gradient of the atmospheric pressure.

Scale factor 10 Pa/km.

#### gЕ

This field specifies the eastward gradient of the atmospheric pressure.

Scale factor 10 Pa/km.

#### OMA-LPPe-AGNSS-SolarRadiation

The IE OMA-LPPe-AGNSS-SolarRadiation is used to provide information on the solar radiation intensity.

# OMA-LPPe-AGNSS-SolarRadiation field descriptions

#### solar Radiation

This field specifies the solar radiation at one AU from the Sun. Scale factor 1 Wm<sup>-2</sup>.

#### OMA-LPPe-AGNSS-MechanicsForAllSVs

The *OMA-LPPe-AGNSS-MechanicsForAllSVs* information element lists the satellite antenna phase center offsets for each of the SVs in the GNSS defined by *GNSS-ID*. Information on the use of phase center offsets can be found in Appendix C.5. The SV mass and effective combined reflectivity-area may be used for the orbit prediction purposes. Further information can be found in Appendix C.7.

```
-- ASN1START
OMA-LPPe-AGNSS-MechanicsForAllsVs::= SEQUENCE (SIZE(1..64)) OF OMA-LPPe-AGNSS-MechanicsElement
OMA-LPPe-AGNSS-MechanicsElement ::= SEQUENCE {
                               SV-TD
   svid
   mass
                               INTEGER(1..4095)
                                                           OPTIONAL,
   effectiveReflectivityArea INTEGER(1..511)
                                                           OPTIONAL,
                                OMA-LPPe-AGNSS-PCOelement
                                                          OPTIONAL.
   svInfo
                               SEQUENCE {
                                    svType
                                              OMA-LPPe-AGNSS-SVtype,
                                    svNumber
                                              INTEGER(0..1000),
                                    } OPTIONAL,
}
OMA-LPPe-AGNSS-PCOelement ::= SEQUENCE{
                               INTEGER(-30000..30000),
   xOffsetSBF
   yOffsetSBF
                               INTEGER(-30000..30000),
   zOffsetSBF
                               INTEGER(-30000..30000),
OMA-LPPe-AGNSS-SVtype ::= ENUMERATED {
                                    gpsIIR, gpsIIRM, gpsIIF, gpsIII,
                                    glonassM, glonassK1, glonassK2, glonassKM,
                                    unknown,
-- ASN1STOP
```

#### OMA-LPPe-AGNSS-MechanicsForAllSVs field descriptions

#### svid

This field indicates the satellite id for which the information provided applies.

#### mass

This field specifies the SV mass. Scale factor 1 kg. See Appendix C.7 for further information.

# effective Reflectivity Area

This field specifies the effective combined SV solar panel reflectivity and area. Scale factor 0.1 m<sup>2</sup>. See Appendix C.7 for further information.

# pco

This field specifies the SV phase center offset. See Appendix C.5 for further information.

#### svInfo

This field carries information on the satellite.

# *svType*

This field carries information on the satellite type.

#### svNumber

This field carries information on the SV number. The change in the number is interpreted as the change of satellite. For GPS SVs the number is the SVN (SV Number). For GLONASS SVs the number is the GLONASS Number.

#### xOffsetSBF

This field specifies the x-coordinate offset from the SV center of mass to the SV antenna phace center in satellite body fixed coordinate frame. The coordinate frame is described in Appendix C.5.

The scale factor is 0.0001 m.

#### vOffsetSBF

This field specifies the y-coordinate offset from the SV center of mass to the SV antenna phace center in satellite body fixed coordinate frame. The coordinate frame is described in Appendix C.5.

The scale factor is 0.0001 m.

#### zOffsetSBF

This field specifies the z-coordinate offset from the SV center of mass to the SV antenna phace center in satellite body fixed coordinate frame. The coordinate frame is described in Appendix C.5.

The scale factor is 0.0001 m.

# OMA-LPPe-AGNSS-DCBsForAllSVs

The *OMA-LPPe-AGNSS-DCBsForAllSVs* lists the differential code biases for each of the SVs in the GNSS. For each satellite, one of the signals is chosen as a reference, and the differential code biases are given with respect to this reference.

```
-- ASN1START
OMA-LPPe-AGNSS-DCBsForAllSVs ::= SEQUENCE (SIZE(1..64)) OF OMA-LPPe-AGNSS-DCBlistElement
OMA-LPPe-AGNSS-DCBlistElement ::= SEQUENCE {
   svid
                   SV-ID,
   reference
                    SEQUENCE {
                        signal GNSS-SignalID,
                                ENUMERATED { pilot, data, notapplicable, ... },
   dcbList.
                    OMA-LPPe-AGNSS-DCBlist,
OMA-LPPe-AGNSS-DCBlist ::= SEQUENCE (SIZE(1..16)) OF OMA-LPPe-AGNSS-DCBelement
OMA-LPPe-AGNSS-DCBelement ::= SEQUENCE {
                           GNSS-SignalID,
   signal
   pd
                            ENUMERATED{ pilot, data, notapplicable, ... },
   dcb
                            INTEGER (-4096..4095),
  ASN1STOP
```

#### OMA-LPPe-AGNSS-DCBsForAllSVs field descriptions

# svid

This field indicates the satellite id for which the information provided applies.

#### reference

The signal with respect to which the differential code biases of the other signals are given.

# dcbList

The list of differential code biases of the signals with respect to the reference signal.

#### signal

This field indicates the signal id. The interpretation of the signal id depends on the GNSS as explained in 3GPP TS 36.355.

# pd

This field indicates whether the signal is pilot signal, data signal or if this indication is not applicable in this case.

#### dcb

This field specifies the differential code bias of the signal with respect to the reference signal.

The scale factor is  $2^{-35}$  seconds.

# OMA-LPPe-AGNSS-NavModelDegradationModelList

The *OMA-LPPe-AGNSS-NavModelDegradationModelList* information element contains a list of elements that each have two degradation models: clock model degradation model and orbit model degradation model. Each of the elements is related to a specific SV. Navigation model degradation model is requested and provided only if the LPP message *GNSS-NavigationModel* is also requested. The degradation models are provided to the same set of satellites for which navigation models are provided in the LPP proper in the IE *GNSS-NavigationModel*. These degradation models are applicable to the navigation models delivered in the LPP simultaneously with the degradation models. The degradation models characterize the 1-sigma error.

```
-- ASNISTART

OMA-LPPe-AGNSS-NavModelDegradationModelList ::= SEQUENCE (SIZE(1..64)) OF

OMA-LPPe-AGNSS-NavModelDegradationModelElement
```

```
{\tt OMA-LPPe-AGNSS-NavModelDegradationModelElement} \ ::= \ {\tt SEQUENCE} \ \{
    clockDegradationModel
                                     OMA-LPPe-AGNSS-ClockModelDegradationModel,
    orbitDegradationModel
                                     OMA-LPPe-AGNSS-OrbitModelDegradationModel,
OMA-LPPe-AGNSS-ClockModelDegradationModel ::= SEQUENCE {
                                     INTEGER(0..31),
                                     INTEGER(0..7)
                                                                   OPTIONAL,
   clockRMS1
OMA-LPPe-AGNSS-OrbitModelDegradationModel ::= SEQUENCE {
                                     INTEGER(0..31),
   orbitRMS0
    orbitRMS1
                                     INTEGER(0..7)
                                                                   OPTIONAL,
-- ASN1STOP
```

#### OMA-LPPe-AGNSS-NavModelDegradationModelList field descriptions

# svid

Specifies the SV for which degradation models are provided.

# *clockDegradationModel*

This field provides the degradation model for the clock model.

#### orbitDegradationModel

This field provides the degradation model for the orbit model.

#### clockRMS0

This field specifies the constant term of the clock model degradation model by

$$cRMS_0 = ((1+0.1)^{clockRMS\theta} - 1)$$
 meters,

where *clockRMS0* = 31 denotes 'Use At Own Risk'. The range is [0, 16.45) meters. Exemplary values:

clockRMS0	cRMS <sub>0</sub>
	(meters)
0	0
1	0.10
2	0.21
•••	
5	0.61
•••	
10	1.59
•••	
20	5.73
•••	
30	16.45
31	N/A

The clock model polynomial is described in Appendix C.6.1.

The clock model degradation polynomial is used as described in Appendix C.6.1.

#### clockRMS1

This field specifies the first order term of the clock model degradation model, cRMS<sub>1</sub>.

Scale factor 2<sup>-14</sup> m/s. Range [0, 4.3e-4) m/s.

The clock model degradation polynomial is used as described in Appendix C.6.1.

#### orbitRMS0

This field specifies the constant term of the orbit model degradation model by

oRMS<sub>0</sub>=
$$((1+0.1)^{orbitRMS\theta}$$
-1) meters,

where *orbitRMS0* = 31 denotes 'Use At Own Risk'. The range is [0, 16.45) meters.

The orbit model degradation polynomial is used as described in Appendix C.6.2.

#### orbitRMS1

This field specifies the first order term of the orbit model degradation model, oRMS<sub>1</sub>.

Scale factor  $2^{-14}$  m/s. Range [0, 4.3e-4) m/s.

The orbit model degradation polynomial is used as described in Appendix C.6.2.

# OMA-LPPe-AGNSS-CCPassistCommonProvide

The *OMA-LPPe-AGNSS-CCPassistCommonProvide* is used to provide information that is common to the CCP assistance data for all the GNSSs. This includes alternatively the CCP AD reference time (provided always together with CCP Generic AD) or CCP Control Parameters.

The CCP support area may be provided to the target based on the request or based on the server decision unsolicitedly, in case the CCP is not supported in the target area. Similarly to the neighbour list, it may be provided upon request or unsolicitedly. Before requesting the neighbour list the target should update its location to the server using unsolicited LPP Provide Location Information -procedure.

The CCP Reference Station list carries information on all the reference stations for which CCP assistance is provided. The server shall provide an updated reference station list, whenever there is a change to the set of reference stations for which AD is being provided for.

```
-- ASN1START
OMA-LPPe-AGNSS-CCPassistCommonProvide ::= CHOICE {
    OMA-LPPe-AGNSS-CCPprovideControlParameters,
    ccpProvideControlParameters
    . . .
OMA-LPPe-AGNSS-CCPprovideCommonParameters ::= SEQUENCE {
    ccpReferenceTime
                                    GNSS-SystemTime,
OMA-LPPe-AGNSS-CCPprovideControlParameters ::= SEQUENCE {
   ccpSupportArea OMA-LPPe-AGNSS-CCPsupportArea OPTIONAL, ccpNeighborList OMA-LPPe-AGNSS-CCPreferenceStationList OPTIONAL,
                                                           OPTIONAL, --Cond FirstOrDurModify
   duration
                           OMA-LPPe-Duration
    rate INTEGER(1..64) OPTIONAL, --Cond FirstOrRateModify ccpReferenceStationList OMA-LPPe-AGNSS-CCPreferenceStationList OPTIONAL, --Cond FirstOrRefModify
 - ASN1STOP
```

Conditional presence	Explanation
FirstOrDurModify	This field is mandatory present, when initiating a new CCP AD session or when modifying
	the duration. Otherwise it is not present.
FirstOrRateModify	This field is mandatory present, when initiating a new CCP AD session or when modifying
	the rate. Otherwise it is not present.
FirstOrRefModify	This field is mandatory present, when initiating a new CCP AD session or when modifying
	the list of the active reference stations (new reference stations or after stopping CCP AD for a
	set of reference stations). This field is included always, when there are changes to the active
	set of reference stations for which CCP AD is provided. Otherwise it is not present.

#### OMA-LPPe-AGNSS-CCPassistCommonProvide field descriptions

#### ccpProvideCommonParameters

This field defines the CCP-specific common parameters.

# ccpProvideControlParameters

This field defines the CCP-specific control parameters.

#### ccpReferenceTime

This field defines the reference time for the CCP assistance data delivery. This field shall be accompanied by ccpAssistProvide in the generic part of the AGNSS AD for at least one GNSS.

#### ccpSupportArea

This field provides information on the area, in which CCP is supported.

# ccpNeighborList

This field provides information on the possible neighbour reference stations.

#### duration

This field specifies the length of the continuous periodic assistance session.

#### rate

This field specifies the interval between the assistance data deliveries in seconds.

#### ccpReferenceStationList

This field provides the locations of the reference stations for which CCP assistance is being provided. The set of reference stations shall be static during the CCP AD session unless the target explicitly requests for new reference stations or requests removing stations from the active set. The reference stations shall be static.

# OMA-LPPe-AGNSS-CCPsupportArea

The *OMA-LPPe-AGNSS-CCP supportArea* is used to provide information on the area to which CCP assistance can be provided and for which GNSS signals in the area the assistance can be provided.

#### OMA-LPPe-AGNSS-CCPsupportArea field descriptions

#### areaDescription

This field provides the description of the area.

# signalSupport

This field provides the GNSS signal support information.

#### gnss

This field specifies the GNSS.

#### signals

This field specifies the GNSS signal types for which CCP assistance can be provided in the area. This is represented by a bit string in *GNSS-SignalIDs*, with a one-value at the bit position means CCP assistance for the particular GNSS signal type is supported; a zero-value means not supported.

# OMA-LPPe-AGNSS-CCPreferenceStationList

The *OMA-LPPe-AGNSS-CCPreferenceStationList* is used to provide the locations and ID numbers of the reference stations for which CCP assistance is provided or information on the nearby reference stations for the purposes of reference station change.

In order to receive a valid neighbour list the target should update its location to the server in case the target moves. The server shall generate the neighbour list based on the last known location of the target.

Note that the empty neighbour list does not imply the server being unable to change the reference station (there might not be neighbour list in case the server generates reference stations dynamically). Neither does the non-empty neighbour list imply the server being able to provide CCP AD for multiple reference station to the target simultaneously (required for the reference station change).

Conditional presence	Explanation
IfPhysical	The field is mandatory present, if the reference station is a physical one. It is not present, if the
	reference station is a virtual one.

# OMA-LPPe-AGNSS-CCPreferenceStationList field descriptions

#### referenceStationID

This field defines the ID of the reference station.

# reference Station Location

This field defines the location of the reference station, of which ID is referenceStationID.

#### antennaDescription

This field specifies the antenna type used at the reference station.

#### OMA-LPPe-AGNSS-CCPassistGenericProvide

The IE *OMA-LPPe-AGNSS-CPPassistGenericProvide* is used by the location server to provide continuous carrier phase reference measurement assistance to the target device for a specific GNSS. Reference assistance can be provided for multiple reference stations (for the purposes of multi-baseline solution or reference station change, see Appendix D.1.5) and for up to 8 signals per GNSS and for up to 64 SVs in each constellation. CCP Assistance is provided only for the visible satellites. The IE supports a straightforward mapping from RTCM 10403.1.

```
-- ASN1START
OMA-LPPe-AGNSS-CCPassistGenericProvide ::= SEQUENCE (SIZE(1..maxReferenceStations)) OF
                                                             OMA-LPPe-AGNSS-CCPassistGenericProvideElement
OMA-LPPe-AGNSS-CCPassistGenericProvideElement::= SEQUENCE
    referenceStationID OMA-LPPe-AGNSS-CCPreferenceStationID,
    ccpPerSignalList SEQUENCE (SIZE(1..8)) OF OMA-LPPe-AGNSS-CCPperSignalElement,
OMA-LPPe-AGNSS-CCPperSignalElement ::= SEQUENCE {
   signal-ID GNSS-SignalID, ccpPerSVlist SEQUENCE (SIZE(1..64)) OF OMA-LPPe-AGNSS-CCPperSVelement,
OMA-LPPe-AGNSS-CCPperSVelement::= SEQUENCE {
    svID
                       SV-ID,
    OPTIONAL, --Cond IfAvailable
   codePhase INTEGER(0.. 14989622),
codePhaseError OMA-LPPe-AGNSS-CodePhaseError
phaseRangeDelta INTEGER(-524288.. 524287),
phaseRangeRMSerror INTEGER(0..127)
                                                            OPTIONAL, --Cond IfAvailable
                                                             OPTIONAL, --Cond IfAvailable
    lockIndicator BOOLEAN,
OMA-LPPe-AGNSS-CodePhaseError ::= CHOICE {
    codePhaseRMSError INTEGER(0..63),
                          INTEGER(0..255),
-- ASN1STOP
```

Conditional presence	Explanation
<i>IfAvailable</i>	The server shall make the best effort to include the information.

#### OMA-LPPe-AGNSS-CCPassistGenericProvide field descriptions

#### referenceStationID

This field defines the ID of the reference station to which the CCP assistance is provided. The ID shall match with one of the reference station IDs provided in ccpReferenceStationList in OMA-LPPe-AGNSS-CCPassistCommonProvide.

#### svID

This field identifies the SV for which CCP assistance is being provided.

# OMA-LPPe-AGNSS-CCPassistGenericProvide field descriptions

# integerCodePhase

This field indicates the integer milli-second part of the code phase.

#### codePhase

This field contains the sub-millisecond part of the code phase observation for the particular satellite signal at the reference time (in *AGNSS-CCPassistCommonProvide*).

Scale factor 0.02 meters. Range [0, 299792.44] meters,

The target shall reconstruct the full pseudorange by Pseudorange = (Integer Code Phase) + (Code Phase) after the appropriate scaling. If (Integer Code Phase) is not available, the target shall reconstruct the integer code phase using the knowledge on the reference station location.

#### phaseRangeDelta

This field defines the (Phase Range – Pseudorange).

Scale factor 0.5 mm. Range [-262.144, 262.1435] meters.

#### phaseRangeRMSerror

This field contains the RMS error of the continuous carrier phase.

Scale factor 2<sup>-10</sup> meters, in the range [0, 0.12403) meters.

#### lockIndicator

This field is set to true if the carrier phase tracking has been continuous between the previous and the current assistance data delivery. If false, a cycle slip has occurred.

#### codePhaseRMSError

This field contains the pseudorange RMS error value. This parameter is specified according to a floating-point representation defined in the corresponding table in 3GPP TS 36.355 in section "GNSS-MeasurementList".

#### cnr

Carrier-to-noise ratio. Scale factor 0.25 dB-Hz. Range [0, 63.75] dB-Hz.

# OMA-LPPe-AGNSS-NavModelList

The IE OMA-LPPe-AGNSS-NavModelList provides navigation models for SVs.

Conditional presence	Explanation
ModelId-1	This field shall be included, if the target requests Navigation Model with ID=1 and the server
	can provide that. Otherwise it is not present.

# OMA-LPPe-AGNSS-NavModel-CoordinateBased

The *OMA-LPPe-AGNSS-NavModel-CoordinateBased* is used to provide the SV position, velocity and clock information at discrete points in time. The format supports a straightforward mapping from [RFC3986]. Up to 97 discrete PVT records may be provided – given 15-minute spacing between the records, 97 records are sufficient for providing information for 24 hours. The server shall provide velocity and clock rate records to the target, if the server has the records available. However, the availability cannot be guaranteed and, thus, the target must also be capable of autonomously deriving the velocity and clock rate information from the position and clock records.

```
} OPTIONAL, --Cond FixedInterval
                      SEQUENCE {
    bases
                           baseForPosVel
                                             INTEGER(-100000000..100000000)
                                                                                      OPTIONAL,
                           baseForCcRate OMA-LPPe-AGNSS-NavModel-BigNumber
                                                                                      OPTIONAL,
                               OPTIONAL, --Cond DefaultsNotApplicable
                      ENUMERATED { centerOfMass, antennaPhaseCenter, ... },
    referencedTo
                      SEQUENCE (SIZE (1..97)) OF OMA-LPPe-AGNSS-NavModel-CoordinateBasedElement,
    pointList
OMA-LPPe-AGNSS-NavModel-CoordinateBasedElement::= SEQUENCE {
    time-of-record GNSS-SystemTime OPTIONAL, --Cond NoFixedInterval
                      SEQUENCE (SIZE (1..64)) OF OMA-LPPe-AGNSS-NavModel-PVTelement,
    svIdList
OMA-LPPe-AGNSS-NavModel-PVTelement ::= SEQUENCE {
                    SV-ID,
    svClockOffset
                          OMA-LPPe-AGNSS-NavModel-BigNumber,
    ecefPositionX OMA-LPPe-AGNSS-NavModel-BigNumber, ecefPositionY OMA-LPPe-AGNSS-NavModel-BigNumber, ecefPositionZ OMA-LPPe-AGNSS-NavModel-BigNumber, clockPosSTD OMA-LPPe-AGNSS-NavModel-STDmatrix,
                          SEQUENCE {
    rateRecord
                                    SvClockRate OMA-LPPe-AGNSS-NavModel-BigNumber, ecefVelocityX OMA-LPPe-AGNSS-NavModel-BigNumber, ecefVelocityY OMA-LPPe-AGNSS-NavModel-BigNumber, ecefVelocityZ OMA-LPPe-AGNSS-NavModel-BigNumber,
                                    } OPTIONAL, --Cond RateAvailable
OMA-LPPe-AGNSS-NavModel-BigNumber::= SEQUENCE {
          INTEGER(-1000000000..1000000000),
    msh
    lsb
             INTEGER(1..100)
                                                      OPTIONAL,
OMA-LPPe-AGNSS-NavModel-STDmatrix ::= SEQUENCE {
           INTEGER(0..1000),
    e11
    e22
            INTEGER(0..1000),
    e33
             INTEGER(0..1000),
             INTEGER(0..1000000),
    e44
    e12
           INTEGER(0..10000000)
                                        OPTIONAL, --Cond CrossTermAvailable
            INTEGER(0..1000000)
                                        OPTIONAL, --Cond CrossTermAvailable
    e13
             INTEGER(0..10000000)
                                         OPTIONAL, --Cond CrossTermAvailable
    e14
                                        OPTIONAL, --Cond CrossTermAvailable
    e23
            INTEGER(0..1000000)
                                         OPTIONAL, --Cond CrossTermAvailable
    e24
            INTEGER(0..10000000)
                                        OPTIONAL, --Cond CrossTermAvailable
    e34
             INTEGER(0..10000000)
-- ASN1STOP
```

Conditional presence	Explanation
FixedInterval	This field shall be included, when the records are distributed evenly in time. Otherwise it is
	not present.
NoFixedInterval	This field shall be included, when the records are not distributed evenly in time. Otherwise it
	is not present.
DefaultsNotApplicable	This field shall be included, in case the default scaling factors need to be overridden.
	Otherwise it is not present.
RateAvailable	This field shall be included, in case the server can provide velocity and clock rate records to
	the target. Otherwise it is not present.
CrossTermAvailable	This field shall be included, in case the server can provide the non-diagonal components.
	Otherwise it is not present.

# OMA-LPPe-AGNSS-NavigationModelCoordinateBased field descriptions

# beginTime

In case the position-velocity records have constant intervals, this field is used to provide the time of the first record.

In case the position-velocity records have constant intervals, this field is used to provide the interval between the records. Scale factor 1 minute.

In case the records are given at fixed temporal intervals, the time of the record can be deduced by

time-of-record = begin time + (index of the record in the point list sequence) \* interval,

where it has been assumed that the indexing begins from zero.

#### baseForPosVel

The default scaling factors for position and velocity are  $10^{-6}$  km (mm) and  $10^{-6}$  dm/s, respectively. This field can be used to override the default scaling factors. In case the field is included, scaling the value with 10<sup>-7</sup> results in the scaling factor for position records in millimetres. Likewise scaling the value with  $10^{-7}$  results in the scaling factor for velocity records in the units of  $10^{-6}$  dm/s.

For instance, if the value in the baseForPosVel field is 1250000, scaling the value with 10<sup>-7</sup> results in 1.25. Thus the scaling factor for position records will be 1.25 mm and  $1.25 * 10^{-6}$  dm/s for the velocity records, respectively.

#### baseForCcRate

The default scaling factors for clock and clock rate are  $10^{-6}$  µs (ps) and  $10^{-10}$  µs/s ( $10^{-4}$  ps/s), respectively. This field can be used to override the default scaling factors. In case the field is included, the new scaling factors for clock and clock rate are given by

clock: (value\_MSB \*
$$10^{-7}$$
 + value\_LSB \* $10^{-9}$ )  $10^{-6}$  µs (ps) clock rate: (value\_MSB \* $10^{-7}$  + value\_LSB \* $10^{-9}$ )  $10^{-10}$  µs/s ( $10^{-4}$  ps/s)

clock rate:

For instance, if the value in the baseForCcRate field is 1250000 (only MSB part used), scaling the value with 10<sup>-7</sup> results in 1.25. Thus the scaling factor for the clock record will be 1.25 ps and  $1.25 * 10^{-4}$  ps/s for the clock rate record,

#### referencedTo

Indicated, if the navigation model is referenced to the SV center-of-mass or the antenna phase center.

#### time-of-record

In case the records do not have constant intervals, this field is used to indicate the epoch time.

Identifies the satellite for which data is being provided.

#### svClockOffset

This field specifies the SV clock offset. The default scaling factor for the MSB part is  $10^{-4}$  µs and for the LSB part  $10^{-6}$  µs. The total clock offset is given by

value MSB \* 
$$10^{-4}$$
 µs + value LSB \*  $10^{-6}$  µs.

The scaling factors are affected by baseForCcRate.

# ecefPositionX, ecefPositionY, ecefPositionZ

This field specifies the satellite position in the WGS84 ECEF system. The default scaling factor for the MSB part is 10<sup>-4</sup> km and for the LSB part  $10^{-6}$  km. The position is given by

value MSB \* 
$$10^{-4}$$
 km + value LSB \*  $10^{-6}$  km.

The scaling factors are affected by baseForPosVel.

#### clockPosSTD

This field specifies the Clock-Position STD Matrix in the following manner:

Scaling factor for positioning components is mm and for clock component ps. The scaling factor for the cross-components is mm\*ps, respectively. Scaling factors are not affected by baseForPosVel and baseForCcRate.

#### svClockRate

This field specifies the rate of the SV clock offset. The default scaling factor for the MSB part is 10<sup>-8</sup> µs/s and for the LSB part 10<sup>-10</sup> µs/s. The total clock offset is given by

# OMA-LPPe-AGNSS-NavigationModelCoordinateBased field descriptions

value\_MSB \*  $10^{-8} \mu s/s + value_LSB * <math>10^{-10} \mu s/s$ .

The scaling factors are affected by *baseForCcRate*.

# ecefVelocityX, ecefVelocityY, ecefVelocityZ

This field specifies the satellite position in the WGS84 ECEF system. The default scaling factor for the MSB part is 10<sup>-4</sup> dm/s and for the LSB part 10<sup>-6</sup> dm/s. The velocity is given by

value\_MSB \*  $10^{-4}$  dm/s + value\_LSB \*  $10^{-6}$  dm/s.

The scaling factors are affected by baseForPosVel.

#### clockRateVelSTD

This field specifies the Clock Rate - Velocity STD Matrix in the following manner:

$$\begin{bmatrix} & x \text{ vel} & y \text{ vel} & z \text{ vel} & \text{clock rate} \\ x \text{ vel} & e_{11} & e_{12} & e_{13} & e_{14} \\ y \text{ vel} & e_{12} & e_{22} & e_{23} & e_{24} \\ z \text{ vel} & e_{13} & e_{23} & e_{33} & e_{34} \\ \text{clock rate} & e_{14} & e_{24} & e_{34} & e_{44} \end{bmatrix}$$

Scaling factor for velocity components is  $10^{-4}$  mm/s and for clock component  $10^{-4}$  ps/s. The scaling factor for the cross-components is  $10^{-4}$  mm/s \* $10^{-4}$  ps/s, respectively. Scaling factors are not affected by *baseForPosVel* and *baseForCcRate*.

# 6.5.1.3 AGNSS Assistance Data Request

# OMA-LPPe-AGNSS-RequestAssistanceData

The OMA-LPPe-AGNSS-RequestAssistanceData is used to request assistance for UE-based and UE-assisted AGNSS-based methods.

# OMA-LPPe-AGNSS-CommonAssistanceDataReq

The OMA-LPPe-AGNSS-CommonAssistanceDataReq is used to request GNSS-independent assistance for UE-based and UE-assisted AGNSS-based methods.

# OMA-LPPe-AGNSS-CommonAssistanceDataReq field descriptions

#### ionosphereModelReq

This field is used to request for ionosphere models.

#### troposphereModelReq

This field is used to request troposphere models.

#### altitudeAssistanceReq

This field is used to request altitude assistance for improved availability.

#### solar Radiation Req

This field is used to request for solar radiation intensity.

# ccpRequestControlParameters

This field is used to request for the control parameters of the CCP AD session. The field shall be accompanied by the field ccpAssistGenericReq in the generic part of the AGNSS request.

# OMA-LPPe-AGNSS-GenericAssistanceDataReq

The OMA-LPPe-AGNSS-GenericAssistanceDataReq is used to request GNSS-dependent assistance for UE-based and UE-assisted AGNSS-based methods.

```
-- ASN1START
OMA-LPPe-AGNSS-GenericAssistanceDataReq ::= SEQUENCE (SIZE (1..16)) OF
                                                            OMA-LPPe-AGNSS-GenericAssistDataReqElement
OMA-LPPe-AGNSS-GenericAssistDataReqElement ::= SEQUENCE {
                                    GNSS-ID,
   anss-ID
   waIonoSurfaceReq
                                    OMA-LPPe-AGNSS-WalonoSurfaceRequest OPTIONAL, --Cond Walono
   mechanicsReq
                                   OMA-LPPe-AGNSS-MechanicsReq
                                                                                    OPTIONAL,
   dcbReq
                                   OMA-LPPe-AGNSS-DCBreq
   dcbReq
navModelDegradationModelReq
                                                                                    OPTIONAL.
                                    OMA-LPPe-AGNSS-NavModelDegradationModelReq
                                                                                    OPTIONAL,
                                   OMA-LPPe-AGNSS-CCPassistGenericReq OPTIONAL, --Cond CCPreq
   ccpAssistGenericReq
   navigationModelReq
                                   OMA-LPPe-AGNSS-NavigationModelReq
                                                                                    OPTIONAL,
-- ASN1STOP
```

Conditional presence	Explanation
WAiono	The field shall be present only, when initiating the periodic AD session for WA Ionosphere
	Corrections, i.e. it is not possible to change the GNSSs for which corrections are provided
	intra-session.
CCPreq	The field shall be present, when requesting a new CCP assistance data session, i.e. when requesting a reference station (based on position or ID) for the first time during the AD session.
	The field shall not be present, when requesting an update to the AD session or CCP control parameters, i.e. it is not possible to change the requested GNSSs and signals during the CCP session.

# OMA-LPPe-AGNSS-GenericAssistanceDataReq field descriptions

# waIonoSurfaceReq

This field specifies, if wide area ionosphere correction surface is requested for the SVs of this GNSS. The GNSS-independent request parameters for the wide area model are carried in *OMA-LPPe-AGNSS-IonosphericModelReg*.

#### mechanics Req

This field is used for requesting the SV mechanics information.

#### dcbReg

This field is used for requesting the differential code biases to gain higher accuracy.

# nav Model Degradation Model Req

This field is used for requesting the accuracy models for the SV orbit and clock models to get a better understanding of the accuracy of the computed position.

# ccpAssistGenericReq

This field is used to request for the CCP reference assistance data for high accuracy.

# OMA-LPPe-AGNSS-GenericAssistanceDataReq field descriptions

#### navigationModelReq

This field is used to request for the navigation models defined in LPPe.

# 6.5.1.4 AGNSS Assistance Data Request Elements

# OMA-LPPe-AGNSS-lonosphericModelReq

The IE *OMA-LPPe-AGNSS-IonosphericModelReq* is used by the target device to request for the ionospheric model from the location server.

# OMA-LPPe-AGNSS-IonosphericModelReq field descriptions

# staticModels

This field is used to request for the one-shot ionosphere models.

#### ionoreq

This field specifies, which ionosphere models are being requested for.

If bit 0 is set, the local Klobuchar model, as specified in *OMA-LPPe-AGNSS-LocalKlobucharModel*, is requested. If bit 1 is set, ionosphere storm warnings, as specified in *OMA-LPPe-AGNSS-IonoStormIndication*, are requested.

#### requestBeginTime

This field specifies the first time instant when an ionosphere model is needed. The field is optional, and if it is missing, the begin time is the current time.

#### duration

This field specifies for how long period the ionospheric model is requested.

#### periodicModels

This field is used to request for periodic ionosphere models. These ionosphere model types utilizes the periodic AD procedure and thus their use mandates the inclusion of periodic AD control parameters in the common part of the AD request.

# waIonoSurface

This field is used for requesting Wide Area ionosphere surface corrections as specified in Appendix C.3. When initiating the WA Ionosphere session, the field is accompanied by the corrections request for specific GNSSs in the generic part of the AGNSS AD request. WA Ionosphere AD is periodic AD type and is thus also accompanied by periodic/triggered session ID in the common AD request parameters.

# OMA-LPPe-AGNSS-WideArealonoSurfaceControlParametersRequest

The IE *OMA-LPPe-AGNSS-WideAreaIonoSurfaceControlParametersRequest* is used by the target device to request for the periodic ionosphere corrections from the location server.

```
rate INTEGER(1..64) OPTIONAL, --Cond FirstOrRateModify
...
}
-- ASN1STOP
```

Conditional presence	Explanation
FirstOrDurModify	This field is mandatory present, when initiating a new WA Iono AD session or when
	requesting for the modification of the duration. Otherwise it is not present.
FirstOrRateModify	This field is mandatory present, when initiating a new WA Iono AD session or when
	requesting for the modification of the rate. Otherwise it is not present.

OMA-LPPe-AGNSS-WideAreaIonoSurfaceControlParametersRequest field descriptions		
duration		
This field specifies the length of the continuous periodic assistance session.		
rate		
This field specifies the interval between the assistance data deliveries in seconds.		

# OMA-LPPe-AGNSS-TroposphereModelReq

The IE *OMA-LPPe-AGNSS-TroposphereModelReq* is used by the target device to request the local *OMA-LPPe-AGNSS-TroposphereModel* assistance from the location server.

# OMA-LPPe-AGNSS-TroposphereModelReq field descriptions

# troposphere Model Req

This bit string field specifies the desired model or models. One-value at bit position 0 indicates that the *OMA-LPPe-AGNSS-TroposphereDelayList* -model is requested, and one-value at bit position 1 indicates the request for the *OMA-LPPe-AGNSS-LocalSurfaceParameterList* -model.

# supportForMultipleGridPoints

This field indicates if the target is requesting parameter sets originating from multiple locations around it (value 1). Value 0 means that only the nearest grid point parameters are requested.

#### requestBeginTime

This field specifies the first time instant when a valid troposphere model is needed. The field is optional, and if it is missing, the begin time is the current time.

#### duration

This field specifies how long time the tropospheric model is requested for.

# OMA-LPPe-AGNSS-AltitudeAssistanceReq

The IE *OMA-LPPe-AGNSS-AltitudeAssistanceReq* is used by the target device to request the local *OMA-LPPe-AGNSS-AltitudeAssistanceList* from the location server.

```
-- ASN1START
```

#### OMA-LPPe-AGNSS-AltitudeAssistanceReg field descriptions

#### requestBeginTime

This field specifies the first time instant when altitude assistance is needed. The field is optional, and if it is missing, the begin time is the current time.

#### duration

This field specifies how long time the altitude assistance is requested for. In case the parameter is omitted, altitude assistance is requested for the current moment.

# OMA-LPPe-AGNSS-SolarRadiationReq

The IE OMA-LPPe-AGNSS-SolarRadiation is used by the target device to request the Solar radiation intensity.

```
-- ASN1START

OMA-LPPe-AGNSS-SolarRadiationReq ::= SEQUENCE {
...
}

-- ASN1STOP
```

# OMA-LPPe-AGNSS-WalonoSurfaceRequest

The IE *OMA-LPPe-AGNSS-WaIonoSurfaceRequest* is used by the target device to request the wide area ionosphere correction surface.

```
-- ASN1START

OMA-LPPe-AGNSS-WaIonoSurfaceRequest ::= SEQUENCE {
...
}

-- ASN1STOP
```

# OMA-LPPe-AGNSS-NavModelDegradationModelReq

The IE *OMA-LPPe-AGNSS-NavModelDegradationModelReq* is used by the target device to request the navigation model degradation models for the SVs.

```
-- ASN1START

OMA-LPPe-AGNSS-NavModelDegradationModelReq ::= SEQUENCE {
    ...
}

-- ASN1STOP
```

# OMA-LPPe-AGNSS-DCBreq

The OMA-LPPe-AGNSS-DCBreq is used to request differential code bias assistance.

```
-- ASN1START
```

# OMA-LPPe-AGNSS-DCBreq field descriptions

#### reference

The signal with respect to which the differential code biases of the other signals are requested.

#### signal

This field indicates the signal id. The interpretation of the signal id depends on the GNSS as explained in 3GPP TS 36.355 [LPP].

pd

This field indicates whether the signal is pilot signal, data signal or if this indication is not applicable in this case.

# OMA-LPPe-AGNSS-MechanicsReq

The *OMA-LPPe-AGNSS-MechanicsReq* is used to request SV mechanical information including phase-center offset, mass and effective area-reflectivity information. The SVs mechanics information can be used for extending the orbit information applicability in the target. See Appendix C.7 for further information.

# OMA-LPPe-AGNSS-MechanicsReq field descriptions

#### massRequest

This field is used to request for the mass information for all the SVs.

# $\it effective Reflectivity Area Request$

This field is used to request for the effective combined reflectivity-area information for all the SVs.

#### pcoRequest

This field is used to request for the phase-center offset information for all the SVs.

#### *svInfoRequest*

This field is used to request for the satellite type information for all the SVs.

# OMA-LPPe-AGNSS-CCPrequestControlParameters

The OMA-LPPe-AGNSS-CCPrequestControlParameters is used to request continuous carrier phase assistance or an update to the CCP control parameters. Continuous carrier phase information together with the knowledge on the reference station position allows for deducing the high accuracy baseline between the target and the reference station by solving the full cycle integer ambiguities. Using the control parameters the target may request for the information on the area, in which CCP is supported, information on the neighbouring reference stations and request for a new reference station or stopping a CCP assistance data delivery to a given reference station.

The periodic AD procedures related to the CCP AD are illustrated in Appendix D.1 for reference.

-- ASN1START

```
OMA-LPPe-AGNSS-CCPrequestControlParameters ::= SEQUENCE {
    ccpSupportAreaRequest
                                                       OPTIONAL,
                                 NULL
    ccpNeighborListRequest
                                 NULL
                                                       OPTIONAL.
                                  SEQUENCE {
    ccpCommonRequest
                                          OMA-LPPe-Duration
                     duration
                                                               OPTIONAL,
                                                                             --Cond FirstOrDurModify
                                                                            --Cond FirstOrRateModify
                     rate
                                          INTEGER(1..64)
                                                               OPTIONAL,
                     refStation
                                         CHOICE {
                         posBasedReferenceStationRequest
                                                               SEQUENCE {
                             requestedReferenceStationLocation
                                                                    OMA-LPPe-HighAccuracy3Dposition,
                                                                    OMA-LPPe-AGNSS-QoR,
                             qor
                         idBasedReferenceStationRequest
                                                               OMA-LPPe-AGNSS-ReferenceStationIDlist.
                         referenceStationKillList
                                                                OMA-LPPe-AGNSS-ReferenceStationIDlist,
                         } OPTIONAL, --Cond FirstOrRefModify
{\tt OMA-LPPe-AGNSS-ReferenceStationIDlist} \; ::= \; {\tt SEQUENCE} \; \; ({\tt SIZE(1..maxReferenceStations})) \; \; {\tt OF} \; \; \\
                                                                        OMA-LPPe-AGNSS-CCPreferenceStationID
OMA-LPPe-AGNSS-QoR ::= ENUMERATED {m10, km1, km10, km100, ...}
-- ASN1STOP
```

Conditional presence	Explanation
FirstOrDurModify	This field is mandatory present, when initiating a new CCP AD session or when requesting for
	the modification of the duration. Otherwise it is not present.
FirstOrRateModify	This field is mandatory present, when initiating a new CCP AD session or when requesting for
	the modification of the rate. Otherwise it is not present.
FirstOrRefModify	This field is mandatory present, when initiating a new CCP AD session or when requesting for
	the modification of the active reference station list (new reference stations or stopping CCP
	AD for a set of reference stations). Otherwise it is not present.

#### OMA-LPPe-AGNSS-CCPRequestControlParameters field descriptions

#### ccpSupportAreaRequest

This field specifies, if the target requests for the information on the CCP assistance availability in the target area.

# ccpNeighborListRequest

This field specifies, if the target requests for the information on the reference stations in the vicinity of the target. The neighbour list information is used for the purposes of changing the reference station.

#### ccpCommonRequest

This field is used to request for a new reference station or stopping CCP AD delivery for a reference station.

# duration

This field specifies the length of the continuous periodic assistance session.

#### rate

This field specifies the interval between the assistance data deliveries in seconds.

#### refStation

This field specifies the request/modification of the active reference station set. The modification is used, when requesting CCP assistance for a new reference station for the reference station change and, after the reference station change, stopping the CCP assistance for the old reference station.

# OMA-LPPe-AGNSS-CCPRequestControlParameters field descriptions

#### ccpSupportAreaRequest

This field specifies, if the target requests for the information on the CCP assistance availability in the target area.

#### ccpNeighborListRequest

This field specifies, if the target requests for the information on the reference stations in the vicinity of the target. The neighbour list information is used for the purposes of changing the reference station.

#### ccpCommonRequest

This field is used to request for a new reference station or stopping CCP AD delivery for a reference station.

#### duration

This field specifies the length of the continuous periodic assistance session.

#### rate

This field specifies the interval between the assistance data deliveries in seconds.

#### refStation

This field specifies the request/modification of the active reference station set. The modification is used, when requesting CCP assistance for a new reference station for the reference station change and, after the reference station change, stopping the CCP assistance for the old reference station.

#### requestedReferenceStationLocation

This field is used to request for a new reference station based on the position. The position may or may not be the target position.

#### qor

This field (Quality-of-Reference station) defines how close to the requested location the closest reference station must be. In case the closest reference station is within the uncertainty area of the target location, the QoR parameter is neglected. Note: Fulfilling QoR=10 m requires that a virtual reference receiver is generated at the requested location. Baselines up to 10 km are feasible with single frequency receivers and longer baselines require multi-frequency receivers

#### idBasedReferenceStationRequest

This field allows for requesting CCP AD for a new reference station based on the reference station ID.

#### referenceStationKillList

This field allows the target to terminate CCP AD deliveries for selected reference stations based on their reference station IDs.

# OMA-LPPe-AGNSS-CCPassistGenericReq

The *OMA-LPPe-AGNSS-CCPassistGenericReq* is used to request Continuous Carrier Phase assistance for the set of signals for a specified GNSS.

#### OMA-LPPe-AGNSS-CCPassistGenericReq field descriptions

# ccpAssist-SignalsReq

This field specifies the GNSS signal types for which the CCP assistance is requested by the target device. This is represented by a bit string in *GNSS-SignalIDs*, with a one-value at the bit position means CCP assistance for the particular GNSS signal type is requested; a zero-value means not requested.

# OMA-LPPe-AGNSS-NavigationModelReq

The OMA-LPPe-AGNSS-NavigationModelReq is used to request SV navigation models.

```
-- ASN1START

OMA-LPPe-AGNSS-NavigationModelReq ::= SEQUENCE {
```

#### OMA-LPPe-AGNSS-NavigationModelReq field descriptions

#### navModelID-PrefList

This field is used to request the navigation models in the order of decreasing preference, i.e. the model-ID in the first slot is the most preferred one. The server shall respect the preference list.

Model-ID	Туре
1	Coordinate-based

In case preference lists are also included in the LPP proper, they shall be handled first. Only if the target cannot be served based on request in the LPP proper, the preference list in LPPe shall be considered.

The LPPe side navigation model delivery shall also obey the list of the SVs, for which navigation models are being requested, in the LPP proper.

## 6.5.1.5 AGNSS Location Information

#### OMA-LPPe-AGNSS-ProvideLocationInformation

The *OMA-LPPe-AGNSS-ProvideLocationInformation* is used to provide AGNSS-based position estimate (UE-based) and measurements (UE-assisted).

Conditional presence	Explanation
HighAccuracy	This field shall be present, when providing high accuracy position/velocity estimates.
	Otherwise it is not present.

#### OMA-LPPe-AGNSS-ProvideLocationInformation field descriptions

#### highAccuracyReferenceTime

This field indicates the GNSS system time at which the high accuracy position/velocity estimate provided in the IE *OMA-LPPe-CommonIEsProvideLocationInformation* is valid.

# 6.5.1.6 AGNSS Location Information Elements

# OMA-LPPe-AGNSS-HAgnssProvide

The *OMA-LPPe-AGNSS-HAgnssProvide* is used to provide periodic high accuracy AGNSS measurements from the target device to the server. Unless otherwise instructed in LPP proper *CommonIEsRequestLocationInformation*, the target shall report its position and reference time information. However, in case the target is allowed to report only measurements (locationMeasurementsRequired and onlyReturnInformationRequested in LPP proper

CommonIEsRequestLocationInformation), position and reference time are not included. Appendix D.1 shows a few examples of periodic HA GNSS sessions.

```
-- ASN1START
OMA-LPPe-AGNSS-HAgnssProvide ::= CHOICE {
   controlParameters SEQUENCE {
       duration
                               OMA-LPPe-Duration,
       rate
                               INTEGER(1..64),
       antennaDescription
                              OMA-LPPe-AGNSS-AntennaDescription
                                                                       OPTIONAL, --Cond HAantenna
    },
   measurements SEQUENCE {
                                                                          OPTIONAL,
       position
                       EllipsoidPointWithAltitudeAndUncertaintyEllipsoid
                                                                                    --Cond NotForbidden
       referenceTime GNSS-SystemTime,
       localPressure SEQUENCE {
                                                    INTEGER(-1024..1023),
                           pressure
                           pressureUncertainty INTEGER(0..127),
                        } OPTIONAL, --Cond HApressure
                            OMA-LPPe-Orientation
                                                       OPTIONAL, --Cond HAantOrientation
       antennaOrientation
                               SEQUENCE (SIZE(1..16)) OF OMA-LPPe-AGNSS-HAgnssMeasurementElement,
       signalMeasurements
OMA-LPPe-AGNSS-HAgnssMeasurementElement::= SEQUENCE {
   gnss-ID
                           GNSS-ID
   haGNSSperSignalList
                           SEQUENCE (SIZE(1..8)) OF OMA-LPPe-HAgnssPerSignalElement,
OMA-LPPe-HAgnssPerSignalElement ::= SEQUENCE {
                    GNSS-SignalID,
   signal-ID
   haGNSSperSVlist
                          SEQUENCE (SIZE(1..64)) OF OMA-LPPe-HAgnssPerSVelement,
OMA-LPPe-HAgnssPerSVelement ::= SEQUENCE {
   svID
                       SV-ID,
   integerCodePhase INTEGER (0..255)
                                           OPTIONAL, --Cond IfAvailable
   codernase INTEGER (0..14989622), codernaseRMSError INTEGER (0..62)
   multipathDetection ENUMERATED {low,
                                    moderate,
                                    high,
                                    notMeasured,
    cnr
                       INTEGER(0..255),
                       INTEGER (0..536870911),
   lockIndicator
                       INTEGER (0..127),
                       BOOLEAN,
```

#### -- ASN1STOP

Conditional presence	Explanation
HAantenna	This field shall be included in case the server requested for the antenna description
	information in the HA GNSS measurement session request and antenna description
	information is supported. Otherwise it is not present.
NotForbidden	This field shall be present unless otherwise instructed in LPP proper.
HApressure	This field shall be included in case the server requested for pressure measurements in the HA
	GNSS measurement session request and pressure information is supported. Otherwise it is not
	present.
<i>HAantOrientation</i>	This field shall be present, if the server requests for the antenna orientation information and
	such can be provided. Otherwise the field shall not be present.
<i>IfAvailable</i>	This field shall be present, if the target has position fix and can report millisecond ambiguity.
	Otherwise the target shall not be present.

## controlParameters

This field specifies the control parameters of the HA GNSS session.

#### duration

This field specifies the length of the HA GNSS measurement session.

#### rate

This field specifies the rate of delivery of the HA GNSS measurements. Scale factor 1 second.

#### antennaDescription

This field species the GNSS antenna in the target device.

#### measurements

This field species the HA GNSS measurements.

#### position

This field species the position of the target device.

# referenceTime

This field specifies the time, when the measurements included are applicable.

#### localPressure

This field specifies the local atmospheric pressure measurement at the target's altitude for improved altitude or deltaaltitude performance.

# pressure

Local atmospheric pressure measurement (hPa) at the target's altitude.

The scale factor is 0.1 hPa. The value is added to the average pressure 1013hPa.

#### pressureUncertainty

The 1-sigma standard deviation of the pressure measurement.

The scale factor is 0.1 hPa.

#### antennaOrientation

This field specifies the orientation of the antenna with respect to the earth-fixed coordinate system.

#### signalMeasurements

This field carries the HA GNSS signal measurements.

#### gnss-ID

This field defines the ID of the GNSS for which measurements are being provided.

#### haGNSSperSignalList

This field carries the HA GNSS measurements for the given signals.

#### signal-ID

This field defines the ID of the GNSS signal for which measurements are being provided.

#### haGNSSperSVlist

This field carries the HA GNSS measurements for specific satellites.

#### svID

This field identifies the SV for which HA GNSS measurements are provided.

#### integerCodePhase

This field indicates the integer milli-second part of the code phase.

#### codePhase

This field contains the sub-millisecond part of the code phase observation for the particular satellite signal at the reference time. The target shall reconstruct the full pseudorange by Pseudorange = (Integer Code Phase) + (Code Phase). Scale factor 0.02 meters. Range [0, 299792.44] meters,

#### codePhaseRMSError

This field contains the pseudorange RMS error value. This parameter is specified according to a floating-point representation defined in the corresponding table in 3GPP in section "GNSS-MeasurementList".

#### multipathDetection

This field contains an estimate of the multipath environment.

#### cnr

This field contains an estimate of the carrier-to-noise ratio. Scale factor 0.25 dB-Hz. Range [0, 63.75] dB-Hz.

#### adr

This field contains the continuous carrier phase with direct data polarity.

Scale factor  $2^{-10}$  meters, in the range [0, 524287.999023438) meters.

#### adrRMSerror

This field contains the RMS error of the continuous carrier phase.

Scale factor  $2^{-10}$  meters, in the range [0, 0.12403) meters.

#### lockIndicator

This field is set to true if the carrier phase tracking has been continuous between the previous and the current measurement delivery. If false, a cycle slip has occurred.

# OMA-LPPe-AGNSS-lonosphereMeasurements

The *OMA-LPPe-AGNSS-IonosphereMeasurements* is used by the target to deliver ionosphere measurements to the location server. The measurements may consist either of a set of TEC values towards each of the SVs seen by the target, or a single zenith TEC value at the target's location. The location server can use the values collected from several targets to model the local ionospheric conditions.

```
-- ASN1START
OMA-LPPe-AGNSS-IonosphereMeasurements ::= SEQUENCE {
   gnssTime
                            GNSS-SystemTime,
                            EllipsoidPointWithAltitudeAndUncertaintyEllipsoid,
   position
    tecPerSV
                           OMA-LPPe-AGNSS-TECPerSV
                                                                OPTIONAL,
                                                                                 --Cond TecPerSV
   tecAtZenith
                           OMA-LPPe-AGNSS-TECAtZenith
                                                                OPTIONAL,
                                                                                 --Cond ZenithTec
OMA-LPPe-AGNSS-TECPerSV ::= SEQUENCE (SIZE(1..64)) OF OMA-LPPe-AGNSS-TECPerSVElement
OMA-LPPe-AGNSS-TECPerSVElement ::= SEQUENCE {
   azimuth INTEGER(0..359),
   elevation INTEGER(0..90),
tecValue INTEGER(0..511),
   tecUncertainty INTEGER(0..63),
}
OMA-LPPe-AGNSS-TECAtZenith ::= SEOUENCE
    tecValueAtZenith
                               INTEGER(0..511),
    tecUncertaintyAtZenith
                               INTEGER(0..63),
-- ASN1STOP
```

Conditional presence	Explanation
TecPerSV	The field is mandatory present if the location server requests <i>TecPerSV</i> ; otherwise it is not
	present.
ZenithTec	The field is mandatory present if the location server requests <i>ZenithTEC</i> ; otherwise it is not
	present.

OMA-LPPe-AGNSS-IonosphereMeasurements field descriptions

#### gnssTime

This field indicates the measurement time.

#### position

This field indicates the measurement location.

#### tecPerSV

This field contains the list of TEC values from the target towards each of the SVs seen by the target.

This field contains the target's estimate of the zenith TEC value at the target's position.

#### azimuth

This field indicates the azimuth angle of the ionosphere measurement, i.e. the direction from the user where the TEC values are observed. The azimuth angle is defined as the clockwise angle from the true North.

The scale factor is 1 degree.

#### elevation

This field indicates the elevation angle of the ionosphere measurement, i.e. how high or low in the sky the TEC value is observed.

The scale factor is 1 degree.

#### tec Value

This field indicates the measured TEC value towards the SV concerned.

The scale factor is 1 TEC unit,  $10^{16}$  e<sup>-</sup>/m<sup>2</sup>.

#### tecUncertainty

This field indicates the 1-sigma standard deviation of the TEC measurement.

The scale factor is 1 TEC unit,  $10^{16}$  e<sup>-</sup>/m<sup>2</sup>.

#### tecValueAtZenith

This field indicates the measured vertical TEC value.

The scale factor is 1 TEC unit,  $10^{16}$  e<sup>-</sup>/m<sup>2</sup>.

#### tecUncertaintyAtZenith

This field indicates the 1-sigma standard deviation of the TEC measurement.

The scale factor is 1 TEC unit  $10^{16}$  e<sup>-</sup>/m<sup>2</sup>.

#### OMA-LPPe-AGNSS-LocalSurfaceMeasurements

The OMA-LPPe-AGNSS-LocalSurfaceMeasurements information element is used to deliver the target's surface measurements to the server. Collecting the pressure-altitude -measurement combinations allows the server to model the current local atmospheric circumstances and generate altitude assistance for targets equipped with a barometer.

```
-- ASN1START
OMA-LPPe-AGNSS-LocalSurfaceMeasurements ::= SEOUENCE {
   gnssTime
                            GNSS-SystemTime
                            EllipsoidPointWithAltitudeAndUncertaintyEllipsoid,
   position
   pressure
                            INTEGER(-1024..1023),
   pressureUncertainty
                            INTEGER(0..127),
    temperatureMeasurement SEQUENCE {
                                temperature
                                                        INTEGER (-64..63)
                                                                             OPTIONAL.
                                temperatureUncertainty INTEGER(0..7)
                                                                             OPTIONAL,
                                } OPTIONAL, --Cond TemperatureAvailable
-- ASN1STOP
```

Conditional presence	Explanation
TemperatureAvailable	The field is mandatory present if the target is able to provide temperature measurement with
	the pressure measurement, otherwise it is not present.

# This field indicates the measurement time. position This field indicates the measurement location. pressure Local atmospheric pressure measurement (hPa) at the target's altitude. The scale factor is 0.1 hPa. The value is added to the nominal pressure of 1013hPa. pressureUncertainty The 1-sigma standard deviation of the pressure measurement. The scale factor is 0.1 hPa. temperature Local temperature measured by the target. The value is added to 273K. The scale factor is 1K. temperatureUncertainty

# 6.5.1.7 AGNSS Location Information Request

The 1-sigma standard deviation of the temperature measurement.

# OMA-LPPe-AGNSS-RequestLocationInformation

The *OMA-LPPe-AGNSS-RequestLocationInformation* is used to request AGNSS-based position estimate (UE-based) and measurements (UE-assisted).

#### OMA-LPPe-AGNSS-RequestLocationInformation field descriptions

#### ionosphereMeasurementsReq

The scale factor is 1 K.

This field is used by the location server to request the target's ionosphere measurements. This is represented by a bit string with a one value at bit position 0 meaning that a TEC value per each satellite is requested and a one value at bit position 1 meaning that a zenith TEC value at the target's position is requested.

# local Surface Measurement Req

This field is used by the location server to request the targets local surface measurements such as atmospheric pressure and temperature.

# 6.5.1.8 AGNSS Location Information Request Elements

# OMA-LPPe-AGNSS-PositioningInstructions

The OMA-LPPe-AGNSS-PositioningInstructions is used to provide AGNSS positioning and measuring instructions to the target device.

```
-- ASN1START

OMA-LPPe-AGNSS-PositioningInstructions ::= SEQUENCE {
    highAccuracyMethodRequested BOOLEAN,
    haGNSSreq OMA-LPPe-AGNSS-HAgnssRequestControlParameters OPTIONAL, --Cond HAgnssReq
    ...,
    extUncertRange BOOLEAN OPTIONAL
}

-- ASN1STOP
```

Conditional presence	Explanation
HAgnssReq	This field shall be present, when requesting for continuous high accuracy GNSS
	measurements or an update to the currently ongoing periodic Location Information session.
	The request shall be accompanied by RequestPeriodicLocInfoWithUpdate in OMA-LPPe-
	CommonIEsRequestLocationInformation. Otherwise the field is not present.

#### OMA-LPPe-AGNSS-PositioningInstructions field descriptions

#### highAccuracyMethodRequested

This field indicates that the server requests the target to use UE-based high accuracy AGNSS method. Note that this implies using the CCP assistance and performing positioning in the UE-based mode. Thus, the *highAccuracyMethodRequested* shall be accompanied by the setting *locationEstimateRequired* in the 3GPP LPP proper in the *LocationInformationType* of *CommonIEsRequestLocationInformation*.

In case the high accuracy AGNSS method is requested, the target is expected to return the location information using the High Accuracy 3D Position information element. Likewise, in case velocity is requested (in the 3GPP LPP proper in the *QoS* information element in the *CommonIEsRequestLocationInformation* information element), the velocity shall be returned using the High Accuracy 3D Velocity information element. Thus *locationCoordinateTypes* and velocityTypes in the 3GPP LPP proper in the *CommonIEsRequestLocationInformation* information element are not applicable, when requesting High Accuracy AGNSS method.

Note that since high accuracy location estimate IE carry a full 3D representation, such full 3D information shall be returned even in case the vertical coordinate was not requested in the 3GPP LPP proper in the *QoS* information element in the *CommonIEsRequestLocationInformation* information element and providing additional information was forbidden in the 3GPP LPP proper in the *additionalInformation* information element in the *CommonIEsRequestLocationInformation* information element.

Response time defined in the 3GPP LPP proper in the *QoS* information element shall be obeyed, when the high accuracy AGNSS method has been requested. In case the requested response time cannot be met, the target shall report the failure using the appropriate error codes in the 3GPP LPP proper.

The target shall also obey the IE *gnss-Methods*, i.e. instructions to use only allowed GNSSs in positioning, in the *GNSS-PositioningInstructions* in *A-GNSS-RequestLocationInformation* in the 3GPP LPP proper.

In case the target does not support high accuracy method, the target shall return AGNSS Target Device Error "HighAccuracyMethodNotSupported".

#### haGNSSreq

This field is used by the server to request for the High Accuracy GNSS measurements for UE-assisted HA GNSS.

#### extUncertRange

This field is used by the server to indicate whether a high accuracy position with extended uncertainty range is allowed (TRUE). This field is optional and if not present or set to FALSE, only the default uncertainty range is allowed.

## OMA-LPPe-AGNSS-LocalSurfaceMeasurementsReq

The *OMA-LPPe-AGNSS-LocalSurfaceMeasurementsReq* is used to request local surface measurements (pressure, temperature) from the target.

```
-- ASN1START

OMA-LPPe-AGNSS-LocalSurfaceMeasurementReq ::= SEQUENCE {
    ...
}

-- ASN1STOP
```

# OMA-LPPe-AGNSS-HAgnssRequestControlParameters

The *OMA-LPPe-AGNSS-HAgnssRequestControlParameters* is used to request for periodic high accuracy AGNSS measurements from the target device or to request modification to the session parameters of the on-going session. Note that the requested GNSSs and signals cannot be modified intra-session.

Conditional presence	Explanation
FirstOrModify	This field shall be present in the first message or when requesting for periodic HA GNSS
	measurements. Otherwise it shall not be present.
First	This field shall be present in the first message in the HA GNSS session. Otherwise it shall not
	be present.

#### OMA-LPPe-AGNSS-HAgnssRequestControlParamaters field descriptions

#### duration

This field specifies the length of the HA GNSS measurement session.

#### rate

This field specifies the rate of delivery of the HA GNSS measurements. Scale factor 1 second.

#### antennaInformationReq

This field is used to request for the target antenna information,

#### pressureInformationReq

This field is used to request for the pressure information at the target site. TRUE means requested, FALSE means not requested.

#### signalReqList

This field is used to request HA GNSS measurements for specific GNSS signals.

#### gnssID

This field carries the ID of the GNSS for which HA GNSS measurements are requested.

#### signals

This field specifies the GNSS signal types for which HA GNSS measurements are requested by the server. This is represented by a bit string in *GNSS-SignalIDs*, with a one-value at the bit position means HA GNSS measurements for the particular GNSS signal type is requested; a zero-value means not requested.

# 6.5.1.9 AGNSS Capability Information

# OMA-LPPe-AGNSS-ProvideCapabilities

The OMA-LPPe-AGNSS-ProvideCapabilities is used by the target to provide its LPPe AGNSS capabilities to the server.

# 6.5.1.10 AGNSS Capability Information Element

# OMA-LPPe-AGNSS-EnvironmentObservationSupportList

The *OMA-LPPe-AGNSS-EnvironmentObservationSupportList* is used by the target to provide its environment observation capabilities to the server.

# OMA-LPPe-AGNSS-CommonAssistanceDataSupport

The *OMA-LPPe-AGNSS-CommonAssistanceDataSupport* is used by the target to provide its GNSS-independent LPPe AGNSS capabilities to the server.

Conditional presence	Explanation
IonoSupport	The field is mandatory present if the target supports LPPe ionosphere models, otherwise it is
	not present.
TropoSupport	The field is mandatory present if the target device supports LPPe troposphere models, otherwise it is not present.
AltAssistSupport	The field is mandatory present if the target device supports altitude assistance, otherwise it is not present.
SolarRadiationSupport	The field is mandatory present if the target device supports Solar Radiation information.  Otherwise the field is not present.
CCPsupport	This field is mandatory present, if the target supports CCP. Otherwise it is not present.

# OMA-LPPe-AGNSS-IonosphericModelSupport

The *OMA-LPPe-AGNSS-IonosphericModelSupport* information element is used by the target to specify to the server which ionospheric model or models the target supports.

```
-- ASN1START

OMA-LPPe-AGNSS-IonosphericModelSupport ::= SEQUENCE {
   ionoModel BIT STRING { localKlobuchar (0), ionoStormWarning (1), wideAreaIonoSurface (2) } (SIZE (1..8)), ...
}

-- ASN1STOP
```

#### OMA-LPPe-AGNSS-IonosphericModelSupport field descriptions

#### ionoModel

This field specifies the ionospheric model(s) supported by the target device. This is represented by a bit string, with a one-value at the bit position means the particular ionospheric model is supported; a zero-value means not supported. If bit 2 for wide area ionosphere correction surface is set, the target shall support the corrections for all the supported GNSSs.

# OMA-LPPe-AGNSS-TroposphereModelSupport

The *OMA-LPPe-AGNSS-TroposphereModelSupport* information element is used by the target to specify to the server which troposphere model or models the target supports.

# OMA-LPPe-AGNSS-TroposphereModelSupport field descriptions

#### tropoModel

This field specifies the troposphere model(s) supported by the target device. This is represented by a bit string, with a one-value at the bit position means the particular troposphere model is supported; a zero-value means not supported.

# supportForMultipleGridPoints

This field specifies, if the target supports combining troposphere information from several grid points surrounding the target.

# OMA-LPPe-AGNSS-AltitudeAssistanceSupport

The OMA-LPPe-AGNSS-AltitudeAssistaceSupport is used by the target to provide its altitude assistance capabilities to the server.

```
-- ASN1START

OMA-LPPe-AGNSS-AltitudeAssistanceSupport ::= SEQUENCE {
    ...
}

-- ASN1STOP
```

# OMA-LPPe-AGNSS-SolarRadiationSupport

The *OMA-LPPe-AGNSS-SolarRadiationSupport* is used by the target to provide its solar radiation assistance capabilities to the server.

```
-- ASN1START

OMA-LPPe-AGNSS-SolarRadiationSupport ::= SEQUENCE {
    ...
}

-- ASN1STOP
```

# OMA-LPPe-AGNSS-CCPsupport

The OMA-LPPe-AGNSS-CCP support is used by the target to provide its CCP capabilities to the server.

```
-- ASN1START

OMA-LPPe-AGNSS-CCPsupport ::= SEQUENCE {
    supportAreaAssistanceSupported BOOLEAN,
    multiReferenceStationSupported BOOLEAN,
    ...
}
```

-- ASN1STOP

# OMA-LPPe-AGNSS-CCPsupport field descriptions

# supportAreaAssistanceSupported

This field indicates, if the target supports the CCP Support Area assistance.

## multiReferenceStationSupported

This field indicates, if the target supports multibaseline solution.

# OMA-LPPe-AGNSS-GenericAssistanceDataSupport

The *OMA-LPPe-AGNSS-GenericAssistanceDataSupport* is used by the target to provide its GNSS-dependent LPPe AGNSS assistance data capabilities to the server.

```
-- ASN1START
OMA-LPPe-AGNSS-GenericAssistanceDataSupport ::=
                       SEQUENCE (SIZE (1..16)) OF OMA-LPPe-AGNSS-GenericAssistDataSupportElement
OMA-LPPe-AGNSS-GenericAssistDataSupportElement ::= SEQUENCE {
   mechnanicsSupport
                                               OMA-LPPe-AGNSS-MechanicsSupport OPTIONAL,
                                                                                --Cond MechSupport
   dcbSupport
                                                OMA-LPPe-AGNSS-DCBsupport
                                                                               OPTIONAL,
                                                                           --Cond DCBsupport
                                               {\tt OMA-LPPe-AGNSS-NavModelAccuracyModelDegradationSupport}
   navModelAccuracyModelDegradationSupport
                                                OPTIONAL,
                                                                               --Cond NavModDegrSupport
   ccpAssistanceSuppport
                                                   GNSS-SignalIDs OPTIONAL,
                                                                               --Cond CCPsupport
   navModelSupport
                              OMA-LPPe-AGNSS-NavModelSupport
                                                                 OPTIONAL, --Cond NavModSupport
-- ASN1STOP
```

Conditional presence	Explanation
MechSupport	The field is mandatory present if the target device supports SV mechanics assistance.
	Otherwise the field is not present.
DCBsupport	The field is mandatory present if the target device supports differential code bias assistance.
	Otherwise the field is not present.
NavModDegrSupport	The field is mandatory present if the target device supports navigation model degradation
	model assistance. Otherwise the field is not present.
CCPsupport	This field is mandatory present, if the target supports CCP assistance for at least one signal of
	the GNSS. Otherwise it is not present.
NavModSupport	This field shall be included, if the target supports one or more LPPe navigation model types.
	Otherwise it is not present.

#### OMA-LPPe-AGNSS-GenericAssistanceDataSupport field descriptions

#### ccpAssistanceSupport

This field specifies the GNSS signal types for which CCP assistance is supported by the target device. This is represented by a bit string in *GNSS-SignalIDs*, with a one-value at the bit position means CCP assistance for the particular GNSS signal type is supported; a zero-value means not supported.

# OMA-LPPe-AGNSS-MechanicsSupport

The *OMA-LPPe-AGNSS-MechanicsSupport* is used by the target to provide its mechanics assistance capabilities to the server.

```
-- ASN1START

OMA-LPPe-AGNSS-MechanicsSupport ::= SEQUENCE {
    ...
}

-- ASN1STOP
```

# OMA-LPPe-AGNSS-DCBsupport

The OMA-LPPe-AGNSS-MechanicsSupport is used by the target to provide its Differential Code Bias assistance capabilities to the server.

```
-- ASN1START

OMA-LPPe-AGNSS-DCBsupport ::= SEQUENCE {
    ...
}

-- ASN1STOP
```

# OMA-LPPe-AGNSS-NavModelAccuracyModelDegradationSupport

The *OMA-LPPe-AGNSS- NavModelAccuracyModelDegradationSupport* is used by the target to provide its navigation model degradation model assistance capabilities to the server.

```
-- ASN1START

OMA-LPPe-AGNSS-NavModelAccuracyModelDegradationSupport ::= SEQUENCE {
...
}

-- ASN1STOP
```

# OMA-LPPe-AGNSS-NavModelSupport

The OMA-LPPe-AGNSS- NavModelSupport is used by the target to provide its navigation model assistance capabilities to the server.

#### OMA-LPPe-AGNSS-NavModelSupport field descriptions

#### navModelSupport

This field is used to indicate the navigation model support to the server. The sequence carries within the Model-IDs of the supported navigation mode types. IDs are specified in the description of *OMA-LPPe-AGNSS-NavigationModelReq*.

# OMA-LPPe-AGNSS-HAgnssSupport

The OMA-LPPe-AGNSS-HAgnssSupport is used by the target to provide its HA GNSS capabilities to the server.

```
-- ASN1START
OMA-LPPe-AGNSS-HAgnssSupport ::= SEQUENCE {
                                        BIT STRING {ueBased (0), ueAssisted (1) } (SIZE(2)),
   modeSupport.
   haGNSSpressureInformationSupport
                                        BOOLEAN,
   haGNSSantennaInformationSupport
                                        BIT STRING { antennaDescriptionSupported (0),
                                                     antennaOrientationSupported (1)
                                                        (SIZE(8)),
   haGNSSperGNSSsupport
                                        SEQUENCE (SIZE(1..8)) OF OMA-LPPe-AGNSS-HAgnssPerGNSSsupport,
}
OMA-LPPe-AGNSS-HAgnssPerGNSSsupport::= SEQUENCE {
                           GNSS-ID,
   haGNSSsignalSupport
                          GNSS-SignalIDs,
-- ASN1STOP
```

## OMA-LPPe-AGNSS-HAgnssSupport field descriptions

#### modeSupport

This field is used to indicate

If bit 0 set, UE-based supported.

If bit 1 set, UE-assisted supported.

#### haGNSSpressureInformationSupport

This field is used to provide information, if the target is capable of providing absolute pressure information for improved delta-altitude performance.

#### haGNSSantennaInformationSupport

This field is used to carry the antenna information support.

#### haGNSSperGNSSsupport

This field is used to carry the HA GNSS signal measurement capabilities of the target.

#### gnss-ID

This field specifies the ID of the GNSS for which HA GNSS capabilities are provided.

# haGNSSsignalSupport

This field specifies the GNSS signal types for which HA GNSS signal measurements are supported by the target device. This is represented by a bit string in *GNSS-SignalIDs*, with a one-value at the bit position means HA GNSS measurements for the particular GNSS signal type is supported; a zero-value means not supported.

# 6.5.1.11 AGNSS Capability Information Request

# OMA-LPPe-AGNSS-RequestCapabilities

The IE OMA-LPPe-AGNSS-RequestCapabilities is used to request LPPe AGNSS capabilities information from the target.

#### OMA-LPPe-AGNSS-RequestCapabilities field descriptions

#### assistanceDataSupportListReq

This field is used to request the common and generic assistance data capabilities of the target.

#### environmentObservationSupportListReq

This field is used to request environment observation capabilities.

#### haGNSSsupportReq

This field is used to request HA GNSS capabilities of the target.

#### 6.5.1.12 AGNSS Error Elements

#### OMA-LPPe-AGNSS-Error

The IE *OMA-LPPe-AGNSS-Error* is used by the target or server to provide GNSS Error Reasons.

#### OMA-LPPe-AGNSS-LocationServerErrorCauses

The IE *OMA-LPPe-AGNSS-LocationServerErrorCauses* is used by the server to provide GNSS Error Reasons to the target. The IE *OMA-LPPe-AGNSS-LocationServerErrorCauses* is used, when the IE *OMA-LPPe-AGNSS-Error* is included in the LPP Provide Assistance Data message extension by the server.

```
-- ASN1START
OMA-LPPe-AGNSS-LocationServerErrorCauses ::= SEQUENCE {
    waIonoErrorCauses ENUMERATED {
                                       undefined,
                                        waIonoNotSupportedByServer,
                                        waIonoNotSupportedInTargetArea,
                                        waIonoNotSupportedForAnyRequestedGNSS,
                                        ... OPTIONAL,
     ccpErrorCauses
                        ENUMERATED {
                                        undefined,
                                        ccpNotSupportedByServer,
                                        ccpNotSupportedInTargetArea,
                                        ccpNotSupportedForAnyRequestedSignal,
                                        ccpQorCannotBeMet,
                                        ccpUnableToModifyControlParameters,
                                        ccpMultiReferenceStationNotSupported,
                                        ccpNeighborListNotSupported,
                                        ccpSupportAreaAssistanceNotSupported,
                                         ... } OPTIONAL,
 - ASN1STOP
```

# - OMA-LPPe-AGNSS-TargetDeviceErrorCauses

The IE *OMA-LPPe-AGNSS-TargetDeviceErrorCauses* is used by the target to provide GNSS Error Reasons to the server. In addition, the target may return an additional error reason in the LPP proper. The IE *OMA-LPPe-AGNSS-TargetDeviceErrorCauses* is used, when the IE *OMA-LPPe-AGNSS-Error* is included in the LPP Provide Location Information message extension by the target.

```
... } OPTIONAL,
   ionosphereMeasurementErrorCauses
                                         ENUMERATED {
                                                          undefined,
                                                          ionosphereMeasurementsNotSupported,
                                                          ionosphereMeasurementsNotAvailable,
                                                                  OPTIONAL,
    environmentObservationErrorCauses
                                         ENUMERATED {
                                                          undefined,
                                                          surface Measurements Not Supported,
                                                          surfaceMeasurementsNotAvailable,
                                                                  OPTIONAL,
                                                          . . . }
   haGNSSerrorCauses
                                         ENUMERATED {
                                                          undefined,
                                                          haGNSSnotSupportedByTarget,
                                                          haGNSSunavailableForAllRequestedSignals,
                                                          haGNSSantennaInformationNotSupported,
                                                          haGNSSantennaInformationNotAvailable,
                                                          haGNSSpressureInformationNotSupported,
                                                          ha {\tt GNSSpressureInformationNotAvailable},
                                                          haGNSSunableToModifyControlParameters,
                                                          ... } OPTIONAL,
-- ASN1STOP
```

# 6.5.1.13 Common AGNSS Information Elements

#### OMA-LPPe-AGNSS-CCPreferenceStationID

The OMA-LPPe-AGNSS-CCPreferenceStationID IE defines a GNSS reference station.

## OMA-LPPe-AGNSS-CCPreferenceStationID field descriptions

#### stationID

Defines the ID of the reference station. Reference stations IDs are used to link the CCP assistance to the correct reference station. IDs are allocated by the server. One reference station shall have one ID. The ID shall not change during the CCP assistance session.

#### maxReferenceStations

This field species the maximum number of reference stations that can be provided to the target at a time.

# OMA-LPPe-AGNSS-AntennaDescription

The OMA-LPPe-AGNSS-AntennaDescription is used to provide the target information on the antenna at the reference station.

The IE supports a straightforward mapping from RTCM 10403.1.

-- ASN1STOP

# OMA-LPPe-AGNSS-AntennaDescription field descriptions

#### igsAntennaName

This field specifies the antenna equipment name as specified in RTCM 10403.1.

## proprietaryName

This field carries proprietary antenna information.

#### antennaSetupId

Antenna setup information as specified in RTCM 10403.1.

#### antennaSerialNumber

Antenna serial number as issued by the antenna manufacturer.

#### 6.5.1.14 AGNSS Abort Elements

## OMA-LPPe-AGNSS-Abort

The IE *OMA-LPPe-AGNSS-Abort* is used by the target or server to provide GNSS Abort Reasons.

```
-- ASN1START
OMA-LPPe-AGNSS-Abort::= SEQUENCE {
   targetDeviceAbortCauses
                                SEQUENCE {
       ccpAbort ENUMERATED {
                                   undefined,
                                    ccpNotSupported,
                                    ccpNotSupportedForProvidedSignals,
                                    ...}
                                               OPTIONAL,
        waIonoAbort ENUMERATED {
                                   undefined,
                                    {\tt waIonoNotSupported},\\
                                    waIonoNotSupportedForProvidedGNSSs,
                                    ... } OPTIONAL,
        } OPTIONAL,
-- ASN1STOP
```

# 6.5.2 OTDOA Positioning

# 6.5.2.1 OTDOA Assistance Data

# OMA-LPPe-OTDOA-ProvideAssistanceData

The IE OMA-LPPe-OTDOA-ProvideAssistanceData is used to provide assistance for UE-based OTDOA (E-UTRAN).

# 6.5.2.2 OTDOA Assistance Data Elements

# OMA-LPPe-OTDOA-ReferenceCellInfo

The IE *OMA-LPPe-OTDOA-ReferenceCellInfo* is used by the location server to provide reference cell information for OTDOA assistance data.

```
-- ASN1START
OMA-LPPe-OTDOA-ReferenceCellInfo ::= SEQUENCE {
   referenceCellInfo OTDOA-ReferenceCellInfo,
   positionCalculationInfoRef OMA-LPPe-OTDOA-PositionCalculationInfoRef,
-- ASN1STOP
```

# OMA-LPPe-OTDOA-ReferenceCellInfo field descriptions referenceCellInfo This field provides OTDOA reference cell information as specified in [LPP]. positionCalculationInfoRef This field provides position calculation assistance data for the reference cell.

# OMA-LPPe-OTDOA-PositionCalculationInfoRef

The IE OMA-LPPe-OTDOA-PositionCalculationInfoRef is used by the location server to provide location and other information of the reference cell useful for UE-based OTDOA.

```
-- ASN1START
OMA-LPPe-OTDOA-PositionCalculationInfoRef ::= SEQUENCE {
   systemFrameNumber BIT STRING (SIZE(10))
                                                          OPTIONAL, --Cond driftRate
   rtdReferenceStd
                        OMA-LPPe-OTDOA-RTDquality
                                                          OPTIONAL,
   cellLocation
                         SEQUENCE {
                            reference-point OMA-LPPe-ReferencePoint
                                                                            OPTIONAL.
                             relative-location OMA-LPPe-RelativeLocation
                                                                           OPTIONAL,
   femtoCellInfo
                         SEQUENCE {
                                location-reliability INTEGER(1..100) OPTIONAL,
                                                          OPTIONAL, --Cond femto
-- ASN1STOP
```

Conditional presence	Explanation
driftRate	The field is mandatory present if <i>fineRTDdriftRate</i> is included in <i>OMA-LPPe-OTDOA</i> -
	NeighbourCellInfoList.
femto	This field is mandatory present if the reference cell is a HeNB femto cell; otherwise it is not
	present.

#### systemFrameNumber

This field specifies the E-UTRA system frame number of the reference cell at which the rtdInfo included in OMA-LPPe-OTDOA-NeighbourCellInfoList is valid.

OMA-LPPe-OTDOA-PositionCalculationInfoRef field descriptions

#### rtdReferenceStd

This field specifies the standard deviation of the timing of the reference cell, used to determine the RTD values provided in OMA-LPPe-OTDOA-NeighbourCellInfoList. This field shall be provided if available.

#### cellLocation

This field defines the antenna location of the reference cell.

#### reference-point

This field provides the reference point used to define the cell location. If this field is absent the reference point is the default reference point provided in LPPe common IEs.

#### OMA-LPPe-OTDOA-PositionCalculationInfoRef field descriptions

#### relative-location

This field provides the location of the cell relative to the reference point. If this field is absent the cell location coincides with the reference point location.

#### location-reliability

The field provides the reliability R of the HeNB location. The probability that the HeNB location has not changed is given as a percentage. R may be based on historic change or persistence of the HeNB location over a period of time and the time interval since the HeNB location was last provided to or verified by the server. Note that location reliability is distinct from location accuracy and refers to the possibility of an HeNB having been moved to a new location. This field shall be provided if available.

# OMA-LPPe-OTDOA-NeighbourCellInfoList

The IE *OMA-LPPe-OTDOA-NeighbourCellInfoList* is used by the location server to provide neighbour cell information for OTDOA assistance data.

## OMA-LPPe-OTDOA-NeighbourCellInfoList field descriptions

#### neighbourCellInfoList-eNB

This field provides OTDOA neighbour cell information for eNodeBs. Either *neighbourCellInfoList-eNB* or *neighbourCellInfoList-HeNB* or both shall be present.

#### neighbourCellInfoList-HeNB

This field provides OTDOA neighbour cell information for Home eNodeBs. Either *neighbourCellInfoList-eNB* or *neighbourCellInfoList-HeNB* or both shall be present.

# OMA-LPPe-OTDOA-NeighbourCellInfoElement-eNB

The IE *OMA-LPPe-OTDOA-NeighbourCellInfoElement-eNB* is used by the location server to provide neighbour cell information for one eNodeB or several co-located eNodeBs as part of OTDOA assistance data.

#### OMA-LPPe-OTDOA-NeighbourCellInfoElement-eNB field descriptions

#### relative-Location

This field provides the location and optional uncertainty in location of the antenna of the eNodeB relative to the reference point used to define the location of the reference cell. For an eNodeB with multiple antennas or a set of co-located eNodeBs, the location may be averaged.

#### otdoa-eNB-CellDataList

This field provides OTDOA neighbour cell information for one or more eNodeBs sharing a common eNodeB antenna, or using antennas in close proximity to one another.

# OMA-LPPe-OTDOA-NeighbourCellInfoElement-HeNB

The IE *OMA-LPPe-OTDOA-NeighbourCellInfoElement-HeNB* is used by the location server to provide neighbour cell information for one Home eNodeB as part of OTDOA assistance data.

#### OMA-LPPe-OTDOA-NeighbourCellInfoElement-HeNB field descriptions

#### relative-Location

This field provides the location and optional uncertainty in location of the antenna of the Home eNodeB relative to the reference point used to define the location of the reference cell.

#### location-reliability

The field provides the reliability R of the HeNB location. The probability that the HeNB location has not changed is given as a percentage. R may be based on historic change or persistence of the HeNB location over a period of time and the time interval since the HeNB location was last provided to or verified by the server. Note that location reliability is distinct from location accuracy and refers to the possibility of an HeNB having been moved to a new location. This field shall be provided if available.

## otdoa-HeNB-CellDataList

This field provides OTDOA neighbour cell information for the Home eNodeB.

#### OMA-LPPe-OTDOA-CellData

The IE *OMA-LPPe-OTDOA-CellData* is used by the location server to provide neighbour cell information for one eNodeB or Home eNodeB as part of OTDOA assistance data.

#### OMA-LPPe-OTDOA-NeighbourCellData field descriptions

#### otdoa-NeighbourCellInfoElement

This field provides OTDOA neighbour cell information as specified in [LPP].

#### rtdInfo

This field specifies the real time difference between this neighbour cell and the reference cell.

#### subframeOffset

This field specifies the subframe offset between this cell and the reference cell. Define  $T_{ref}$  as the time of beginning of frame with  $SFN_{ref}$ =0 of the reference cell; define  $T_{nc}$  as the time of beginning of frame with  $SFN_{nc}$ =0 of this neighbour cell occurring immediately after the time  $T_{ref}$ . Then  $subframeOffset = T_{nc} - T_{ref}$  in units of 1-subframe (1ms). In other words,  $SFN_{nc} = SFN_{ref} + (subframeOffset/10)$ . This field shall be provided if available.

#### fineRTD

This field specifies the Real Time Difference between this cell and the reference cell in units of 10 ns. Define  $t_{ref}$  as the time of beginning of a subframe of the reference cell; define  $t_{nc}$  as the time of beginning of the subframe of this neighbour cell occurring immediately after the time  $t_{ref}$ . Then *fineRTD* =  $t_{nc}$  -  $t_{ref}$  in units of 10 ns.

#### fineRTDstd

This field specifies the standard deviation of the *fineRTD* value.

#### fineRTDdriftRate

This field specifies the drift rate of the RTD between this cell and the reference cell in units of 1 nano-second per second. A positive value indicates that the reference cell clock is running at a greater frequency than the neighbouring cell clock. This field shall be provided if available.

# OMA-LPPe-OTDOA-RTDquality

The IE *OMA-LPPe-OTDOA-RTD quality* is used by the location server to provide the quality of the Real Time Difference (RTD) information.

#### OMA-LPPe-OTDOA-RTD quality field descriptions

#### resolution

This field specifies the resolution of the provided *quality* field. Enumerated values correspond to 5, 10, 50, and 100 ns, respectively.

# quality

This field specifies the standard deviation of the RTD (or of the timing of the reference cell).

# 6.5.2.3 OTDOA Assistance Data Request

# OMA-LPPe-OTDOA-RequestAssistanceData

The OMA-LPPe-OTDOA-RequestAssistanceData is used to request assistance for UE-based OTDOA.

```
-- ASN1START
OMA-LPPe-OTDOA-RequestAssistanceData ::= SEQUENCE {
   lteCell
                            SEQUENCE {
                                physCellId
                                                INTEGER(0..503),
                                eARFCN
                                                ARFCN-ValueEUTRA,
                                ecgi
                                                CellGlobalIdEUTRA-AndUTRA
                                                                                     OPTIONAL.
                                . . . ,
                                eARFCN-ext
                                                ARFCN-ValueEUTRA-v9a0 OPTIONAL -- Cond EARFCN-ext
    requestedCells
                            BIT STRING {
                                            (0),
                                    eNBs
```

```
heNBs (1) } (SIZE (1..8)),
...
}
-- ASN1STOP
```

Conditional presence	Explanation	
EARFCN-ext	This field is mandatory present if the value of E-UTRA ARFCN is greater than 65535.	
	Otherwise this field is not present.	

#### OMA-LPPe-OTDOA-RequestAssistanceData field descriptions

#### *lteCell*

This field specifies the Cell-ID of the serving or non-serving but visible LTE cell of the target device.

#### *eARFCN*

This parameter represents E-UTRA ARFCN. If the value of E-UTRA ARFCN is greater than 65535, this parameter SHALL be set to 65535.

eARFCN range: (0..65535).

#### eARFCN-ext

This field specifies the value of E-UTRA ARFCN of the cell as defined in [36.101], if an extended value is used i.e., if the value of E-UTRA ARFCN is > 65535. In this case, this parameter SHALL be sent and set to the value of E-UTRA ARFCN.

eARFCN-ext range: (65536..262143)

#### requestedCells

This field specifies whether OTDOA assistance data is requested for eNodeBs, Home eNodeBs, or both. A one value at the bit position means requested.

## 6.5.2.4 OTDOA Location Information

## OMA-LPPe-OTDOA-ProvideLocationInformation

The *OMA-LPPe-OTDOA-ProvideLocationInformation* is used to provide OTDOA-based position estimate (UE-based). It may also be used to provide UE-based OTDOA positioning specific error reason. The actual location estimate is provided in the LPP proper (CommonIEsProvideLocationInformation).

## 6.5.2.5 OTDOA Location Information Elements

## OMA-LPPe-OTDOA-LocationInformation

The IE *OMA-LPPe-OTDOA-LocationInformation* is used by the target device to provide OTDOA location information to the location server. Note that in the event that the target device is unable to calculate a location estimate using UE-based OTDOA, it may still return OTDOA measurements to the server using LPP if permitted by the server in the LPP common IEs in the Request Location Information message.

-- ASN1STOP

# OMA-LPPe-OTDOA-LocationInformation field descriptions

#### systemFrameNumber

This field specifies the SFN for which the location Estimate (provided in the LPP common IEs) is valid.

#### physCellId

This field specifies the physical cell identity of the cell for which the systemFrameNumber is provided.

#### cellGlobalId

This field specifies the ECGI, the globally unique identity of a cell in E-UTRA, of the cell for which the *systemFrameNumber* is provided.

# 6.5.2.6 OTDOA Location Information Request

# OMA-LPPe-OTDOA-RequestLocationInformation

The OMA-LPPe-OTDOA-RequestLocationInformation is used to request OTDOA-based position estimate (UE-based).

```
-- ASN1START

OMA-LPPe-OTDOA-RequestLocationInformation ::= SEQUENCE {
    assistanceAvailability BOOLEAN,
    ...
}

-- ASN1STOP
```

# OMA-LPPe-OTDOA-RequestLocationInformation field descriptions

## assistanceAvailability

This field indicates whether the target device may request additional OTDOA assistance data from the server. TRUE means allowed and FALSE means not allowed.

# 6.5.2.7 OTDOA Capability Information

# OMA-LPPe-OTDOA-ProvideCapabilities

The OMA-LPPe-OTDOA-ProvideCapabilities is used by the target to provide its OTDOA capabilities to the server.

# OMA-LPPe-OTDOA-Provide Capabilites field descriptions

# eNodeB-AD-sup

This field, if present, indicates that the target supports OTDOA assistance data for eNodeBs.

#### home-eNodeB-AD-sup

This field, if present, indicates that the target supports OTDOA assistance data for Home eNodeBs.

# 6.5.2.8 OTDOA Capability Information Request

# OMA-LPPe-OTDOA-RequestCapabilities

The OMA-LPPe-OTDOA-RequestCapabilities is used to request OTDOA capabilities information from the target.

```
-- ASN1START

OMA-LPPe-OTDOA-RequestCapabilities ::= SEQUENCE {
    ...
}

-- ASN1STOP
```

#### 6.5.2.9 OTDOA Error Elements

## – OMA-LPPe-OTDOA-Error

The IE *OMA-LPPe-OTDOA-Error* is used by the location server or target device to provide OTDOA error reasons to the target device or location server, respectively.

# OMA-LPPe-OTDOA-LocationServerErrorCauses

The IE *OMA-LPPe-OTDOA-LocationServerErrorCauses* is used by the location server to provide OTDOA error reasons to the target device.

# OMA-LPPe-OTDOA-TargetDeviceErrorCauses

The IE *OMA-LPPe-OTDOA-TargetDeviceErrorCauses* is used by the target device to provide OTDOA error reasons to the location server.

# 6.5.3 EOTD Positioning

#### 6.5.3.1 EOTD Assistance Data

#### OMA-LPPe-EOTD-ProvideAssistanceData

The IE *OMA-LPPe-EOTD-ProvideAssistanceData* is used to provide assistance for UE-based and UE-assisted EOTD-based methods.

Conditional presence	Explanation	
NotError	The field is mandatory present unless the IE OMA-LPPe-EOTD-ProvideAssistanceData	
	contains an error message.	

OMA-LPPe-EOTD-ProvideAssistanceData field descriptions		
referenceBTS		
This field defines the reference BTS for E-OTD positioning.		
msrAssistDataList		
This field identifies the BTSs that are used for E-OTD positioning.		
systemInfoAssistDataList		
This field identifies the BTSs that are used for E-OTD positioning. This field is used in dedicated mode, packet idle mode,		
packet transfer mode, or dual transfer mode.		
eotdError		
This field provides the E-OTD assistance data error.		

#### 6.5.3.2 EOTD Assistance Data Elements

# OMA-LPPe-EOTD-ReferenceBTSForAssistance

The IE *OMA-LPPe-EOTD-ReferenceBTSForAssistance* is used to define the reference BTS for E-OTD positioning. The RTD and 51 multiframe offset values in the *OMA-LPPe-EOTD-MsrAssistDataList* IE and in the *OMA-LPPe-EOTD-SystemInfoAssistDataList* are calculated relative to the BTS indicated in this element.

Inclusion of this parameter is mandatory for E-OTD since it is not possible to reliably default to the current serving BTS for the target, as there is a chance that the server does not know this. If the E-OTD systemInfoAssistDataList in IE OMA-LPPe-EOTD-ProvideAssistData is present, the current serving cell must be the same as reference BTS identified in this element.

Conditional presence	Explanation	
UE-based	The field is mandatory present if the assistance is for UE-based E-OTD, otherwise it is not	
	present.	

OMA-LPPe-EOTD-ReferenceBTSForAssistance field descriptions	
bsicAndCarrier	
This field includes the BSIC and BCCH of the reference BTS.	
timeSlotScheme	
The time slot scheme field indicates the type of transmission scheme the particular BTS is using.	
btsPosition	
In this field, the reference BTS position is given.	

#### OMA-LPPe-EOTD-MsrAssistDataList

This element identifies BTSs that are used for E-OTD measurements. This element helps the UE to make measurements from neighbor BTS (even below decoding level). This element is optional in the E-OTD assistance data. The presence of this element means that the UE should try to measure the E-OTD values between the reference BTS and the BTSs identified in this element.

This element is used to deliver E-OTD measurement assistance data for those BTSs, that are not included in the systemInfoAssistDataList of the reference BTS in the IE OMA-LPPe-EOTD-ProvideAssistanceData, if necessary.

The RTD and 51 multiframe offset values are calculated relative to the BTS indicated in the E-OTD Reference BTS in Provide Assistance Data.

```
-- ASN1START
OMA-LPPe-EOTD-MsrAssistDataList ::= SEQUENCE (SIZE (1..15)) OF OMA-LPPe-EOTD-MsrAssistBTS
OMA-LPPe-EOTD-MsrAssistBTS ::= SEOUENCE
   bsicAndCarrier OMA-LPPe-CellNonUniqueIDGERAN, multiFrameOffset OMA-LPPe-EOTD-MultiFrameOffset,
    timeSlotScheme OMA-LPPe-EOTD-TimeSlotScheme,
    roughRTD
                         OMA-LPPe-EOTD-RoughRTD,
    expectedOTD
                          OMA-LPPe-EOTD-ExpectedOTD,
    calcAssistanceBTS OMA-LPPe-EOTD-CalcAssistanceBTS
                                                                 OPTIONAL,
                                                                               --Cond UE-based
-- ASN1STOP
```

Conditional presence	Explanation	
UE-based	The field is mandatory present if the assistance is required for UE-based positioning.	

OMA-LPPe-EOTD-MsrAssistDataList field descriptions

#### bsicAndCarrier

This field includes the BSIC and BCCH of the reference BTS.

#### multiFrameOffset

This field indicates the frame difference between the start of the 51 multiframes frames being transmitted from this BTS and the reference BTS.

#### timeSlotScheme

The time slot scheme field indicates the type of transmission scheme the reference BTS is using.

This field indicates the rough RTD value between this BTS and reference BTS.

#### OMA-LPPe-EOTD-MsrAssistDataList field descriptions

#### *expectedOTD*

This field indicates the OTD value that the target is expected to measure between this BTS and reference BTS in the estimated location of the target.

#### calcAssistanceBTS

This field specifies the coordinates of the neighbour BTSs that are used for E-OTD measurements, and also fine RTD values. This information allows the target to calculate its own location. This IE is used for UE-based E-OTD positioning.

# OMA-LPPe-EOTD-SystemInfoAssistDataList

This element identifies those BTSs in the System Information Neighbor List that are used for E-OTD measurements. This list is sent in the dedicated mode, packet idle mode, packet transfer mode, or dual transfer mode. This element helps the target to make measurements from those neighbour BTSs (even below decoding level). This element is optional. The presence of this element means that the target should use the BTSs identified here to the E-OTD measurements.

The RTD and 51 multiframe offset values are calculated relative to the reference BTS.

```
-- ASN1START
OMA-LPPe-EOTD-SystemInfoAssistDataList ::= SEQUENCE (SIZE (1..32)) OF OMA-LPPe-EOTD-SystemInfoAssistBTS
OMA-LPPe-EOTD-SystemInfoAssistBTS ::= CHOICE{
    notPresent
                         NULT.
    present
                          OMA-LPPe-EOTD-AssistBTSData
OMA-LPPe-EOTD-AssistBTSData ::= SEQUENCE {
                       INTEGER (0..63),
    bsic
    multiFrameOffset OMA-LPPe-EOTD-MultiFrameOffset,
    {\tt timeSlotScheme} \qquad \qquad {\tt OMA-LPPe-EOTD-TimeSlotScheme}\,,
                         OMA-LPPe-EOTD-RoughRTD,
    roughRTD
    roughRTD OMA-LPPe-EOTD-RoughRTD, expectedOTD OMA-LPPe-EOTD-ExpectedOTD
                                                                 OPTIONAL,
    calcAssistanceBTS OMA-LPPe-EOTD-CalcAssistanceBTS
                                                                 OPTIONAL,
                                                                              --Cond UE-based
-- ASN1STOP
```

Conditional presence	Explanation	
UE-based	The field is mandatory present if the assistance is required for UE-based positioning.	

#### OMA-LPPe-EOTD-SystemInfoAssistDataList field descriptions

#### notPresent

This field indicates that assistance data related to the BTS corresponding to the current location in *OMA-LPPe-EOTD-SystemInfoAssistDataList* is not present.

## present

This field contains the assistance data related to the BTS corresponding to the current location in *OMA-LPPe-EOTD-SystemInfoAssistDataList*.

#### bsic

This field indicates the BSIC (Base Station Identity Code) of the particular BTS.

#### multiFrameOffset

This field indicates the frame difference between the start of the 51 multiframes frames being transmitted from this BTS and the reference BTS.

# time Slot Scheme

The time slot scheme field indicates the type of transmission scheme the reference BTS is using.

#### roughRTD

This field indicates the rough RTD value between this BTS and reference BTS.

#### OMA-LPPe-EOTD-SystemInfoAssistDataList field descriptions

#### *expectedOTD*

This field indicates the OTD value that UE is expected to measure between this BTS and reference BTS in its current estimated location.

#### calcAssistanceBTS

This field specifies the coordinates of neighbour BTSs that are used for E-OTD measurements, and also fine RTD values. This information allows the UE to calculate its own location. This field is used in UE-based E-OTD positioning.

#### OMA-LPPe-EOTD-CalcAssistanceBTS

The *OMA-LPPe-EOTD-CalcAssistanceBTS* tells the coordinates of neighbour BTSs that are used for E-OTD measurements, and also fine RTD values. This information allows the target to calculate its own location.

```
-- ASN1START
OMA-LPPe-EOTD-CalcAssistanceBTS ::= SEQUENCE {
                 OMA-LPPe-EOTD-FineRTD,
    fineRTD
   relativePos
                       OMA-LPPe-EOTD-relativePos,
OMA-LPPe-EOTD-relativePos ::= SEQUENCE {
   {\tt relativeNorth} \qquad {\tt OMA-LPPe-EOTD-RelDistance},
   relativeEast
                       OMA-LPPe-EOTD-RelDistance,
   relativeAlt
                       OMA-LPPe-EOTD-RelativeAlt
                                                         OPTIONAL,
OMA-LPPe-EOTD-FineRTD ::= INTEGER(0..255)
OMA-LPPe-EOTD-RelDistance ::= INTEGER(-200000..200000)
OMA-LPPe-EOTD-RelativeAlt ::= INTEGER(-4000..4000)
-- ASN1STOP
```

# OMA-LPPe-EOTD-CalcAssistanceBTS field descriptions

## fineRTD

This field indicates the fine RTD value between this BTS and reference BTS. It provides the 1/256 bit duration resolution to the value expressed in the corresponding Rough RTD field. This RTD value is the RTD value of TS0s (i.e. the difference in starting of TS0), not only the RTD between starts of bursts. The RTD is defined as  $T_{BTS}$  -  $T_{Ref}$ , where  $T_{BTS}$  is the time of the start of TS0 in the BTS in question, and  $T_{Ref}$  is the time of the start of the TS0 in the reference BTS.

Scale factor 1/256 GSM bits. Range [0..1-2<sup>-8</sup>] GSM bits.

#### relativePos

This field specifies the position of the cell with respect to the reference cell.

#### relativeNorth

This field indicates the distance of the neighbour BTS from the reference BTS in North (negative values mean South) direction. The used reference ellipsoid is WGS 84 ellipsoid.

Scale factor 0.03/3600 degrees, range [-6000..6000] 1/3600 degrees.

#### relativeEast

This field indicates the distance of the neighbour BTS from the reference BTS in East (negative values mean West) direction. The used reference ellipsoid is WGS 84 ellipsoid.

Scale factor 0.03/3600 degrees, range [-6000..6000] 1/3600 degrees.

#### relativeAlt

This field indicates the altitude of the neighbor BTS relative to the reference BTS in meters. This field is optional. Scale factor 1 m, range [-4000, 4000] meters.

# 6.5.3.3 EOTD Assistance Data Request

# OMA-LPPe-EOTD-RequestAssistanceData

The *OMA-LPPe-EOTD-RequestAssistanceData* is used to request assistance for UE-based and UE-assisted EOTD-based methods.

```
-- ASN1START

OMA-LPPe-EOTD-RequestAssistanceData ::= SEQUENCE {
    eotdAssistanceReq     BIT STRING { ueAssisted (0), ueBased (1) },
    ...
}

-- ASN1STOP
```

#### OMA-LPPe-EOTD-RequestAssistanceData field descriptions

#### eotdAssistanceReq

This field specifies, which kind of assistance data is requested for.

If bit 0 is set, assistance for UE-assisted E-OTD positioning is requested.

If bit 1 is set, assistance for UE-based E-OTD positioning is requested.

#### 6.5.3.4 EOTD Location Information

#### OMA-LPPe-EOTD-ProvideLocationInformation

The purpose of the *OMA-LPPe-EOTD-ProvideLocationInformation* element is to provide OTD measurements of signals sent from the reference and neighbor base stations. The length of this element depends on the number of neighbor cells for which OTD measurements have been collected. BTSs which cannot be measured or whose measurements are excessively inaccurate need not be reported. The target may include measurements for other BTSs not given in the assistance data by the server.

# 6.5.3.5 EOTD Location Information Elements

# OMA-LPPe-EOTD-MsrElement

The OMA-LPPe-EOTD-MsrElement consists of the EOTD location information measurements provided by the target to the server.

-- ASN1STOP

## OMA-LPPe-EOTD-MsrElement field descriptions

#### refFrameNumber

This field indicates the frame number of the last measured burst from the reference BTS modulo 42432. This information can be used as a time stamp for the measurements.

Scale factor 1 frame.

#### referenceTimeSlot

Reference Time Slot indicates the time slot modulo 4 relative to which the target reports the reference BTS measurements.

NOTE: If target does not know timeslot scheme, the target reports the used timeslot. Target can only report results based on one time slot (N) or two time slots (N and N+4). If the target knows the timeslot scheme, it can make measurements from several timeslots and reports that the used timeslot is zero (and makes correction).

#### toaMeasurementsOfRef

This field consists of reference quality and number of measurements.

#### stdResolution

Std Resolution field includes the resolution used in Reference Quality field and Std of EOTD Measurements field. Encoding on 2 bits as follows:

'00'	10 meters;
'01'	20 meters;
'10'	30 meters;
'11'	Reserved

#### taCorrection

This field indicates the estimate of the time difference between the moment that the target uses to adjust its internal timing for reception and transmission (e.g. corresponding to maximum energy) and the estimate of the reception of the first arriving component from the serving BTS. This value can be used as a correction by the server to the Timing Advance (TA) value when the distance between the target and the serving BTS is estimated based on TA.

The value *TACorrection* in this field corresponds to the TA Correction in bit periods as follows:

TA Correction in bit periods = TACorrection/64 -8.

Scale factor 1/64 bit period, range [-8..+7] bit periods.

Negative TA Correction in bits indicates that the first signal component from the serving BTS is estimated to arrive before the moment used for communication.

#### otd-FirstSetMsrs

Measured neighbors in OTD measurements.

#### refQuality

Reference Quality field includes the standard deviation of the TOA measurements from the reference BTS with respect to  $T_{Ref}$  (where  $T_{Ref}$  is the time of arrival of signal from the reference BTS used to calculate the OTD values). This field is optional. The Reference Quality field can be used to evaluate the reliability of E-OTD measurements in the server and in weighting of the E-OTD values in the location calculation.

Following linear 5 bit encoding is used:

```
'00000' 0 - (R*1-1) meters;

'00001' R*1 - (R*2-1) meters;

'00010' R*2 - (R*3-1) meters;

...
'11111' R*31 meters or more.
```

where R is the resolution defined by Std Resolution field. For example, if R=20 meters, corresponding values are 0-19 meters, 20-39 meters, 40-59 meters,  $\dots$ , 620+ meters.

#### OMA-LPPe-EOTD-MsrElement field descriptions

#### numOfMeasurements

Number of Measurements for the Reference Quality field is used together with Reference Quality to define quality of the reference base site TOA. The field indicates how many measurements have been used in the target to define the standard deviation of the measurements. The following 3 bit encoding is used:

```
'000':
                   2-4:
'001':
                   5-9:
'010':
                   10-14
'011':
                   15-24:
'100':
                   25-34:
'101':
                   35-44;
'110':
                   45-54;
'111':
                   55 or more.
```

#### OMA-LPPe-EOTD-MeasurementWithID

The OMA-LPPe-EOTD-MeasurementWithID defines the EOTD measurement for BTS with known ID.

```
-- ASN1START
OMA-LPPe-EOTD-MeasurementWithID ::= SEQUENCE {
   neighborIdentity OMA-LPPe-EOTD-NeighborIdentity,
   nborTimeSlot
                          OMA-LPPe-EOTD-ModuloTimeSlot,
   eotdQuality
                           OMA-LPPe-EOTD-EOTDQuality,
                          OMA-LPPe-EOTD-OTDValue,
   otdValue
OMA-LPPe-EOTD-NeighborIdentity ::= CHOICE {
   bsicAndCarrier OMA-LPPe-CellNonUniqueIDGERAN,
                       OMA-LPPe-EOTD-CellID,
   multiFrameCarrier OMA-LPPe-EOTD-MultiFrameCarrier,
   requestIndex OMA-LPPe-EOTD-RequestIndex, systemInfoIndex OMA-LPPe-EOTD-SystemInfoInd
                       OMA-LPPe-EOTD-SystemInfoIndex,
   ciAndLac
                       OMA-LPPe-CellLocalIdGERAN,
OMA-LPPe-EOTD-EOTDQuality ::= SEQUENCE {
   nbrOfMeasurements
                               BIT STRING(SIZE(3)),
    stdOfEOTD
                                BIT STRING(SIZE(5)),
OMA-LPPe-EOTD-OTDValue ::= INTEGER (0..39999)
OMA-LPPe-EOTD-CellID ::= INTEGER (0..65535)
OMA-LPPe-EOTD-RequestIndex ::= INTEGER (1..16)
OMA-LPPe-EOTD-SystemInfoIndex ::= INTEGER (1..32)
OMA-LPPe-EOTD-MultiFrameCarrier ::= SEQUENCE {
                    OMA-LPPe-EOTD-BCCHCarrier,
   bcchCarrier
                       OMA-LPPe-EOTD-MultiFrameOffset,
   multiFrameOffset
OMA-LPPe-EOTD-BCCHCarrier ::= INTEGER (0..1023)
-- ASN1STOP
```

#### OMA-LPPe-EOTD-MeasurementWithID field descriptions

#### neighborIdentity

This field identifies the neighbour cell.

#### nborTimeSlot

Neighbor Time Slot indicates the time slot modulo 4 relative to which the UE reports the neighbor BTS measurements.

NOTE: If the UE does not know the timeslot scheme, the target reports the used timeslot. Target can only report a result based on one time slot (N) or two time slots (N and N+4). If the target knows the timeslot scheme, the target can make measurements from several timeslots and reports that the used timeslot is zero (and makes the correction).

#### eotdOuality

This field includes the number of measurements and the standard deviation of EOTD measurements.

#### otdValue

This field indicates the measured OTD value between the receptions of signals from the reference and the neighbour BTS. The OTD is defined as  $T_{Nbor}$  -  $T_{Ref}$  (modulo burst length) where  $T_{Nbor}$  is the time of arrival of signal from the neighbour BTS, and  $T_{Ref}$  is the time of arrival of signal from the reference BTS.

The scale factor is 1/256 GSM bits. Range [0..156.2461] GSM bits.

#### **bsicAndCarrier**

Cell identity is specified using BSIC and BCCH carrier.

ci

Cell identity is told using CI, and the LAC is the same as the current serving BTS.

#### multiFrameCarrier

Cell identity is specified using 51 Multiframe offset and BCCH carrier.

#### requestIndex

Cell identity is specified using an index referring to the BTS listed in the assistance data component *OMA-LPPe-EOTD-MsrAssistdDataList*.

#### systemInfoIndex

Cell identity is specified using an index referring to the BTS listed in the BCCH allocation list of the serving BTS, *OMA-LPPe-EOTD-SystemInfoAssistDataList* component of assistance data. This type of neighbor identity shall not be used by the target unless it has received the "E-OTD Measurement Assistance Data for System Information List Element" from the server for this cell.

#### ciAndLac

Cell identity is specified using CI and the LAC.

#### *nbrOfMeasurements*

Number of Measurements field is used together with Std of EOTD Measurements field to define quality of a reported EOTD measurement. The field indicates how many EOTD measurements have been used in the target to define the standard deviation of these measurements. The following 3 bit encoding is used.

```
'000': 2-4;

'001': 5-9;

'010': 10-14;

'011': 15-24;

'100': 25-34;

'101': 35-44;

'110': 45-54;

'111': 55 or more.
```

## OMA-LPPe-EOTD-MeasurementWithID field descriptions

#### stdOfEOTD

Std of EOTD Measurements field includes standard deviation of EOTD measurements. It can be used to evaluate the reliability of EOTD measurements in the server and in weighting of the OTD values in location calculation.

Following linear 5 bit encoding is used:

```
'00000' 0 - (R*1-1) meters;

'00001' R*1 - (R*2-1) meters;

'00010' R*2 - (R*3-1) meters;

...

'11111' R*31 meters or more.
```

where R is the resolution defined by Std Resolution field. For example, if R=20 meters, corresponding values are 0-19 meters, 20-39 meters, 40-59 meters, ..., 620+ meters.

## multiFrameOffset

This field indicates the frame difference between the start of the 51 multiframes frames arriving from this BTS and the reference BTS. The multiframe offset is defined as  $T_{BTS}$  -  $T_{Ref}$ , where  $T_{BTS}$  is the time of the start of the 51 multiframe in the BTS in question, and  $T_{Ref}$  is the time of the start of the 51 multiframe in the reference BTS.

The scale factor is 1 frame.

# 6.5.3.6 EOTD Location Information Request

# OMA-LPPe-EOTD-RequestLocationInformation

The OMA-LPPe-EOTD-RequestLocationInformation is used to request EOTD-based position estimate (UE-based) and measurements (UE-assisted).

```
-- ASN1START

OMA-LPPe-EOTD-RequestLocationInformation ::= SEQUENCE {
...
}

-- ASN1STOP
```

# 6.5.3.7 **EOTD Capability Information**

## OMA-LPPe-EOTD-ProvideCapabilities

The OMA-LPPe-EOTD-ProvideCapabilites is used by the target to provide its EOTD capabilities to the server.

```
-- ASN1START

OMA-LPPe-EOTD-ProvideCapabilities ::= SEQUENCE {
    eotdSupport BIT STRING{ ueBased(0), ueAssisted(1) },
    ...
}

-- ASN1STOP
```

# 6.5.3.8 EOTD Capability Information Request

## OMA-LPPe-EOTD-RequestCapabilities

The OMA-LPPe-EOTD-RequestCapabilities is used to request EOTD capabilities information from the target.

```
-- ASN1START

OMA-LPPe-EOTD-RequestCapabilities ::= SEQUENCE {
    ...
}

-- ASN1STOP
```

# 6.5.3.9 EOTD Error Elements

### OMA-LPPe-EOTD-Error

The *OMA-LPPe-EOTD-Errors* is used by the location server or target device to provide E-OTD error reasons to the target device or location server, respectively.

# OMA-LPPe-EOTD-LocationServerErrorCauses

The *OMA-LPPe-EOTD-LocationServerErrorCauses* is used by the location server to provide E-OTD error reasons to the target device.

# OMA-LPPe-EOTD-TargetDeviceErrorCauses

The OMA-LPPe-EOTD-TargetDeviceErrorCauses is used by the target device to provide E-OTD error reasons to the location server.

# 6.5.3.10 EOTD Common Information

### OMA-LPPe-EOTD-TimeSlotScheme

```
-- ASN1START

OMA-LPPe-EOTD-TimeSlotScheme ::= ENUMERATED {
   equalLength (0),
   variousLength (1)
}

-- ASN1STOP
```

## OMA-LPPe-EOTD-TimeSlotScheme field descriptions

#### OMA-LPPe-EOTD-TimeSlotScheme

The time slot scheme field indicates the type of transmission scheme the reference BTS is using. If the target measures BTSs signals from time slots other than 0 or 4 and the target is informed about the burst length schemes used by BTSs, the target can compensate for the possible error. (This is necessary if the target averages bursts from different time slots, and the BTS uses varying lengths of bursts.)

0' =all time slots are 156,25 bits long.

'1' = time slots 0 and 4 are 157 bits long and other time slots are 156 bits long.

#### OMA-LPPe-EOTD-MultiFrameOffset

```
-- ASN1START

OMA-LPPe-EOTD-MultiFrameOffset ::= INTEGER (0..51)

-- ASN1STOP
```

### OMA-LPPe-EOTD-MultiFrameOffset field descriptions

## OMA-LPPe-EOTD-MultiFrameOffset

This field indicates the frame difference between the start of the 51 multiframes frames being transmitted from this BTS and the reference BTS. The multiframe offset is defined as  $T_{BTS}$  -  $T_{Ref}$ , where  $T_{BTS}$  is the time of the start of the 51 multiframe in the BTS in question, and  $T_{Ref}$  is the time of the start of the 51 multiframe in the reference BTS. This field is mandatory. Multiframe Offset may be used to calculate the Expected Multiframe Offset (the Multiframe Offset value that the target is expected to measure between this BTS and reference BTS in its current estimated location).

Expected Multiframe Offset = (Multiframe Offset + Adjustment) modulo 51

Adjustment = 1 if Rough RTD - Expected OTD >= 850

Adjustment = -1 if Rough RTD - Expected OTD =< -850

Adjustment = 0 if -400 = < Rough RTD - Expected OTD = < 400

If the Rough RTD - Expected OTD is not within any of the ranges above, an error has occurred and the Expected OTD should be ignored and no Expected Multiframe Offset can be calculated.

Usable range of Multiframe Offset value is 0 - 50. The Multiframe Offset value 51 shall not be encoded by the transmitting entity and shall be treated by the receiving entity as 0.

## OMA-LPPe-EOTD-RoughRTD

```
-- ASN1START

OMA-LPPe-EOTD-RoughRTD ::= INTEGER (0..1250)

-- ASN1STOP
```

## OMA-LPPe-EOTD-RoughRTD field descriptions

#### OMA-LPPe-EOTD-RoughRTD

This field indicates the rough RTD value between this BTS and reference BTS. The used resolution is 1 bit. This RTD value is the RTD value of TS0s (i.e. the difference in starting of TS0), not only the RTD between starts of bursts. The RTD is defined as  $T_{BTS}$  -  $T_{Ref}$ , where  $T_{BTS}$  is the time of the start of TS0 in the BTS in question, and  $T_{Ref}$  is the time of the start of the TS0 in the reference BTS. This field is mandatory.

Usable range of Rough RTD value is 0 - 1249. The Rough RTD value 1250 shall not be encoded by the transmitting entity and shall be treated by the receiving entity as 0.

Accurate RTD values are needed for UE-based E-OTD, i.e. when the target calculates its own position. The scale factor is 1 GSM bit.

# OMA-LPPe-EOTD-ExpectedOTD

### OMA-LPPe-EOTD-ExpectedOTD field descriptions

## expectedOTD

This field indicates the OTD value that the target is expected to measure between this BTS and reference BTS in its current estimated location. The server can estimate target's location roughly e.g. based on serving BTS coordinates, TA, and possibly some other information.

This OTD value is the OTD value of TS0s (i.e. the difference in starting of TS0), not only the OTD between starts of bursts. The OTD is defined as  $T_{BTS}$  -  $T_{Ref}$ , where  $T_{BTS}$  is the time of the start of TS0 in the BTS in question, and  $T_{Ref}$  is the time of the start of the TS0 in the reference BTS. The server shall send this element to the target supporting UE-Assisted or UE-Based E-OTD.

Usable range of Expected OTD value is 0 - 1249. The Expected OTD value 1250 shall not be encoded by the transmitting entity and shall be treated by the receiving entity as 0.

The scale factor is 1 GSM bit.

## expOTDUncertainty

This field indicates the uncertainty in Expected OTD value. The uncertainty is related to server's estimation of target's location. The uncertainty defines following search window for the target, which window the target can use to speed up the OTD measurements:

Expected OTD - Uncertainty < measured OTD < Expected OTD + Uncertainty.

### Range is 0 - 7 with following encoding:

```
'0'
                   0 < \text{uncertainty} \le 2 \text{ bits};
'1'
                   2 < uncertainty <= 4 bits;
'2'
                   4 < uncertainty <= 8 bits;
'3'
                   8 < uncertainty <= 12 bits;
'4'
                    12 < uncertainty <= 16 bits;
'5'
                    16 < uncertainty <= 22 bits;
'6'
                   22 < uncertainty <= 30 bits;
'7'
                   uncertainty > 30 bits.
```

NOTE: If uncertainty in UE's location is x bits, uncertainty in Expected OTD is 2\*x (in the worst case). When the uncertainty is given with value '7' no upper bound exists for the uncertainty.

### OMA-LPPe-EOTD-ModuloTimeSlot

```
-- ASN1START

OMA-LPPe-EOTD-ModuloTimeSlot ::= INTEGER(0..3)

-- ASN1STOP
```

# OMA-LPPe-EOTD-ModuloTimeSlot field descriptions

#### OMA-LPPe-EOTD-ModuloTimeSlot

This field indicates the time slot modulo 4.

# 6.5.4 OTDOA-UTRA Positioning

## 6.5.4.1 OTDOA-UTRA Assistance Data

# OMA-LPPe-OTDOA-UTRA-ProvideAssistanceData

The OMA-LPPe-OTDOA-UTRA-ProvideAssistanceData is used to provide assistance for UE-based and UE-assisted OTDOA-UTRA -based methods.

# OMA-LPPe-OTDOA-UTRA-ProvideAssistanceData field descriptions

# reference Cell Info

This field defines the reference cell information.

### neighborCellList

This field lists the neighbor cells.

#### otdoaUtraError

This field provides the OTDOA-UTRA assistance data error.

#### 6.5.4.2 OTDOA-UTRA Assistance Data Elements

# OMA-LPPe-OTDOA-UTRA-ReferenceCellInfo

The OMA-LPPe-OTDOA-UTRA-ReferenceCellInfo information element contains the data related to the reference cell.

```
-- ASN1START
OMA-LPPe-OTDOA-UTRA-ReferenceCellInfo ::= SEQUENCE {
                             INTEGER(0..4095)
                                                           OPTIONAL,
    modeSpecificInfo CHOICE {
                             SEQUENCE {
            primaryCPICH-info
                                          OMA-LPPe-OTDOA-UTRA-PrimaryCPICH-Info
        tdd
                             SEQUENCE {
            cellAndChannelIdentity
                                          OMA-LPPe-OTDOA-UTRA-CellAndChannelIdentity
    frequencyInfo OMA-LPPe-UTRA-FrequencyInfo refPosAssist OMA-LPPe-OTDOA-UTRA-RefPosAs
                                                                       OPTIONAL,
                             OMA-LPPe-OTDOA-UTRA-RefPosAssist
    refPosAssist
                                                                       OPTIONAL,
                                                                                    --Cond UE-based
    ipdl-parameters
                             OMA-LPPe-OTDOA-UTRA-IPDL-Parameters
                                                                        OPTIONAL,
```

Conditional presence	Explanation
UE-based	The field is mandatory present if UE-based OTDOA positioning is used.

# OMA-LPPe-OTDOA-UTRA-ReferenceCellInfo field descriptions

## sfn

Time stamp (SFN of Reference Cell) of the SFN-SFN relative time differences and SFN-SFN drift rates. Included if any SFN-SFN drift value is included in IE *OMA-LPPe-OTDOA-UTRA-NeighborCellInfo*.

## primaryCPICH-info

Primary scrambling code for FDD.

#### cellAndChannelIdentity

Identifies the channel to be measured on (TDD).

## frequencyInfo

Default value is the existing value of frequency information.

#### refPosAssist

This field contains the information related to the reference cell, needed for the UE-based OTDOA positioning.

#### ipdl-parameters

If this element is not included there are no idle periods present.

#### cellPosition

Defines the reference cell antenna position.

#### roundTripTime

Round trip time in chips.

Scale factor 0.0625 chips.

The actual value of the round-trip-time is given by: RTT = IE value \* 0.0625 + 876 chips.

#### roundTripTimeExtension

Round trip time extension in chips. Default =0.

Round trip time = IE "roundTripTime" + IE "roundTripTimeExtension"

Scale factor 0.0625 chips.

Range [0..4392.125] chips.

# OMA-LPPe-OTDOA-UTRA-NeighborCellList

The *OMA-LPPe-OTDOA-UTRA-NeighborCellList* IE lists the neighbor cell information.

```
SEQUENCE {
       tdd
           cellAndChannelIdentity
                                       OMA-LPPe-OTDOA-UTRA-CellAndChannelIdentity
       },
   frequencyInfo
                                   OMA-LPPe-UTRA-FrequencyInfo
                                                                                   OPTIONAL,
   ipdl-parameters
                                   OMA-LPPe-OTDOA-UTRA-IPDL-Parameters
                                                                                   OPTIONAL,
   sfn-SFN-relTimeDifference
                                  OMA-LPPe-OTDOA-UTRA-SFN-SFN-RelTimeDifferencel,
   sfn-offsetValidity
                                  OMA-LPPe-OTDOA-UTRA-SFN-OffsetValidity
                                                                                   OPTIONAL,
   sfn-SFN-drift
                                   OMA-LPPe-OTDOA-UTRA-SFN-SFN-Drift
                                                                                   OPTIONAL,
   searchWindowSize
                                   OMA-LPPe-OTDOA-UTRA-SearchWindowSize,
   positioningAssistance
                                   OMA-LPPe-OTDOA-UTRA-PositioningAssistance OPTIONAL, --Cond UEbased
OMA-LPPe-OTDOA-UTRA-SFN-SFN-RelTimeDifferencel ::= SEQUENCE {
   sfn-offset
                               INTEGER (0..4095),
   sfn-sfn-relTimeDifference
                              INTEGER (0..38399)
OMA-LPPe-OTDOA-UTRA-PositioningAssistance ::= SEQUENCE {
   relativeNorth
                               INTEGER (-20000..20000),
   relativeEast
                              INTEGER (-20000..20000),
   relativeAltitude
                              INTEGER (-4000..4000)
                                                                   OPTIONAL,
   fineSFN-SFN
                               OMA-LPPe-OTDOA-UTRA-fineSFN-SFN,
                              INTEGER (0..32766)
   roundTripTime
                                                                   OPTIONAL,
   roundTripTimeExtension INTEGER (0..70274)
                                                                   OPTIONAL,
                   INTEGER ::= 32
utra-maxCellMeas
OMA-LPPe-OTDOA-UTRA-SFN-OffsetValidity ::= ENUMERATED { false }
OMA-LPPe-OTDOA-UTRA-SFN-SFN-Drift ::= ENUMERATED {
           sfnsfndrift0, sfnsfndrift1, sfnsfndrift2,
           sfnsfndrift3, sfnsfndrift4, sfnsfndrift5,
           sfnsfndrift8, sfnsfndrift10, sfnsfndrift15,
           sfnsfndrift25, sfnsfndrift35, sfnsfndrift50,
           sfnsfndrift65, sfnsfndrift80, sfnsfndrift100,
           sfnsfndrift-1, sfnsfndrift-2, sfnsfndrift-3,
           sfnsfndrift-4, sfnsfndrift-5, sfnsfndrift-8,
           sfnsfndrift-10, sfnsfndrift-15, sfnsfndrift-25,
           sfnsfndrift-35, sfnsfndrift-50, sfnsfndrift-65,
           sfnsfndrift-80, sfnsfndrift-100,
OMA-LPPe-OTDOA-UTRA-SearchWindowSize ::= ENUMERATED { c20, c40, c80, c160, c320,
                                                    c640, c1280, moreThan1280, ... }
OMA-LPPe-OTDOA-UTRA-fineSFN-SFN ::= INTEGER (0..15)
-- ASN1STOP
```

Conditional presence	Explanation
UEbased	The field is mandatory present if the UE-based OTDOA positioning is used. Otherwise it is
	not present.

OMA-LPPe-OTDOA-UTRA-NeighborCellList field descriptions	
primaryCPICH-info	
Primary scrambling code for FDD.	
cellAndChannelIdentity	
Identifies the channel to be measured on for TDD.	
frequencyInfo	
Default value is the existing value of frequency information.	
ipdl-parameters	
If this element is not included there are no idle periods present.	

## OMA-LPPe-OTDOA-UTRA-NeighborCellList field descriptions

#### sfn-SFN-relTimeDifference

Consists of SFN offset and SFN-SFN relative time difference.

# sfn-offsetValidity

Absence of this element means SFN offset is valid. FALSE means SFN offset is not valid.

#### sfn-sfn-drift

Drift value in 1/256 chips per second.

#### searchWindowSize

Search window size in chips. If the value is X then the expected SFN-SFN observed time difference is in the range [RTD-X, RTD+X] where RTD is the value of the field SFN-SFN relative time difference.

## positioningAssistance

This field contains the information related to the neighbor cell, needed for the UE-based OTDOA positioning.

### sfnOffset

Define SFNref as the system frame number of the reference cell. Let the system frame number of the neighbour cell be SFNnc. Then SFNnc=SFNref-SFNoffset modulo 4096.

# sfn-sfnRelTimeDifference

Gives the relative timing compared to the reference cell. Equal to floor ( $(Tnc - Tref)*(3.84*10^6)$ ). In chips, Tnc = the time of beginning of a system frame from the neighbour cell, Tref = the time of beginning of a system frame from the reference cell.

#### relativeNorth

Relative position compared to reference cell.

Scale factor 0.03/3600 degrees, range [-600..600] 1/3600 degrees.

#### relativeEast

Relative position compared to reference cell.

Scale factor 0.03/3600 degrees, range [-600..600] 1/3600 degrees.

#### relativeAltitude

Relative altitude compared to reference cell.

Scale factor 1m, range [-4000..4000] meters

#### fineSFN-SFN

Gives finer resolution.

Scale factor 0.0625 chips, range [0..0.9375] chips.

# roundTripTime

Round trip time in chips. Included if cell is in active set.

The round-trip-time may be recovered from the IE value by: RTT = IE value \* 0.0625 + 876 chips.

Scale factor 0.0625 chips, range [876.00..2923.875] chips.

### roundTripTimeExtension

Round trip time extension in chips. Included if cell is in active set. Default =0.

Round trip time = IE "roundTripTime" + IE "roundTripTimeExtension"

Scale factor 0.0625 chips, range [0..4392.125] chips.

# OMA-LPPe-OTDOA-UTRA-IPDL-parameters

The *OMA-LPPe-OTDOA-UTRA-IPDL-parameters* introduces the IPDL parameters. For reference on all the fields, see [25.214] and [25.224].

```
-- ASN1START
OMA-LPPe-OTDOA-UTRA-IPDL-Parameters ::= SEQUENCE {
   modeSpecificInfo CHOICE {
       fdd
                           SEQUENCE {
           ip-spacing
                                  OMA-LPPe-OTDOA-UTRA-IP-Spacing,
           ip-length
                                   OMA-LPPe-OTDOA-UTRA-IP-Length,
           ip-Offset
                                  INTEGER (0..9),
                                  INTEGER (0..63),
           seed
           burstModeParameters OMA-LPPe-OTDOA-UTRA-BurstModeParameters
                                                                             OPTIONAL
       tdd
                              SEQUENCE {
           ip-spacing-tdd
                                  OMA-LPPe-OTDOA-UTRA-IP-Spacing-TDD,
           ip-slot
                                   INTEGER (0..14),
```

# 6.5.4.3 OTDOA-UTRA Assistance Data Request

# OMA-LPPe-OTDOA-UTRA-RequestAssistanceData

The *OMA-LPPe-OTDOA-UTRA-RequestAssistanceData* is used to request assistance for UE-based and UE-assisted OTDOA-UTRA-based methods.

```
-- ASN1START

OMA-LPPe-OTDOA-UTRA-RequestAssistanceData ::= SEQUENCE {
    otdoaUtraAssistanceReq BIT STRING { ueAssisted (0), ueBased (1) } (SIZE(1..8)),
    ...
}

-- ASN1STOP
```

# OMA-LPPe-OTDOA-UTRA-RequestAssistanceData field descriptions

### otdoaUtraAssistanceReq

If bit 0 is set, assistance for UE-assisted OTDOA-UTRA positioning is requested.

If bit 1 is set, assistance for UE-based OTDOA-UTRA positioning is requested.

#### 6.5.4.4 OTDOA-UTRA Location Information

# OMA-LPPe-OTDOA-UTRA-ProvideLocationInformation

The purpose of the *OMA-LPPe-OTDOA-UTRA-ProvideLocationInformation* element is to provide measurements of signals sent from the reference and neighbor base stations.

Conditional presence	Explanation
UEbased	The field is mandatory present if the UE-based OTDOA positioning is used. Otherwise it is
	not present.

OTDOA-UTRA-ProvideLocatioInformation field descriptions	
otdoaUtraMeasuruement	
This field specifies the UTRA OTDOA measurements.	
otdoaUtraError	
This field specifies the UTRA OTDOA errors.	
timeStampData	
This field specifies the time of the location estimate	

# 6.5.4.5 OTDOA-UTRA Location Information Elements

### OMA-LPPe-OTDOA-UTRA-Measurement

The *OMA-LPPe-OTDOA-UTRA-Measurement* consists of the OTDOA-UTRA location information measurements provided by the target to the server.

```
-- ASN1START
OMA-LPPe-OTDOA-UTRA-Measurement ::= SEQUENCE {
                         INTEGER (0..4095),
   modeSpecificInfoMeas
                          CHOICE {
                               SEQUENCE {
       fdd
           referenceCellIdentity
                                               OMA-LPPe-OTDOA-UTRA-PrimaryCPICH-Info,
           ue-RX-TX-TimeDifferenceType2Info
                                              OMA-LPPe-OTDOA-UTRA-UE-RX-TX-TimeDifferenceType2Info,
       tdd
                               SEQUENCE {
           cellAndChannelIdentity
                                               OMA-LPPe-OTDOA-UTRA-CellAndChannelIdentity,
   neighborList
                           OMA-LPPe-OTDOA-UTRA-NeighborList
                                                                   OPTIONAL,
OMA-LPPe-OTDOA-UTRA-UE-RX-TX-TimeDifferenceType2Info ::= SEQUENCE {
   ue-RX-TX-timeDifferenceType2 OMA-LPPe-OTDOA-UTRA-TimeDifferenceType2,
   neighborQuality
                                       OMA-LPPe-OTDOA-UTRA-NeighborQuality
```

```
OMA-LPPe-OTDOA-UTRA-TimeDifferenceType2 ::= INTEGER(0..8191)
OMA-LPPe-OTDOA-UTRA-NeighborList ::= SEQUENCE (SIZE (1..utra-maxCellMeas)) OF
                                        OMA-LPPe-OTDOA-UTRA-Neighbor
OMA-LPPe-OTDOA-UTRA-Neighbor ::= SEQUENCE {
   modeSpecificInfo CHOICE {
       fdd
                         SEQUENCE {
           neighborIdentity
                                            OMA-LPPe-OTDOA-UTRA-PrimaryCPICH-Info
           ue-RX-TX-timeDifferenceType2Info
                             OMA-LPPe-OTDOA-UTRA-UE-RX-TX-TimeDifferenceType2Info
                                                                                  OPTIONAL.
       tdd.
                         SEQUENCE {
           cellAndChannelIdentity
                                     OMA-LPPe-OTDOA-UTRA-CellAndChannelIdentity OPTIONAL,
           uarfcn
                                     ARFCN-ValueUTRA
                                                                              OPTIONAL.
   OMA-LPPe-OTDOA-UTRA-NeighborQuality ::= SEQUENCE {
              OMA-LPPe-OTDOA-UTRA-Quality,
   quality
OMA-LPPe-OTDOA-UTRA-SFN-SFN-ObsTimeDifference2 ::= INTEGER (0..65535)
OMA-LPPe-OTDOA-UTRA-Quality ::= SEQUENCE {
                             BIT STRING (SIZE (2)),
   stdResolution
   numberOfOTDOA-Measurements BIT STRING (SIZE (3)), stdOfOTDOA-Measurements BIT STRING (SIZE (5)),
                                BIT STRING (SIZE (3)),
-- ASN1STOP
```

### OMA-LPPe-OTDOA-UTRA-Measurement field descriptions

#### sfn

SFN during which the last measurement was performed.

### modeSpecificInfoMeas

This field contains TDD- and FDD- specific information.

#### referenceCellIdentity

Identifies reference cell.

#### ue-RX-TX-TimeDifferenceType2Info

The difference in time between the uplink and downlink and the quality of measurements.

## *cellAndChannelIdentity*

Identifies the channel to be measured.

#### neighborList

Lists the neighbor cell measurements.

### ue-RX-TX-TimeDifferenceType2

The difference in time between the UE uplink DPCCH/DPDCH frame transmission and the first detected path (in time), of the downlink DPCH or F-DPCH frame from the measured radio link.

#### neighborQuality

Quality of the SFN-SFN observed time difference type 2 measurement from the reference cell.

### modeSpecificInfo

This field contains TDD- and FDD- specific information.

#### neighborIdentity

Identifies neighbour cell.

#### sfn-sfn-ObsTimeDifference2

This field specifies the timing relative to the reference cell. For further information see [25.214] and [25.224]

### OMA-LPPe-OTDOA-UTRA-Measurement field descriptions

# quality

Specifies standard deviation and resolution of standard deviation of the measurements and number of measurements.

#### stdResolution

Std Resolution field includes the resolution used in Std of OTDOA Measurements field. Encoding on two bits as follows:

'00' 10 meters

'01' 20 meters

'10' 30 meters

'11' Reserved

#### numberOfOTDOA-Measurements

This field indicates how many OTDOA measurements have been used in the UE to determine the sample standard deviation of the measurements. Following 3 bit encoding is used:

```
'001' 5-9
'002' 10-14
'011' 15-24
'100' 25-34
'101' 35-44
'110' 45-54
'111' 55 or more
```

#### Special case:

'000': In this case the field 'Std of OTDOA measurements' contains the std of the reported SFN-SFN otd value =  $sqrt(E[(x-\mu)2])$ , where x is the reported value and  $\mu = E[x]$  is the expectation value (i.e. the true value) of x. This std can be used irrespective of the number of measurements and reporting of the number of measurements is not needed. Also other measurements such as Ec/No or Rx levels can be utilised in this case to evaluate the 'Std of OTDOA measurements'

#### stdOfOTDOA-Measurements

Std of OTDOA Measurements field includes sample standard deviation of OTDOA measurements (when number of measurements is reported in 'Number of OTDOA measurements field') or standard deviation of the reported SFN-SFN otd value =  $sqrt(E[(x-\mu)2])$ , where x is the reported value and  $\mu = E[x]$  is the expectation value (i.e. the true value) of x (when '000' is given in 'Number of OTDOA measurements' field). Following linear 5 bit encoding is used:

```
'00000' 0 - (R*1-1) meters
'00001' R*1 - (R*2-1) meters
'00010' R*2 - (R*3-1) meters
...
'11111' R*31 meters or more
```

where R is the resolution defined by Std Resolution field. E.g. R=20 m corresponds to 0-19 m, 20-39 m,...,620+ m.

# OMA-LPPe-OTDOA-UTRA-TimeStampData

The *OMA-LPPe-OTDOA-UTRA-TimeStampData* consists of the OTDOA-UTRA frame information that can be used to time stamp the position estimate in UE-based case.

### OMA-LPPe-OTDOA-UTRA-TimeStampData field descriptions

sfn

SFN during which the measurement was performed.

utraCellGlobalID

This field identifies the UTRAN cell ID to which the SFN refers to.

frequencyInfo

This field gives information on the frequency.

nonUniqueCellID

This field identifies the primary scrambling code for FDD or cell parameters ID for TDD.

# 6.5.4.6 OTDOA-UTRA Location Information Request

# OMA-LPPe-OTDOA-UTRA-RequestLocationInformation

The *OMA-LPPe-OTDOA-UTRA-RequestLocationInformation* is used to request OTDOA-UTRA-based position estimate (UE-based) and measurements (UE-assisted).

```
-- ASN1START

OMA-LPPe-OTDOA-UTRA-RequestLocationInformation ::= SEQUENCE {
...
}

-- ASN1STOP
```

# 6.5.4.7 OTDOA-UTRA Capability Information

# OMA-LPPe-OTDOA-UTRA-ProvideCapabilities

The OMA-LPPe-OTDOA-UTRA-ProvideCapabilites is used by the target to provide its OTDOA-UTRA capabilities to the server.

# OMA-LPPe-OTDOA-UTRA-ProvideCapabilities field descriptions

# ueBasedSupported

This field indicates whether the UE supports UE based OTDOA (TRUE) or not (FALSE)

### *ueAssistedSupported*

This field indicates whether the UE supports UE assisted OTDOA (TRUE) or not (FALSE)

## ipdlSupported

This field indicates whether the UE supports IPDL (TRUE) or not (FALSE)

# 6.5.4.8 OTDOA-UTRA Capability Information Request

## OMA-LPPe-OTDOA-UTRA-RequestCapabilities

The *OMA-LPPe-OTDOA-UTRA-RequestCapabilities* is used to request OTDOA-UTRA capabilities information from the target.

```
-- ASN1START

OMA-LPPe-OTDOA-UTRA-RequestCapabilities ::= SEQUENCE {
    ...
}

-- ASN1STOP
```

# 6.5.4.9 OTDOA-UTRA Error Elements

## – OMA-LPPe-OTDOA-UTRA-Error

The *OMA-LPPe-OTDOA-UTRA-Errors* is used by the location server or target device to provide OTDOA-UTRA error reasons to the target device or location server, respectively.

# OMA-LPPe-OTDOA-UTRA-LocationServerErrorCauses

The *OMA-LPPe-OTDOA-UTRA-LocationServerErrorCauses* is used by the location server to provide OTDOA-UTRA error reasons to the target device.

# OMA-LPPe-OTDOA-UTRA-TargetDeviceErrorCauses

The OMA-LPPe-OTDOA-UTRA-TargetDeviceErrorCauses is used by the target device to provide OTDOA-UTRA error reasons to the location server.

## 6.5.4.10 OTDOA-UTRA Common Elements

# OMA-LPPe-OTDOA-UTRA-PrimaryCPICH-Info

# OMA-LPPe-OTDOA-UTRA-PrimaryScramblingCode

```
-- ASN1START

OMA-LPPe-OTDOA-UTRA-PrimaryScramblingCode ::= INTEGER (0..511)

-- ASN1STOP
```

# OMA-LPPe-OTDOA-UTRA-CellAndChannelldentity

# OMA-LPPe-OTDOA-UTRA-CellAndChannelIdentity field descriptions

#### burstType

Identifies the channel in combination with the midamble shift and slot number. It is not used in 1.28 Mcps TDD and may be set to either value. This IE should be ignored by the receiver for 1.28Mcps TDD.

## midambleShift

This shift, when present, applies to all the HS-PDSCH resources assigned to the target.

#### timeSlot

This IE is present only if no IPDL scheme is configured in the reference cell. Otherwise the slot is defined by the IPDL configuration.

### cellParametersID

Identifies the cell.

# 6.5.5 LTE Enhanced Cell ID Positioning

### 6.5.5.1 LTE ECID Assistance Data

### OMA-LPPe-ECID-LTE-ProvideAssistanceData

The *OMA-LPPe-ECID-LTE-ProvideAssistanceData* is used to provide assistance for UE-based and UE-assisted LTE ECID based methods.

# 6.5.5.2 LTE ECID Assistance Data Elements

### – OMA-LPPe-ECID-LTE-NetworkData

The IE *OMA-LPPe-ECID-LTE-NetworkData* is used by the location server to provide eNodeB and HeNB information for one LTE network as part of LTE ECID assistance data.

```
-- ASN1START
OMA-LPPe-ECID-LTE-NetworkData ::= SEQUENCE {
                          SEQUENCE {
   plmn-Identity
                              mcc
                                      SEQUENCE (SIZE (3)) OF INTEGER (0..9),
                              mnc
                                      SEQUENCE (SIZE (2..3)) OF INTEGER (0..9),
   multiple-PLMNs
                          BOOLEAN,
   reference-location
                          OMA-LPPe-ReferencePoint
                                                    OPTIONAL, --Cond eNBlocations
   ecid-lte-eNodeB-list SEQUENCE (SIZE (1..maxLTEeNBs)) OF OMA-LPPe-ECID-LTE-eNodeBData,
   ecid-lte-HeNB-list
                         SEQUENCE (SIZE (1..maxLTEHeNBs)) OF OMA-LPPe-ECID-LTE-HeNBData OPTIONAL,
maxLTEeNBs INTEGER ::= 32
maxLTEHeNBs INTEGER ::= 128
-- ASN1STOP
```

Conditional presence	Explanation
eNBlocations	The field is mandatory when one or more eNodeB or HeNB locations are provided for the
	network and a default reference point is not provided in LPPe common IEs.

# OMA-LPPe-ECID-LTE-NetworkData field descriptions

# plmn-Identity

This field identifies the PLMN as defined in [23.003]. For a network supporting multiple PLMNs, this field identifies the first listed (i.e. primary) PLMN.

# multiple-PLMNs

This field indicates whether the network supports multiple PLMNs (true) or not (false).

# reference-location

This field specifies an arbitrary reference location for the LTE network. If this field is absent, the reference location is provided by the default reference point in LPPe common IEs.

### 2016 Open Mobile Alliance All Rights Reserved.

### OMA-LPPe-ECID-LTE-NetworkData field descriptions

#### ecid-lte-eNodeB-list

This parameter provides information for one or more eNodeBs belonging to the indicated LTE network. Either ecid-lte-eNodeB-list or ecid-lte-HeNB-list or both shall be included.

### ecid-lte-HeNB-list

This parameter provides information for one or more HeNBs belonging to the indicated LTE network. Either ecid-lte-eNodeB-list or ecid-lte-HeNB-list or both shall be included.

#### OMA-LPPe-ECID-LTE-eNodeBData

The IE *OMA-LPPe-ECID-LTE-eNodeBData* is used by the location server to provide information for one LTE eNodeB or several collocated eNodeBs as part of LTE ECID assistance data.

### OMA-LPPe-ECID-LTE-eNodeBData field descriptions

#### relative-location

This field provides the location and optional uncertainty in location of the antenna of the eNodeB relative to the reference location for the network. For an eNodeB with multiple antennas or a set of collocated eNodeBs, the location can be averaged. This field shall be provided if requested and available.

## ecid-lte-eNodeB-CellData

This field provides information for one or more LTE macro or pico cells sharing a common eNodeB antenna or using antennas in close proximity to one another.

## – OMA-LPPe-ECID-LTE-HeNBData

The IE *OMA-LPPe-ECID-LTE-HeNBData* is used by the location server to provide information for one LTE HeNB as part of LTE ECID assistance data.

## OMA-LPPe-ECID-LTE-HeNBData field descriptions

#### relative-location

This field provides the location and optional uncertainty in location of the antenna of the HeNB relative to the reference location for the network.

### OMA-LPPe-ECID-LTE-HeNBData field descriptions

#### location-reliability

The field provides the reliability R of the HeNB location. The probability that the HeNB location has not changed is given as a percentage. R may be based on historic change or persistence of the HeNB location over a period of time and the time interval since the HeNB location was last provided to or verified by the server. Note that location reliability is distinct from location accuracy and refers to the possibility of an HeNB having been moved to a new location. This field shall be provided if requested and available.

### coverageArea

This parameter provides the coverage area of the HeNB. This parameter shall be provided if requsted and available.

#### ecid-lte-HeNB-CellData

This field provides information for the HeNB femtocell.

### OMA-LPPe-ECID-LTE-CellData

The IE *OMA-LPPe-ECID-LTE-CellData* is used by the location server to provide information for one LTE macro, pico or femto cell as part of LTE ECID assistance data.

```
-- ASN1START
OMA-LPPe-ECID-LTE-CellData ::= SEQUENCE {
                                  INTEGER (0..503)
   physCellId
                                                                 OPTIONAL, --Cond AtLeastOne
                                  BIT STRING (SIZE (28))
   cellIdentity
                                                                  OPTIONAL, --Cond AtLeastOne
                                  ARFCN-ValueEUTRA,
   dl-CarrierFreq
   rs-transmit-power antennaPortConfig
                                  INTEGER (-127..128)
                                                                              OPTIONAL,
                                  ENUMERATED {port1, ports2, ports4, ... }
   antenna-gain
                                   INTEGER (-127..128)
                                                                              OPTIONAL.
   beam-width
                                  INTEGER (1..360)
                                                                              OPTIONAL,
   transmit-direction
                                  INTEGER (0..360)
                                                                              OPTIONAL,
   frequency-accuracy
                                  INTEGER (0..100),
   dl-CarrierFreq-ext
                                  ARFCN-ValueEUTRA-v9a0
                                                         OPTIONAL -- Cond EARFCN-ext
-- ASN1STOP
```

Conditional presence	Explanation
EARFCN-ext	This field is mandatory present if the value of E-UTRA ARFCN is greater than 65535.
	Otherwise this field is not present.
AtLeastOne	At least one of the fields with the condition "AtLeastOne" must be present.

### OMA-LPPe-ECID-LTE-CellData field descriptions

#### physCellId

This field specifies the physical cell identity, as defined in [36.331].

#### cellIdentity

This field defines the identity of the cell within the context of the PLMN as defined in [36.331].

#### dl-CarrierFred

This field specifies the value of E-UTRA ARFCN of the cell as defined in [36.101]. f the value of E-UTRA ARFCN is greater than 65535, this field SHALL be set to 65535.

### dl-CarrierFreq range: (0..65535).

#### rs-transmit-power

This field specifies the downlink reference signal transmit power for the cell in dBm as defined in [36.314]. The RS EPRE can be derived from this as defined in [36.213]. This field shall be provided if requested and available.

#### antennaPortConfig

This field specifies whether 1, 2 or 4 antenna ports are used for downlink cell reference signals. This field shall be provided if requested and available.

## antenna-gain

This field specifies the antenna gain in dBi. This field is applicable to a macro or pico cell only and shall be provided if requested and available.

### 2016 Open Mobile Alliance All Rights Reserved.

### OMA-LPPe-ECID-LTE-CellData field descriptions

#### beam-width

This field specifies the engineered horizontal width of the antenna beam in degrees. This field is applicable to a macro or pico cell only and shall be provided if requested and available.

#### transmit-direction

This field specifies the direction of the center of the main downlink transmission lobe in degrees clockwise from true north (0-359). A value of 360 indicates omnidirectional transmission. This field is applicable to a macro or pico cell only and shall be provided if requested and available.

#### frequency-accuracy

This field specifies the minimum frequency accuracy of the cell in units of 0.005 ppm. A value of zero indicates frequency accuracy is outside the provided range.

### dl-CarrierFreq-Ext

This field specifies the value of E-UTRA ARFCN of the cell as defined in [36.101], if an extended value is used i.e., if the value of E-UTRA ARFCN is > 65535. In this case, this parameter SHALL be sent and set to the value of E-UTRA ARFCN.

*dl-CarrierFreq-Ext* t range: (65536..262143).

# 6.5.5.3 LTE ECID Assistance Data Request

# OMA-LPPe- ECID-LTE-RequestAssistanceData

The *OMA-LPPe- ECID-LTE-RequestAssistanceData* is used to request assistance for UE-based and UE-assisted LTE ECID based methods.

```
-- ASN1START
OMA-LPPe-ECID-LTE-RequestAssistanceData ::= SEQUENCE {
   eNBrequestedAD BIT STRING { bslist
                                                            (0),
                                       bslocation
                                                            (1),
                                       transmit-power
                                                            (2),
                                       antennaPortConfig
                                                            (3),
                                       antenna-gain
                                                            (4).
                                       beam-width
                                                            (5),
                                        transmit-direction
                                                           (6),
                                       frequency-accuracy (7),
                                       non-serving
                                                            (8)
                                                                 (SIZE(1..16)) OPTIONAL,
   heNBrequestedAD
                       BIT STRING {
                                       bslist
                                                            (0),
                                       bslocation
                                                            (1),
                                        locationreliability (2),
                                       transmit-power
                                                            (3),
                                       antennaPortConfig
                                                            (4).
                                       frequency-accuracy (5),
                                                            (6),
                                        coveragearea
                                       non-serving
                                                            (7) } (SIZE(1..16)) OPTIONAL,
 - ASN1STOP
```

# OMA-LPPe-ECID-LTE-RequestAssistanceData field descriptions

#### *eNBrequestedAD*

This parameter specifies the LTE E-CID assistance data requested for eNodeBs associated with macro and pico cells. This is represented by a bit string, with a one-value at the bit position means the particular assistance data is requested; a zero-value means not requested. If this parameter is absent, no assistance data is requested for macro or pico cells. The following assistance data types are included:

bslist: include mandatory eNodeB and cell information

bslocation: include the location of each eNodeB if available

transmit-power: include the downlink transmit power for each cell if available

 $antenna Port Config: include \ the \ antenna \ port \ configuration \ for \ the \ downlink \ RS$ 

antenna-gain: include the antenna gain for each cell if available beam-width: include the beam width for each cell if available

transmit-direction: include the transmit direction for each cell if available

frequency-accuracy: include the frequency accuracy for each cell if available

non-serving: include information for non-serving LTE networks in addition to the serving LTE network (or include information for multiple LTE networks if the serving network is either unknown or not LTE)

### heNBrequestedAD

This parameter specifies the LTE E-CID assistance data requested for HeNBs associated with femto cells. This is represented by a bit string, with a one-value at the bit position means the particular assistance data is requested; a zero-value means not requested. If this parameter is absent, no assistance data is requested for femto cells. The following assistance data types are included:

bslist: include mandatory HeNB and cell information

bslocation: include the location of each HeNB if available

locationreliability: include the reliability of HeNB location if available

transmit-power: include the transmit power for each cell if available

antennaPortConfig: include the antenna port configuration for the downlink RS

frequency-accuracy: include the frequency accuracy for each cell if available

coveragearea: include the coverage area for each HeNB if available

non-serving: include information for non-serving LTE networks in addition to the serving LTE network (or include information for multiple LTE networks if the serving network is either unknown or not LTE)

## 6.5.5.4 LTE ECID Location Information

## OMA-LPPe-ECID-LTE-ProvideLocationInformation

The *OMA-LPPe-ECID-LTE -ProvideLocationInformation* is used to provide ECID measurements (UE-assisted) for LTE access networks at both current and historic times. Assuming the target device supports LPP E-CID measurement reporting, the target device shall use LPP and not LPPe to report LTE E-CID measurements to the server if either of the following conditions apply:

- (a) The server sends an LPP Request Location Information message to the target containing an LPP request for E-CID measurements and the target is served by an LTE network.
- (b) The target sends an unsolicited LPP Provide Location Information message to the server carrying current but not historic E-CID measurements for a serving LTE network and the target is either aware that the server supports LPP E-CID location information or is both not aware of the level of server LPP E-CID support and not aware that the server supports LPPe E-CID location information.

For all other cases of E-CID reporting for LTE, the target shall use LPPe and not LPP.

```
servingFlag BOOLEAN,
...
}
maxLTEECIDSize INTEGER ::= 64
-- ASN1STOP
```

### OMA-LPPe-ECID-LTE-ProvideLocationInformation field descriptions

### ecid-LTE-CombinedLocationInformation

This parameter provides E-CID measurements for one or more LTE access networks at the current time and/or for historic times. This parameter supports part of the Location ID and Multiple Location IDs parameters in SUPL 2.0.

#### ecid-LTE-Error

This parameter provides error information when not all requested LTE E-CID measurements can be reported. This parameter should be included when some but not all requested measurements are reported and shall be included when no requested measurements are reported.

#### relativeTimeStamp

This parameter shall be included for historic LTE E-CID measurements and provides the time of the historic measurements relative to current time in units of 0.01 seconds. If absent, current time is implied which is equivalent to a relativeTimeStamp of zero. Current time refers to the time when the target sends LTE E-CID measurements to the server.

### servingFlag

This parameter indicates whether a set of E-CID measurements were obtained for a serving LTE access network (TRUE) or non-serving LTE access network (FALSE). A target device with multiple radio support may indicate more than one type of serving access network for the same time instant.

### 6.5.5.5 LTE ECID Location Information Elements

# OMA-LPPe-ECID-LTE-LocationInformation

The IE *OMA-LPPe-ECID-LTE-LocationInformation* is used by the target device to provide E-CID measurements for a serving or non-serving LTE network to the server.

## OMA-LPPe-ECID-LTE-LocationInformation field descriptions

# lpp-ECID-SignalMeasurementInformation

This parameter provides E-CID measurements for a serving or non-serving LTE access network.

# 6.5.5.6 LTE ECID Location Information Request

## OMA-LPPe-ECID-LTE-RequestLocationInformation

The OMA-LPPe-ECID-LTE-RequestLocationInformation is used to request ECID measurements (UE-assisted).

```
}
-- ASN1STOP
```

### OMA-LPPe-ECID-LTE-RequestLocationInformation field descriptions

### requestedMeasurements

This field specifies the LTE E-CID measurements requested. This is represented by a bit string, with a one-value at the bit position means the particular measurement is requested; a zero-value means not requested. The following measurement requests can be included.

rsrp: RSRP rsrq: RSRQ

ueRxTx: UE Rx-Tx time difference measurement

non-serving: E-CID measurements for non-serving LTE networks (in addition to a serving LTE network)

historic: historic LTE E-CID measurements (in addition to current measurements)

# 6.5.5.7 LTE ECID Capability Information

# OMA-LPPe-ECID-LTE-ProvideCapabilities

The OMA-LPPe-ECID-LTE-ProvideCapabilities is used by the target to provide its ECID capabilities to the server.

```
-- ASN1START
OMA-LPPe-ECID-LTE-ProvideCapabilities ::= SEQUENCE {
                                                   (0),
   ecid-lte-MeasSupported BIT STRING {rsrp
                                       rsrq
                                                   (1),
                                                  (2),
                                       ueRxTx
                                       non-serving (3),
                                       historic (4) } (SIZE(1..8)),
   ecid-lte-eNodeB-ADSupported BIT STRING {bslist
                                                              (0),
                                            bslocation
                                                              (1),
                                            transmit-power
                                                              (2),
                                            antennaPortConfig (3),
                                            antenna-gain
                                                              (4),
                                            beam-width
                                                              (5),
                                            transmit-direction (6),
                                            frequency-accuracy (7),
                                            non-serving (8) } (SIZE(1..16)),
   ecid-utra-HeNB-ADSupported BIT STRING
                                                                  (0),
                                           {bslist
                                            bslocation
                                                                  (1),
                                            locationreliability
                                                                  (2),
                                            transmit-power
                                            antennaPortConfig
                                                                  (4),
                                            frequency-accuracy
                                                                  (5),
                                            coveragearea
                                                                  (6),
                                                                  (7) } (SIZE(1..16)),
                                            non-serving
-- ASN1STOP
```

# OMA-LPPe-ECID-LTE-ProvideCapabilities field descriptions

### ecid-lte-MeasSupported

This field specifies the E-CID measurements supported by the target device for LTE using LPPe. This is represented by a bit string, with a one-value at the bit position means the particular measurement is supported; a zero-value means not supported. A zero-value in all bit positions in the bit string means only the basic Cell ID positioning method is supported by the target device for LTE using LPPe. The following bits are assigned for the indicated measurements.

rsrp: RSRP rsrq: RSRQ

ueRxTx: UE Rx-Tx time difference measurement

non-serving: E-CID measurements for non-serving LTE networks (in addition to a serving LTE network)

historic: historic LTE E-CID measurements

#### ecid-lte-eNodeB-ADSupported

This field specifies the E-CID assistance data supported by the target device for LTE eNodeBs. This is represented by a bit string, with a one-value at the bit position means the particular assistance data is supported; a zero-value means not supported. A zero-value in all bit positions or absence of this field means no assistance data is supported. The following bits are assigned for the indicated assistance data.

bslist: mandatory eNodeB and cell information

bslocation: location of each eNodeB

transmit-power: transmit power for each cell

antennaPortConfig: antenna port configuration for downlink RS

antenna-gain: antenna gain for each cell beam-width: beam width for each cell

transmit-direction: transmit direction for each cell frequency-accuracy: frequency accuracy for each cell

non-serving: information for non-serving LTE networks in addition to the serving LTE network (or information for multiple LTE networks if the serving network is not LTE)

## ecid-lte-HeNB-ADSupported

This field specifies the E-CID assistance data supported by the target device for LTE HeNBs. This is represented by a bit string, with a one-value at the bit position means the particular assistance data is supported; a zero-value means not supported. A zero-value in all bit positions or absence of this field means no assistance data is supported. The following bits are assigned for the indicated assistance data.

bslist: mandatory HeNB and cell information

bslocation: location of each HeNB

locationreliability: location reliability of each HeNB

transmit-power: transmit power for each cell

antennaPortConfig: antenna port configuration for downlink RS

frequency-accuracy: frequency accuracy for each cell

coveragearea: coverage area for each HeNB

non-serving: information for non-serving LTE networks in addition to the serving LTE network (or information for multiple LTE networks if the serving network is not LTE)

# 6.5.5.8 LTE ECID Capability Information Request

# OMA-LPPe-ECID-LTE-RequestCapabilities

The OMA-LPPe-ECID-LTE-RequestCapabilities is used to request ECID capabilities information from the target.

```
-- ASN1START

OMA-LPPe-ECID-LTE-RequestCapabilities ::= SEQUENCE {
    ...
}

-- ASN1STOP
```

# 6.5.5.9 LTE ECID Error Element

### – OMA-LPPe-ECID-LTE-Error

The IE *OMA-LPPe-ECID-LTE-Error* is used by the location server or target device to provide LTE E-CID error reasons to the target device or location server, respectively.

## OMA-LPPe-ECID-LTE-LocationServerErrorCauses

The IE *OMA-LPPe-ECID-LTE-LocationServerErrorCauses* is used by the location server to provide LTE E-CID error reasons to the target device.

```
-- ASN1START
OMA-LPPe-ECID-LTE-LocationServerErrorCauses ::= SEQUENCE {
             ENUMERATED { undefined,
                               requestedADNotAvailable,
                               notAllrequestedADAvailable,
    eNodeBMandatoryDataUnavailable
                                           NULL
                                                        OPTIONAL,
    eNodeBLocationsUnavailable
                                           NULL
                                                        OPTIONAL.
   eNodeBcellTransmitPowerUnavailable
                                           NULL
                                                        OPTIONAL,
    eNodeBcellAntennaPortConfigUnavailable NULL
                                                       OPTIONAL,
    eNodeBcallAntennaGainUnavailable
                                           NULL
                                                        OPTIONAL,
   eNodeBcellBeamWidthUnavailable
                                           NULL
                                                       OPTIONAL,
    eNodeBcellTransmitDirectionUnavailable NULL
                                                       OPTIONAL,
    eNodeBcellFrequencyAccuracyUnavailable NULL
                                                        OPTIONAL,
    eNodeBnonservingADUnavailable
                                           NULL
                                                        OPTIONAL,
   heNBMandatoryDataUnavailable
                                           NULL
                                                       OPTIONAL,
   heNBLocationUnavailable
                                           NULL
                                                       OPTIONAL.
    heNBLocationReliabilityUnavailable
                                           NULL
                                                        OPTIONAL,
   heNBcellTransmitPowerUnavailable
                                           NULL
                                                       OPTIONAL.
   heNBcellAntennaPortConfigUnavailable
                                           NULL
                                                       OPTIONAL,
   heNBcellFrequencyAccuracyUnavailable
                                           NULL
                                                       OPTIONAL,
   heNBCoverageAreaUnavailable
                                           NULL
                                                        OPTIONAL,
   heNBnonservingADUnavailable
                                           NULL
                                                       OPTIONAL,
  ASN1STOP
```

### OMA-LPPe-ECID-LTE-LocationServerErrorCauses field descriptions

#### cause

This field provides a LTE ECID specific error cause for the server applicable to provision of assistance data. If the cause value is 'requestedADNotAvailable', none of the requested assistance data could be provided and no further information needs to be included. If the cause value is 'notAllRequestedADAvailable', the server was able to provide some but not all requested LTE ECID assistance data. In this case, the server should include any of the specific error indications as applicable. Note that inclusion of these fields is applicable when some of the associated information can be provided for some base stations or cells but not for all base stations and cells.

# OMA-LPPe-ECID-LTE-TargetDeviceErrorCauses

The IE *OMA-LPPe-ECID-LTE-TargetDeviceErrorCauses* is used by the target device to provide LTE E-CID error reasons to the location server.

```
-- ASN1START
OMA-LPPe-ECID-LTE-TargetDeviceErrorCauses ::= SEQUENCE {
               ENUMERATED {undefined,
                            requestedMeasurementsNotAvailable,
                            notAllrequestedMeasurementsPossible,
   rsrpMeasurementNotPossible
                                        NULL
                                                   OPTIONAL,
   rsrqMeasurementNotPossible
                                       NULL
                                                   OPTIONAL.
   ueRxTxMeasurementNotPossible
                                                   OPTIONAL,
   non-servingMeasurementsNotAvailable NULL
                                                   OPTIONAL,
   historicMeasurementsNotAvailable NULL
                                                   OPTIONAL,
-- ASN1STOP
```

# $OMA-LPPe-ECID-LTE-Target Device Error Causes \ field \ descriptions$

#### cause

This field provides an LTE ECID specific error cause. If the cause value is 'requestedMeasurementsNotAvailable', none of the requested measurements could be provided and no further information needs to be included. If the cause value is 'notAllRequestedMeasurementsPossible', the target device was able to provide some but not all requested LTE ECID measurements. In this case, the target device should include any of the other fields, as applicable.

# 6.5.6 GSM Enhanced Cell ID Positioning

This section defines support for GSM ECID.

#### 6.5.6.1 GSM ECID Assistance Data

# OMA-LPPe-ECID-GSM-ProvideAssistanceData

The OMA-LPPe-ECID-GSM-ProvideAssistanceData is used to provide assistance for UE-based and UE-assisted GSM ECID based methods.

# 6.5.6.2 GSM ECID Assistance Data Elements

### OMA-LPPe-ECID-GSM-NetworkData

The IE *OMA-LPPe-ECID-GSM-NetworkData* is used by the location server to provide base station information for one GSM network as part of GSM ECID assistance data.

```
},
reference-location OMA-LPPe-ReferencePoint OPTIONAL, --Cond BSlocations
base-station-list SEQUENCE (SIZE (1..maxGSMBaseStations)) OF OMA-LPPe-ECID-GSM-BaseStationData,
...
}

maxGSMBaseStations INTEGER ::= 32
-- ASN1STOP
```

Conditional presence	Explanation
BSlocations	The field is mandatory when one or more base station locations are provided for the network
	and a default reference point is not provided in LPPe common IEs.

### OMA-LPPe-ECID-GSM-NetworkData field descriptions

## plmn-Identity

This field identifies the PLMN as defined in [23.003].

#### reference-Location

This field defines an arbitrary reference location for the GSM network. If this field is absent, the reference location is provided by the default reference point in LPPe common IEs.

### base-station-list

This parameter provides information for one or more base stations belonging to the indicated GSM network.

### OMA-LPPe-ECID-GSM-BaseStationData

The IE *OMA-LPPe-ECID-GSM-BaseStationData* is used by the location server to provide information for one GSM base station as part of GSM ECID assistance data.

#### OMA-LPPe-ECID-GSM-BaseStationData field descriptions

#### relative-location

This field provides the location and optional uncertainty in location of the antenna of the GSM base station relative to the reference location for the network. For a base station with multiple antennas or a set of collocated base stations, the location can be averaged. This field shall be provided if requested and available.

#### ecid-gsm-CellData

This field provides information for one or more GSM cells sharing a common base station antenna or using antennas in close proximity to one another.

### OMA-LPPe-ECID-GSM-CellData

The IE *OMA-LPPe-ECID-GSM-CellData* is used by the location server to provide information for one GSM Cell as part of GSM ECID assistance data.

```
-- ASN1START
OMA-LPPe-ECID-GSM-CellData ::= SEQUENCE {
   cellNonUniqueIDGERAN
                                 OMA-LPPe-CellNonUniqueIDGERAN OPTIONAL, --Cond AtLeastOne
                                 OMA-LPPe-CellLocalIdGERAN
   cellLocalIDGERAN
                                                               OPTIONAL, --Cond AtLeastOne
                                 INTEGER (-127..128)
   transmit-power
                                                                OPTIONAL,
                                 INTEGER (-127..128)
   antenna-gain
                                                               OPTIONAL.
   beam-width
                                INTEGER (1..360)
                                                               OPTIONAL,
   transmit-direction
                                 INTEGER (0..360)
                                                               OPTIONAL,
                                 INTEGER (0..100)
   frequency-accuracy
                                                                OPTIONAL.
-- ASN1STOP
```

Conditional presence	Explanation
AtLeastOne	At least one of the fields with the condition "AtLeastOne" must be present.

## OMA-LPPe-ECID-GSM-CellData field descriptions

## cell Non Unique IDGERAN

This field provides the BCCH and BSIC for the GSM cell, as defined in [23.003] and [45.001].

#### cellLocalIDGERAN

This field provides the location area and cell ID of the GSM cell. This field shall be provided if available.

#### transmit-power

This field specifies the transmit power used for the BCCH in dBm. This field shall be provided if requested and available.

#### antenna-gain

This field specifies the antenna gain in dBi. This field shall be provided if requested and available.

#### beam-width

This field specifies the engineered horizontal width of the antenna beam in degrees. This field shall be provided if requested and available.

#### transmit-direction

This field specifies the direction of the center of the main transmission lobe in degrees clockwise from true north (0-359). A value of 360 indicates omnidirectional transmission. This field shall be provided if requested and available.

#### frequency-accuracy

This field specifies the minimum frequency accuracy of the cell in units of 0.005 ppm. A value of zero indicates frequency accuracy is outside the provided range.

# 6.5.6.3 GSM ECID Assistance Data Request

### OMA-LPPe-ECID-GSM-RequestAssistanceData

The OMA-LPPe-ECID-GSM-RequestAssistanceData is used to request assistance for UE-based and UE-assisted GSM ECID based methods.

```
-- ASN1START
OMA-LPPe-ECID-GSM-RequestAssistanceData ::= SEQUENCE {
   requestedAD BIT STRING { bslist
                                                     (0),
                                  bslocation
                                                      (1),
                                  transmit-power
                                                     (2),
                                  antenna-gain
                                                     (3),
                                  beam-width
                                                     (4),
                                  transmit-direction (5),
                                  frequency-accuracy (6),
                                  non-serving
                                                     (7)
                                   } (SIZE(1..16)),
-- ASN1STOP
```

### OMA-LPPe-ECID-GSM-RequestAssistanceData field descriptions

#### requestedAD

This parameter specifies the GSM E-CID assistance data requested. This is represented by a bit string, with a one-value at the bit position means the particular assistance data is requested; a zero-value means not requested. The following assistance data types are included:

bslist: include base station and cell information

bslocation: include the location of each base station if available transmit-power: include the transmit power for each cell if available antenna-gain: include the antenna gain for each cell if available beam-width: include the beam width for each cell if available

transmit-direction: include the transmit direction for each cell if available frequency-accuracy: include the frequency accuracy for each cell if available

non-serving: include information for non-serving GSM networks in addition to the serving GSM network (or include information for multiple GSM networks if the serving network is either unknown or not GSM)

# 6.5.6.4 GSM ECID Location Information

## OMA-LPPe-ECID-GSM-ProvideLocationInformation

The OMA-LPPe-ECID-GSM-ProvideLocationInformation is used to provide ECID measurements (UE-assisted) for one or more GSM access types and at both current and historic times.

```
-- ASN1START
OMA-LPPe-ECID-GSM-ProvideLocationInformation ::= SEQUENCE {
   OF OMA-LPPe-ECID-GSM-LocationInformationList
                                                                             OPTIONAL.
   ecid-GSM-Error
                                     OMA-LPPe-ECID-GSM-Error
                                                                             OPTIONAL,
OMA-LPPe-ECID-GSM-LocationInformationList ::= SEQUENCE {
   ecid-GSM-LocationInformation OMA-LPPe-ECID-GSM-LocationInformation,
   relativeTimeStamp
                              INTEGER (0..65535) OPTIONAL,
   servingFlag
                             BOOLEAN,
maxGSMECIDSize INTEGER ::= 64
-- ASN1STOP
```

# OMA-LPPe-ECID-GSM-ProvideLocationInformation field descriptions

#### ecid-GSM-CombinedLocationInformation

This parameter provides E-CID measurements for one or more GSM networks at the current time and/or for historic times. This parameter supports part of the Location ID and Multiple Location IDs parameters in SUPL 2.0.

#### ecid-GSM-Error

This parameter provides error information when not all requested GSM E-CID measurements can be reported. This parameter should be included when some but not all requested measurements are reported and shall be included when no requested measurements are reported.

#### relativeTimeStamp

This parameter shall be included for historic GSM E-CID measurements and provides the time of the historic measurements relative to current time in units of 0.01 seconds. If absent, current time is implied which is equivalent to a relativeTimeStamp of zero. Current time refers to the time when the target sends GSM E-CID measurements to the server.

#### servingFlag

This parameter indicates whether a set of E-CID measurements were obtained for a serving GSM access network (TRUE) or a non-serving GSM access network (FALSE). A target device capable of multiple radio support may indicate more than one type of serving access network for the same time instant.

# 6.5.6.5 GSM ECID Location Information Elements

## OMA-LPPe-ECID-GSM-LocationInformation

The IE *OMA-LPPe-ECID-GSM-LocationInformation* is used by the target device to provide E-CID measurements for a serving or non-serving GSM network to the server.

```
-- ASN1START
OMA-LPPe-ECID-GSM-LocationInformation ::= SEQUENCE {
   cellGlobalIdGERAN CellGlobalIdGERAN,
                          INTEGER (0..63)
                                                         OPTIONAL.
   rxLevel
                          INTEGER(0..255)
                                                         OPTIONAL,
   tΑ
   nMR-GERAN
                          OMA-LPPe-NMR-GERAN
                                                         OPTIONAL.
OMA-LPPe-NMR-GERAN ::= SEQUENCE (SIZE (1..15)) OF SEQUENCE {
   cellNonUniqueIDGERAN OMA-LPPe-CellNonUniqueIDGERAN,
   cellLocalIDGERAN
                          OMA-LPPe-CellLocalIdGERAN
                                                                 OPTIONAL,
   rxLevel
                          INTEGER (0..63),
 - ASN1STOP
```

## OMA-LPPe-ECID-GSM-LocationInformation field descriptions

#### cellGlobalIdGERAN

This field provides the GERAN global cell ID of the measured cell which is either the serving cell or a cell in a non-serving GSM network that is treated like a serving cell for the purpose of reporting measurements.

### rxLevel

This field specifies the received signal level for a measured cell. Rx-level is encoded according to [45.008] as:

- 0: < -110 dBm.
- 1: -110 dBm to -109 dBm.
- 2: -109 dBm to -108 dBm.
- • •
- 62: -49 dBm to -48 dBm.
- 63: >= -48 dBm.

### tΑ

This field specifies the timing advance of the measured cell in units of 48/13µs (length of a GSM bit). This provides an approximation for the round trip propagation time between the target and the base station of the measured cell.

### nMR-GERAN

This field provides the GERAN Network Measurements Report for up to 15 cells.

# cellNonUniqueIDGERAN

This field provides the BSIC and BCCH for a measured cell.

### cellLocalIDGERAN

This field provides the location area and cell ID of a measured cell and shall be included if available.

# OMA-LPPe-ECID-GSM-RequestLocationInformation

The OMA-LPPe-ECID-GSM-RequestLocationInformation is used to request GSM ECID measurements (UE-assisted).

```
-- ASN1START

OMA-LPPe-ECID-GSM-RequestLocationInformation ::= SEQUENCE {
   requestedMeasurements BIT STRING { rxLevel (0),
```

```
tA (1),
nMR-GERAN (2),
non-serving (3),
historic (4) } (SIZE(1..8)),
...
}
-- ASN1STOP
```

### OMA-LPPe-ECID-GSM-RequestLocationInformation field descriptions

#### requestedMeasurements

This field specifies the GSM E-CID measurements requested. This is represented by a bit string, with a one-value at the bit position means the particular measurement is requested; a zero-value means not requested. The following measurement requests can be included.

rxLevel: RX level tA: timing advance

nMR-GERAN: network measurement report for neighboring cells

non-serving: E-CID measurements for non-serving GSM networks (in addition to a serving GSM network)

historic: historic GSM E-CID measurements (in addition to current measurements)

# 6.5.6.6 GSM ECID Capability Information

# OMA-LPPe-ECID-GSM-ProvideCapabilities

The OMA-LPPe-ECID-GSM-ProvideCapabilities is used by the target to provide its GSM ECID capabilities to the server.

```
-- ASN1START
OMA-LPPe-ECID-GSM-ProvideCapabilities ::= SEQUENCE {
   ecid-gsm-MeasSupported BIT STRING {
                                           rxLevel
                                                       (0),
                                           tΑ
                                                       (1),
                                           nMR-GERAN (2),
                                           non-serving (3),
                                           historic (4) } (SIZE(1..8)),
   ecid-gsm-ADSupported
                         BIT STRING { bslist
                                                               (0),
                                         bslocation
                                                               (1),
                                         transmit-power
                                                               (2),
                                                               (3),
                                         antenna-gain
                                         beam-width
                                                               (4),
                                         transmit-direction
                                                               (5),
                                         frequency-accuracy
                                                               (6),
                                         non-serving
                                                               (7) } (SIZE(1..16)),
-- ASN1STOP
```

# OMA-LPPe-ECID-GSM-ProvideCapabilities field descriptions

### ecid-gsm-MeasSupported

This field specifies the E-CID measurements supported by the target device for GSM. This is represented by a bit string, with a one-value at the bit position means the particular measurement is supported; a zero-value means not supported. A zero-value in all bit positions in the bit string means only the basic Cell ID positioning method is supported by the target device for GSM. The following bits are assigned for the indicated measurements.

rxLevel: RX level tA: timing advance

nMR-GERAN: network measurement report for neighboring cells

non-serving: E-CID measurements for non-serving GSM networks (in addition to a serving GSM network)

historic: historic GSM E-CID measurements

#### ecid-gsm-ADSupported

This field specifies the E-CID assistance data supported by the target device for GSM. This is represented by a bit string, with a one-value at the bit position means the particular assistance data is supported; a zero-value means not supported. A zero-value in all bit positions or absence of this field means no assistance data is supported. The following bits are assigned for the indicated assistance data.

bslist: base station and cell information bslocation: location of each base station transmit-power: transmit power for each cell antenna-gain: antenna gain for each cell beam-width: beam width for each cell

transmit-direction: transmit direction for each cell frequency-accuracy; frequency accuracy for each cell

non-serving: information for non-serving GSM networks in addition to the serving GSM network (or information for multiple GSM networks if the serving network is not GSM)

# 6.5.6.7 GSM ECID Capability Information Request

# OMA-LPPe-ECID-GSM-RequestCapabilities

The OMA-LPPe-ECID-GSM-RequestCapabilities is used to request GSM ECID capabilities information from the target.

```
-- ASN1START

OMA-LPPe-ECID-GSM-RequestCapabilities ::= SEQUENCE {
    ...
}

-- ASN1STOP
```

## 6.5.6.8 GSM ECID Error Element

## OMA-LPPe-ECID-GSM-Error

The IE *OMA-LPPe-ECID-GSM-Error* is used by the location server or target device to provide GSM E-CID error reasons to the target device or location server, respectively.

## OMA-LPPe-ECID-GSM-LocationServerErrorCauses

The IE *OMA-LPPe-ECID-GSM-LocationServerErrorCauses* is used by the location server to provide GSM E-CID error reasons to the target device.

```
-- ASN1START
OMA-LPPe-ECID-GSM-LocationServerErrorCauses ::= SEQUENCE {
             ENUMERATED { undefined,
   cause
                              requestedADNotAvailable
                              notAllrequestedADAvailable,
   mandatoryDataUnavailable
                                     NULL
                                                OPTIONAL.
   bsLocationsUnavailable
                                     NULL
                                                 OPTIONAL,
   cellTransmitPowerUnavailable
                                     NULL
                                                OPTIONAL,
   callAntennaGainUnavailable
                                   NULL
                                               OPTIONAL,
                                     NULL
NULL
   cellBeamWidthUnavailable
                                                OPTIONAL,
   cellTransmitDirectionUnavailable
                                                OPTIONAL,
   cellFrequencyAccuracyUnavailable NULL
                                               OPTIONAL,
                                     NULL
   nonservingADUnavailable
                                                OPTIONAL,
-- ASN1STOP
```

### OMA-LPPe-ECID-GSM-LocationServerErrorCauses field descriptions

#### cause

This field provides a GSM ECID specific error cause for the server applicable to provision of assistance data. If the cause value is 'requestedADNotAvailable', none of the requested assistance data could be provided and no further information needs to be included. If the cause value is 'notAllRequestedADAvailable', the server was able to provide some but not all requested GSM ECID assistance data. In this case, the server should include any of the specific error indications as applicable. Note that inclusion of these fields is applicable when some of the associated information can be provided for some base stations or cells but not for all base stations and cells.

# OMA-LPPe-ECID-GSM-TargetDeviceErrorCauses

The IE *OMA-LPPe-ECID-GSM-TargetDeviceErrorCauses* is used by the target device to provide GSM E-CID error reasons to the location server.

```
-- ASN1START
OMA-LPPe-ECID-GSM-TargetDeviceErrorCauses ::= SEQUENCE {
    cause
               ENUMERATED { undefined,
                                 requestedMeasurementsNotAvailable,
                                 notAllrequestedMeasurementsPossible,
                             },
   taMeasurementNotPossible NULL
nMRMeasurementNotPossible NULL
non-garding
                                                      OPTIONAL,
                                                      OPTIONAL,
                                                      OPTIONAL,
   non-servingMeasurementsNotAvailable NULL
                                                      OPTIONAL,
   historicMeasurementsNotAvailable NULL
                                                      OPTIONAL,
-- ASN1STOP
```

### OMA-LPPe-ECID-GSM-TargetDeviceErrorCauses field descriptions

#### cause

This field provides a GSM ECID specific error cause. If the cause value is 'requestedMeasurementsNotAvailable', none of the requested measurements could be provided and no further information needs to be included. If the cause value is 'notAllRequestedMeasurementsPossible', the target device was able to provide some but not all requested GSM ECID measurements. In this case, the target device should include any of the 'rxLevelMeasurementNotPossible', 'taMeasurementNotPossible', 'non-servingMeasurementsNotAvailable' or 'historicMeasurementsNotAvailable' fields, as applicable.

# 6.5.7 UTRA Enhanced Cell ID Positioning

This section defines support for UTRA ECID.

### 6.5.7.1 UTRA ECID Assistance Data

# OMA-LPPe-ECID-UTRA-ProvideAssistanceData

The IE *OMA-LPPe-ECID-UTRA-ProvideAssistanceData* is used to provide assistance for UE-based and UE-assisted UTRA ECID based methods.

# 6.5.7.2 UTRA ECID Assistance Data Elements

### OMA-LPPe-ECID-UTRA-NetworkData

The IE *OMA-LPPe-ECID-UTRA-NetworkData* is used by the location server to provide Node B and/or HNB information for one UTRA network as part of UTRA ECID assistance data.

```
-- ASN1START
OMA-LPPe-ECID-UTRA-NetworkData ::= SEQUENCE {
   plmn-Identity SEQUENCE {
                               mcc
                                       SEQUENCE (SIZE (3))
                                                               OF INTEGER (0..9),
                                       SEQUENCE (SIZE (2..3)) OF INTEGER (0..9)
                               mnc
   multiple-PLMNs
                           BOOLEAN,
   reference-location
                           OMA-LPPe-ReferencePoint
                                                      OPTIONAL,
                                                                  --Cond nodeBlocations
    ecid-utra-nodeB-list
                           SEQUENCE (SIZE (1..maxUTRAnodeBs))
                                                           OF OMA-LPPe-ECID-UTRA-NodeBData OPTIONAL.
    ecid-utra-HNB-list
                           SEQUENCE (SIZE (1..maxUTRAHNBS)) OF OMA-LPPe-ECID-UTRA-HNBData OPTIONAL,
               INTEGER ::= 32
maxUTRAnodeBs
maxUTRAHNBs
               INTEGER ::= 128
-- ASN1STOP
```

Conditional presence	Explanation
nodeBlocations	The field is mandatory when one or more Node B or HNB locations are provided for the
	network and a default reference point is not provided in LPPe common IEs.

### OMA-LPPe-ECID-UTRA-NetworkData field descriptions

# plmn-Identity

This field identifies the PLMN as defined in [23.003]. For a network supporting multiple PLMNs, this field identifies the first listed (i.e. primary) PLMN.

### multiple-PLMNs

This field indicates whether the network supports multiple PLMNs (true) or not (false).

#### reference-Location

This field specifies an arbitrary reference location for the UTRA network. If this field is absent, the reference location is provided by the default reference point in LPPe common IEs.

#### ecid-utra-nodeB-list

This parameter provides information for one or more Node Bs belonging to the indicated UTRA network. Either ecid-utra-nodeB-list or ecid-utra-HNB-list or both shall be included.

#### ecid-utra-HNB-list

This parameter provides information for one or more HNBs belonging to the indicated UTRA network. Either ecid-utra-nodeB-list or ecid-utra-HNB-list or both shall be included.

## OMA-LPPe-ECID-UTRA-NodeBData

The IE *OMA-LPPe-ECID-UTRA-NodeBData* is used by the location server to provide information for one UTRA Node B or several collocated Node Bs as part of UTRA ECID assistance data.

# OMA-LPPe-ECID-UTRA-NodeBData field descriptions

#### relative-location

This field provides the location and optional uncertainty in location of the antenna of the UTRA Node B relative to the reference location for the network. For a Node B with multiple antennas or a set of collocated Node Bs, the location can be averaged. This field shall be provided if requested and available.

#### ecid-utra-nodeB-CellData

This field provides information for one or more UTRA macro or pico cells sharing a common Node B antenna or using antennas in close proximity to one another.

## OMA-LPPe-ECID-UTRA-HNBData

The IE *OMA-LPPe-ECID-UTRA-HNBData* is used by the location server to provide information for one UTRA HNB as part of UTRA ECID assistance data.

## OMA-LPPe-ECID-UTRA-HNBData field descriptions

#### relative-location

This field provides the location and optional uncertainty in location of the antenna of the HNB relative to the reference location for the network.

#### location-reliability

The field provides the reliability R of the HNB location. The probability that the HNB location has not changed is given as a percentage. R may be based on historic change or persistence of the HNB location over a period of time and the time interval since the HNB location was last provided to or verified by the server. Note that location reliability is distinct from location accuracy and refers to the possibility of an HNB having been moved to a new location. This field shall be provided if requested and available.

#### coverageArea

This parameter provides the coverage area of the HNB. This parameter shall be provided if requested and available.

#### ecid-utra-HNB-CellData

This field provides information for the HNB femtocell.

# OMA-LPPe-ECID-UTRA-CellData

The IE *OMA-LPPe-ECID-UTRA-CellData* is used by the location server to provide information for one UTRA macro, pico or femto cell as part of UTRA ECID assistance data.

```
-- ASN1START
OMA-LPPe-ECID-UTRA-CellData ::= SEQUENCE {
                                     BIT STRING (SIZE (32)) OPTIONAL, --Cond AtLeastOne
    cellIdentity
    modeSpecificInfo
                                     CHOICE {
                    fdd
                         SEQUENCE {
                             primaryCPICH-Scrambling-Code OMA-LPPe-OTDOA-UTRA-PrimaryScramblingCode,
                             primaryCPICH-Tx-Power INTEGER (-127..128)
                                                                                       OPTIONAL,
                             uarfcn-dl
                                                              ARFCN-ValueUTRA,
                             },
                     t.dd
                         SEQUENCE {
                             cellParametersID OMA-LPPe-OTDOA-UTRA-CellParametersID, primaryCCPCH-Tx-Power INTEGER (-127..128) OPTIONAL,
                             uarfcn-nt
                                                          ARFCN-ValueUTRA,
           OPTIONAL, --Cond AtLeastOne
    antenna-gain
                                     INTEGER (-127..128)
                                                                      OPTIONAL,
    beam-width
                                     INTEGER (1..360)
                                                                      OPTIONAL,
    transmit-direction
                                    INTEGER (0..360)
                                                                      OPTIONAL,
    frequency-accuracy
                                     INTEGER (0..100)
                                                                       OPTIONAL,
-- ASN1STOP
```

Conditional presence	Explanation
AtLeastOne	At least one of the fields with the condition "AtLeastOne" must be present.

### OMA-LPPe-ECID-UTRA-CellData field descriptions

### cellIdentity

This field defines the identity of the cell within the context of the PLMN as defined in [25.331]. The size of the bit string allows for the 32-bit extended UTRAN cell ID; in case the cell ID is shorter, the first bits of the string are set to 0.

### primaryCPICH-Scrambling-Code

This field provides the scrambling code for the primary CPICH and is applicable to FDD only.

### primaryCPICH-Tx-Power

This field specifies the transmit power for the primary CPICH in dBm and is applicable to FDD only. This field shall be provided if requested and available.

#### uarfcn-dl

This field provides the downlink UARFCN for FDD and is encoded as defined in [25.101].

#### cellParametersID

This field provides the cell parameter ID (0-127) for TDD as defined in [25.331].

### primaryCCPCH-Tx-Power

This field provides the transmit power for the primary CCPCH for TDD as defined in [25.331]. This field shall be provided if requsted and available.

#### uarfcn-nt

This field provides the UARFCN for TDD and is encoded as defined in [25.102].

#### antenna-gain

This field specifies the antenna gain in dBi. This field is applicable to a macro or pico cell only and shall be provided if requested and available.

#### beam-width

This field specifies the engineered horizontal width of the antenna beam in degrees. This field is applicable to a macro or pico cell only and shall be provided if requested and available.

#### transmit-direction

This field specifies the direction of the center of the main transmission lobe in degrees clockwise from north (0-359). A value of 360 indicates omnidirectional transmission. This field is applicable to a macro or pico cell only and shall be provided if requested and available.

### frequency-accuracy

This field specifies the minimum frequency accuracy of the cell in units of 0.005 ppm. A value of zero indicates frequency accuracy is outside the provided range.

# 6.5.7.3 UTRA ECID Assistance Data Request

## OMA-LPPe-ECID-UTRA-RequestAssistanceData

The *OMA-LPPe-ECID-UTRA-RequestAssistanceData* is used to request assistance for UE-based and UE-assisted UTRA ECID based methods.

```
-- ASN1START
OMA-LPPe-ECID-UTRA-RequestAssistanceData ::= SEQUENCE {
   nBrequestedAD
                       BIT STRING {
                                        bslist
                                                             (0),
                                        bslocation
                                                             (1).
                                                             (2),
                                        transmit-power
                                        antenna-gain
                                                             (3),
                                        beam-width
                                                             (4),
                                        transmit-direction
                                                            (5),
                                                            (6),
                                        frequency-accuracy
                                                             (7) } (SIZE(1..16)) OPTIONAL,
                                        non-serving
   hNBrequestedAD
                       BIT STRING {
                                        bslist
                                                             (0),
                                        bslocation
                                                            (1),
                                        locationreliability (2),
                                        transmit-power
                                                             (3),
                                        frequency-accuracy
                                                            (4),
                                        coveragearea
                                                             (5),
                                        non-serving
                                                            (6) } (SIZE(1..16)) OPTIONAL,
  ASN1STOP
```

#### OMA-LPPe-ECID-UTRA-RequestAssistanceData field descriptions

#### *nBrequestedAD*

This parameter specifies the UTRA E-CID assistance data requested for node Bs associated with macro and pico cells. This is represented by a bit string, with a one-value at the bit position means the particular assistance data is requested; a zero-value means not requested. If this parameter is absent, no assistance data is requested for macro or pico cells. The following assistance data types are included:

bslist: include mandatory Node B and cell information bslocation: include the location of each Node B if available transmit-power: include the transmit power for each cell if available antenna-gain: include the antenna gain for each cell if available

beam-width: include the beam width for each cell if available

transmit-direction: include the transmit direction for each cell if available frequency-accuracy; include the frequency accuracy for each cell if available

non-serving: include information for non-serving UTRA networks in addition to the serving UTRA network (or include information for multiple UTRA networks if the serving network is either unknown or not UTRA)

### hNBrequestedAD

This parameter specifies the UTRA E-CID assistance data requested for HNBs associated with femto cells. This is represented by a bit string, with a one-value at the bit position means the particular assistance data is requested; a zero-value means not requested. If this parameter is absent, no assistance data is requested for femto cells. The following assistance data types are included:

bslist: include mandatory HNB and cell information

bslocation: include the location of each HNB if available

locationreliability: include the reliability of HNB location if available transmit-power: include the transmit power for each cell if available

frequency-accuracy: include the frequency accuracy for each cell if available

coveragearea: include the coverage area for each HNB if available

non-serving: include information for non-serving UTRA networks in addition to the serving UTRA network (or include information for multiple UTRA networks if the serving network is either unknown or not UTRA)

### 6.5.7.4 UTRA ECID Location Information

#### OMA-LPPe-ECID-UTRA-ProvideLocationInformation

The *OMA-LPPe-ECID-UTRA-ProvideLocationInformation* is used to provide ECID measurements (UE-assisted) for one or more UTRA access networks and at both current and historic times.

```
-- ASN1START
OMA-LPPe-ECID-UTRA-ProvideLocationInformation ::= SEQUENCE {
    ecid-UTRA-CombinedLocationInformation
                                               SEQUENCE (SIZE (1..maxECIDUTRASize))
                                           OF OMA-LPPe-ECID-UTRA-LocationInformationList
                                                                                           OPTIONAL.
    ecid-Error
                   OMA-LPPe-ECID-UTRA-Error
                                               OPTIONAL,
OMA-LPPe-ECID-UTRA-LocationInformationList ::= SEQUENCE {
   ecid-utra-LocationInformation OMA-LPPe-ECID-UTRA-LocationInformation,
                                       INTEGER (0..65535) OPTIONAL,
   relativeTimeStamp
   servingFlag
                                       BOOLEAN,
maxECIDUTRASize INTEGER ::= 64
-- ASN1STOP
```

#### OMA-LPPe-ECID-UTRA-ProvideLocationInformation field descriptions

# ecid-UTRA-Combined Location Information

This parameter provides E-CID measurements for one or more UTRA access networks at the current time and/or for historic times. This parameter supports part of the Location ID and Multiple Location IDs parameters in SUPL 2.0.

#### ecid-Error

This parameter provides error information when not all requested UTRA E-CID measurements can be reported. This parameter should be included when some but not all requested measurements are reported and shall be included when no requested measurements are reported.

#### relativeTimeStamp

This parameter shall be included for historic UTRA E-CID measurements and provides the time of the historic measurements relative to current time in units of 0.01 seconds. If absent, current time is implied which is equivalent to a relativeTimeStamp of zero. Current time refers to the time when the target sends UTRA E-CID measurements to the server.

#### servingFlag

This parameter indicates whether a set of E-CID measurements were obtained for a serving UTRA access network (TRUE) or non-serving access network (FALSE). A target device with multiple radio support may indicate more than one type of serving access network for the same time instant.

# 6.5.7.5 UTRA ECID Location Information Elements

## OMA-LPPe-ECID-UTRA-LocationInformation

The IE *OMA-LPPe-ECID-UTRA-LocationInformation* is used by the target device to provide E-CID measurements for a serving or non-serving UTRA network to the server.

```
-- ASN1START
OMA-LPPe-ECID-UTRA-LocationInformation ::= SEQUENCE {
    cellGlobalIdUTRA CellGlobalIdEUTRA-AndUTRA, frequencyInfo OMA-LPPe-UTRA-FrequencyInfo
                                                                                  OPTIONAL.
    primaryScramblingCode OMA-LPPe-OTDOA-UTRA-PrimaryScramblingCode
                                                                                  OPTIONAL,
                                                                                                --Cond FDD
    measuredResultsList OMA-LPPe-ECID-UTRA-MeasuredResultsList cellParametersId OMA-LPPe-OTDOA-UTRA-CellParametersID
                                                                                  OPTIONAL,
   cellParametersId
utratimingAdvance
                                                                                  OPTIONAL,
                                                                                               --Cond TDD
                            OMA-LPPe-ECID-UTRA-UTRATimingAdvance
                                                                                  OPTIONAL,
                                                                                               --Cond TDD
OMA-LPPe-ECID-UTRA-UTRATimingAdvance ::= SEQUENCE {
                    INTEGER (0..8191),
    tAResolution
                             OMA-LPPe-ECID-UTRA-TAResolution
                                                                              OPTIONAL,
    chipRate
                            OMA-LPPe-ECID-UTRA-ChipRate
                                                                              OPTIONAL,
OMA-LPPe-ECID-UTRA-TAResolution ::= ENUMERATED {
    res1-Ochip,
    res0-5chip,
    res0-125chip,
OMA-LPPe-ECID-UTRA-ChipRate ::= ENUMERATED {
    tdd128,
    tdd384,
    t.dd768.
OMA-LPPe-UTRA-FrequencyInfo ::= SEQUENCE {
    modeSpecificInfo OMA-LPPe-UTRA-ModeSpecificInfo,
```

```
OMA-LPPe-UTRA-ModeSpecificInfo ::= CHOICE {
    fdd
                 OMA-LPPe-UTRA-FrequencyInfoFDD,
    tdd
                 OMA-LPPe-UTRA-FrequencyInfoTDD,
OMA-LPPe-UTRA-FrequencyInfoFDD ::= SEQUENCE {
    uarfcn-UL ARFCN-ValueUTRA
                                           OPTIONAL,
    uarfcn-DL
                    ARFCN-ValueUTRA,
OMA-LPPe-UTRA-FrequencyInfoTDD ::= SEQUENCE {
    uarfcn-Nt ARFCN-ValueUTRA,
OMA-LPPe-ECID-UTRA-MeasuredResultsList ::= SEQUENCE (SIZE (1..maxFreq)) OF
                                                                          OMA-LPPe-ECID-UTRA-MeasuredResults
OMA-LPPe-ECID-UTRA-MeasuredResults ::= SEQUENCE {
   frequencyInfo OMA-LPPe-UTRA-FrequencyInfo, utra-CarrierRSSI OMA-LPPe-ECID-UTRA-CarrierRSSI
                                                                                       OPTIONAL,
    cellMeasuredResultsList OMA-LPPe-ECID-UTRA-CellMeasuredResultsList
                                                                                       OPTIONAL,
OMA-LPPe-ECID-UTRA-CellMeasuredResultsList ::= SEQUENCE (SIZE (1..utra-maxCellMeas)) OF
                                                                      OMA-LPPe-ECID-UTRA-CellMeasuredResults
OMA-LPPe-ECID-UTRA-CarrierRSSI ::= INTEGER(0..127)
OMA-LPPe-ECID-UTRA-CellMeasuredResults ::= SEQUENCE {
    cellIdentity
                      BIT STRING (SIZE (32))
                                                        OPTIONAL,
    modeSpecificInfo
                        CHOICE
                 SEQUENCE {
                         primaryCPICH-Info OMA-LPPe-OTDOA-UTRA-PrimaryScramblingCode, cpich-Ec-N0 OMA-LPPe-ECID-UTRA-CPICH-Ec-N0 OP cpich-RSCP OMA-LPPe-ECID-UTRA-CPICH-RSCP OP pathloss OMA-LPPe-ECID-UTRA-Pathloss OP
                                                                                           OPTIONAL.
                                                                                            OPTIONAL,
                         pathloss
                                              OMA-LPPe-ECID-UTRA-Pathloss
                                                                                            OPTIONAL,
                          . . .
                 },
        bb+
                 SEQUENCE {
                         cellParametersID OMA-LPPe-OTDOA-UTRA-CellParametersID,
                         primaryCCPCH-RSCP OMA-LPPe-ECID-UTRA-PrimaryCCPCH-RSCP
                                                                                            OPTIONAL,
                         pathloss
                                              OMA-LPPe-ECID-UTRA-Pathloss
                                                                                            OPTIONAL,
                          . . .
                 }
    },
OMA-LPPe-ECID-UTRA-PrimaryCCPCH-RSCP ::= INTEGER(0..127)
OMA-LPPe-ECID-UTRA-CPICH-Ec-N0 ::= INTEGER(0..63)
OMA-LPPe-ECID-UTRA-CPICH-RSCP ::= INTEGER(0..127)
OMA-LPPe-ECID-UTRA-Pathloss ::= INTEGER(46..173)
maxFreq INTEGER ::= 8
-- ASN1STOP
```

Conditional presence	Explanation
FDD	The field may optionally be included for FDD. The field shall be omitted for TDD.
TDD	The field may optionally be included for TDD. The field shall be omitted for FDD.

# OMA-LPPe-ECID-UTRA-LocationInformation field descriptions

#### cellGlobalIdUTRA

This field provides the UTRAN global cell ID of the measured cell which is either the serving cell or a cell in a non-serving UTRA network that is treated like a serving cell for the purpose of reporting measurements.

### frequencyInfo

For FDD, this parameter provides the downlink and optionally the uplink UARFCN which is encoded as defined in [25.101]. For TDD, this parameter provides the UARFCN which is encoded as defined in [25.102]. This information should be provided if available.

## primary Scrambling Code

This field provides the scrambling code for the primary CPICH and is applicable to FDD only. This information should be provided if applicable.

#### measuredResultsList

This parameter provides the inter-frequency measured results list information as defined in [25.331]. It contains the following information.

List of 1 to 8 frequencies with the following optional parameters included for each frequency:

frequencyInfo: if missing this is the same as reported for the measured cell in *OMA-LPPe-ECID-UTRA-LocationInformation* 

utra-CarrierRSSI: UTRA Carrier RSSI level value in the range 0-76 as defined and encoded in [25.133] for FDD and [25.123] for TDD. Values over 76 are spare (not used).

cellMeasuredResultsList: measurement results for 1 to 32 other cells

#### OMA-LPPe-ECID-UTRA-LocationInformation field descriptions

#### cellMeasuredResultsList

This parameter provides trhe following measurements for one UTRA cell.

Cell identity (28 or 32 bits, first 4 bits set to zero for a 28 bit cell ID)

For FDD the following:

primaryCPICH-Info: scrambling code (0-511) of the primary CPICH

cpich-Ec-N0: encoded value for CPICH\_Ec/Io. This is the ratio of the received energy per PN chip for the CPICH to the total received power spectral density at the UE antenna connector. For a UE that is able to simultaneously receive signals from more than 1 carrier, CPICH\_Ec/Io is defined for each carrier individually. The encoding is as defined in [25.133]. The value range for this field is 0-63, but values over 49 are not used. This field is optional.

cpich-RSCP: encoded value for the CPICH RSCP. Encoding is based on [25.331] and [25.133] as follows:

```
cpich-RSCP = 123 CPICH RSCP < -120 dBm
cpich-RSCP = 124 -120 \le CPICH RSCP < -119 dBm
cpich-RSCP = 125 -119 \le CPICH RSCP < -118 dBm
cpich-RSCP = 126 -118 ≤ CPICH RSCP < -117 dBm
cpich-RSCP = 127 -117 ≤ CPICH RSCP < -116 dBm
cpich-RSCP = 0
                -116 \le CPICH RSCP < -115 dBm
cpich-RSCP = 1
                -115 \le CPICH RSCP < -114 dBm
     ...
cpich-RSCP = 89
                 -27 \le CPICH RSCP < -26 dBm
cpich-RSCP = 90
                 -26 \le CPICH RSCP < -25 dBm
cpich-RSCP = 91
                 -25 ≤ CPICH RSCP
```

Value range of this field is 0-127 with values in the range 92-122 not used. This parameter is optional.

Pathloss: path loss in the range 46-158 dB. Values above 158 are spare. This field is optional.

For TDD the following:

```
cellParametersID: the cell parameter ID (0-127) as defined in [25.331]
```

primaryCCPCH-RSCP: encoded value for the primary CCPCH RSCP. Encoding is based on [25.331] and [25.123] as follows:

```
cpich-RSCP = 123 CPICH RSCP < -120 dBm
cpich-RSCP = 124 -120 ≤ CPICH RSCP < -119 dBm
cpich-RSCP = 125 -119 \le CPICH RSCP < -118 dBm
cpich-RSCP = 126 -118 ≤ CPICH RSCP < -117 dBm
cpich-RSCP = 127 -117 \le CPICH RSCP < -116 dBm
cpich-RSCP = 0
                -116 \le CPICH RSCP < -115 dBm
cpich-RSCP = 1
                -115 \le CPICH RSCP < -114 dBm
cpich-RSCP = 89
                 -27 \le CPICH RSCP < -26 dBm
cpich-RSCP = 90
                 -26 ≤ CPICH RSCP < -25 dBm
cpich-RSCP = 91
                 -25 ≤ CPICH RSCP
                                      dB
```

Value range of this field is 0-127 with values in the range 92-122 not used. This parameter is optional.

pathloss: path loss in the range 46-158 dB. Values above 158 are spare. This field is optional.

#### OMA-LPPe-ECID-UTRA-LocationInformation field descriptions

#### cellParametersId

This field provides the cell parameter ID (0-127) as defined in [25.331]. This is optional for TDD and not applicable for FDD.

#### *utraTimingAdvance*

This field may only be included for TDD and provides the timing advance used by the UE. This is measured as defined in [25.225] for 1.28Mcps TDD (though applies also to 3.84 and 7.68 Mcps). Encoding uses the following fields:

```
tA: timing advance in the range 0-8191

tAResolution: units for tA

res1-0chip: 1.0 chips

res0-5chip: 0.5 chips

res0-125chip: 0.125 chips (default value if absent)

chipRate: chip rate

tdd128: 1.28 Mcps (default if absent)

tdd384: 3.84 Mcps

tdd768: 7.68 Mcps
```

# 6.5.7.6 UTRA ECID Location Information Request

# OMA-LPPe-ECID-UTRA-RequestLocationInformation

The OMA-LPPe-ECID-UTRA-RequestLocationInformation is used to request UTRA ECID measurements (UE-assisted).

```
-- ASN1START
{\tt OMA-LPPe-ECID-UTRA-RequestLocationInformation} ::= {\tt SEQUENCE} \ \{
    requestedMeasurements
                                BIT STRING {
                                                  measuredResultsList
                                                                                (0),
                                                                                (1),
                                                  tdd-timingAdvance
                                                  mRL-utra-CarrierRSSI
                                                                                (2),
                                                  mRL-FDD-cpich-Ec-N0
                                                                               (3),
                                                  mRL-FDD-cpich-RSCP
                                                                                (4),
                                                  mRL-FDD-pathloss
                                                                                (5),
                                                  mRL-TDD-primaryCCPCH-RSCP
                                                                               (6),
                                                  mRL-TDD-pathloss
                                                                                (7),
                                                                                (8),
                                                  non-serving
                                                                                (9) } (SIZE(1..16)),
                                                  historic
-- ASN1STOP
```

#### OMA-LPPe-ECID-UTRA-RequestLocationInformation field descriptions

#### requestedMeasurements

This field specifies the UTRA E-CID measurements requested. This is represented by a bit string, with a one-value at the bit position means the particular measurement is requested; a zero-value means not requested. The following measurement requests can be included.

```
measuredResultsList: inter-frequency measured results list information as defined in [25.331] tdd-timingAdvance: timing advance for TDD mRL-utra-CarrierRSSI: UTRA Carrier RSSI level in the measured results list mRL-FDD-cpich-Ec-N0: CPICH Ec/Io value for FDD in the measured results list mRL-FDD-pathloss: pathloss for FDD in the measured results list mRL-TDD-primaryCCPCH-RSCP: primary CPICH RSCP for TDD in the measured results list mRL-TDD-pathloss: pathloss for TDD in the measured results list mRL-TDD-pathloss: pathloss for TDD in the measured results list non-serving: E-CID measurements for non-serving UTRA networks (in addition to a serving network) historic: historic UTRA E-CID measurements (in addition to current measurements)
```

# 6.5.7.7 UTRA ECID Capability Information

# OMA-LPPe-ECID-UTRA-ProvideCapabilities

The OMA-LPPe-ECID-UTRA-ProvideCapabilities is used to provide the UTRA ECID capabilities of the target.

```
-- ASN1START
OMA-LPPe-ECID-UTRA-ProvideCapabilities ::= SEQUENCE {
   ecid-utra-MeasSupported BIT STRING {
                                           measuredResultsList
                                                                           (0),
                                               tdd-timingAdvance
                                                                           (1),
                                               mRL-utra-CarrierRSSI
                                                                           (2),
                                               mRL-FDD-cpich-Ec-N0
                                                                           (3),
                                               mRL-FDD-cpich-RSCP
                                                                           (4),
                                               mRL-FDD-pathloss
                                                                           (5),
                                               mRL-TDD-primaryCCPCH-RSCP
                                                                           (6),
                                                                           (7),
                                               mRL-TDD-pathloss
                                               non-serving
                                                                           (8),
                                                                           (9) } (SIZE(1..16)),
                                               historic
                                                                   (0),
   ecid-utra-nodeB-ADSupported BIT STRING { bslist
                                             bslocation
                                                                   (1),
                                                                   (2),
                                             transmit-power
                                             antenna-gain
                                                                   (3),
                                             beam-width
                                                                   (4).
                                             transmit-direction
                                                                   (5),
                                             frequency-accuracy
                                                                   (6),
                                             non-serving
                                                                   (7) } (SIZE(1..16)),
                                                                   (0),
    ecid-utra-HNB-ADSupported
                               BIT STRING
                                           { bslist
                                             bslocation
                                                                   (1).
                                             locationreliability
                                                                  (2),
                                             transmit-power
                                                                   (3),
                                             frequency-accuracy
                                                                   (4),
                                             coveragearea
                                                                   (5),
                                             non-serving
                                                                   (6) } (SIZE(1..16)),
-- ASN1STOP
```

# OMA-LPPe-ECID-UTRA-ProvideCapabilities field descriptions

#### ecid-utra-MeasSupported

This field specifies the E-CID measurements supported by the target device for UTRA. This is represented by a bit string, with a one-value at the bit position means the particular measurement is supported; a zero-value means not supported. A zero-value in all bit positions in the bit string means only the basic Cell ID positioning method is supported by the target device for UTRA. The following bits are assigned for the indicated measurements.

measuredResultsList: inter-frequency measured results list information as defined in [25.331]

tdd-timingAdvance: timing advance for TDD

mRL-utra-CarrierRSSI: UTRA Carrier RSSI level in the measured results list

mRL-FDD-cpich-Ec-N0: CPICH Ec/Io value for FDD in the measured results list

mRL-FDD-cpich-RSCP: CPICH RSCP for FDD in the measured results list

mRL-FDD-pathloss: pathloss for FDD in the measured results list

mRL-TDD-primaryCCPCH-RSCP: primary CPICH RSCP for TDD in the measured results list

mRL-TDD-pathloss: pathloss for TDD in the measured results list

non-serving: E-CID measurements for non-serving UTRA networks (in addition to a serving network)

historic: historic UTRA E-CID measurements

# ecid-utra-nodeB-ADSupported

This field specifies the E-CID assistance data supported by the target device for UTRA node Bs. This is represented by a bit string, with a one-value at the bit position means the particular assistance data is supported; a zero-value means not supported. A zero-value in all bit positions or absence of this field means no assistance data is supported. The following bits are assigned for the indicated assistance data.

bslist: mandatory node B and cell information

bslocation: location of each node B

transmit-power: transmit power for each cell antenna-gain: antenna gain for each cell beam-width: beam width for each cell

transmit-direction: transmit direction for each cell frequency-accuracy: frequency accuracy for each cell

non-serving: information for non-serving UTRA networks in addition to the serving UTRA network (or information for multiple UTRA networks if the serving network is not UTRA)

#### ecid-utra-HNB-ADSupported

This field specifies the E-CID assistance data supported by the target device for UTRA HNBs. This is represented by a bit string, with a one-value at the bit position means the particular assistance data is supported; a zero-value means not supported. A zero-value in all bit positions or absence of this field means no assistance data is supported. The following bits are assigned for the indicated assistance data.

bslist: mandatory HNB and cell information

bslocation: location of each HNB

locationreliability: location reliability of each HNB

transmit-power: transmit power for each cell

frequency-accuracy: frequency accuracy for each cell

coveragearea: coverage area for each HNB

non-serving: information for non-serving UTRA networks in addition to the serving UTRA network (or information for multiple UTRA networks if the serving network is not UTRA)

# 6.5.7.8 UTRA ECID Capability Information Request

# OMA-LPPe-ECID-UTRA-RequestCapabilities

The OMA-LPPe-ECID-UTRA-RequestCapabilities is used to request UTRA ECID capabilities information from the target.

```
-- ASN1START

OMA-LPPe-ECID-UTRA-RequestCapabilities ::= SEQUENCE {
    ...
}

-- ASN1STOP
```

# 6.5.7.9 UTRA ECID Error Element

#### – OMA-LPPe-ECID-UTRA-Error

The IE *OMA-LPPe-ECID-UTRA-Error* is used by the location server or target device to provide UTRA E-CID error reasons to the target device or location server, respectively.

#### OMA-LPPe-ECID-UTRA-LocationServerErrorCauses

The IE *OMA-LPPe-ECID-UTRA-LocationServerErrorCauses* is used by the location server to provide UTRA E-CID error reasons to the target device.

```
-- ASN1START
OMA-LPPe-ECID-UTRA-LocationServerErrorCauses ::= SEQUENCE {
   cause ENUMERATED { undefined,
                                requestedADNotAvailable,
                                notAllrequestedADAvailable,
   nodeBMandatoryDataUnavailable
                                            NULL
                                                        OPTIONAL,
   nodeBLocationUnavailable
                                            NULL
                                                        OPTIONAL.
   nodeBcellTransmitPowerUnavailable
                                            NULL
                                                        OPTIONAL,
   nodeBcallAntennaGainUnavailable
                                           NULL
                                                        OPTIONAL,
   nodeBcellBeamWidthUnavailable
                                            NULL
                                                        OPTIONAL,
   nodeBcellTransmitDirectionUnavailable NULL
                                                        OPTIONAL,
   nodeBcellFrequencyAccuracyUnavailable NULL
                                                        OPTIONAL,
   nodeBnonservingADUnavailable
                                            NULL
                                                        OPTIONAL,
   hNBMandatoryDataUnavailable
                                            NULL
                                                        OPTIONAL,
   hNBLocationUnavailable
                                           NULL
                                                        OPTIONAL,
   hNBLocationReliabilityUnavailable NULL hNBcellTransmitPowerUnavailable NULL
                                                        OPTIONAL.
   hNBcellTransmitPowerUnavailable
                                            NULL
                                                        OPTIONAL,
                                            NULL
   hNBcellFrequencyAccuracyUnavailable
                                                        OPTIONAL.
   hNBCoverageAreaUnavailable
                                            NULL
                                                        OPTIONAL,
   hNBnonservingADUnavailable
                                            NULL
                                                        OPTIONAL,
 - ASN1STOP
```

#### OMA-LPPe-ECID-UTRA-LocationServerErrorCauses field descriptions

#### cause

This field provides a UTRA ECID specific error cause for the server applicable to provision of assistance data. If the cause value is 'requestedADNotAvailable', none of the requested assistance data could be provided and no further information needs to be included. If the cause value is 'notAllRequestedADAvailable', the server was able to provide some but not all requested UTRA ECID assistance data. In this case, the server should include any of the specific error indications as applicable. Note that inclusion of these fields is applicable when some of the associated information can be provided for some node Bs or HNBs but not for all node Bs and HNBs.

# OMA-LPPe-ECID-UTRA-TargetDeviceErrorCauses

The IE OMA-LPPe-ECID-UTRA-TargetDeviceErrorCauses is used by the target device to provide UTRA E-CID error

reasons to the location server.

```
-- ASN1START
OMA-LPPe-ECID-UTRA-TargetDeviceErrorCauses ::= SEQUENCE {
               ENUMERATED {
                              undefined,
                                requestedMeasurementsNotAvailable,
                                notAllrequestedMeasurementsPossible,
   mRLMeasurementsNotPossible
                                                        NULL
                                                                    OPTIONAL,
   tdd-timingAdvanceMeasurementNotPossible
                                                        NULL
   mRL-utra-CarrierRSSIMeasurementNotPossible
                                                                    OPTIONAL,
                                                        NULL
   mRL-FDD-cpich-Ec-N0MeasurementNotPossible
                                                        NULL
                                                                    OPTIONAL.
                                                                    OPTIONAL,
   mRL-FDD-cpich-RSCPMeasurementNotPossible
                                                        NULL
   mRL-FDD-pathlossMeasurementNotPossible
                                                        NULL
                                                                    OPTIONAL,
   mRL-TDD-primaryCCPCH-RSCPMeasurementNotPossible
                                                        NULL
                                                                    OPTIONAL,
   mRL-TDD-pathlossMeasurementNotPossible
                                                        NULL
                                                                    OPTIONAL,
   non-servingMeasurementsNotAvailable
                                                        NULL
                                                                    OPTIONAL,
   historicMeasurementsNotAvailable
                                                        NULL
                                                                    OPTIONAL,
-- ASN1STOP
```

#### OMA-LPPe-ECID-UTRA-TargetDeviceErrorCauses field descriptions

#### cause

This field provides a UTRA ECID specific error cause. If the cause value is 'requestedMeasurementsNotAvailable', none of the requested measurements could be provided and no further information needs to be included. If the cause value is 'notAllRequestedMeasurementsPossible', the target device was able to provide some but not all requested UTRA ECID measurements. In this case, the target device should include any of the other fields as applicable. An error cause shall not be included for omission of TDD measurements for an FDD cell or omission of FDD measurements for a TDD cell since these are not considered to be errors.

# 6.5.8 WLAN Enhanced Cell ID Positioning

This section defines support for positioning using measurements related to a WLAN AP.

#### 6.5.8.1 WLAN AP Assistance Data

## OMA-LPPe-WLAN-AP-ProvideAssistanceData

The *OMA-LPPe-WLAN-AP-ProvideAssistanceData* is used to provide assistance for UE-based and UE-assisted WLAN AP based methods.

# 6.5.8.2 WLAN AP Assistance Data Elements

# – OMA-LPPe-WLAN-DataSet

The IE *OMA-LPPe-WLAN-DataSet* is used by the location server to provide WLAN AP information for one set of WLAN APs.

```
-- ASN1START

OMA-LPPe-WLAN-DataSet ::= SEQUENCE {
```

#### 2016 Open Mobile Alliance All Rights Reserved.

```
plmn-Identity
                               SEQUENCE {
                                            SEQUENCE (SIZE (3)) OF INTEGER (0..9),
                                   mcc
                                    mnc
                                            SEQUENCE (SIZE (2..3)) OF INTEGER (0..9)
                                      OPTIONAL,
   reference-point
                               OMA-LPPe-ReferencePoint
                                                           OPTIONAL,
                                                                       --Cond APlocations
                               Supported-Channels-11a OPTIONAL,
   supported-channels-11a
   supported-channels-11bg
                               Supported-Channels-11bg OPTIONAL,
                               SEQUENCE (SIZE (1..maxWLANAPs)) OF OMA-LPPe-WLAN-AP-Data,
   wlan-ap-list
maxWLANAPs INTEGER ::= 128
Supported-Channels-11a ::= SEQUENCE {
         BOOLEAN,
         BOOLEAN,
   ch36
   ch38
           BOOLEAN,
   ch40 BOOLEAN,
   ch42 BOOLEAN,
   ch44
           BOOLEAN,
   ch46
           BOOLEAN,
   ch48 BOOLEAN,
   ch52 BOOLEAN,
   ch56
           BOOLEAN,
   ch60 BOOLEAN,
   ch64 BOOLEAN,
   ch149
           BOOLEAN,
   ch153
           BOOLEAN,
   ch157 BOOLEAN,
   ch161 BOOLEAN
Supported-Channels-11bg ::= SEQUENCE {
   ch1 BOOLEAN, ch2 BOOLEAN,
   ch3 BOOLEAN,
   ch4 BOOLEAN,
   ch5 BOOLEAN,
   ch6 BOOLEAN,
   ch7 BOOLEAN,
   ch8 BOOLEAN, ch9 BOOLEAN,
   ch10 BOOLEAN,
   ch11 BOOLEAN,
   ch12 BOOLEAN,
   ch13 BOOLEAN,
   ch14 BOOLEAN
-- ASN1STOP
```

Conditional presence	Explanation
APlocations	The field is mandatory when one or more WLAN AP locations are provided for the WLAN
	AP set and a default reference point is not provided in LPPe common IEs.

#### OMA-LPPe-WLAN-DataSet field descriptions

#### plmn-Identity

This field identifies any PLMN operator who manages the WLAN APs via any wide area PLMN owned by the operator and accessible from each of the WLAN APs. PLMN ID is defined in [23.003]. This field is optional.

#### reference-point

This field specifies a reference location for the locations of the WLAN APs in the data set. If this field is absent, the reference location is provided by the default reference point in LPPe common IEs.

#### supported-Channels-11a

This parameter defines the superset of all channels supported by all WLAN APs in the data set of type 801.11a. This parameter is optional.

#### supported-Channels-11bg

This parameter defines the superset of all channels supported by all WLAN APs in the data set of type 801.11b or 802.11g. This parameter is optional.

#### wlan-ap-list

This parameter provides information for one or more WLAN APs in the data set.

### OMA-LPPe-WLAN-AP-Data

The IE *OMA-LPPe-WLAN-AP-Data* is used by the location server to provide information for one WLAN AP as part of WLAN AP assistance data.

```
-- ASN1START
OMA-LPPe-WLAN-AP-Data ::= SEQUENCE {
                                   OMA-LPPe-WLAN-AP-ID,
   wlan-ap-id
   relative-location
                                   OMA-LPPe-RelativeLocation
                                                                   OPTIONAL.
   location-reliability
                                   INTEGER (1..100)
                                                                   OPTIONAL,
   wlan-ap-Type-Data
                                   SEQUENCE (SIZE (1..maxWLANTypes)) OF OMA-LPPe-WLAN-AP-Type-Data,
   coverageArea
                                   OMA-LPPe-WLANFemtoCoverageArea OPTIONAL,
                                                                              --Cond oneonly
maxWLANTypes
                INTEGER ::= 5
-- ASN1STOP
```

Conditional presence	Explanation
Oneonly	The field shall be provided when requested and available but shall be provided once only –
	either in OMA-LPPe-WLAN-AP-Data (applicable to all WLAN types) or in OMA-LPPe-
	WLAN-AP-Type-Data (applicable to each distinct WLAN type) but not in both

#### OMA-LPPe-WLAN-AP-Data field descriptions

#### relative-location

This field provides the location and optional uncertainty in location of the WLAN AP relative to the reference point for this data set. This field shall be provided if requested and available.

# location-reliability

The field provides the reliability R of the WLAN AP location. The probability that the WLAN AP location has not changed given as a percentage. R may be based on both historic change or persistence of the AP location over a period of time and the time interval since the AP location was last provided to or verified by the server. Note that location reliability is distinct from location accuracy and refers to the possibility of a WLAN AP having been moved to a new location. This field shall be provided if requested and available.

#### wlan-ap -Type-Data

This field provides information for one or more WLAN AP types (e.g. for a multi-band and/or multimode device) sharing a common physical AP.

#### coverageArea

This parameter provides the coverage area of the WLAN AP for each WLAN type supported

# OMA-LPPe-WLAN-AP-Type-Data

The IE *OMA-LPPe-WLAN-AP-Type-Data* is used by the location server to provide information for a particular type of WLAN AP.

Conditional presence	Explanation
Oneonly	The field shall be provided when requested and available but shall be provided once only –
	either in OMA-LPPe-WLAN-AP-Data (applicable to all WLAN types) or in OMA-LPPe-
	WLAN-AP-Type-Data (applicable to each distinct WLAN type) but not in both

# Wlan-AP-Type This field provides the type of the WLAN AP. transmit-power This field specifies the transmit power of the WLAN AP for beacon frames in dBm. This field shall be provided if requested and available. antenna-gain This field specifies the antenna gain in dBi. This field shall be provided if requested and available. coverageArea

# 6.5.8.3 WLAN AP Assistance Data Request

# OMA-LPPe-WLAN-AP-RequestAssistanceData

This parameter provides the coverage area of the WLAN AP for a particular WLAN type

The OMA-LPPe-WLAN-AP-RequestAssistanceData is used to request assistance for UE-based and UE-assisted WLAN AP location methods.

```
-- ASN1START
OMA-LPPe-WLAN-AP-RequestAssistanceData ::= SEQUENCE {
   requestedAD BIT STRING { aplist
                                                          (0),
                                    aplocation
                                                          (1),
                                    locationreliability
                                                          (2),
                                    transmit-power
                                                          (3),
                                    antenna-gain
                                                          (4),
                                    coveragearea
                                                          (5),
                                    non-serving
                                                          (6) } (SIZE(1..16)),
   requestedAPTypes
                      OMA-LPPe-WLAN-AP-Type-List,
}
 - ASN1STOP
```

#### OMA-LPPe-WLAN-AP-RequestAssistanceData field descriptions

#### requestedAD

This parameter specifies the WLAN AP assistance data requested. This is represented by a bit string, with a one-value at the bit position means the particular assistance data is requested; a zero-value means not requested. The following assistance data types are included:

aplist: include mandatory WLAN AP information

aplocation: include the location of each WLAN AP if available

locationreliability: include the reliability of the WLAN AP location if available transmit-power: include the transmit power for each WLAN AP if available

antenna-gain: include the antenna gain for each WLAN AP if available

coveragearea: include the coverage area for each WLAN AP if available

non-serving: include information for WLAN APs belonging to different operators than the serving WLAN AP in addition to WLAN APs belonging to the same operator (or include information for multiple WLAN AP data sets if the serving WLAN AP is not associated with a PLMN operator or if the target device is not served by a WLAN AP)

#### requestedAPTypes

This parameter lists the WLAN AP types for which assistance data is requested.

#### 6.5.8.4 WLAN AP Location Information

### OMA-LPPe-WLAN-AP-ProvideLocationInformation

The *OMA-LPPe-WLAN-AP-ProvideLocationInformation* is used to provide measurements (UE-assisted) for one or more WLAN APs and at both current and historic times.

```
-- ASN1START
OMA-LPPe-WLAN-AP-ProvideLocationInformation ::= SEQUENCE {
    wlan-AP-CombinedLocationInformation SEQUENCE (SIZE (1..maxWLANAPSize)) OF
                                                 OMA-LPPe-WLAN-AP-LocationInformationList
                                                                                             OPTIONAL,
    wlan-AP-Error
                                        OMA-LPPe-WLAN-AP-Error
                                                                                              OPTIONAL,
OMA-LPPe-WLAN-AP-LocationInformationList ::= SEQUENCE {
    \verb| wlan-AP-LocationInformation| & OMA-LPPe-WLAN-AP-LocationInformation|, \\
    relativeTimeStamp
                                        INTEGER (0..65535) OPTIONAL,
    servingFlag
                                        BOOLEAN.
maxWLANAPSize
                INTEGER ::= 64
-- ASN1STOP
```

# $OMA-LPPe-WLAN-AP-Provide Location Information\ field\ descriptions$

#### wlan-AP-CombinedLocationInformation

This parameter provides measurements for one or more WLAN APs at the current time and/or for historic times. This parameter supports part of the Location ID and Multiple Location IDs parameters in SUPL 2.0.

#### wlan-AP-Error

This parameter provides error information when not all requested WLAN AP measurements can be reported. This parameter should be included when some but not all requested measurements are reported and shall be included when no requested measurements are reported.

#### relativeTimeStamp

This parameter shall be included for historic WLAN AP measurements and provides the time of the historic measurements relative to current time in units of 0.01 seconds. If absent, current time is implied which is equivalent to a relative TimeStamp of zero. Current time refers to the time when the target sends WLAN AP measurements to the server.

#### OMA-LPPe-WLAN-AP-ProvideLocationInformation field descriptions

#### servingFlag

This parameter indicates whether a set of WLAN AP measurements were obtained for a serving WLAN AP (TRUE) or a non-serving WLAN AP (FALSE). A target device with multiple radio support may indicate more than one type of serving access for the same time instant.

#### 6.5.8.5 WLAN AP Location Information Elements

## OMA-LPPe-WLAN-AP-LocationInformation

The IE *OMA-LPPe-WLAN-AP-LocationInformation* is used by the target device to provide measurements to the server for a serving or non-serving WLAN AP. Measurements are based on those defined in [IEEE 802.11].

```
-- ASN1START
OMA-LPPe-WLAN-AP-LocationInformation ::= SEQUENCE {
      apMACAddress
                                           OMA-LPPe-WLAN-AP-ID,
                                           OCTET STRING (SIZE (1..32))
                                                                                             OPTIONAL,
     apSSID OCTET STRING (SIZE (1..32)) OPTIONAL, apSignaltoNoise INTEGER(-127..128) OPTIONAL, apDeviceType OMA-LPPe-WLAN-AP-Type OPTIONAL, apPHYtype OMA-LPPe-WLAN-AP-HY-Type OPTIONAL, apSignalStrength INTEGER(-127..128) OPTIONAL, apChannelFrequency INTEGER(0..256) OPTIONAL, apRoundTripDelay OMA-LPPe-WLAN-RTD OPTIONAL, ueTransmitPower INTEGER(-127..128) OPTIONAL, ueAntennaGain INTEGER (-127..128) OPTIONAL, apReportedLocation OMA-LPPe-WLAN-ReportedLocation OPTIONAL,
      apSSID
     apTransmitPower INTEGER (-127..128) OPTIONAL, apAntennaGain INTEGER (-127..128) OPTIONAL, ueSignaltoNoise INTEGER (-127..128) OPTIONAL, ueSignalStrength INTEGER (-127..128) OPTIONAL, apSignalStrength
      apSignalStrengthDelta INTEGER (0..1) OPTIONAL, -- Cond APSSDelta
      ueSignalStrengthDelta INTEGER (0..1) OPTIONAL, -- Cond UESSDelta
     apSignaltoNoiseDelta INTEGER (0..1) OPTIONAL, -- Cond APSNDelta ueSignaltoNoiseDelta INTEGER (0..1) OPTIONAL, -- Cond UESNDelta operatingClass INTEGER (0..255) OPTIONAL,
                                                 BIT STRING (SIZE (48)) OPTIONAL
      ueMacAddress
OMA-LPPe-WLAN-AP-PHY-Type ::= ENUMERATED { unknown, any, fhss, dsss, irbaseband, ofdm, hrdsss, erp,
                                                                    ht, ihv, ... }
OMA-LPPe-WLAN-RTD ::= SEQUENCE {
     rTDValue INTEGER(0..16777215),
      rTDUnits
                         OMA-LPPe-WLAN-RTDUnits,
     rTDAccuracy INTEGER(0..255)
                                                             OPTIONAL.
OMA-LPPe-WLAN-RTDUnits ::= ENUMERATED {
      microseconds,
      hundredsofnanoseconds,
     tensofnanoseconds,
     nanoseconds,
      tenthsofnanoseconds.
}
OMA-LPPe-WLAN-ReportedLocation ::= SEQUENCE {
      locationDataLCI
                                                        OMA-LPPe-WLAN-LocationDataLCI
                                                                                                                      OPTIONAL,
OMA-LPPe-WLAN-LocationDataLCI ::= SEQUENCE {
      latitudeResolution BIT STRING (SIZE (6)), latitude BIT STRING (SIZE (34))
                                           BIT STRING (SIZE (34)),
      longitudeResolution BIT STRING (SIZE (6)),
```

Conditional presence	Explanation
APSSDelta	This parameter is conditional and may be used if the apSignalStrength IE is used. Otherwise
	this parameter must not be used.
UESSDelta	This parameter is conditional and may be used if the ueSignalStrength IE is used. Otherwise
	this parameter must not be used.
APSNDelta	This parameter is conditional and may be used if the apSignaltoNoiseIE is used. Otherwise
	this parameter must not be used.
UESNDelta	This parameter is conditional and may be used if the ueSignaltoNoise IE is used. Otherwise
	this parameter must not be used.

#### OMA-LPPe-WLAN-AP-LocationInformation field descriptions

#### apMACAddress

This field provides the 48 bit MAC address of the reported WLAN AP (which is identical to the BSSID of the AP).

#### apSSID

This field provides the SSID of the wireless network served by the AP.

#### apSignaltoNoise

This field provides the AP signal to noise ratio of a beacon, probe response or measurement pilot frame in dB as measured at the target.

#### *apDeviceType*

This field provides the AP device type – 802.11a, 802.11b, 802.11g, 802.11n, 802.11ac or 802.11ad. The AP device type refers to the device type being used for signalling as opposed to the capability of the AP (for instance an 802.11n capable AP in e.g., 802.11a signalling mode).

## apPHYtype

This field provides the IEEE 802.11 PHY and media type. The enumerated values are as follows:

```
unknown
                             specifies an unknown or uninitialized PHY type.
                             specifies any PHY type.
any
                             specifies a frequency-hopping spread-spectrum (FHSS) PHY.
fhss
dsss
                             specifies a direct sequence spread spectrum (DSSS) PHY type.
irbaseband
                             specifies an infrared (IR) baseband PHY type.
ofdm
                             specifies an orthogonal frequency division multiplexing (OFDM) PHY type.
hrdsss
                             specifies a high-rate DSSS (HRDSSS) PHY type.
                             specifies an extended rate PHY type (ERP).
erp
ht
                             specifies the 802.11n PHY type.
ihv
                             specifies a PHY type that is developed by an independent hardware vendor (IHV).
```

# apSignalStrength

This field provides the AP signal strength (RSSI) of a beacon frame, probe response frame or measurement pilot frame measured at the target in dBm on the channel indicated by *apChannelFrequency* field.

#### *apChannelFrequency*

This field provides the AP channel number identification of the reported WLAN AP.

#### apRoundTripDelay

This field provides the measured round trip delay between the target and WLAN AP and optionally the accuracy expressed as the standard deviation of the delay. Units for each of these are 1000ns, 10ns, 10ns, 1ns or 0.1ns.

#### OMA-LPPe-WLAN-AP-LocationInformation field descriptions

#### *ueTransmitPower*

This field provides the transmit power used by the target to access the WLAN AP in dBm

#### *ueAntennaGain*

This field provides the antenna gain of the target in dBi for transmission to the WLAN AP

#### apReportedLocation

This field provides the location of the WLAN AP

#### *locationDataLCI*

This field provides the reported location of the AP in form of the Location Configuration Information (LCI) defined in [IEEE 802.11][RFC 3825] and includes the following subfields:

*latitudeResolution*: 6-bits indicating the number of valid bits in the fixed-point value of *latitude*.

(This value is the number of high-order Latitude bits that should be considered valid. Any bits entered to the right of this limit should not be considered valid.

Values above decimal 34 are undefined and reserved.)

latitude: A 34-bits fixed point value consisting of 9-bits of integer and 25-bits of fraction

indicating the Latitude (+/- 90 degrees) of the AP.

longitudeResolution: 6-bits indicating the number of valid bits in the fixed-point value of longitude.

(This value is the number of high-order Longitude bits that should be considered valid. Any bits entered to the right of this limit should not be considered valid.

Values above decimal 34 are undefined and reserved.)

longitude: A 34-bits fixed point value consisting of 9-bits of integer and 25-bits of fraction

indicating the Longitude (+/- 180 degrees) of the AP.

altitudeType: Defines the altitude type. Codes defined are:

1: Meters of altitude.

2: Building floors of altitude. altitude value 0.0 represents the floor level

associated with ground level.

*altitudeResolution*: 6-bits indicating the number of valid bits in the *altitude*.

(This value is the number of high-order Altitude bits that should be considered valid. Any bits entered to the right of this limit should not be considered valid.

Values above decimal 30 are undefined and reserved.)

altitude: A 30-bit fixed point value consiting of 22-bits of integer and 8-bits of fraction

indicating the Altitude of the AP in units defined by *altitudeType*.

datum: Defines the map datum used for the coordinates. Codes defined are:

1: World Geodetic System 1984 (WGS-84)

2: North American Datum 1983 (NAD-83) with North American Vertical Datum

1988 (NAVD-88)

3: North American Datum 1983 (NAD-83) with Mean Lower Low Water (MLLW)

vertical datum.

#### apTransmitPower

This field provides the power the AP transmits on a beacon, probe response or measurement pilot frame in dBm.

## apAntennaGain

This field provides the antenna gain of the AP in dBi

#### *ueSignaltoNoise*

This field provides the target's signal to noise ratio measured at the AP in dB.

#### ueSignalStrength

This field provides the target's signal strength (RSSI) measured at the AP on the channel indicated by the *apChannelFrequency* field in dBm.

#### apSignalStrengthDelta

This parameter is used when the AP's signal strength (measured at the target) resolution is 0.5 dB (as opposed to 1.0 dB when this parameter is not used). Range: INTEGER (0..1), Units: 0.5 dB

The AP signal strength is then: (apSignalStrength + apSignalStrengthDelta).

# 2016 Open Mobile Alliance All Rights Reserved.

#### OMA-LPPe-WLAN-AP-LocationInformation field descriptions

# ueSignalStrengthDelta

This parameter is used when the target's signal strength (measured at the AP) resolution is 0.5 dB (as opposed to 1.0 dB when this parameter is not used). Range: INTEGER (0..1), Units: 0.5 dB

The target signal strength is then: (ueSignalStrength + ueSignalStrengthDelta).

#### apSignaltoNoiseDelta

This parameter is used when the AP's signal to noise ratio (measured at the target) resolution is 0.5 dB (as opposed to 1.0 dB when this parameter is not used). Range: INTEGER (0..1), Units: 0.5 dB

The AP signal to noise ratio is then: (apSignaltoNoise + apSignaltoNoiseDelta).

#### ueSignaltoNoiseDelta

This parameter is used when the target's signal to noise ratio (measured at the AP) resolution is 0.5 dB (as opposed to 1.0 dB when this parameter is not used). Range: INTEGER (0..1), Units: 0.5 dB

The target signal to noise ratio is then: (ueSignaltoNoise + ueSignaltoNoiseDelta).

#### operating Class

This parameter defines the Operating Class as defined in [IEEE 802.11].

#### *ueMacAddress*

This parameter defines the target's MAC address.

# 6.5.8.6 WLAN AP Location Information Request

# OMA-LPPe-WLAN-AP-RequestLocationInformation

The IE OMA-LPPe-WLAN-AP-RequestLocationInformation is used to request WLAN AP measurements (UE-assisted).

```
-- ASN1START
OMA-LPPe-WLAN-AP-RequestLocationInformation ::= SEQUENCE {
    requestedMeasurements BIT STRING {
                                              apSSID
                                             apSN
                                                          (1),
                                              apDevType
                                                          (2),
                                              apPhyType
                                                          (3),
                                              apRSSI
                                                          (4),
                                              apChanFreq (5),
                                              apRTD
                                                          (6),
                                             ueTP
                                                          (7),
                                              ueAG
                                                          (8),
                                              apRepLoc
                                                          (9),
                                             non-serving (10),
                                             historic
                                                          (11),
                                                          (12),
                                              apTP
                                                          (13),
                                              apAG
                                             ueSN
                                                          (14),
                                                          (15)} (SIZE(1..16)),
                                             ueRSSI
    additionalRequestedMeasurements BIT STRING {
                                             ueMacAddr
                                                          (1)} (SIZE(1..16)) OPTIONAL
-- ASN1STOP
```

#### OMA-LPPe-WLAN-AP-RequestLocationInformation field descriptions

#### requestedMeasurements

This field specifies the WLAN AP measurements requested. This is represented by a bit string, with a one-value at the bit position means the particular measurement is requested; a zero-value means not requested. The following measurement requests can be included.

apSSID: SSID of the WLAN apSN: AP S/N received at the target apDevType: AP Device type apPhyType: AP PHY type apRSSI: AP signal strength at the target apChanFreq: AP channel/frequency of Tx/Rx apRTD: Round Trip Delay between target and AP ueTP: target transmit power ueAG: target antenna gain apRepLoc: AP Location as reported by AP non-serving: measurements for non-serving WLAN APs (in addition to a serving WLAN AP)

historic: historic WLAN AP measurements (in addition to current measurements)

apTP: AP transmit power apAG: AP antenna gain

ueSN: UE S/N received at the AP ueRSSI: target signal strength at the AP

# additionalRequestedMeasurements

This field specifies additional WLAN AP measurements that are requested. This is represented by a bit string, with a one-value at the bit position means the particular measurement is requested; a zero-value means not requested. The following measurement requests can be included.

oc: operating class ueMacAddr: UE MAC address

#### 6.5.8.7 WLAN AP Capability Information

# OMA-LPPe-WLAN-AP-ProvideCapabilities

The IE OMA-LPPe-WLAN-AP-ProvideCapabilities is used by the target to provide its capabilities for WLAN AP positioning to the server.

```
-- ASN1START
OMA-LPPe-WLAN-AP-ProvideCapabilities ::= SEQUENCE {
    wlan-ecid-MeasSupported BIT STRING {
                                             apSSID
                                                          (0),
                                             apSN
                                                          (1),
                                             apDevType
                                                         (2).
                                             apPhyType
                                                          (3),
                                             apRSSI
                                                          (4),
                                             apChanFreq (5),
                                             apRTD
                                                          (6),
                                             петр
                                                          (7),
                                             ueAG
                                                          (8),
                                             apRepLoc
                                                         (9),
                                             non-serving (10),
                                             historic
                                                          (11),
                                             apTP
                                                          (12).
                                             apAG
                                                          (13),
                                             ueSN
                                                         (14),
                                             ueRSSI
                                                                  (SIZE(1..16)),
                                                         (15)}
                                OMA-LPPe-WLAN-AP-Type-List
    wlan-types-Supported
                                                                  OPTIONAL.
    ap-Capability
                                OMA-LPPe-WLAN-AP-Capability
                                                                  OPTIONAL,
    wlan-ap-ADSupported BIT STRING {aplist
                                                              (0),
                                      aplocation
                                                              (1),
                                      locationreliability
                                                              (2),
                                      transmit-power
                                                              (3),
                                      antenna-gain
                                                              (4),
                                      coveragearea
                                                              (5),
                                      non-serving
                                                              (6) } (SIZE(1..16)),
```

#### OMA-LPPe-WLAN-AP-ProvideCapabilities field descriptions

# wlan-ecid-MeasSupported

This field specifies the E-CID measurements supported by the target device when accessing a WLAN AP. This is represented by a bit string, with a one-value at the bit position means the particular measurement is supported; a zero-value means not supported. A zero-value in all bit positions in the bit string means only the basic WLAN positioning method is supported by the target device which is reporting of the WLAN AP identity. The following bits are assigned for the indicated measurements.

```
apSSID: SSID of the WLAN
apSN: AP S/N received at the target
apDevType: AP Device type
apPhyType: AP PHY type
apRSSI: AP signal strength at the target
apChanFreq: AP channel/frequency of Tx/Rx
apRTD: Round Trip Delay between target and AP
ueTP: target transmit power
ueAG: target antenna gain
apRepLoc: AP Location as reported by AP
non-serving: measurements for a non-serving WLAN AP (in addition to a serving WLAN AP)
historic: historic WLAN AP measurements
apTP: AP transmit power
apAG: AP antenna gain
ueSN: UE S/N received at the AP
ueRSSI: target signal strength at the AP
```

#### wlan-types-Supported

This field provides the WLAN AP types supported by the target device when functioning as a WLAN station. This is represented by a bit string, with a one-value at the bit position means the particular WLAN type is supported; a zero-value means not supported. This field shall be provided if the supported WLAN AP types are available.

#### ap-Capability

This parameter if present indicates that the target can function as a WLAN AP (e.g. as a mobile broadband router). The parameter provides the MAC address of the target and the WLAN types supported when functioning as an AP.

#### wlan-ap-ADSupported

This field specifies the WLAN AP assistance data supported by the target device. This is represented by a bit string, with a one-value at the bit position means the particular assistance data is supported; a zero-value means not supported. A zero-value in all bit positions or absence of this field means no assistance data is supported. The following bits are assigned for the indicated assistance data.

```
aplist: mandatory WLAN AP data aplocation: location of each WLAN AP locationreliability: reliability of WLAN AP location transmit-power: transmit power for each WLAN AP antenna-gain: antenna gain for each WLAN AP coveragearea: coverage area for each WLAN AP non-serving: information for WLAN APs belonging to
```

non-serving: information for WLAN APs belonging to a different operator than the serving WLAN AP (or information for multiple WLAN AP data sets if the serving WLAN AP is not associated with a PLMN operator or if the target device is not served by a WLAN AP)

#### OMA-LPPe-WLAN-AP-ProvideCapabilities field descriptions

#### additional-wlan-ecid-MeasSupported

This field specifies the additional E-CID measurements supported by the target device when accessing a WLAN AP. This is represented by a bit string, with a one-value at the bit position means the particular measurement is supported; a zero-value means not supported. A zero-value in all bit positions in the bit string means only the basic WLAN positioning method is supported by the target device which is reporting of the WLAN AP identity. The following bits are assigned for the indicated measurements.

```
oc: operating class
ueMacAddr: UE MAC address
```

# 6.5.8.8 WLAN AP Capability Information Request

# OMA-LPPe-WLAN-AP-RequestCapabilities

The IE *OMA-LPPe-WLAN-AP-RequestCapabilities* is used to request WLAN AP positioning capabilities information from the target.

```
-- ASN1START

OMA-LPPe-WLAN-AP-RequestCapabilities ::= SEQUENCE {
    ...
}

-- ASN1STOP
```

#### 6.5.8.9 WLAN AP Error Element

#### OMA-LPPe-WLAN-AP-Error

The IE *OMA-LPPe-WLAN-AP-Error* is used by the location server or target device to provide error reasons for WLAN AP positioning to the target device or location server, respectively.

#### WLAN-AP-LocationServerErrorCauses

The IE WLAN-AP-LocationServerErrorCauses is used by the location server to provide error reasons for WLAN AP positioning to the target device.

```
-- ASN1START
OMA-LPPe-WLAN-AP-LocationServerErrorCauses ::= SEQUENCE {
                                        ENUMERATED {undefined,
   cause
                                                    requestedADNotAvailable,
                                                    notAllrequestedADAvailable,
   apMandatoryDataUnavailable
                                        NULL
                                                    OPTIONAL,
    apLocationsUnavailable
                                        NULL
                                                    OPTIONAL,
   apLocationReliabilityUnavailable
                                        NULL
                                                    OPTIONAL.
   apTransmitPowerUnavailable
                                        NULL
                                                    OPTIONAL,
   apAntennaGainUnavailable
                                        NULL
                                                    OPTIONAL,
   apCoverageAreaUnavailable
                                        NIII.I.
                                                    OPTIONAL,
   nonservingADUnavailable
                                        NULL
                                                    OPTIONAL,
   apTPNotAvailable
                                            NULL
                                                         OPTIONAL,
   apAGNotAvailable
                                            NULL
                                                        OPTIONAL,
    ueSNNotAvailable
                                            NULL
                                                        OPTIONAL,
   ueRSSINotAvailable
                                                        OPTIONAL.
```

```
ocNotAvailable NULL OPTIONAL }
-- ASN1STOP
```

#### OMA-LPPe-WLAN-AP-LocationServerErrorCauses field descriptions

#### cause

This field provides a WLAN AP specific error cause for the server applicable to provision of assistance data. If the cause value is 'requestedADNotAvailable', none of the requested assistance data could be provided and no further information needs to be included. If the cause value is 'notAllRequestedADAvailable', the server was able to provide some but not all requested WLAN AP assistance data. In this case, the server should include any of the specific error indications as applicable. Note that inclusion of these fields is applicable when some of the associated information can be provided for some WLAN APs but not for all WLAN APs.

# WLAN-AP-TargetDeviceErrorCauses

The IE WLAN-AP-TargetDeviceErrorCauses is used by the target device to provide error reasons for WLAN AP positioning to the location server.

```
-- ASN1START
OMA-LPPe-WLAN-AP-TargetDeviceErrorCauses ::= SEQUENCE {
                                             ENUMERATED {undefined,
    cause
                                                          requestedMeasurementsNotAvailable,
                                                         notAllrequestedMeasurementsPossible,
                                             NULL
                                                          OPTIONAL,
    apSSIDnotAvailable
    apSNMeasurementNotPossible
                                             NULL
                                                         OPTIONAL.
    apDevTypeNotAvailable
                                             NULL
                                                         OPTIONAL,
    apPhyTypeNotAvailable
                                             NULL
                                                         OPTIONAL,
    apRSSIMeasurementNotPossible
                                             NULL
                                                         OPTIONAL.
    apChanFreqNotAvailable
                                             NULL
                                                         OPTIONAL,
    apRTDMeasurementNotPossible
                                             NULL
                                                         OPTIONAL,
    ueTPNotAvailable
                                             NULL
                                                         OPTIONAL,
    ueAGNotAvailable
                                             NULL
                                                         OPTIONAL,
    apRecLocNotAvailable
                                             NULL
                                                         OPTIONAL,
    non-servingMeasurementsNotAvailable
                                             NULL
                                                         OPTIONAL.
    historicMeasurementsNotAvailable
                                             NULL
                                                         OPTIONAL,
    apTPNotAvailable
                                             NULL
                                                         OPTIONAL,
    apAGNotAvailable
                                                         OPTIONAL,
    ueSNNotAvailable
                                                         OPTIONAL.
                                             NULL
    ueRSSINotAvailable
                                             NULL
                                                         OPTIONAL,
    ocNotAvailable
                                                         OPTIONAL,
                                             NULL
    ueMACAddressNotAvailable
                                                 NULL
                                                             OPTIONAL
 - ASN1STOP
```

#### OMA-LPPe-WLAN-AP-TargetDeviceErrorCauses field descriptions

#### cause

This field provides a WLAN AP specific error cause. If the cause value is 'requestedMeasurementsNotAvailable', none of the requested measurements could be provided and no further information needs to be included. If the cause value is 'notAllRequestedMeasurementsPossible', the target device was able to provide some but not all requested WLAN AP measurements. In this case, the target device should indicate those measurements that could not be obtained.

# 6.5.9 WiMax Enhanced Cell ID Positioning

This section defines support for WiMax ECID.

#### 6.5.9.1 WiMax ECID Location Information

#### OMA-LPPe-ECID-WiMax-ProvideLocationInformation

The OMA-LPPe-ECID-WiMax-ProvideLocationInformation is used to provide ECID measurements (UE-assisted) for one or more WiMax access networks and at both current and historic times.

```
-- ASN1START
OMA-LPPe-ECID-WiMax-ProvideLocationInformation ::= SEQUENCE {
    ecid-wimax-CombinedLocationInformation SEQUENCE (SIZE (1..maxWiMaxECIDSize)) OF
                                                  OMA-LPPe-ECID-WiMax-LocationInformationList OPTIONAL,
                                                  OMA-LPPe-ECID-WiMax-Error
                                                                                                OPTIONAL.
    ecid-wimax-Error
OMA-LPPe-ECID-WiMax-LocationInformationList ::= SEQUENCE {
    {\tt ecid-wimax-LocationInformation} \qquad \qquad {\tt OMA-LPPe-ECID-WiMax-LocationInformation},
    relativeTimeStamp
                                         INTEGER (0..65535) OPTIONAL,
                                         BOOLEAN,
   servingFlag
maxWiMaxECIDSize
                    INTEGER ::= 1264
-- ASN1STOP
```

#### OMA-LPPe-ECID-WiMax-ProvideLocationInformation field descriptions

#### ecid-wimax-CombinedLocationInformation

This parameter provides E-CID measurements for one or more WiMax networks at the current time and/or for historic times. This parameter supports part of the Location ID and Multiple Location IDs parameters in SUPL 2.0.

#### ecid-wimax-Error

This parameter provides error information when not all requested WiMax E-CID measurements can be reported. This parameter should be included when some but not all requested measurements are reported and shall be included when no requested measurements are reported.

#### relativeTimeStamp

This parameter shall be included for historic WiMax E-CID measurements and provides the time of the historic measurements relative to current time in units of 0.01 seconds. If absent, current time is implied which is equivalent to a relativeTimeStamp of zero. Current time refers to the time when the target sends WiMax E-CID measurements to the server.

# servingFlag

This parameter indicates whether a set of E-CID measurements were obtained for a serving WiMax access network (TRUE) or a non-serving WiMax access network (FALSE). A target device with multiple radio support may indicate more than one type of serving access network for the same time instant.

# 6.5.9.2 WiMax ECID Location Information Elements

#### OMA-LPPe-ECID-WiMax-LocationInformation

The IE *OMA-LPPe-ECID-WiMax-LocationInformation* is used by the target device to provide E-CID measurements for a serving or non-serving WiMax network to the server.

```
OMA-LPPe-ECID-WiMax-WimaxBsID ::= SEQUENCE {
   bsID-MSB BIT STRING (SIZE(24))
bsID-LSB BIT STRING (SIZE(24)),
                                               OPTIONAL,
OMA-LPPe-ECID-WiMax-WimaxRTD ::= SEQUENCE {
   rTD INTEGER (0..65535),
rTDstd INTEGER (0..1023)
                                          OPTIONAL.
OMA-LPPe-ECID-WiMax-WimaxNMRList ::= SEQUENCE (SIZE (1..maxWimaxBSMeas)) OF
                                                                          OMA-LPPe-ECID-WiMax-WimaxNMR
OMA-LPPe-ECID-WiMax-WimaxNMR ::= SEQUENCE {
   OPTIONAL.
                                                      OPTIONAL,
                                                      OPTIONAL,
                                                      OPTIONAL,
                                                     OPTIONAL,
                                                      OPTIONAL,
                                                       OPTIONAL,
                                                      OPTIONAL,
maxWimaxBSMeas INTEGER ::= 32
-- ASN1STOP
```

#### OMA-LPPe-ECID-WiMax-LocationInformation field descriptions

#### wimaxBsID

This field provides the identifier for the primary WiMax base station for which measurements are being reported. The ID contains 48 bits. The least significant 24 bits (bsID-LSB) are provided and optionally the most significant 24 bits (bsID-MSB). If not provided, bsID-MSB is assumed to be identical to that for the current serving BS or camped on network value.

#### wimaxRTD

This field provides the Round Trip Delay (rTD) between the target device and the WiMax BS in units of 10 ns and with a range of 0 -65535. The field also optionally includes the Standard deviation of the Round Trip Delay measurement (rTDstd) in units of 10 ns and with a range of 0-1023.

#### OMA-LPPe-ECID-WiMax-LocationInformation field descriptions

#### wimaxNMRList

This field provides a network measurement report for up to 32 other neighbour WiMax base stations. For each neighbour base station, the following parameters can be included:

wimaxBsID: base station ID encoded as for wimaxBsID above. This parameter is mandatory.

relDelay: Relative Delay as measured by the target device between the neighboring BS and the primary BS in units of 10 ns. This measurement is not applicable for the primary BS. The range is -32768 to 32767. This parameter is optional.

relDelaystd: Standard deviation of the Relative delay in units of 10 ns, range 0-1023. This parameter is optional.

rSSI: received signal strength of the neighbour BS at the target device in dBm. This is expressed in steps of 0.25 dBm, starting from -103.75 dBm. Encoded range is 0 -255. This parameter is optional.

rSSIstd: standard deviation of BS signal strength received at the target device in dB. Range is 0-63.

bSTxPower: the equivalent isotropic transmit power of the neighbour BS in steps of 0.25 dBm and starting from - 103.75 dBm. Encoded range is 0-255. This parameter is optional.

cINR: Carrier to Noise and Interference Ratio in dB of the neighbour BS as received at the target device. Range is 0-255. This parameter is optional.

cINRstd: standard deviation in dB of the BS Carrier to Noise and Interference Ratio as received at the target device. Range is 0-63.

bSLocation: Location of the neighbour BS as reported by the neighbour BS. This is optional and contains the following fields.

locationEncodingDescriptor: either LCI as in [RFC3825] or ASN.1 as in [X.694] llocationData: location value in the format defined in locationEncodingDescriptor and optional location accuracy in units of 0.1 meters.

# 6.5.9.3 WiMax ECID Location Information Request

# OMA-LPPe-ECID-WiMax-RequestLocationInformation

The OMA-LPPe-ECID-WiMax-RequestLocationInformation is used to request WiMax ECID measurements (UE-assisted).

```
-- ASN1START
OMA-LPPe-ECID-WiMax-RequestLocationInformation ::= SEQUENCE
                                                               (0),
    requestedMeasurements BIT STRING {
                                             rTD
                                                               (1),
                                              rTDstd
                                              nMR
                                                               (2),
                                             nMRrelDelay
                                                               (3),
                                              nMRrelDelaystd
                                                               (4),
                                              nMRrSSI
                                                               (5),
                                             nMRrSSIstd
                                                               (6),
                                             nMRbSTxPower
                                                               (7),
                                              nMRcINR
                                                               (8),
                                              nMRcINRstd
                                                               (9),
                                             nMRbSLocation
                                                               (10),
                                              non-serving
                                                               (11),
                                              historic
                                                               (12) } (SIZE(1..16)),
 - ASN1STOP
```

# OMA-LPPe-ECID-WiMax-RequestLocationInformation field descriptions

#### requestedMeasurements

This field specifies the WiMax E-CID measurements requested. This is represented by a bit string, with a one-value at the bit position means the particular measurement is requested; a zero-value means not requested. The following measurement requests can be included.

rTD; round trip delay to a primary (e.g. serving) BS

rTDstd: standard deviation of round trip delay

nMR: network measurement report for neighbouring BSs

nMRrelDelay: Relative Delay between the neighboring BS and the primary BS

nMRrelDelaystd: Standard deviation of the Relative delay

nMRrSSI: received signal strength of the neighbour BS

nMRrSSIstd: standard deviation of BS signal strength

nMRbSTxPower: transmit power of the neighbour BS

nMRcINR: Carrier to Noise and Interference Ratio of the neighbour BS

nMRcINRstd: standard deviation of the BS Carrier to Noise and Interference Ratio

bSLocation: Location of the neighbour BS as reported by the neighbour BS

non-serving: E-CID measurements for non-serving WiMax base stations (in addition to a serving base station)

historic: historic WiMax E-CID measurements (in addition to current measurements)

# 6.5.9.4 WiMax ECID Capability Information

# OMA-LPPe-ECID-WiMax-ProvideCapabilities

The OMA-LPPe-ECID-WiMax-ProvideCapabilites is used by the target to provide its WiMax ECID capabilities to the server.

```
-- ASN1START
OMA-LPPe-ECID-WiMax-ProvideCapabilities ::= SEQUENCE {
    ecid-wimax-MeasSupported
                               BIT STRING {
                                                                  (0),
                                                 rTDstd
                                                                  (1),
                                                                  (2),
                                                 nMR
                                                 nMRrelDelay
                                                                  (3),
                                                 nMRrelDelaystd (4),
                                                 nMRrSSI
                                                                  (5),
                                                 nMRrSSIstd
                                                                 (6),
                                                 nMRbSTxPower
                                                                  (7),
                                                 nMRcINR
                                                                 (8),
                                                 nMRcINRstd
                                                                 (9),
                                                 nMRbSLocation
                                                                 (10),
                                                 non-serving
                                                                 (11).
                                                                  (12) } (SIZE(1..16)),
                                                 historic
-- ASN1STOP
```

#### OMA-LPPe-ECID-WiMax-ProvideCapabilities field descriptions

#### ecid-wimax- MeasSupported

This field specifies the E-CID measurements supported by the target device for WiMax. This is represented by a bit string, with a one-value at the bit position means the particular measurement is supported; a zero-value means not supported. A zero-value in all bit positions in the bit string means only the basic Cell ID positioning method is supported by the target device for WiMax. The following bits are assigned for the indicated measurements.

rTD; round trip delay to a primary (e.g. serving) BS

rTDstd: standard deviation of round trip delay

nMR: network measurement report for neighbouring BSs

nMRrelDelay: Relative Delay between the neighboring BS and the primary BS

nMRrelDelaystd: Standard deviation of the Relative delay

nMRrSSI: received signal strength of the neighbour BS

nMRrSSIstd: standard deviation of BS signal strength

nMRbSTxPower: transmit power of the neighbour BS

nMRcINR: Carrier to Noise and Interference Ratio of the neighbour BS

nMRcINRstd: standard deviation of the BS Carrier to Noise and Interference Ratio

nMRbSLocation: Location of the neighbour BS as reported by the neighbour BS

non-serving: E-CID measurements for non-serving WiMax base stations (in addition to a serving base station)

historic: historic WiMax E-CID measurements

# 6.5.9.5 WiMax ECID Capability Information Request

# OMA-LPPe-ECID-WiMax-RequestCapabilities

The OMA-LPPe-ECID-WiMax-RequestCapabilities is used to request WiMax ECID capabilities information from the target.

```
-- ASN1START

OMA-LPPe-ECID-WiMax-RequestCapabilities ::= SEQUENCE {
    ...
}

-- ASN1STOP
```

### 6.5.9.6 WiMax ECID Error Element

#### OMA-LPPe-ECID-WiMax -Error

The IE *OMA-LPPe-ECID-WiMax-Error* is used by the location server or target device to provide WiMax E-CID error reasons to the target device or location server, respectively.

### OMA-LPPe-ECID-WiMax-LocationServerErrorCauses

The IE *OMA-LPPe-ECID-WiMax-LocationServerErrorCauses* is used by the location server to provide WiMax E-CID error reasons to the target device.

```
...
}
-- ASN1STOP
```

# OMA-LPPe-ECID-WiMax-TargetDeviceErrorCauses

The IE *OMA-LPPe-ECID-WiMax-TargetDeviceErrorCauses* is used by the target device to provide WiMax E-CID error reasons to the location server.

```
-- ASN1START
OMA-LPPe-ECID-WiMax-TargetDeviceErrorCauses ::= SEQUENCE {
                                                            undefined.
                                            ENUMERATED {
    cause
                                                            requestedMeasurementsNotAvailable,
                                                            notAllrequestedMeasurementsPossible,
                                                        OPTIONAL,
   rTDMeasurementNotPossible
                                            NULL
   rTDstdMeasurementNotPossible
                                            NULL
                                                        OPTIONAL,
   nMRMeasurementNotPossible
                                            NULL
                                                        OPTIONAL.
   nMRrelDelayMeasurementNotPossible
                                            NULL
                                                        OPTIONAL,
   nMRrelDelaystdMeasurementNotPossible
                                                        OPTIONAL,
                                            NULL
   nMRrSSIMeasurementNotPossible
                                            NULL
                                                        OPTIONAL,
   nMRrSSIstdMeasurementNotPossible
                                                        OPTIONAL,
                                            NULL
   nMRbSTxPowerMeasurementNotPossible
                                            NULL
                                                        OPTIONAL,
   nMRcINRMeasurementNotPossible
                                            NULL
                                                        OPTIONAL,
   nMRcINRstdMeasurementNotPossible
                                            NULL
                                                        OPTIONAL,
   nMRbSLocationNotAvailable
                                            NULL
                                                        OPTIONAL,
   non-servingMeasurementsNotAvailable
                                            NULL
                                                        OPTIONAL,
   historicMeasurementsNotAvailable
                                            NULL
                                                         OPTIONAL,
-- ASN1STOP
```

# $OMA-LPPe-ECID-WiMax-Target Device Error Causes \ field \ descriptions$

#### cause

This field provides a WiMax ECID specific error cause. If the cause value is 'requestedMeasurementsNotAvailable', none of the requested measurements could be provided and no further information needs to be included. If the cause value is 'notAllRequestedMeasurementsPossible', the target device was able to provide some but not all requested WiMax measurements. In this case, the target device should indicate the requested measurements that could not be provided.

# 6.5.10 Sensor Positioning

## 6.5.10.1 Sensor Assistance Data

# OMA-LPPe-Sensor-ProvideAssistanceData

The OMA-LPPe-Sensor-ProvideAssistanceData is used to provide assistance for sensor-based methods.

```
-- ASN1START

OMA-LPPe-Sensor-ProvideAssistanceData ::= SEQUENCE {
    ...,
    atmosphericPressureAD OMA-LPPe-AtmosphericPressureAD OPTIONAL
}

-- ASN1STOP
```

#### OMA-LPPe-Sensor-ProvideAssistanceData field descriptions

#### atmosphericPressureAD

This field is used to provide reference atmospheric pressure at nominal sea level, EGM96 to the target.

#### 6.5.10.2 Sensor Assistance Data Elements

# OMA-LPPe-AtmosphericPressureAD.

The *OMA-LPPe-AtmosphericPressureAD* is used to provide reference atmospheric pressure at nominal sea level, EGM96 to the target.

```
-- ASN1START
OMA-LPPe-AtmosphericPressureAD ::= SEQUENCE {
                                   INTEGER (-20000..10000),
   referencePressure
   period
                SEQUENCE {
                pressureValidityPeriod
                                               OMA-LPPe-ValidityPeriod,
                                                                        OPTIONAL,
                                                INTEGER (-128..127)
                referencePressureRate
                        OPTIONAL.
                SEQUENCE {
    area
                pressureValidityArea
                                               OMA-LPPe-PressureValidityArea.
                                                INTEGER (-128..127) OPTIONAL,
INTEGER (-128..127) OPTIONAL,
                gN-pressure
                gE-pressure
                                                                       OPTIONAL,
                        OPTIONAL,
OMA-LPPe-PressureValidityArea ::= SEQUENCE {
   centerPoint Ellipsoid-Point, -- coordinates of the center of the rectangular validity area
                        INTEGER (1..128), -- units in Kilometers
   validityAreaWidth
   validityAreaHeight
                               INTEGER (1..128), -- units in Kilometers
-- ASN1STOP
```

#### OMA-LPPe-AtmosphericPressureAD field descriptions

#### referencePressure

This field specifies the atmospheric pressure (Pa) nominal at sea level, EGM96 to the target. If *pressureValidityArea* is provided, the *referencePressure* applies to the center of the *pressureValidityArea*. The pressure within the *pressureValidityArea* outside the center can be calculated using the pressure gradients (*gN-pressure* and *gE-pressure*) if provided. If no northward and eastward pressure gradients are provided, the pressure is assumed to be constant throughout the pressureValidityArea. If no *referencePressureRate* is provided, the pressure is assumed to be constant at each location throughout the *pressureValidityPeriod*. The scale factor is 1 Pa. The value is added to the nominal pressure of 101325 Pa.

#### pressureValidityPeriod

This field specifies the start time and duration of the reference pressure validity period. If this parameter is not present, the atmospheric pressure assistance data is valid only at precisely the time the assistance data is received at the target.

#### referencePressureRate

This field specifies the rate of change of pressure. When this field is included, the referencePresssure applies only at the start of the pressureValidityPeriod. The scale factor is 10 Pa/hour,

#### pressureValiditvArea

This field specifies the area within which the provided atmospheric reference pressure is valid. If this field is not present, the provided atmospheric reference pressure is only valid at the target's position at the moment the atmospheric reference pressure is provided.

The pressure validity area is a rectangle defined by its Center Point (*centerPoint*), width (*validityAreaWidth*) and height (*validityAreaHeight*). Width is measured from the center along the latitude and height is measured from the center along the longitude. Width and height are measured as the total width and height of the rectangle. The scale factor is Km.

#### OMA-LPPe-AtmosphericPressureAD field descriptions

#### gN-pressure

This field specifies the northward gradient of the reference pressure calculated from the center of the *pressureValidityArea*. The scale factor is 10 Pa/Km. If this field is not provided, the gradient is assumed to be zero.

#### gE-pressure

This field specifies the eastward gradient of the reference pressure calculated from the center of the *pressureValidityArea*. The scale factor is 10 Pa/Km. If this field is not provided, the gradient is assumed to be zero.

# 6.5.10.3 Sensor Assistance Data Request

# OMA-LPPe-Sensor-RequestAssistanceData

The OMA-LPPe-Sensor-RequestAssistanceData is used to request assistance for sensor-based methods.

# 6.5.10.4 Sensor Assistance Data Request Elements

# OMA-LPP-PressureSensorAD.

The OMA-LPPe-PressureSensorAD is used to request atmospheric reference pressure assistance data.

```
-- ASN1START

OMA-LPPe-PressureSensorAD ::= SEQUENCE {
...
}

-- ASN1STOP
```

## 6.5.10.5 Sensor Location Information

#### OMA-LPPe-Sensor-ProvideLocationInformation

The OMA-LPPe-Sensor-ProvideLocationInformation is used to provide location information for sensor-based methods.

#### OMA-LPPe-Sensor-ProvideLocationInformation field descriptions

#### motionStateList

This field is used to provide one or more motion states to the server. The motion state may indicate e.g. that the target is stationary or that it is moving in a car.

#### sensorError

This field is used to provide error information on the sensor location information.

## atmosphericPressure

This field is used to provide the atmospheric pressure as measured by the target's pressure sensor. This field shall be included if requested and available.

# 6.5.10.6 Sensor Location Information Elements

#### OMA-LPPe-Sensor-MotionStateList

The *OMA-LPPe-Sensor-MotionStateList* carries target motion state information. The list allows for reporting up to eight motion state elements. Each element contains one primary motion state (the one with the highest sustained velocity) and optionally multiple secondary motion states in order to be able to describe, say, that the person carrying the target is walking (secondary motion) in a train (primary motion). The confidence represents the confidence of the primary motion state if no secondary motion state is included or the combination of primary+secondary, in case the secondary motion state is included.

```
-- ASN1START
OMA-LPPe-Sensor-MotionStateList ::= SEQUENCE (SIZE(1..8)) OF OMA-LPPe-Sensor-MotionStateElement
OMA-LPPe-Sensor-MotionStateElement ::= SEQUENCE {
   unknown,
                             stationary,
                             pedestrian.
                             running,
                             cycling,
                             car,
                             train,
                             aeroplane,
                             boat,
                             fidgeting,
   confidence
                         INTEGER(0..99),
   secondaryMotionState
                         BIT STRING {
                             stationary (0),
                             pedestrian (1),
                             running
                                        (2).
                             cycling
                                        (3),
                             car
                                        (4),
                             train
                                        (5),
                             aeroplane (6),
                                        (7),
                             boat
                                       (8) } (SIZE(1..16)) OPTIONAL,
                             fidgeting
-- ASN1STOP
```

#### OMA-LPPe-Sensor-MotionStateList field descriptions

#### primaryMotionState

This field specifies the primary motion state, i.e. the one with the heighest sustained speed.

#### confidence

This field specifies the confidence that the target is in the indicated motion state (primary+secondary).

Confidence is encoded as a truncated percentage. An encoded value of 0 therefore represents a confidence C where 0% <=C <1% percent. An encoded value of 1 represents a confidence C where 1%<=C<2%, and so on. An encoded value of 99 represents a confidence C where 99%<=C<100%.

#### secondaryMotionState

This field specifies one or more seconday motion states. Secondary motion states are indicated by the bit string, in which each bit position indicates a distinct secondary motion. The presence of two or more secondary motion states indicates that all occur simultaneously – e.g. fidgeting while stationary on a train.

Note: a secondary motion state which is set to false implies that the target is asserting that the motion state is not in effect.

# OMA-LPPe-AtmosphericPressure

The OMA-LPPe-AtmosphericPressure represents the atmospheric pressure measured by the target.

-- ASN1START

#### 2016 Open Mobile Alliance All Rights Reserved.

```
OMA-LPPe-AtmosphericPressure ::= SEQUENCE {
    pressureMeasurement OMA-LPPe-PressureMeasurement,
    pressureStats
                                           PressureStats OPTIONAL,
    calibrationPoints
                                            CalibrationPoints OPTIONAL,
PressureStats ::= SEQUENCE {
    sensorMeanPressure INTEGER sensorStddevPressure INTEGER
                                                 (30000..115000),
                                                 (0..2000)
                                                                     OPTIONAL,
    duration
                                  INTEGER
                                                 (5..40),
CalibrationPoints ::= SEQUENCE (SIZE (1..10)) OF SEQUENCE {
    pressure OMA-LPPe-PressureMeasurement,
time UTCTime,
location EllipsoidPointWithAltitudeAndUncertaintyEllipsoid,
motionState OMA-LPPe-Sensor-MotionStateList OPTIONAL,
velocity Velocity OPTIONAL,
    locationSource OMA-LPPe-LocationSource
                                                                     OPTIONAL,
-- ASN1STOP
```

#### OMA-LPPe-AtmosphericPressure field descriptions

#### pressureMeasurement

This field provides an instantaneous current atmospheric pressure at the target.

#### pressureStats

This field corresponds to the mean and (optional) standard deviation of the sensor(s) pressure measurement without any added or subtracted adjustment that prevailed for a time period (duration) immediately before the pressure measurement reported by the target was obtained. The scale factor for mean and standard deviation is 1 Pa. Time units are in seconds. For the pressureStats to be reported, the duration must be at least 5 seconds (maximum duration is 40 seconds). This field enables a server to remove noise from the current pressure measurement through averaging and evaluate the stability of the current pressure measurement (e.g. whether increasing or decreasing). A target may obtain the statistics while performing any other measurements requested by the server. The current pressure measurement (in *pressureMeasurement*) should be obtained exactly at the end of the duration for *pressureStats*.

#### calibrationPoints

This parameter provides a sequence of up to 10 calibration points for the target where both a 3D location and a pressure measurement were obtained by the target. Each calibration point includes the following mandatory and conditional fields.

pressure the measured pressure in units of Pa (mandatory)

time UTC time (mandatory)

location location of the target which must have been obtained without use of either the pressure

measurement or a terrain map (mandatory)

motionState the motion state of the target (mandatory if available) velocity the velocity of the target (mandatory if available)

locationSource the source(s) of the reported location (mandatory if available)

This parameter enables the server to calibrate the barometric sensor for the target and/or estimate its accuracy and stability. This parameter is compiled from historic pressure and location data stored in the target prior to reporting an atmospheric pressure measurement to the server. The parameter shall be included when calibration points are available. If possible, one calibration point should be reported for each of the last 10 days starting with the current day and should each correspond to the 3D location with minimum uncertainty volume obtained each day which may be approximated by the product of the X, Y and Z uncertainty values. A target that is unable to report 10 calibration points over a 10 day period should report up to 10 calibration points over a shorter or longer period in the same manner. If possible, a target that is environmentally aware (e.g. via use of other sensor data) should not report calibration points that appear to correspond to indoor or in vehicle locations when other calibration points are available that appear to correspond to outdoor locations.

#### OMA-LPPe-PressureMeasurement

The OMA-LPPe-PressureMeasurement is used to define an atmospheric pressure measurement.

```
-- ASN1START
OMA-LPPe-PressureMeasurement ::= SEQUENCE {
   sensorMeasurement
                                   INTEGER (30000..115000),
                                                                    OPTIONAL.
   adjustment
                                   INTEGER (-5000..5000)
   uncertainty
                                   SEQUENCE {
                                               INTEGER (0..1000),
                                    confidence INTEGER (1..100)
                                                                    OPTIONAL.
                                   INTEGER (-100..150)
                                                                   OPTIONAL,
    temperature
  ASN1STOP
```

#### OMA-LPPe-PressureMeasurement field descriptions

#### sensorMeasurement

This field specifies the measured atmospheric pressure in units of Pa (corresponding to a numerical altitude resolution of about 0.1m at sea level). This field shall be obtained from the measured atmospheric pressure output of one or more sensors on the target prior to any adjustment made externally to the sensor(s).

#### adiustment

This field specifies any adjustment in units of Pa applied by a target to the output of the sensor(s) to produce a more accurate atmospheric pressure. The adjustment may be enabled by previous calibration by the target of the sensor output using a known reference atmospheric pressure for a known location and altitude, by more accurate temperature related calibration data from the vendor of the sensor or by other means. The more accurate atmospheric pressure is obtained as follows and is not reported directly but only via the measurement and adjustment components:

accurate atmospheric pressure = sensorMeasurement + adjustment

The adjustment shall be provided whenever applied. If there is no adjustment, a target may omit the adjustment field. When omitted, a server shall assume a value of zero for the adjustment.

#### uncertainty

This field provides the expected range for the pressure measurement and the confidence as a percentage that the true pressure lies in a range of (measurement + adjustment - range) to (measurement + adjustment + range). This field is optional and shall be provided if available.

#### temperature

This field provides the temperature in degrees Celsius associated with the sensor(s) used for the pressure measurement and shall be provided if available. Note that the sensor temperature is internal to the target and may differ from the temperature outside the target if a different sensor is used to measure outside temperature.

# 6.5.10.7 Sensor Location Information Request

# OMA-LPPe-Sensor-RequestLocationInformation

The OMA-LPPe-Sensor-RequestLocationInformation is used to request location information for sensor-based methods.

Conditional presence	Explanation
MotionStateReq	The field is mandatory present if the server requests for primary motion state measurements;
	otherwise it is not present.
AtmosphericPressureReq	The field is mandatory present if the server requests for atmospheric pressure measurements;
	otherwise it is not present.

#### OMA-LPPe-Sensor-RequestLocationInformation field descriptions

#### *motionStateReq*

This field is used to request the motion state of the target. The motion state may indicate e.g. that the target is stationary or that it is moving in a car.

# 6.5.10.8 Sensor Location Information Request Elements

# OMA-LPPe-Sensor-MotionStateRequest

The OMA-LPPe-Sensor-MotionStateRequest is used to request motion state information.

### OMA-LPPe-Sensor-MotionStateRequest field descriptions

#### secondaryMotionStateRequest

This field is used to request the secondary motion state of the target.

# OMA-LPPe-AtmosphericPressureRequest

The *OMA-LPPe-AtmosphericPressureRequest* is used to request atmospheric pressure (as measured by the target) information.

```
-- ASN1START

OMA-LPPe-AtmosphericPressureRequest ::= SEQUENCE {
...
}

-- ASN1STOP
```

# 6.5.10.9 Sensor Capability Information

### OMA-LPPe-Sensor-ProvideCapabilities

The OMA-LPPe-Sensor-ProvideCapabilities is used to provide capabilities for sensor-based methods.

```
-- ASN1START
OMA-LPPe-Sensor-ProvideCapabilities ::= SEQUENCE {
   motionStateSupport
                                        NULL
                                                    OPTIONAL, --Cond MotionStateSupport
                                                    OPTIONAL, --Cond SecondarySupport
   secondarySupport
                                        NULL
   atmosphericPressureADSupport
                                           NULL
                                                        OPTIONAL, -- Cond AtmosphericPressureADSupport
   atmosphericPressureSupport
                                        NULL
                                                    OPTIONAL --Cond AtmosphericPressureSupport
}
-- ASN1STOP
```

Conditional presence	Explanation
MotionStateSupport	The field is mandatory present if the target supports motion state measurements; otherwise it
	is not present.
SecondarySupport	The field is mandatory present if the target supports secondary motion state measurements;
	otherwise it is not present.
AtmosphericPressureAD	The field is mandatory present if the target supports atmosphericc pressure assistance data;
Support	otherwise it is not present.
AtmosphericPressureSup	The field is mandatory present if the target supports atmospheric pressure measurements;
port	otherwise it is not present.

# 6.5.10.10 Sensor Capability Information Elements

Void.

# 6.5.10.11 Sensor Capability Information Request

# OMA-LPPe-Sensor-RequestCapabilities

The OMA-LPPe-Sensor-RequestCapabilities is used to provide capabilities for sensor-based methods.

```
-- ASN1START

OMA-LPPe-Sensor-RequestCapabilities ::= SEQUENCE {
    ...
}

-- ASN1STOP
```

#### 6.5.10.12 Sensor Error Elements

## OMA-LPPe-Sensor-Error

The OMA-LPPe-Sensor-Error is used to provide Sensor Error Reasons to the server.

#### OMA-LPPe-Sensor-Error field descriptions

#### targetError

This field is used to provide target error information to the server.

# motion State Error

This field is used to provide error information on the motion state measurement to the server.

# 6.5.10.13 Common Sensor Information Elements

Void.

# 6.5.11 Short Range Node Positioning

This section defines support for positioning using measurements related to a Short Range Nodes (SRNs).

## 6.5.11.1 Short Range Node Assistance Data

#### OMA-LPPe-SRN-ProvideAssistanceData

The *OMA-LPPe-SRN-ProvideAssistanceData* is used to provide assistance data for SRN (Short Range Node) UE-based and UE-assisted positioning.

```
-- ASN1START

OMA-LPPe-SRN-ProvideAssistanceData ::= SEQUENCE {
```

```
srnGroup CHOICE {
    srnGroupList          OMA-LPPe-SRN-SRNgroupList,
    srnGroupUpdateResponse          OMA-LPPe-SRN-SRNgroupUpdateResponse,
    ...
    }
          OPTIONAL,
    antennaPattern     OMA-LPPe-SRN-AntennaPattern     OPTIONAL,
    srnError          OMA-LPPe-SRN-Error          OPTIONAL,
    ...
}
-- ASN1STOP
```

Conditional presence	Explanation				
AntennaPattReq	The field is mandatory present if the target device requests for antenna pattern information,				
	otherwise the field is not present.				

## OMA-LPPe-SRN-ProvideAssistanceData field descriptions

## srnGroupList

This field is used to provide information on the relative locations and optionally orientations of the SRNs. This choice shall be included, if the target device requests for SRN group information and this information is available at the server.

## srnGroupUpdateResponse

This field is used to provide response to the target's SRN group information update request. This choice shall be included if the target device requests for SRN group information update and this information is available at the server.

#### antennaResponse

This field is used to provide the spatial response for a certain SRN antenna type.

#### srnError

This field is used to provide SRN error causes related to the assistance data requests.

## 6.5.11.2 Short Range Node Assistance Data Elements

## OMA-LPPe-SRN-SRNgroupList

The IE *OMA-LPPe-SRN-SRNgroupList* is used to provide assistance data for one or more groups of positioning SRNs in the local area. For example, one SRN group might consist of all the SRNs located in one floor of a building. Up to 64 groups can be provided in the same IE.

```
-- ASN1START
OMA-LPPe-SRN-SRNgroupList ::= SEQUENCE {
   incompleteFlag BOOLEAN, defaultReferencePoint OMA-LPPe-ReferencePoint
                                                                       OPTIONAL, --Cond IfNoRefPoint
                            SEQUENCE (SIZE (1..64)) OF OMA-LPPe-SRN-SRNgroup,
    groupList
OMA-LPPe-SRN-SRNgroup ::= SEQUENCE {
    srnGroupID
                                     OMA-LPPe-SRN-SRNgroupUniqueID
                                                                                            OPTIONAL,
   defaultSRNtype
                                     OMA-LPPe-SRN-SRNtype
                                                                                            OPTIONAL,
    referencePoint
                                     OMA-LPPe-ReferencePoint
                                                                                            OPTIONAL.
   globalOrientation
                                                                                            OPTIONAL,
   srnsInGroupList
                                     SEQUENCE (SIZE (1..1024)) OF OMA-LPPe-SRN-SRNinfo,
OMA-LPPe-SRN-SRNinfo ::= SEQUENCE {
              OMA-LPPe-SRN-SRNid,
    srnType
                            OMA-LPPe-SRN-SRNtype
                                                                   OPTIONAL, -- Cond NotDefaultType
   relativePosition OMA-LPPe-RelativeLocation, orientation OMA-LPPe-Orientation
                                                                   OPTIONAL,
 - ASN1STOP
```

Conditional presence	Explanation				
NotDefaultType	The field is mandatory present, if the SRN is of different type than the <i>defaultSRNtype</i> IE,				
	otherwise the field is not present.				
IfNoRefPoint	The field is mandatory present, if any of the groups is missing a reference point. Otherwise it				
	is not present.				

#### OMA-LPPe-SRN-SRNgroupList field descriptions

## *incompleteFlag*

This field specifes, if the server was able to provide all the groups to the target the server would have wanted to (TRUE) or not (FALSE). For example, it might happen that when the target requests for groups near to a geographic position, there are more groups nearby than can be carried in a single message if AD segmentation is not supported.

#### defaultReferencePoint

This field specifies the default reference location for the location of all SRNs in the *groupList* IE, if the *groupList* IE does not contain any reference point. If this field is absent, the default reference location is provided by the default reference point in LPPe common IEs.

#### groupList

This field specifies the assistance data for one or more SRN goups.

#### srnGroupID

This field identifies the SRN group.

#### defaultSRNType

This field, if present, specifies the type of all SRNs in srnsInGroupList IE.

#### referencePoint

This field, if present, specifies the reference point for this SRN group. If this field is absent, the *defaultReferencePoint* IE in *OMA-LPPe-SRN-SRNgroupList* defines the reference point.

#### globalOrientation

This field, if present, indicates that the orientation given in the field orientation (in *OMA-LPPe-SRN-SRNInfo*) is with respect to the global coordinate system (see Appendix C.9.2). Otherwise, if this field is absent, the orientation information in *OMA-LPPe-SRN-SRNinfo* (if any) can only be used to deduce the relative orientation information of the SRNs.

#### srnsInGroupList

This field is used to provide the relative positions and optionally orientations of the SRNs in the group.

### srnID

This field identifies the SRN.

#### srnType

This field specifies the type of the SRNs.

#### relativePosition

This field specifies the relative position of the SRN relative to the reference point.

#### orientation

This field, if present, specifies the orientations of the SRN.

In case the *orientation* field is missing in all the records of the *srnsInGroupList* sequence, the orientation is assumed to be the same for all the SRNs, or no orientation information is provided.

In case *globalOrientation* is included and only the first item in the *srnsInGroupList* sequence includes the orientation, all the SRNs are assumed to have the same global orientation.

## OMA-LPPe-SRN-SRNgroupUpdateResponse

The IE OMA-LPPe-SRN-SRNgroup UpdateResponse is used only as a response to the SRN group data update request.

```
-- ASN1START

OMA-LPPe-SRN-SRNgroupUpdateResponse ::= SEQUENCE (SIZE (1..8)) OF

OMA-LPPe-SRN-SRNgroupUpdateResponseElement 
OMA-LPPe-SRN-SRNgroupUpdateResponseElement ::= SEQUENCE {

srnGroupID OMA-LPPe-SRN-SRNgroupUniqueID OPTIONAL,

targetDataValidity ENUMERATED{ targetDataValid,

targetDataInValidAndUpdatedDataWillBeProvided,

targetDataInValidButServerWillNotProvideNewData,
```

```
...},
updatedSRNgroup OMA-LPPe-SRN-SRNgroup OPTIONAL, --Cond InvalidAndNewDataAvailable
...
}
-- ASN1STOP
```

Conditional presence	Explanation			
InvalidAndNewDataAvailabl	The field is mandatory present if the target data is out-of-date and the server provides			
e	updated data, otherwise the field is not present.			

## OMA-LPPe-SRN-SRNgroupUpdateResponse field descriptions

## srnGroupID

This field specifies the group ID of which validity data is being provided. The group ID shall match with that in the request.

#### targetDataValidity

This field indicates if the target data is valid (value 0) or that the data is out-of-date and new data will be provided (value 1). Value 2 indicates that data is invalid but no new data will be provided – this may be due to the server not having the new data or because in the request the target indicated that the target only wishes to receive an inidication that the data is invalid (*provideIndicationOnly*-field in the *IE OMA-LPPe-SRN-SRNGroupUpdateRequest*).

#### updatedSRNgroup

This field provides the latest SRN group information in the case the target's current SRN group information is not valid and the server can provide up-to-date information. The updated group information overrides the previous group data. This may include replacing the previous *srnGroupID* parameter in the *OMA-LPPe-SRN-SRNgroup* with a new parameter (i.e. new group ID).

#### OMA-LPPe-SRN-AntennaPattern

The IE *OMA-LPPe-SRN-AntennaPattern* is used for providing the target with the complex-valued antenna response. The coordinate system definition is SRN-specific.

```
-- ASN1START
OMA-LPPe-SRN-AntennaPattern ::= SEQUENCE (SIZE (1..8)) OF OMA-LPPe-SRN-AntennaPatternElement
OMA-LPPe-SRN-AntennaPatternElement::= SEQUENCE {
   identification
                       SEQUENCE {
                                   antennaPatternID
                                                           OMA-LPPe-VendorOrOperatorID,
                                                          INTEGER(0..65535),
                       CHOICE {
    antennaData
                                   antennaPattern
                                                     OMA-LPPe-SRN-AntennaPatternForChannels,
                                   antennaContainer OCTET STRING,
                                    . . .
                               },
}
OMA-LPPe-SRN-AntennaPatternForChannels ::= SEQUENCE {
   evenGrid
                      SEQUENCE {
                                                 INTEGER(1..200),
                                   inAzimuth
                                   inElevation
                                                   INTEGER(1..150)
                               } OPTIONAL, --Cond EvenGrid
                       SEQUENCE (SIZE (1..maxChannels)) OF OMA-LPPe-SRN-ChannelResponse,
   patternList
OMA-LPPe-SRN-ChannelResponse ::= SEQUENCE {
   channelNumber
                           INTEGER(1..maxChannels),
                           SEQUENCE (SIZE (7..901)) OF OMA-LPPe-SRN-ResponseInElevation,
   responseInElevation
```

Conditional presence	Explanation				
EvenGrid	The field is mandatory present if the antenna response grid spacing is even, otherwise the field				
	is not present.				
NotEven	The field is mandatory present if the antenna response grid spacing is not even, otherwise the				
	field is not present.				

#### OMA-LPPe-SRN-AntennaResponse field descriptions

#### identification

This field specifies for which SRN or group of SRNs the antenna pattern is given. It specifies the vendor specific unique antenna response ID. If the *OMA-LPPe-SRN-AntennaResponse* is provided as a response to a request, the identification shall match with the identification in the request.

#### antennaData

This field specifies the antenna data for the given identification IE.

#### evenGrid

This field defines the antenna response grid in the case that an evenly-spaced grid is used for providind the spatial response.

#### inAzimuth

This field defines the grid resolution in azimuth in case the antenna response is given in an evenly-spaced grid. Scale factor 0.1 degrees.

#### inElevation

This field defines the grid resolution in elevation in case the antenna response is given in an evenly-spaced grid. Scale factor is 0.1 degrees.

#### patternList

This field specifies the spatial antenna response.

#### channelNumber

This field indicates the channel for which the response is given.

## responseInElevation

This field specifies the response at a given elevation angle.

#### elevation

In the case of a non-even grid, this field defines the elevation angle of the antenna response.

Scale factor 0.1 degrees.

In case the field is not present, the first item in the *responseInElevation* sequence corresponds to the elevation angle zero with respect to the SRN axis. The second item corresponds to zero plus the elevation resolution defined in *inElevation* in *evenGrid*.

#### responseInAzimuth

This field specifies the response at a given azimuth.

## OMA-LPPe-SRN-AntennaResponse field descriptions

#### azimuth

In the case of a non-even grid, this field defines the azimuth angle of the antenna response.

Scale factor 0.1 degrees.

In case the field is not present, the first item in the *responseInAzimuth* sequence corresponds to the azimuth angle zero with respect to the SRN axis. The second item corresponds to zero plus the azimuth resolution defined in *inAzimuth* in *evenGrid*.

#### response

This field defines the complex-valued antenna response at the defined azimuth and elevation angles.

#### amplitude

This field specifies the gain in the linear scale. Normalized so that the highest amplitude is 1000 over all the channels and spatial directions.

#### phase

This field specifies the phase. The phase is normalized so that phase zero occurs coincides with the amplitude response of 1000 - all the other phase response values over all the channels and spatial directions are relative to this reference value. Scale factor 0.1 degrees.

## 6.5.11.3 Short Range Node Assistance Data Request

## OMA-LPPe-SRN-RequestAssistanceData

The IE OMA-LPPe-SRN-RequestAssistanceData is used to request assistance for SRN-based positioning.

## 6.5.11.4 Short Range Node Assistance Data Request Elements

## OMA-LPPe-SRN-SRNgroupRequest

The *OMA-LPPe-SRN-SRNgroupRequest* is used to request the relative positions and optionally orientations of the SRNs in the local SRN group. For the assistance data request purposes the target may (a) provide its approximate location to the server in either the *OMA-LPPe-CommonlEsRequestAssistanceData* parameter or in a separatethe Provide Location Information –message or (b) provide a list of observed SRN IDs in a Provide Location Information message. In case both the location and the observed SRN IDs are provided, the server shall primarily consider the SRN IDs. Note that it is recommended to provide the server information on the target SRN capabilities prior to the SRN assistance data request especially, if SRN assistance data is requested based on target position information.

## OMA-LPPe-SRN-SRNgroupRequest field descriptions

#### doNotProvideList

This field specifies the list of SRN group IDs and/or SRN categories for which the target does not wish to receive assistance data. If this field and the *doProvideList* IE are both absent, the request is applicable to all groups available at the target location.

#### doProvideList

This field specifies the list of SRN group IDs and/or SRN categories for which the target requests assistance data. If this field and the *doNotProvideList* IE are both absent, the request is applicable to all groups available at the target location.

## OMA-LPPe-SRN-SRNgroupUpdateRequest

The IE *OMA-LPPe-SRN-SRNgroupUpdateRequest* is used for checking if the target's current SRN group information is valid.

#### OMA-LPPe-SRN-SRNgroupUpdateRequest field descriptions

#### srnGroupID

This field specifies the SRN group of interest.

## provideIndicationOnly

This field indicates, if included, that in case the target has out-of-date data, the target only wishes to receive an indication that the current target data is out-of-date, not updated data.

#### inTheGroup

This field specifies a subset of the SRN IDs within the group. The field can be used in the server end to check that the group ID definitions in the target and server match.

## OMA-LPPe-SRN-AntennaPatternRequest

The OMA-LPPe-SRN-AntennaPatternRequest is used to request the complex-valued antenna response information.

```
-- ASN1START

OMA-LPPe-SRN-AntennaPatternRequest ::= SEQUENCE (SIZE (1..8)) OF

OMA-LPPe-SRN-AntennaPatternRequestElement

OMA-LPPe-SRN-AntennaPatternRequestElement ::= SEQUENCE {

antennaPatternID SEQUENCE {

vendorOrOperator OMA-LPPe-VendorOrOperatorID,

antennaPatternID INTEGER(0..65535),

...

},

-- ASN1STOP
```

## OMA-LPPe-SRN-AntennaPatternRequest field descriptions

#### antennaPatternID

This field specifies the ID of the antenna pattern requested.

## 6.5.11.5 Short Range Node Location Information

## OMA-LPPe-SRN-ProvideLocationInformation

The *OMA-LPPe-SRN-ProvideLocationInformation* is used to provide positioning SRN measurements. Measurements can be provided for up to 64 SRNs.

#### OMA-LPPe-SRN-ProvideLocationInformation field descriptions

#### *srnMeasurementList*

This field provides the SRN measurements at the current time and/or for historic times.

#### srnErroi

This field provides the SRN measurement error information when not all requested SRN measurements can be reported. This field should be included when some but not all requested measurements are reported and shall be included when no requested measurements are reported.

## 6.5.11.6 Short Range Node Location Information Elements

#### OMA-LPPe-SRN-MeasurementElement

The *OMA-LPPe-SRN-MeasurementElement* is used to provide the server with the SRN measurements made by the target. Target may provide up to 64 sets of data per SRN. The target may decide the number of sets, for example, based on the movement information.

Conditional presence	Explanation				
IfKnown	The field is mandatory present if the target has the information; otherwise the field is not				
	present.				
<i>IfNotFirst</i>	The field is mandatory present if the measurement is not the first of the sequence; otherwise				
	the field is not present.				

#### OMA-LPPe-SRN-MeasurementElement field descriptions

#### srnID

This field identfies the SRN.

## srnCategory

This field specifies the category of the SRN being measured.

#### srnGroupID

This field specifies the group of the SRN being measured.

#### measurementList

This field includes up to 64 measurement sets.

#### relative Time Stamp

This parameter shall be included for historic SRN measurements and provides the time of the historic measurements relative to current time in units of 0.01 seconds. If absent, current time is implied which is equivalent to a relativeTimeStamp of zero.

#### rssi

This field provides the Received Signal Strength Indicator. The interpretation and the scale are SRN-type specific.

#### rtd

This field provides the measured round trip delay between the target and SRN, and optionally the accuracy expressed as the standard deviation of the delay.

## 6.5.11.7 Short Range Node Location Information Request

## OMA-LPPe-SRN-RequestLocationInformation

The OMA-LPPe-SRN-RequestLocationInformation is used to request SRN measurements.

## $OMA-LPPe-SRN-Request Location Information\ field\ descriptions$

## requestInfo

This field specifies the requested measurement information, e.g., allowed SRN categories.

#### category

This field specifies the SRN category.

## multiple Measure ments

This field specifies if the target is forbidded, allowed, or requested to provide multiple measurement sets per SRN.

#### allowedMeasurements

This field specifies the allowed SRN measurements.

## historicMeasurementsRequested

This field indicates, if the target should return historic SRN measurements.

## 6.5.11.8 Short Range Node Location Information Request Elements

Void.

## 6.5.11.9 Short Range Node Capability Information

## OMA-LPPe-SRN-ProvideCapabilities

The *OMA-LPPe-SRN-ProvideCapabilities* is used by the target to provide its LPPe SRN positioning capabilities to the server. Inclusion of an empty *OMA-LPPe-SRN-ProvideCapabilities* indicates the target does not support SRN positioning for either target assisted or target based mode.

```
-- ASN1START
OMA-LPPe-SRN-ProvideCapabilities ::= SEQUENCE {
   capabilitiesPerSRNCategory SEQUENCE (SIZE (1..16)) OF
                                             OMA-LPPe-SRN-ProvideCapabilitiesElement OPTIONAL,
OMA-LPPe-SRN-ProvideCapabilitiesElement::= SEQUENCE {
                         OMA-LPPe-SRN-Category,
   srnCategory
   supportedMeasurements
                                 OMA-LPPe-SRN-MeasurementMask
                                                                                   OPTIONAL.
   supportedAssistanceData
                                BIT STRING {
                                  srnGroup (0),
                                     antennaPattern (1) } (SIZE(1..16)),
   historicMeasurementsSupported NULL OPTIONAL,
-- ASN1STOP
```

## OMA-LPPe-SRN-ProvideCapabilitiesElement field descriptions

## capabilitiesPerSRNCategory

This field specifies the target capabilities for each supported SRN category.

#### srnCategory

This field specifies the supported SRN category. When capabilities are provided for two SRN categories A and B where B is a subset of A (e.g. A defines SRN technology only and B defines the same SRN technology and a vendor ID), the capabilities for B prevail over those for A in the case of B.

#### *supportedMeasurements*

This field specifies the SRN measurements the target can provide. The field shall be included in case target-assisted mode is supported for the SRN category.

#### supportedAssistanceData

This field specifies the SRN assistance data types supported by the target device for target based mode. This is represented by a bit string, with a one value at the bit position means the particular assistance data type is supported; a zero value means not supported.

#### historicMeasurementsSupported

This field, if included, indicates support for reporting historic measurements.

## 6.5.11.10 Short Range Node Capability Information Elements

Void.

## 6.5.11.11 Short Range Node Capability Information Request

## OMA-LPPe-SRN-RequestCapabilities

The IE OMA-LPPe-SRN-RequestCapabilities is used to request LPPe SRN capabilities information from the target.

## OMA-LPPe-SRN-RequestCapabilitiesElement field descriptions

#### capabilities Requested For

This field specifies the SRN categories for which the target capabilities are requested. If this field is absent, the capabilities for all SRN categories supported by the target are requested.

## 6.5.11.12 Short Range Node Error Elements

#### – OMA-LPPe-SRN-Error

The IE OMA-LPPe-SRN-Error is used by the target or server to provide SRN Error Reasons.

## OMA-LPPe-SRN-Error field descriptions

#### srnLocationServerErrorCause

This field specifies the server error cause.

## srnLocation Target Device Error Causes

This field specifies the target error cause.

### OMA-LPPe-SRN-LocationServerErrorCauses

The IE *OMA-LPPe-SRN-LocationServerErrorCauses* is used by the server to provide SRN Error Reasons to the target in the IE *OMA-LPPe-SRN-ProvideAssistanceData*.

```
-- ASN1START
OMA-LPPe-SRN-LocationServerErrorCauses ::= SEQUENCE {
    groupErrors
                       ENUMERATED{
                                          undefined,
                                          {\tt someGroupOrCategoryOrSRNidUnknownOrUnsupported},
                                          \verb|allGroupAndCategoryOrSRNidUnknownOrUnsupported|,
                                          noSRNgroupsNearby,
                                           . . . }
                                                                                                  OPTIONAL.
    groupUpdateErrors
                         ENUMERATED {
                                          undefined,
                                          allSRNgroupIDsUnknown,
                                          \verb|allSRNgroupIDsknownButSomeSRNgroupVersionsUnknown|,
                                          allSRNgroupIDsknownAndAllSRNgroupVersionsUnknown,
                                          someSRNgroupIDsUnknown,
                                          \verb|someSRNgroupVersionsUnknownAndAllSRNGroupVersionsUnknown|,\\
                                          someSRNgroupIDsAndSomeSRNgroupVersionsUnknown,
                                          inTheGroupInformationDoesNotMatchWithGroupID,
                                                                                                  OPTIONAL,
                                           . . . }
                         ENUMERATED {
                                          undefined.
    srnAntennaErrors
                                          someAntennaPatternIDsUnknown,
                                          allAntennaPatternIDsUnknown,
                                                                                                   OPTIONAL,
-- ASN1STOP
```

#### OMA-LPPe-SRN- LocationServerErrorCauses field descriptions

## groupErrors

This field specifies the server error causes related to the SRN group request.

## 2016 Open Mobile Alliance All Rights Reserved.

### OMA-LPPe-SRN- LocationServerErrorCauses field descriptions

## groupUpdateErrors

This field specifies the server error causes related to the SRN group update request.

#### srnAntennaErrors

This field specifies the server error causes related to the SRN antenna pattern assistance.

## OMA-LPPe-SRN-TargetDeviceErrorCauses

The IE *OMA-LPPe-SRN-TargetDeviceErrorCauses* is used by the target to provide SRN Error Reasons to the server in the IE *OMA-LPPe-SRN-ProvideLocationInformation*.

```
-- ASN1START
OMA-LPPe-SRN-TargetDeviceErrorCauses ::= SEQUENCE {
    srnErrorsPerCategory SEQUENCE (SIZE (1..16)) OF OMA-LPPe-SRN-TargetDeviceError,
OMA-LPPe-SRN-TargetDeviceError ::= SEQUENCE {
   category OMA-LPPe-SRN-Category, srnErrors ENUMERATED{ undefined,
                                requestedMeasurementsNotAvailable,
                                notAllrequestedMeasurementsPossible,
                                categoryNotSupported,
    rssiNotAvailable
                                        NULL
                                                OPTIONAL,
                                               OPTIONAL,
   rtdNotAvailable
                                        NULL
    multipleSetsNotAvailable
                                        NULL OPTIONAL,
   historicMeasurementsNotAvailable
                                      NULL
                                               OPTIONAL,
-- ASN1STOP
```

#### OMA-LPPe-SRN-LocationServerErrorCauses field descriptions

#### srnErrors

This field specifies the target error cause. If the *srnErrors* value is 'requestedMeasurementsNotAvailable', none of the requested measurements could be provided and no further information needs to be included. If the *srnErrors* value is 'notAllrequestedMeasurementsPossible', the target device was able to provide some but not all requested SRN measurements. In this case, the target device should indicate those measurements that could not be obtained.

## 6.5.11.13 Short Range Node Common Elements

Specifies SRN common elements.

## OMA-LPPe-SRN-SRNgroupUniqueID

The IE OMA-LPPe-SRN-SRNgroupUniqueID provides a unique ID for a SRN group.

## OMA-LPPe-SRN-SRNgroupUniqueID field descriptions

#### providerID

This field identifies the vendor or operator or other service provider for the SRN group.

#### *providerAssignedID*

This field provides a unique ID relative to the particular provider.

#### srnDataVersion

This field identifies the version of the SRN group data. The change in the version indicates the change in the group (removed SRNs, added SRNs, moved SRNs, modified SRNs).

## OMA-LPPe-SRN-SRNtype

The IE *OMA-LPPe-SRN-SRNtype* provides information about a particular SRN category and can be considered to be a specific instance of an SRN category.

#### OMA-LPPe-SRN-SRNtype field descriptions

### srnCategory

This field identifies the SRN category.

#### **srnERP**

This field specifies the effective radiated power.

Scale factor 0.1 dB ref 1 mW.

## srnAntennaInfo

This field provides information about the SRN antenna type.

#### antennaPatternID

This field provides a unique ID relative to the srnVendorInformation for the antenna pattern.

## switchingPatternID

This field provides a unique ID relative to the srnVendorInformation for the antenna switching pattern.

## OMA-LPPe-SRN-Category

The IE *OMA-LPPe-SRN-Category* identifies a particular SRN technology and where relevant an associated vendor. Vendors associated information can be used to further qualify the SRN technology type (e.g. in the case of "other") or indicate a specific SRN technology type supported in SRNs supplied by a particular vendor.

Conditional presence	Explanation				
other	The field is mandatory present if <i>srnTechnologyType</i> IE is set to value 'other'. Otherwise it				
	may optionally be present.				

OMA-LPPe-OMA-LPPe-SRN-SRNtype field descriptions		
srnTechnologyType		
This field identifies the SRN RF technology.		
srnVendorInformation		
This field provides information about an associated SRN vendor.		

## OMA-LPPe-SRN-SRNid

The IE OMA-LPPe-SRN-SRNid provides an identidity for a particular SRN.

```
-- ASN1START
OMA-LPPe-SRN-SRNid ::= SEQUENCE {
   srn-id
              CHOICE {
                                       BIT STRING(SIZE(48)),
                           mac
                           nfc
                                       SEQUENCE {
                                               manufacturer
                                                                      BIT STRING(SIZE(8)),
                                               uniqueNumber
                                                                      BIT STRING(SIZE(48)),
                           mobileCode SEQUENCE {
                                               registryID
                                                                     BIT STRING(SIZE(12)),
                                               remainingPart
                                                                      OCTET STRING(SIZE(1..16)),
                                               resolutionIdentifier
                                                                     OCTET STRING(SIZE(1..18)),
                                               },
                           other
                                       OCTET STRING,
-- ASN1STOP
```

### OMA-LPPe-SRN-SRNid field descriptions

#### srn-id

This field defines the SRN ID for a particular SRN.

#### ma

This field defines the MAC address of the SRN for BT and BT LE as per [IEEE 802.15.1]

#### nfc

This field defines the Manufacturer and Unique Number of the SRN for NFC as per [NFC1] and [NFC2].

#### mobileCode

This field defines the Mobile Code Identifier (ICI) of the SRN for OMA Mobile Codes as defined in [OMA-MC].

#### other

This field defines a vendor or operator specific SRN ID. The meaning of this field may be inferred from the SRN group ID (*OMA-LPPe-SRN-SRNgroupUniqueID*) and/or the SRN category (*OMA-LPPe-SRN-Category*).

## OMA-LPPe-SRN-Technologies

The IE OMA-LPPe-SRN-Technologies defines a particular SRN technology type.

### OMA-LPPe-SRN-Technologies field descriptions

#### srnTechnologies

This field spefies the particular SRN technology:

bt: specifies the SRN technology is Bluetooth [IEEE 802.15.1];

btle: specifies the SRN technology is Bluetooth Low Energy [IEEE 802.15.1];

nfc: specifies the SRN technology is Near Field Communications [NFC1], [NFC2];

mobileCode: specifies the SRN technology is OMA Mobile Codes [OMA-MC].

other: specifies an vendor or operator specific SRN type that can be further defined in OMA-LPPe-SRN-Category

## OMA-LPPe-SRN-MeasurementMask

The IE OMA-LPPe-SRN-MeasurementMask defines SRN measurement types.

## OMA-LPPe-SRN-MeasurementMask field descriptions

#### srnMeasurements

This field specifies a particular SRN measurement type. This is represented by a bit string, with a one value at the bit position means the particular measurement type is addressed (e.g., requested or supported); a zero value means not addressed (e.g., not requested or not supported).

# 6.6 (End of ASN.1 definition)

# 6.6.1 End of LPPE-PDU-Definitions

-- ASN1START

END

-- ASN1STOP

# Appendix A. Change History (Informative)

# A.1 Approved Version History

Reference	Date	Description
n/a	n/a	No prior version

# A.2 Draft/Candidate Version 1.0 History

Date	Sections	Description
11 May 2010	All	First empty baseline
08 Jun 2010	1, 3, 4, 5 and 6	OMA-LOC-2010-0098R01-CR_LPPe1_0_TS_Baseline
06 Jul 2010	2.1	OMA-LOC-2010-0154-CR_CR_LPPe1_0_TS_add_references
13 Sep 2010	6.5, App C	OMA-LOC-2010-0108R02-CR_LPPe1_0_TS_IonosphereModels
	3.3, 6.5, App.C	OMA-LOC-2010-0109R03-CR_LPPe1_0_TS_IonosphereModels
	6.5, App C	OMA-LOC-2010-0110R02- CR_LPPe1_0_TS_AssistanceDataImprovements
	6.3 6.5	OMA-LOC-2010-0111R01-CR_LPPe1_0_TS_MotionState
	2, 6	OMA-LOC-2010-0112R02-CR_LPPe1_0_TS_CCP
	3, 6.5	OMA-LOC-2010-0113R02- CR_LPPe1_0_TS_IonosphereDelayMeasurements
	6.5	OMA-LOC-2010-0114R02-CR_LPPe1_0_TS_SurfaceMeasurements
	6 App C	OMA-LOC-2010-0115R04-CR_LPPe1_0_TS_AssistanceContainer.
	5 App C,D	OMA-LOC-2010-0116R02-CR_LPPe1_0_TS_HAgnss
	6.5	OMA-LOC-2010-0150R02- CR_LPPe1_0_TS_HighAccuracyNavModel
	6.2	OMA-LOC-2010-0192-CR_LPPe1_0_TS_AlignWith36355
	6	OMA-LOC-2010-0211R01-CR_LPPe_1.0_TS_WLAN_Measurements
	6	OMA-LOC-2010-0212R01-CR_LPPe_1.0_TS_GSM_E_CID
	6.4	OMA-LOC-2010-0213R01- CR_LPPe_1.0_TS_Provision_of_IP_Address
	6.4	OMA-LOC-2010-0214- CR_LPPe_1.0_TS_Location_Information_Container
	6	OMA-LOC-2010-0215R01-CR_LPPe_1.0_TS_E_CID_for_LTE
	5.2, 6.4	OMA-LOC-2010-0216R01- CR_LPPe_1.0_TS_Periodic_Assistance_Data_with_Update
	5.2, 6.4	OMA-LOC-2010-0217R01- CR_LPPe_1.0_TS_Periodic_Location_Information_with_Update
	5.3, 6.2	OMA-LOC-2010-0219R01-CR_LPPe_1.0_TS_Role_Swapping.
	2, 3, 6	OMA-LOC-2010-0220R01-CR_LPPe_1.0_TS_UTRA_E_CID
	4.2, 6.2	OMA-LOC-2010-0221R01-CR_LPPe_1.0_TS_Version_Negotiation
	6.3, 6.5	OMA-LOC-2010-0222R01-CR_LPPe_1.0_TS_E_CID_for_WiMax.doc
06 Oct 2010	All	Editorial and Style clean-up
24 Oct 2010	3, 6	OMA-LOC-2010-0254R02- CR_LPPe_TS_UTRA_Base_Station_Assistance_Data
	6	OMA-LOC-2010-0255R02-CR_LPPe_TS_WLAN_AP_Data
	3, 6	OMA-LOC-2010-0256R01- CR_LPPe_TS_UE_based_OTDOA_for_E_UTRAN
	3, 6	OMA-LOC-2010-0257R02- CR_LPPe_TS_LTE_Base_Station_Assistance_Data
	3, 6	OMA-LOC-2010-0258- CR_LPPe_TS_GSM_Base_Station_Assistance_Data
	5	OMA-LOC-2010-0260-CR_LPPe_UE_Requested_Location
	6	OMA-LOC-2010-0218R01- CR_LPPe_1.0_TS_Relative_Location_Change
	3, 6	OMA-LOC-2010-0246R02-CR_LPPe1_0_TS_EOTD
		OMA-LOC-2010-0247R01-CR_LPPe1_0_TS_OTDOAIPDL.
	11 May 2010 08 Jun 2010 06 Jul 2010 13 Sep 2010	11 May 2010 All 08 Jun 2010 1, 3, 4, 5 and 6 06 Jul 2010 2.1 13 Sep 2010 6.5, App C 3.3, 6.5, App.C 6.5, App C 6.3 6.5 2, 6 3, 6.5 6.2 6 6 6 6 6.4 6.4 6.4 6.4 6.4 6.4 6.5.2, 6.4 5.2, 6.4 5.2, 6.4 5.2, 6.4 5.2, 6.4 5.2, 6.5 6.5 6.6 6 6 6 6 7 6 7 6 7 7 8 8 8 8 8 9 9 9 9 9 9 9 9 9 9 9 9 9

Document Identifier	Date	Sections	Description
	24 Nov 2010	all	OMA-LOC-2010-0267R02-CR_LPPe1_0_TS_BugFixes_Editorials
		6	OMA-LOC-2010-0249R06-CR_LPPe1_0_TS_TagBasedPositioning
		Арр В	OMA-LOC-2010-0284R02- CR_LPPe1_0_TS_Conformance_Requirements
		6	OMA-LOC-2010-0269R02-CR_LPPe1_0_TS_Functional_Updates
		6	OMA-LOC-2010-0276R02- CR_LPPe_1.0_TS_Assistance_Data_Segmentation
		6	OMA-LOC-2010-0280- CR_Proposal_for_removal_of_size_limit_in_ProprietaryRequestParam eters
		6	OMA-LOC-2010-0259R04- CR_LPPe_TS_Support_of_Context_Information_and_Relative_Location
	17 Dec 2010	6.4	OMA-LOC-2010-0296-CR_Proprietary_Data_Vendor_ID
		6.4	OMA-LOC-2010-0297R01- CR_LLPe_10_TS_Data_Vendor_ID_Ericsson
		6.4	OMA-LOC-2010-0301- CR_LPPe_1_0_TS_Data_Vendor_ID_Telcordia
		6	OMA-LOC-2010-0302R01- CR_LPPe_1.0_TS_Measurement_Scheduling
		6.4	OMA-LOC-2010-0304-CR_CR_LPPe_10_TS_Data_Vendor_ID_HTC
		6.4	OMA-LOC-2010-0311R01- CR_Lppe_1_0_TS_Data_Vendor_ID_Andrew.
		6.4	OMA-LOC-2010-0314-CR_LLPe_1_0_TS_Data_Vendor_ID_LGE
	04 Jan 2011	6.4	OMA-LOC-2010-0303R01-CR_LPPe_1.0_TS_Fixed_Access
		all	OMA-LOC-2010-0308R02-CR_LPPe1_0_TS_Updates
	11 Feb 2011	6.5	OMA-LOC-2011-0004-CR_LPPe1_0_TS_Fixes
		64	OMA-LOC-2011-0011-CR_LPPe_1_0_TS_Data_Vendor_ID_ZTE
		6.4	OMA-LOC-2011-0012- CR_Lppe_1.0_TS_Data_Vendor_ID_NEC_Corporation
		6.4	OMA-LOC-2011-0034-CR_LPPe_1.0_TS_Vendor_ID_ALU
	28 Apr 2011	64	OMA-LOC-2011-0059R01- CR_LPPe_1.0_Relative_Location_ASN1_Changes
		5.1	OMA-LOC-2011-0061R01-CR_LPPe_CONRR_B13_DuplicateInfo
		6.4.1	OMA-LOC-2011-0062R01-CR_LPPe_CONRR_B83_BeginTime
		6.4.2	OMA-LOC-2011-0063R01- CR_LPPe_CONRR_B99_PeriodicWithUpdate.
		5.2, 6.2	OMA-LOC-2011-0077R01-CR_LPPe_CONRR_B024_B026_B094
		6.	OMA-LOC-2011-0078- CR_LPPe_1.0_TS_DATA_VendorOrOperatorID_SK_telecom
		all	OMA-LOC-2011-0089-INP_LPPe_CONRR_updated.
		6.4	OMA-LOC-2011-0082R01- CR_LPPe_CONRR_B85_CheckOrUpdateReq.
		6	OMA-LOC-2011-0086R01-CR_LPPe_CONRR_TS_resolutions
		6.4	OMA-LOC-2011-0087- CR_TS_LPPe_1.0_CONRR_locationAndArea_wording
		6.5	OMA-LOC-2011-0088-CR_TS_LPPe_1.0_CONRR_Storm_list
	20 May 2011	6.4.1	OMA-LOC-2011-0111R01- CR_LPPe_CONRR_Corrections_for_TS_Section_6.4.1
		6.4.1	OMA-LOC-2011-0114-CR_LPPe1.0_TS_Corrections
		6.4.1	OMA-LOC-2011-0097- CR_LPPe1_0_CONRR_TS_resolutions_1_common
		6.5.1	OMA-LOC-2011-0098R03- CR_LPPe1_0_CONRR_TS_resolutions_2_agnss
		6	OMA-LOC-2011-0099R02- CR_LPPe_CONRR_TS_resolutions_3_conditions
		6	OMA-LOC-2011-0100R02- CR_LPPe1_0_CONRR_TS_resolutions_4_otherPosMethods
		Appendix	OMA-LOC-2011-0101R01- CR_LPPe1_0_CONRR_TS_resolutions_5_appendices

<b>Document Identifier</b>	Date	Sections	Description
			OMA-LOC-2011-0064-CR_LPPe_CONRR_B100_RelLocationChange
		6.4.1	OMA-LOC-2011-0110R01- CR_LPPe_1.0_TS_CONRR_Clarification_of_Confidence
	15 Jun 2011	6.4.2	OMA-LOC-2011-0112R01- CR_LPPe_CONRR_Corrections_for_TS_Section_6.4.2
		6.5	OMA-LOC-2011-0113R02- CR_LPPe_CONRR_Corrections_to_TS_Section_6.5
	16 Jun 2011	ASN.1	OMA-LOC-2011-0122-CR_LPPe_CONRR_ASN1_Error_Corrections
		6, 6.4.1, 6.5.3.10	OMA-LOC-2011-0136- CR_LPPe_CONRR_Corrections_B052_B093_B156
		6.5.8.5	OMA-LOC-2011-0138R02-CR LPPe CONRR Corrections B189
	20 Jun 2011	ASN.1	OMA-LOC-2011-0143R01-CR_LPPe_TS_ASN1_fixes
Candidate Version	28 Jun 2011	All	TP Candidate approved via R&A:
OMA-TS-LPPe-V1_0			OMA-TP-2011-0217-INP_LPPe_1.0_ERP_for_Candidate_approval
Draft Versions	08 Aug 2011	6.4.1	OMA-LOC-2011-0172-CR_LPPe_1.0_TS_Data_Vendor_ID_CSR
OMA-TS-LPPe-V1_0			Restoration of footers
	28 Sep 2011	6.4.1	OMA-LOC-2011-0275-CR_LPPe1.0_TS_OMNA_registry
Candidate Version	29 Sep 2011	n/a	TP notification:
OMA-TS-LPPe-V1_0			OMA-TP-2011-0345-INP_LPPe_1.0_ERP_for_notification
Draft Versions	19 Jul 2012	6.4.1, 6.4.2,	Incorporated CR:
OMA-TS-LPPe-V1_0		6.5.1.6, 6.5.7.2	OMA-LOC-2012-0157-CR_LPPe_1.0_TS_ASN.1_errors
			Editorial changes
	24 Sep 2012	6.4.2	OMA-LOC-2012-0221R01-
			CR_LPPe_1.0_Session_ID_for_Periodic_Triggered_Assistance_Data_ Transfer_with_Update
	16 Nov 2012	2.1, 6.4.1,	OMA-LOC-2012-0244R02-
	10 NOV 2012	6.5.10	CR_LPPe_1.0_VendorOrOperatorID_correction
			OMA-LOC-2012-0275R01-CR_LPPe_1
			0_Local_Surface_Parameter_correction
Candidate Version	19 Mar 2013	n/a	Status changed to Candidate by TP
OMA-TS-LPPe-V1_0			TP Ref # OMA-TP-2013-0095-INP_LPPe_V1.0_ERP_for_Notification
Draft Versions	24 Sep 2013	2.1, 6.4.1,	Incorporated CRs
OMA-TS-LPPe-V1_0		6.4.2,	OMA-LOC-2013-0111R02-
		6.5.9.5, 6.5.9.6,	CR_LPPe_1.0_WLAN_AP_Location_Information_Corrections
		6.5.9.7,	OMA-LOC-2013-0112-
		6.5.9.9	CR_LPPe_1.0_Provide_Location_Information_Correction
	00.0-+ 2012	/-	Editorial changes
Condition Vanis	08 Oct 2013	n/a	Editorial changes
Candidate Version	08 Jan 2014	n/a	Status changed to Candidate by TP TP Ref # OMA-TP-2014-0005-
OMA-TS-LPPe-V1_0			INP_LPPe_V1_0_ERP_for_Notification
Draft Versions	23 Apr 2014	6.2.1,	Incorporated CRs
OMA-TS-LPPe-V1_0	23 ripi 2011	6.5.3.3,	OMA-LOC-2014-0064-CR_LPPe_1.0_EARFCN_Corrections
5 15 2216 VI_0		6.5.6.2	OMIT 200 201 FOOD FOR EATT CLING EATTH OF CONTROLLORS
	02 Jul 2014	6.5.2.3,	Incorporated CRs
		6.5.5.2,	OMA-LOC-2014-0129-CR_LPPe_1.0_ASN.1_corrections
	28 Aug 2014	6.5.10.9 6.2.1, 6.5.10	Incorporated CRs
	20 Aug 2014	0.2.1, 0.3.10	OMA-LOC-2014-0147R01-CR_LPPe_1.0_Pressure_Measurements
	18 Dec 2014	6.5.10.2,	Incorporated CRs
	10 Dec 2014	6.5.10.2,	OMA-LOC-2014-0188-
		C.4.1	CR_LPPe_1.0_Barometric_andAtmospheric_Pressure
Candidate Version	14 Apr 2015	n/a	Status changed to Candidate by TP
OMA-TS-LPPe-V1_0			TP Ref # OMA-TP-2015-0076-
			INP_LPPe_V1_0_ERP_for_Notification
Draft Versions	01 Sep 2015	6.5.8.5	Incorporated CRs
OMA-TS-LPPe-V1_0			OMA-LOC-2015-0040-CR_LPPe_1.0_Clarification

Document Identifier	Date	Sections	Description
	13 Jul 2016	6.4.1, 6.5.1.8, 6.5.8.5, 6.5.8.6, 6.5.8.7, 6.5.9.8	Incorporated CRs OMA-LOC-2016-0027- CR_LPPe_1.0_Indoor_Positioning_Correction_Part_I OMA-LOC-2016-0028- CR_LPPe_1.0_Indoor_Positioning_Correction_Part_II_Option_1
Candidate Version OMA-TS-LPPe-V1_0	14 Jul 2016	n/a	Status changed to Candidate by TP TP Ref # OMA-TP-2016-0090- INP_LPPe_V1_0_ERP_for_Notification

# Appendix B. Static Conformance Requirements (Normative)

The notation used in this appendix is specified in [SCRRULES].

## **B.1** SCR for LPPe Client

## **B.1.1** LPPe messages

Item	Function	Reference	Requirement
LPPe-MSG-C-001-M	Support message extension header	TS 6.2.2	
LPPe-MSG-C-002-M	Support version adaptation based on version and compatibility level	TS 4.2	
LPPe-MSG-C-003-M	Support of the extension to LPP Request Capabilities message	TS 6.2.2	
LPPe-MSG-C-004-M	Support of the extension to LPP Provide Capabilities message	TS 6.2.2	
LPPe-MSG-C-005-M	Support of the extension to LPP Request Assistance Data message	TS 6.2.2	
LPPe-MSG-C-006-M	Support of the extension to LPP Provide Assistance Data message	TS 6.2.2	
LPPe-MSG-C-007-M	Support of the extension to LPP Request Location Information message	TS 6.2.2	
LPPe-MSG-C-008-M	Support of the extension to LPP Provide Location Information message	TS 6.2.2	
LPPe-MSG-C-009-M	Support of the extension to LPP Error message	TS 6.2.2	
LPPe-MSG-C-010-M	Support of the extension to LPP Abort message	TS 6.2.2	
LPPe-MSG-C-011-M	Support reversed mode for Capability Exchange	TS 5.3	
LPPe-MSG-C-012-M	Support reversed mode for Location Information Exchange	TS 5.3	

# B.1.2 LPPe procedures

Item	Function	Reference	Requirement
LPPe-PRO-C-001-O	Support of periodic	TS 5.2.1	
	assistance data	TS 5.2.1.1	
LPPe-PRO-C-002-O	Support target update of periodic assistance data delivery parameters	TS 5.2.1.2	LPPe-PRO-C-001-O
LPPe-PRO-C-003-O	Support server update of periodic assistance data delivery parameters	TS 5.2.1.3	LPPe-PRO-C-001-O

Item	Function	Reference	Requirement
LPPe-PRO-C-004-O	Support of periodic	TS 5.2.2	
	location information	TS 5.2.2.1	
LPPe-PRO-C-005-O	Support target update of periodic location information reporting parameters	TS 5.2.2.3	LPPe-PRO-C-004-O
LPPe-PRO-C-006-O	Support server update of periodic location information reporting parameters	TS 5.2.2.2	LPPe-PRO-C-004-O
LPP-PRO-C-007-O	Support assistance data segmentation procedures	TS 5.2.3	

## **B.1.3** LPPe Assistance Data

Item	Function	Reference	Requirement
LPPe-AD-C-001-O	Support of validity area	TS 6.4.1	
LPPe-AD-C-002-O	Support of validity period	TS 6.4.1	
LPPe-AD-C-003-O	Support of generic assistance container	TS 6.4.1	
LPPe-AD-C-004-O	Support of geographical coverage areas	TS 6.4.1	
LPPe-AD-C-005-O	Support of common AGNSS assistance data	TS 6.5.1.1 TS 6.5.1.3	
LPPe-AD-C-006-O	Support of generic AGNSS assistance data	TS 6.5.1.1 TS 6.5.1.3	
LPPe-AD-C-007-O	Support of local Klobuchar ionosphere model	TS 6.5.1.2 TS 6.5.1.4	LPPe-AD-C-001-O LPPe-AD-C-002-O
LPPe-AD-C-008-O	Support of ionosphere storm indication	TS 6.5.1.2 TS 6.5.1.4	LPPe-AD-C-001-O LPPe-AD-C-002-O
LPPe-AD-C-009-O	Support of wide area ionosphere surface	TS 6.5.1.2 TS 6.5.1.4	LPPe-AD-C-001-O LPPe-AD-C-002-O LPPe-PRO-C-001-O
LPPe-AD-C-010-O	Support troposphere delay	TS 6.5.1.2 TS 6.5.1.4	LPPe-AD-C-001-O LPPe-AD-C-002-O LPPe-AD-C-012-O
LPPe-AD-C-011-O	Support of troposphere surface parameters	TS 6.5.1.2 TS 6.5.1.4	LPPe-AD-C-001-O LPPe-AD-C-002-O LPPe-AD-C-012-O
LPPe-AD-C-012-O	Support of mapping function	TS 6.5.1.2 TS 6.5.1.4	
LPPe-AD-C-013-O	Support of altitude assistance	TS 6.5.1.2 TS 6.5.1.4	LPPe-AD-C-001-O LPPe-AD-C-002-O
LPPe-AD-C-014-O	Support of SV mechanics assistance	TS 6.5.1.2 TS 6.5.1.4	

Item	Function	Reference	Requirement
LPPe-AD-C-015-O	Support of SV	TS 6.5.1.2	
	differential code biases	TS 6.5.1.4	
LPPe-AD-C-016-O	Support of navigation	TS 6.5.1.2	
	model degradation models	TS 6.5.1.4	
LPPe-AD-C-017-O	Support CCP assistance	TS 6.5.1.2	LPPe-AD-C-001-O
		TS 6.5.1.4	LPPe-PRO-C-001-O
			LPPe-PRO-C-002-O
			LPPe-PRO-C-003-O
			LPPe-AD-C-019-O
LPPe-AD-C-018-O	Support change of CCP	TS 6.5.1.2	LPPe-AD-C-017-O
	reference station	TS 6.5.1.4	
LPPe-AD-C-019-O	Support of antenna information	6.5.1.13	
LPPe-AD-C-020-O	Support of coordinate-	TS 6.5.1.2	
	based navigation model	TS 6.5.1.4	
LPPe-AD-C-021-O	Support assistance for	TS 6.5.2.1	
	UE-based LTE OTDOA	TS 6.5.2.2	
		TS 6.5.2.3	
LPPe-AD-C-022-O	Support assistance for	TS 6.5.3.1	
	UE-based EOTD	TS 6.5.3.2	
		TS 6.5.3.3	
LPPe-AD-C-023-O	Support assistance for	TS 6.5.2.1	
	UE-assisted EOTD	TS 6.5.2.2	
		TS 6.5.2.3	
LPPe-AD-C-024-O	Support assistance for	TS 6.5.4.1	
	UE-based OTDOA-	TS 6.5.4.2	
	UTRA	TS 6.5.4.3	
LPPe-AD-C-025-O	Support assistance for	TS 6.5.4.1	
	UE-assisted OTDOA-	TS 6.5.4.2	
	UTRA	TS 6.5.4.3	
LPPe-AD-C-026-O	Support assistance for	TS 6.5.5.1	
	UE-based LTE ECID for	TS 6.5.5.2	
	eNodeBs	TS 6.5.5.3	
LPPe-AD-C-027-O	Support assistance for	TS 6.5.5.1	LPPe-AD-C-004-O
	UE-based LTE ECID for Home eNodeBs	TS 6.5.5.2	
		TS 6.5.5.3	
LPPe-AD-C-028-O	Support assistance for	TS 6.5.6.1	
	UE-based GSM ECID	TS 6.5.6.2	
		TS 6.5.6.3	
LPPe-AD-C-029-O	Support assistance for	TS 6.5.7.1	LPPe-AD-C-004-O
	UE-based UTRA ECID	TS 6.5.7.2	
	for Node Bs	TS 6.5.7.3	
LPPe-AD-C-030-O	Support assistance for	TS 6.5.7.1	LPPe-AD-C-004-O
	UE-based UTRA ECID	TS 6.5.7.2	
	for Home Node Bs	TS 6.5.7.3	

Item	Function	Reference	Requirement
LPPe-AD-C-031-O	Support assistance for	TS 6.5.8.1	LPPe-AD-C-004-O
	UE-based WLAN ECID	TS 6.5.8.2	
		TS 6.5.8.3	
LPPe-AD-C-032-O	Support assistance for	TS 6.5.11.1	
	UE-based BT (E)CID	TS 6.5.11.2	
		TS 6.5.11.3	
		TS 6.5.11.4	
LPPe-AD-C-033-O	Support assistance data	TS 6.5.11.1	
	validity checking of	TS 6.5.11.2	
	assistance data for UE-	TS 6.5.11.3	
	based BT (E)CID	TS 6.5.11.4	
LPPe-AD-C-034-O	Support assistance for UE-based BTLE (E)CID	TS 6.5.11.1	
		TS 6.5.11.2	
		TS 6.5.11.3	
		TS 6.5.11.4	
LPPe-AD-C-035-O	Support assistance data	TS 6.5.11.1	
	validity checking of	TS 6.5.11.2	
	assistance data for UE- based BTLE (E)CID	TS 6.5.11.3	
		TS 6.5.11.4	
LPPe-AD-C-036-O	Support assistance for	TS 6.5.11.1	
	UE-based NFC (E)CID	TS 6.5.11.2	
		TS 6.5.11.3	
		TS 6.5.11.4	
LPPe-AD-C-037-O	Support assistance data	TS 6.5.11.1	
	validity checking of	TS 6.5.11.2	
	assistance data for UE- based NFC (E)CID	TS 6.5.11.3	
		TS 6.5.11.4	

## **B.1.4** LPPe Location Information

Item	Function	Reference	Requirement
LPPe-LOC-C-001-O	Support high accuracy position representation	TS 6.4.1	
LPPe-LOC-C-002-O	Support high accuracy velocity representation	TS 6.4.1	
LPPe-LOC-C-003-O	Support IP address reporting	TS 6.4.2	
LPPe-LOC-C-004-O	Support location information container	TS 6.4.2	
LPPe-LOC-C-005-O	Support relative location change	TS 6.4.2	
LPPe-LOC-C-006-O	Support ionosphere	TS 6.5.1.6	
	observations	TS 6.5.1.8	
LPPe-LOC-C-007-O	Support surface	TS 6.5.1.6	
	observations	TS 6.5.1.8	
LPPe-LOC-C-008-O	Support HA GNSS	TS 6.5.1.5	LPPe-PRO-C-004-O
	measurements	TS 6.5.1.8	LPPe-PRO-C-005-O
			LPPe-PRO-C-006-O
			LPPe-AD-C-018-O

Item	Function	Reference	Requirement
LPPe-LOC-C-009-O	Support UE-based high	6.5.1.8	LPPe-LOC-C-001-O
	accuracy GNSS		LPPe-LOC-C-002-O
	positioning		LPPe-AD-C-017-O
LPPe-LOC-C-010-O	Support UE-based LTE	TS 6.5.2.4	LPPe-AD-C-021-O
	OTDOA	TS 6.5.2.5	
		TS 6.5.2.6	
LPPe-LOC-C-011-O	Support UE-based	TS 6.5.3.4	LPPe-AD-C-022-O
	EOTD	TS 6.5.3.5	
		TS 6.5.3.6	
LPPe-LOC-C-012-O	Support UE-assisted	TS 6.5.3.4	LPPe-AD-C-023-O
	EOTD	TS 6.5.3.5	
		TS 6.5.3.6	
LPPe-LOC-C-013-O	Support UE-based	TS 6.5.4.4	LPPe-AD-C-024-O
	OTDOA-UTRA	TS 6.5.4.5	
		TS 6.5.4.6	
LPPe-LOC-C-014-O	Support UE-assisted	TS 6.5.4.4	LPPe-AD-C-025-O
	OTDOA-UTRA	TS 6.5.4.5	
		TS 6.5.4.6	
LPPe-LOC-C-015-O	Support UE-based LTE	TS 6.5.5.4	LPPe-AD-C-026-O
	ECID	TS 6.5.5.5	LPPe-AD-C-027-O
		TS 6.5.5.6	
LPPe-LOC-C-016-O	Support historic	TS 6.5.5.4	
	reporting of LTE ECID	TS 6.5.5.5	
	measurements	TS 6.5.5.6	
LPPe-LOC-C-017-O	Support UE-based GSM	TS 6.5.6.4	LPPe-AD-C-028-O
	ECID	TS 6.5.6.5	
LPPe-LOC-C-018-O	Support UE-assisted	TS 6.5.6.4	
	GSM ECID	TS 6.5.6.5	
LPPe-LOC-C-019-O	Support historic	TS 6.5.6.4	
	reporting of GSM ECID	TS 6.5.6.5	
	measurements		
LPPe-LOC-C-020-O	Support UE-based	TS 6.5.7.4	LPPe-AD-C-029-O
	UTRA ECID	TS 6.5.7.5	LPPe-AD-C-030-O
		TS 6.5.7.6	
LPPe-LOC-C-021-O	Support UE-assisted	TS 6.5.7.4	
	UTRA ECID	TS 6.5.7.5	
		TS 6.5.7.6	
LPPe-LOC-C-022-O	Support historic	TS 6.5.7.4	
	reporting of UTRA ECID measurements	TS 6.5.7.5	
		TS 6.5.7.6	
LPPe-LOC-C-023-O	Support UE-based	TS 6.5.8.4	LPPe-AD-C-031-O
	WLAN ECID	TS 6.5.8.5	
		TS 6.5.8.6	
LPPe-LOC-C-024-O	Support UE-assisted	TS 6.5.8.4	
	WLAN ECID	TS 6.5.8.5	
		TS 6.5.8.6	

Item	Function	Reference	Requirement
LPPe-LOC-C-025-O	Support historic	TS 6.5.8.4	
	reporting of WLAN	TS 6.5.8.5	
	ECID measurements	TS 6.5.8.6	
LPPe-LOC-C-026-O	Support UE-assisted	TS 6.5.7.1	
	WiMax ECID	TS 6.5.7.2	
		TS 6.5.7.3	
LPPe-LOC-C-027-O	Support historic	TS 6.5.7.4	
	reporting of WiMax	TS 6.5.7.5	
	ECID measurements	TS 6.5.7.6	
LPPe-LOC-C-028-O	Support motion state	TS 6.5.10.5	
		TS 6.5.10.6	
		TS 6.5.10.7	
LPPe-LOC-C-029-O	Support UE-based BT	TS 6.5.11.5	LPPe-AD-C-032-O
	(E)CID	TS 6.5.11.6	LPPe-AD-C-033-O
		TS 6.5.11.7	
		TS 6.5.11.8	
LPPe-LOC-C-030-O	Support UE-assisted BT	TS 6.5.11.5	
	(E)CID	TS 6.5.11.6	
		TS 6.5.11.7	
		TS 6.5.11.8	
LPPe-LOC-C-031-O	Support UE-based BTLE	TS 6.5.11.5	LPPe-AD-C-034-O
	(E)CID	TS 6.5.11.6	LPPe-AD-C-035-O
		TS 6.5.11.7	
		TS 6.5.11.8	
LPPe-LOC-C-032-O	Support UE-assisted	TS 6.5.11.5	
	BTLE (E)CID	TS 6.5.11.6	
		TS 6.5.11.7	
		TS 6.5.11.8	
LPPe-LOC-C-033-O	Support UE-based NFC	TS 6.5.11.5	LPPe-AD-C-036-O
	(E)CID	TS 6.5.11.6	LPPe-AD-C-037-O
		TS 6.5.11.7	
		TS 6.5.11.8	
LPPe-LOC-C-034-O	Support UE-assisted	TS 6.5.11.5	
	NFC (E)CID	TS 6.5.11.6	
		TS 6.5.11.7	
		TS 6.5.11.8	
LPPe-LOC-C-035-O	Support UE-assisted	TS 6.5.11.5	
	Mobile Code –based	TS 6.5.11.6	
	positioning	TS 6.5.11.7	
		TS 6.5.11.8	
LPPe-LOC-C-036-O	Support historic	TS 6.5.11.5	
	measurement reporting	TS 6.5.11.6	
	for BT (E)CID	TS 6.5.11.7	
		TS 6.5.11.8	

Item	Function	Reference	Requirement
LPPe-LOC-C-037-O	Support historic	TS 6.5.11.5	
	measurement reporting	TS 6.5.11.6	
	for BTLE (E)CID	TS 6.5.11.7	
		TS 6.5.11.8	
LPPe-LOC-C-038-O	Support historic	TS 6.5.11.5	
	measurement reporting	TS 6.5.11.6	
	for NFC (E)CID	TS 6.5.11.7	
		TS 6.5.11.8	
LPPe-LOC-C-039-O	Support historic	TS 6.5.11.5	
	measurement reporting	TS 6.5.11.6	
	for Mobile Codes	TS 6.5.11.7	
		TS 6.5.11.8	

# **B.2** SCR for LPPe Server

# **B.2.1** LPPe messages

Item	Function	Reference	Requirement
LPPe-MSG-S-001-M	Support message extension header	TS 6.2.2	
LPPe-MSG-S-002-M	Support version adaptation based on version and compatibility level	TS 4.2	
LPPe-MSG-S-003-M	Support of the extension to LPP Request Capabilities message	TS 6.2.2	
LPPe-MSG-S-004-M	Support of the extension to LPP Provide Capabilities message	TS 6.2.2	
LPPe-MSG-S-005-M	Support of the extension to LPP Request Assistance Data message	TS 6.2.2	
LPPe-MSG-S-006-M	Support of the extension to LPP Provide Assistance Data message	TS 6.2.2	
LPPe-MSG-S-007-M	Support of the extension to Request Location Information message	TS 6.2.2	
LPPe-MSG-S-008-M	Support of the extension to Provide Location Information message	TS 6.2.2	
LPPe-MSG-S-009-M	Support of the extension to LPP Error message	TS 6.2.2	
LPPe-MSG-S-010-M	Support of the extension to LPP Abort message	TS 6.2.2	
LPPe-MSG-S-011-M	Support reversed mode for Capability Exchange	TS 5.3	
LPPe-MSG-S-012-M	Support reversed mode for Location Information Exchange	TS 5.3	

# **B.2.2** LPPe procedures

Item	Function	Reference	Requirement
LPPe-PRO-S-001-O	Support of periodic assistance	TS 5.2.1 TS 5.2.1.1	
LPPe-PRO-S-002-O	Support target update of periodic assistance parameters	TS 5.2.1.2	LPPe-PRO-S-001-O
LPPe-PRO-S-003-O	Support server update of periodic assistance parameters	TS 5.2.1.3	LPPe-PRO-S-001-O
LPPe-PRO-S-004-O	Support of periodic measurements	TS 5.2.2 TS 5.2.2.1	
LPPe-PRO-S-005-O	Support target update of periodic measurement parameters	TS 5.2.2.3	LPPe-PRO-S-004-O
LPPe-PRO-S-006-O	Support server update of periodic measurement parameters	TS 5.2.2.2	LPPe-PRO-S-004-O
LPP-PRO-S-007-O	Support assistance data segmentation procedures	TS 5.2.3	

## **B.2.3** LPPe assistance data

Item	Function	Reference	Requirement
LPPe-AD-S-001-O	Support of validity area	TS 6.4.1	
LPPe-AD-S-002-O	Support of validity period	TS 6.4.1	
LPPe-AD-S-003-O	Support of generic assistance container	TS 6.4.1	
LPPe-AD-S-004-O	Support of geographical coverage areas	TS 6.4.1	
LPPe-AD-S-005-O	Support of common	TS 6.5.1.1	
	AGNSS assistance data	TS 6.5.1.3	
LPPe-AD-S-006-O	Support of generic	TS 6.5.1.1	
	AGNSS assistance data	TS 6.5.1.3	
LPPe-AD-S-007-O	Support of local	TS 6.5.1.2	LPPe-AD-S-001-O
	Klobuchar ionosphere model	TS 6.5.1.4	LPPe-AD-S-002-O
LPPe-AD-S-008-O	Support of ionosphere	TS 6.5.1.2	LPPe-AD-S-001-O
	storm indication	TS 6.5.1.4	LPPe-AD-S-002-O
LPPe-AD-S-009-O	Support of wide area	TS 6.5.1.2	LPPe-AD-S-001-O
	ionosphere surface	TS 6.5.1.4	LPPe-AD-S-002-O
			LPPe-PRO-S-001-O
			LPPe-PRO-S-002-O
			LPPe-PRO-S-003-O
LPPe-AD-S-010-O	Support troposphere	TS 6.5.1.2	LPPe-AD-S-001-O
	delay	TS 6.5.1.4	LPPe-AD-S-002-O
			LPPe-AD-S-012-O
LPPe-AD-S-011-O	Support of troposphere	TS 6.5.1.2	LPPe-AD-S-001-O
	surface parameters	TS 6.5.1.4	LPPe-AD-S-002-O
			LPPe-AD-S-012-O

Item	Function	Reference	Requirement
LPPe-AD-S-012-O	Support of mapping	TS 6.5.1.2	_
	function	TS 6.5.1.4	
LPPe-AD-S-013-O	Support of altitude	TS 6.5.1.2	LPPe-AD-S-001-O
	assistance	TS 6.5.1.4	LPPe-AD-S-002-O
LPPe-AD-S-014-O	Support of SV	TS 6.5.1.2	
	mechanics assistance	TS 6.5.1.4	
LPPe-AD-S-015-O	Support of SV	TS 6.5.1.2	
	differential code biases	TS 6.5.1.4	
LPPe-AD-S-016-O	Support of navigation	TS 6.5.1.2	
	model degradation models	TS 6.5.1.4	
LPPe-AD-S-017-O	Support CCP assistance	TS 6.5.1.2	LPPe-AD-S-001-O
		TS 6.5.1.4	LPPe-PRO-S-001-O
			LPPe-PRO-S-002-O
			LPPe-PRO-S-003-O
			LPPe-AD-S-019-O
LPPe-AD-S-018-O	Support change of CCP	TS 6.5.1.2	LPPe-AD-S-017-O
	reference station	TS 6.5.1.4	
LPPe-AD-S-019-O	Support of antenna information	6.5.1.13	
LPPe-AD-S-020-O	Support of coordinate-	TS 6.5.1.2	
	based navigation model	TS 6.5.1.4	
LPPe-AD-S-021-O	Support assistance for	TS 6.5.2.1	
	UE-based LTE OTDOA	TS 6.5.2.2	
		TS 6.5.2.3	
LPPe-AD-S-022-O	Support assistance for	TS 6.5.3.1	
	UE-based EOTD	TS 6.5.3.2	
1 DD 4 D 0 000 O		TS 6.5.3.3	
LPPe-AD-S-023-O	Support assistance for UE-assisted EOTD	TS 6.5.2.1	
	OE-assisted EOTD	TS 6.5.2.2 TS 6.5.2.3	
I DDo AD C 024 O	Cumment assistance for	TS 6.5.4.1	
LPPe-AD-S-024-O	Support assistance for UE-based OTDOA- UTRA	TS 6.5.4.1	
		TS 6.5.4.3	
LPPe-AD-S-025-O	Support assistance for	TS 6.5.4.1	
LI I C-MD-5-023-U	UE-assisted OTDOA-	TS 6.5.4.2	
	UTRA	TS 6.5.4.3	
LPPe-AD-S-026-O	Support assistance for UE-based LTE ECID for eNodeBs	TS 6.5.5.1	
		TS 6.5.5.2	
		TS 6.5.5.3	
LPPe-AD-S-027-O	Support assistance for UE-based LTE ECID for Home eNodeBs	TS 6.5.5.1	LPPe-AD-S-004-O
		TS 6.5.5.2	
		TS 6.5.5.3	
LPPe-AD-S-028-O	Support assistance for UE-based GSM ECID	TS 6.5.6.1	
		TS 6.5.6.2	
		TS 6.5.6.3	

Item	Function	Reference	Requirement
LPPe-AD-S-029-O	Support assistance for	TS 6.5.7.1	LPPe-AD-S-004-O
	UE-based UTRA ECID	TS 6.5.7.2	
	for Node Bs	TS 6.5.7.3	
LPPe-AD-S-030-O	Support assistance for	TS 6.5.7.1	LPPe-AD-S-004-O
	UE-based UTRA ECID	TS 6.5.7.2	
	for Home Node Bs	TS 6.5.7.3	
LPPe-AD-S-031-O	Support assistance for UE-based WLAN ECID	TS 6.5.8.1	LPPe-AD-S-004-O
		TS 6.5.8.2	
		TS 6.5.8.3	
LPPe-AD-S-032-O	Support assistance for	TS 6.5.11.1	
	UE-based BT (E)CID	TS 6.5.11.2	
		TS 6.5.11.3	
		TS 6.5.11.4	
LPPe-AD-S-033-O	Support assistance data	TS 6.5.11.1	
	validity checking of	TS 6.5.11.2	
	assistance data for UE- based BT (E)CID	TS 6.5.11.3	
		TS 6.5.11.4	
LPPe-AD-S-034-O	Support assistance for UE-based BTLE (E)CID	TS 6.5.11.1	
		TS 6.5.11.2	
		TS 6.5.11.3	
		TS 6.5.11.4	
LPPe-AD-S-035-O	Support assistance data validity checking of assistance data for UE- based BTLE (E)CID	TS 6.5.11.1	
		TS 6.5.11.2	
		TS 6.5.11.3	
		TS 6.5.11.4	
LPPe-AD-S-036-O	Support assistance for UE-based NFC (E)CID	TS 6.5.11.1	
		TS 6.5.11.2	
		TS 6.5.11.3	
		TS 6.5.11.4	
LPPe-AD-S-037-O	Support assistance data	TS 6.5.11.1	
	validity checking of assistance data for UE- based NFC (E)CID	TS 6.5.11.2	
		TS 6.5.11.3	
		TS 6.5.11.4	

## **B.2.4** LPPe location information

Item	Function	Reference	Requirement
LPPe-LOC-S-001-O	Support high accuracy position representation	TS 6.4.1	
LPPe-LOC-S-002-O	Support high accuracy velocity representation	TS 6.4.1	
LPPe-LOC-S-003-O	Support IP address reporting	TS 6.4.2	
LPPe-LOC-S-004-O	Support location information container	TS 6.4.2	
LPPe-LOC-S-005-O	Support relative location change	TS 6.4.2	
LPPe-LOC-S-006-O	Support ionosphere observations	TS 6.5.1.6 TS 6.5.1.8	

Item	Function	Reference	Requirement
LPPe-LOC-S-007-O	Support surface	TS 6.5.1.6	
	observations	TS 6.5.1.8	
LPPe-LOC-S-008-O	Support HA GNSS	TS 6.5.1.5	LPPe-PRO-S-004-O
	measurements	TS 6.5.1.8	LPPe-PRO-S-005-O
			LPPe-PRO-S-006-O
			LPPe-AD-S-018-O
LPPe-LOC-S-009-O	Support UE-based high	6.5.1.8	LPPe-LOC-S-001-O
	accuracy GNSS		LPPe-LOC-S-002-O
	positioning		LPPe-AD-S-017-O
LPPe-LOC-S-010-O	Support UE-based LTE	TS 6.5.2.4	LPPe-AD-S-021-O
	OTDOA	TS 6.5.2.5	
		TS 6.5.2.6	
LPPe-LOC-S-011-O	Support UE-based	TS 6.5.3.4	LPPe-AD-S-022-O
	EOTD	TS 6.5.3.5	
		TS 6.5.3.6	
LPPe-LOC-S-012-O	Support UE-assisted	TS 6.5.3.4	LPPe-AD-S-023-O
	EOTD	TS 6.5.3.5	
		TS 6.5.3.6	
LPPe-LOC-S-013-O	Support UE-based	TS 6.5.4.4	LPPe-AD-S-024-O
	OTDOA-UTRA	TS 6.5.4.5	210122021
		TS 6.5.4.6	
LPPe-LOC-S-014-O	Support UE-assisted	TS 6.5.4.4	LPPe-AD-S-025-O
Life Ede S of C	OTDOA-UTRA	TS 6.5.4.5	B110 11D 5 025 0
		TS 6.5.4.6	
LPPe-LOC-S-015-O	Support UE-based LTE	TS 6.5.5.4	LPPe-AD-S-026-O
	ECID	TS 6.5.5.5	LPPe-AD-S-027-O
		TS 6.5.5.6	210122027
LPPe-LOC-S-016-O	Support historic	TS 6.5.5.4	
Life Loc 5 010 0	reporting of LTE ECID	TS 6.5.5.5	
	measurements	TS 6.5.5.6	
LPPe-LOC-S-017-O	Support UE-based GSM	TS 6.5.6.4	LPPe-AD-S-028-O
Life Loc 5 017 0	ECID	TS 6.5.6.5	ETTO TID S 020 O
LPPe-LOC-S-018-O	Support UE-assisted	TS 6.5.6.4	
Life Loc 5 010 O	GSM ECID	TS 6.5.6.5	
LPPe-LOC-S-019-O	Support historic	TS 6.5.6.4	
Li i c-Loc-5-017-0	reporting of GSM ECID	TS 6.5.6.5	
	measurements	15 0.5.0.5	
LPPe-LOC-S-020-O	Support UE-based	TS 6.5.7.4	LPPe-AD-S-029-O
	UTRA ECID	TS 6.5.7.5	LPPe-AD-S-030-O
		TS 6.5.7.6	
LPPe-LOC-S-021-O	Support UE-assisted	TS 6.5.7.4	
	UTRA ECID	TS 6.5.7.5	
		TS 6.5.7.6	
LPPe-LOC-S-022-O	Support historic	TS 6.5.7.4	
	reporting of UTRA	TS 6.5.7.5	
	ECID measurements	TS 6.5.7.6	

Item	Function	Reference	Requirement
LPPe-LOC-S-023-O	Support UE-based	TS 6.5.8.4	LPPe-AD-S-031-O
	WLAN ECID	TS 6.5.8.5	
		TS 6.5.8.6	
LPPe-LOC-S-024-O	Support UE-assisted	TS 6.5.8.4	
	WLAN ECID	TS 6.5.8.5	
		TS 6.5.8.6	
LPPe-LOC-S-025-O	Support historic	TS 6.5.8.4	
	reporting of WLAN	TS 6.5.8.5	
	ECID measurements	TS 6.5.8.6	
LPPe-LOC-S-026-O	Support UE-assisted	TS 6.5.7.1	
	WiMax ECID	TS 6.5.7.2	
		TS 6.5.7.3	
LPPe-LOC-S-027-O	Support historic	TS 6.5.7.4	
	reporting of WiMax	TS 6.5.7.5	
	ECID measurements	TS 6.5.7.6	
LPPe-LOC-S-028-O	Support motion state	TS 6.5.10.5	
		TS 6.5.10.6	
		TS 6.5.10.7	
LPPe-LOC-S-029-O	Support UE-based BT	TS 6.5.11.5	LPPe-AD-S-032-O
	(E)CID	TS 6.5.11.6	LPPe-AD-S-033-O
		TS 6.5.11.7	
		TS 6.5.11.8	
LPPe-LOC-S-030-O	Support UE-assisted BT	TS 6.5.11.5	
	(E)CID	TS 6.5.11.6	
		TS 6.5.11.7	
		TS 6.5	
LPPe-LOC-S-031-O	Support UE-based BTLE	TS 6.5.11.5	LPPe-AD-S-034-O
	(E)CID	TS 6.5.11.6	LPPe-AD-S-035-O
		TS 6.5.11.7	
		TS 6.5	
LPPe-LOC-S-032-O	Support UE-assisted	TS 6.5.11.5	
	BTLE (E)CID	TS 6.5.11.6	
		TS 6.5.11.7	
		TS 6.5	
LPPe-LOC-S-033-O	Support UE-based NFC	TS 6.5.11.5	LPPe-AD-S-036-O
	(E)CID	TS 6.5.11.6	LPPe-AD-S-037-O
		TS 6.5.11.7	
		TS 6.5	
LPPe-LOC-S-034-O	Support UE-assisted	TS 6.5.11.5	
	NFC (E)CID	TS 6.5.11.6	
		TS 6.5.11.7	
		TS 6.5	
LPPe-LOC-S-035-O	Support UE-assisted	TS 6.5.11.5	
	Mobile Code –based	TS 6.5.11.6	
	positioning	TS 6.5.11.7	
		TS 6.5	

# Appendix C. Use of Information Elements

# **C.1** Use of Validity Area Parameters

RLE (Run-Length Encoding) is an efficient method to encode areas. The building element of the area definition is a region of the grid. The size of the region, i.e. the number of degrees on each side of the region, is defined by 10/RegionSizeInv, where RegionSizeInv is given in the ValidityArea IE. Regions are rectangular in spherical coordinates, i.e. as many degrees in the north-south direction as in the east-west direction. A single region is described as a red box Figure 11.

The area to be described is fixed in the global coordinate system by expressing the coordinates of the north-west corner of the area. Let RS be the size of the grid region in degrees. Then

regionSizeInv = 10 / RS

And

North-West corner latitude in degrees = RS \* codedLatOfNWCorner - 90 degrees

North-West corner longitude in degrees = RS \* codedLonOfNWCorner - 180 degrees

And vice versa

codedLatOfNWCorner = floor ( (North-West corner latitude in degrees + 90 degrees ) / RS )
codedLonOfNWCorner = floor ( (North-West corner longitude in degrees + 180 degrees ) / RS )

The latitude in degrees is expressed in range [-90, 90] degrees and longitude in range [-180, 180) degrees.

Further, the width of the area is expressed in terms of how many regions fit into the area, i.e.

*areaWidth* = Area Width in degrees / RS.

NOTE: This assumes that the area width has been chosen appropriately so that it is divisible by RS.

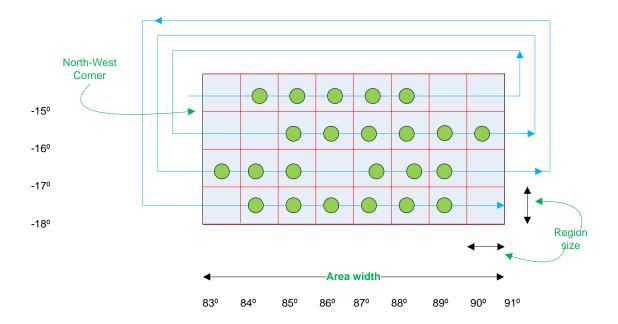


Figure 11: Run length encoding

In the example of Figure 11 RS = 1 degree, i.e. regionSizeInv = 10 / 1 = 10.

And the areaWidth = 8 degrees / RS = 8.

 $codedLatOfNWCorner = floor((-15^{\circ}+90^{\circ})/1^{\circ}) = 75. codedLonOfNWCorner = floor((83^{\circ}+180^{\circ})/1^{\circ}) = 263.$ 

The final aspect of the RLE encoding is to describe, in which regions the provided data is valid. In the case illustrated in Figure 11 the provided data is valid in regions marked with green dots. The blue line shows the order, in which the area is run through, i.e. always from left to right and starting from the upper left corner.

The *rleList* SHALL begin with the number of regions for which the data is not valid. Therefore, the first element in the *rleList* is "1". Note that if the data was valid in the first region (the region in the left upper corner), the first element would be "0".

Next, there are five regions for which the data is valid. Hence, the second element is "5". Next, there are four regions for which the data is not valid. Thus the next element is "4". Note that the knowing the width of the area in regions allows changing the line at the correct place. After this there are nine regions for which data is valid and the next element is "9".

The full *rleList*, therefore, is: 1;5; 4;9;1;3;2;6;1.

In case there are more than 255 regions for which data is valid/non-valid, one can present this by "255; 0; x" denoting that there are 255+x regions for which data is valid/non-valid.

Finally, Figure 12 shows another example for which the *rleList* reads 0; 6; 4; 6; 1; 2; 1; 3; 2; 6; 1.

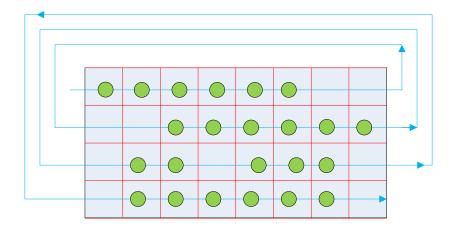


Figure 12: Run length encoding -example 2

# C.2 Use of lonospheric storm indications

The ionospheric storm indications are used for alerting the user on possible performance degradation due to high ionospheric activity. The storms tend to have high dynamics, and thus, the prediction may need to be divided in short validity periods, e.g. one hour periods. The prediction periods for the same area are listed in the IE StormList. The elements of StormList, OMA-LPPe-AGNSS-StormElement, comprise of the validity period and the rleListIono that indicates the ionospheric activity during the validity period, in each region in the area.

The area coding is carried out using a RLE list as above with the validity area. In this case, however, each region is assigned with an ionospheric index instead of Boolean valid/non-valid values. For example, if the first *rleIonoElement* in the *rleListIono* has the *ionoIndex* value G2 and *regionCount* value 11, it means that in the 11 first regions in the area, starting from the North-West corner as explained above, the ionospheric activity level is G2, which means negligible effect on satellite navigation.

The NOAA ionospheric storm grading is as follows: G5 is an "extreme" storm, G4 "severe" and G3 "strong". There are also G1 (minor) and G2 (moderate). Storms G3-G5 affect satellite navigation. G1 and G2 have negligible effect on satellite navigation. The values "unknown" and "none" describe the cases when there is no ionospheric data available or there is no activity, respectively. The NOAA storm definitions are available at <a href="http://www.swpc.noaa.gov/NOAAscales/">http://www.swpc.noaa.gov/NOAAscales/</a> and from American Geophysical Union's Eos (weekly newspaper of geophysics) Vol. 81, No. 29, July 18, 2000, Pages 322-328.

As an example, consider the case in Figure 13. In this scenario, the field rleListIono in the IE OMA-LPPe-AGNSS-StormElement would read  $\{1,G3\}$ ;  $\{4,G4\}$ ;  $\{2,unknown\}$ ;  $\{1,G4\}$ ;  $\{2,G5\}$ ;  $\{1,G4\}$ ;  $\{2,G3\}$ ;  $\{1,G4\}$ ;  $\{1,G5\}$ ;  $\{6,G4\}$ ;  $\{2,G3\}$ ;  $\{1,none\}$ .

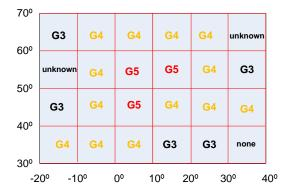


Figure 13: Ionosphere storm region

# C.3 Use of periodic wide area ionosphere corrections

The ionosphere slant delay  $D^i$  in the units of TECU ( $10^{16} \, \text{e}^{-1} \text{m}^2$ ) for the SV i at the target location can be given by

$$D^{i} = a_{0} + e_{1} \cdot \Delta e + n_{1} \cdot \Delta n + e_{2} \cdot (\Delta e)^{2} + n_{2} \cdot (\Delta n)^{2} + e n \cdot \Delta e \cdot \Delta n,$$

where  $a_0$ ,  $e_1$ ,  $n_1$ ,  $e_2$ ,  $n_2$  and en are the model coefficients. Further,  $\Delta e$  and  $\Delta n$  are the distances from the model reference position to the target position in the east and north directions expressed in kilometres, respectively. The distances are calculated along the surface of the geoid.

# C.4 Troposphere Delay Model

The tropospheric delay is divided into two components, hydrostatic (dry) and non-hydrostatic (wet). Atmospheric gases that are in hydrostatic equilibrium cause the hydrostatic delay. This is usually the case for the dry gases and part of the water vapour. The wet delay, caused by water vapour that is not in hydrostatic equilibrium, varies widely, both spatially and temporally. Although the wet component is much smaller than the hydrostatic component, the uncertainties in the wet tropospheric delay modelling limit the achievable performance of the high precision GNSS applications given that carrier phase measurements themselves have an accuracy of a few millimeters.

Each of these components can be expressed as the product of the delay experienced by the radio signals in the zenith direction, the zenith delay, and a mapping function, which models the elevation angle dependence of the tropospheric delay:

$$\Delta(\varepsilon, h_{user}) = \Delta_{z.h}(h_{user}) \cdot m_h(\varepsilon) + \Delta_{z.w}(h_{user}) \cdot m_w(\varepsilon)$$

where  $\Delta(\mathcal{E}, h_{user})$  is the tropospheric delay at a given SV elevation angle  $\mathcal{E}$  and user altitude  $h_{user}$ ,  $\Delta_{z,h}(h_{user})$  and  $\Delta_{z,w}(h_{user})$  are, respectively, the hydrostatic and wet zenith delays at the user altitude, and  $m_h(\mathcal{E})$  and  $m_w(\mathcal{E})$  are the hydrostatic and wet mapping functions, respectively.

# C.4.1 Mapping Zenith Delays to Target Altitude

The hydrostatic and wet zenith delays can be determined based on numerical weather predictions or some other meteorological data. Parameters for the troposphere zenith delay model are then determined by e.g. least-squares-fit of the computed zenith delay profiles. The model parameters are referred to the reference altitude  $h_{ref}$ . The zenith delays can be scaled to the user altitude as follows:

$$\Delta_{\text{h.z}}(\mathbf{h}_{\text{user}}) = z\mathbf{h}_0(\mathbf{h}_{\text{ref}}) \cdot \exp(-\mathbf{e}_{\text{h}} \cdot (\mathbf{h}_{\text{user}} - \mathbf{h}_{\text{ref}}))$$

$$\Delta_{w,z} (h_{user}) = zw_0(h_{ref}) \cdot \exp(-e_w \cdot (h_{user} - h_{ref}))$$

where  $\Delta_{\rm h,z}({\rm h_{user}})$  is hydrostatic and  $\Delta_{\rm w,z}({\rm h_{user}})$  wet zenith delays in meters at the user altitude  $h_{user}$ . The user altitude  $h_{user}$  is calculated with respect to the nominal sea level EGM96. The terms  $z{\rm h_0}({\rm h_{ref}})$  and  $z{\rm w_0}({\rm h_{ref}})$  are the hydrostatic and wet zenith delays at the reference altitude given in the IE *OMA-LPPe-AGNSS-LocalTroposphereDelayTimeElement*. Finally, the terms  $e_h$  and  $e_w$  are the exponential fit parameters for the hydrostatic and wet zenith delays.

## C.4.1.1 Gradient Parameters

The total tropospheric slant delay can be considered as a combination of the azimuthally symmetric and asymmetric parts.

Consequently, the notation for the neutral delay becomes

$$\Delta(\varepsilon, \phi, h_{user}) = \Delta_{z,h} (h_{user}) m_h(\varepsilon) + \Delta_{z,w} (h_{user}) m_w(\varepsilon) + m_a(\varepsilon) \cot \varepsilon [G_N \cos \phi + G_E \sin \phi]$$

where the tropospheric delay is first modelled into zenith direction and then projected into the direction of the satellite using a mapping function that is not only a function of the elevation angle, but also of azimuth angle  $\phi$ , the angle counted clockwise from the true north. The  $m_a$ , which is a specific mapping function for the gradient terms can be chosen equal to  $m_h$ . The asymmetric components are determined by a horizontal gradient model, where  $G_N$  and  $G_E$  are the path delay gradient parameters in the North and East direction, respectively, from the IE OMA-LPPe-AGNSS-LocalTroposphereDelayTimeElement. These terms describe the total horizontal gradients, including both hydrostatic and wet components.

Horizontal gradients in the refractivity field result from pressure, temperature, and humidity gradients. Path delay exhibits thus both hydrostatic and wet gradients, though of different spatial scales and temporal correlation. Gradient parameters can be modelled either deterministically or stochastically as random walks in the estimation algorithm. Typically gradients are smaller than 1mm in zenith direction, which translates to a delay of a few centimeters at 10 degrees elevation. The importance of accounting for the azimuthal asymmetry increases, when the satellite elevation angle mask, i.e. the minimum elevation angle from which the measurements are accepted, decreases. This is because then the distance travelled in the troposphere increases.

## C.4.2 Mapping Function

The tropospheric delay in the direction of zenith is scaled to lower elevation angles by using a mapping function defined by:

$$m(\varepsilon) = \frac{\Delta(\varepsilon)}{\Delta_z},$$

where  $\varepsilon$  is the elevation angle of the observed satellite from the horizon,  $m(\varepsilon)$  is the mapping function,  $\Delta_z$  is the zenith delay and  $\Delta(\varepsilon)$  the slant delay.  $\Delta_z$  is either computed from the surface parameters in the IE *OMA-LPPe-AGNSS-LocalSurfaceParameterList* or given as a parameter in the IE *OMA-LPPe-AGNSS-LocalTroposphereDelay*.

The approach taken here assumes a horizontally stratified atmosphere with separated mapping functions for the hydrostatic and the wet part. The total slant delay thus becomes:

$$\Delta(\varepsilon, h_{user}) = \Delta_{z,h}(h_{user}) \cdot m_h(\varepsilon) + \Delta_{z,w}(h_{user}) \cdot m_w(\varepsilon)$$

where the mapping functions are presented in the continued fraction expansion form proposed by Herring (Herring, T.A. 1992. Modeling Atmospheric Delays in the Analysis of Space Geodetic Data. In proceedings of the Symposium: Refraction of the Transatmospheric Signals in Geodesy, Hague, The Netherlands):

$$m(\varepsilon) = \frac{1 + \frac{a}{1 + \frac{b}{1 + c}}}{\sin(\varepsilon) + \frac{a}{\sin(\varepsilon) + \frac{b}{\sin(\varepsilon) + c}}}$$

Three coefficients a, b, and c are enough to map zenith delays down to elevations of 3 degrees. The values for the hydrostatic and wet mapping functions can be derived from numerical weather prediction (NWP) models. The mapping function is independent of the target altitude.

The mapping function  $m_h$  is obtained using the mapping function parameters ah, bh and ch from the IE OMA-LPPe-AGNSS-MappingFunctionParameters. Likewise,  $m_w$  is obtained using the mapping function parameters aw, bw and cw from the IE OMA-LPPe-AGNSS-MappingFunctionParameters.

### C.5 Satellite body-fixed coordinate frame

The satellite body fixed coordinate frame is defined as follows:

$$e_z = -\frac{\underline{r_{sat}}}{\left\|\underline{r_{sat}}\right\|}, \ \underline{e_y} = \frac{\underline{e_z} \times \underline{e_{sun}}}{\left\|\underline{e_z} \times \underline{e_{sun}}\right\|}, \ \underline{e_x} = \frac{\underline{e_y} \times \underline{e_z}}{\left\|\underline{e_y} \times \underline{e_z}\right\|},$$

where  $\underline{e_{sun}} = \frac{\underline{r_{sun}} - \underline{r_{sat}}}{\|\underline{r_{sun}} - \underline{r_{sat}}\|}$  is the unit vector from the satellite to the sun. The vectors  $\underline{r_{sun}}$  and  $\underline{r_{sat}}$  are the sun and satellite positions in Earth-centered reference frame.

Figure 14 shows the resulting Satellite-fixed coordinate system. The unit vector  $e_z$  points from the satellite center of mass to the center of the Earth. The unit vector  $\underline{e_y}$  is perpendicular to both  $e_z$  and  $\underline{e_{sun}}$ . The  $\underline{e_y}$  thus (righ-hand convention) points away from the plane. Finally,  $\underline{e_x}$  is perpendicular to both  $e_y$  and  $e_z$  and thus lies in the plane.

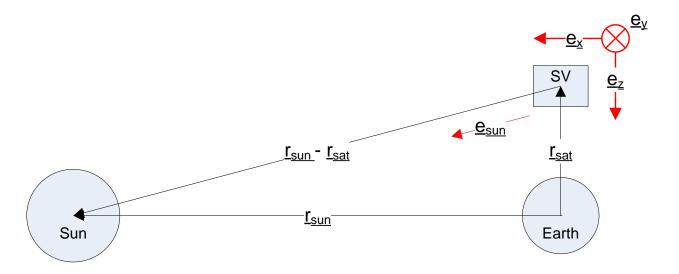


Figure 14: Satellite-fixed coordinate system

### C.6 Navigation Degradation Models

### C.6.1 Clock model Degradation Model

The clock model degradation at time t is modelled with the first-order polynomial

$$RMS_{cLOCK}(t) = cRMS_0 + cRMS_1(t - t_{oe}),$$

where  $t_{oe}$  is the time of ephemeris given in the Navigation Model parameters.

### C.6.2 Orbit Model Degradation Model

The orbit model degradation at time t is modelled with the first-order polynomial

$$RMS_{ORBIT}(t) = oRMS_0 + oRMS_1(t - t_{oe}),$$

where  $t_{oe}$  is the time of ephemeris given in the Navigation Model parameters.

### C.7 Solar radiation pressure

The acceleration  $a_{solar}$  due to the solar radiation experienced by the SV can be computed from

$$a_{solar} \sim P_{solar} \cdot (eA)_{eff} \cdot \frac{1}{m}$$
,

where  $P_{solar}$  is the solar radiation intensity at the Earth orbit, and  $(eA)_{eff}$  the effective combined reflectivity and area. Lastly, m is the SV mass.

### C.8 CRC16-IBM

The CRC16-IBM is calculated from an array of bytes using the polynomial  $x^{16}+x^{15}+x^2+1$ . The following code (in C) shows the reference implementation for calculating the CRC16-IBM.

### C.9 Antenna information

LPPe allows for defining the antenna orientation with respect to the Earth-Fixed system with Euler Angles ( $\alpha$ ,  $\beta$  and  $\gamma$ ).

#### C.9.1 Antenna reference frame

Figure 15 shows the reference coordinate system associated with the antenna. The coordinate system is defined so that the Z-axis co-incidences with the Antenna Plane normal vector and the Y-axis co-incidences with the Antenna Reference Direction. The X-axis is chosen so that the resulting X-Y-Z system is right-handed.

The plane and reference direction definitions are antenna vendor-specific.

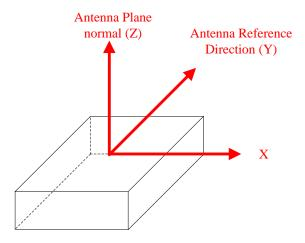


Figure 15: Antenna reference frame

### C.9.2 Euler angles

Figure 16 shows the Euler Angles  $\alpha$ ,  $\beta$  and  $\gamma$  and their positive counter clock-wise directions (right-hand convention) with respect to the Earth-fixed East-North-Up right-handed coordinate system (blue axes).

The  $\beta$  denotes the counter-clockwise angle between the vertical direction and the antenna plane normal vector (Z). The  $\beta$  ranges from 0° (Vertical and Z parallel) to 180° (Vertical and Z anti-parallel).

The  $\alpha$  denotes the counter-clockwise angle between East and Line of Nodes. The  $\alpha$  ranges from 0° (East and Line of Nodes parallel) to 359°.

The  $\gamma$  denotes the counter-clockwise angle between X and Line of Nodes. The  $\gamma$  ranges from 0° (X and Line of Nodes parallel) to 359°.

Line of Nodes is shown in Figure 16 as being the line of intersection for the horizontal and antenna planes. Line of Nodes is perpendicular to both Vertical and Z axes.

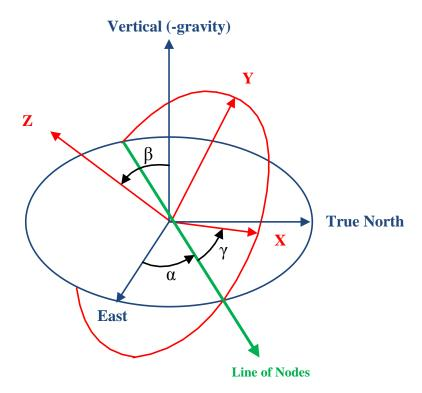


Figure 16: Euler Angles

Going from global coordinate system (East, True North, Vertical) to XYZ system in Figure 16 (extrinsic rotations):

- Rotate XYZ system about Vertical by  $\gamma$ . The X axis now makes angle  $\gamma$  with the East axis
- Rotate XYZ system about the East axis by  $\beta$ . The Z-axis now makes angle  $\beta$  with the Vertical
- Rotate XYZ system about the Vertical by  $\alpha$ .

Alternatively, going from global coordinate system (East, True North, Vertical) to XYZ system in Figure 16 (intrinsic rotations):

- Rotate XYZ system about the Z-axis b  $\alpha$ . The X-axis now lies on the Line of Nodes.
- Rotate XYZ system about the now-rotated X-axis b  $\beta$ . The Z-axis is now in its final direction. The X-axis is still on the Line of Node.
- Rotate the XYZ system about the new Z-axis by  $\gamma$ .

Note that in the gimbal lock situation (Z parallel or anti-parallel to  $\beta$ ) the values of  $\alpha$  and  $\gamma$  are not meaningful (non-unique) by themselves, but one considers the value of  $\alpha + \gamma$  (when Z parallel to  $\beta$ ) or  $\alpha - \gamma$  (when Z anti-parallel to  $\beta$ ), which are uniquely defined, respectively.

## Appendix D. Example flows (informative)

- D.1 Exemplary periodic data flows
- D.1.1 CCP Assistance Data Transfer procedure nominal case

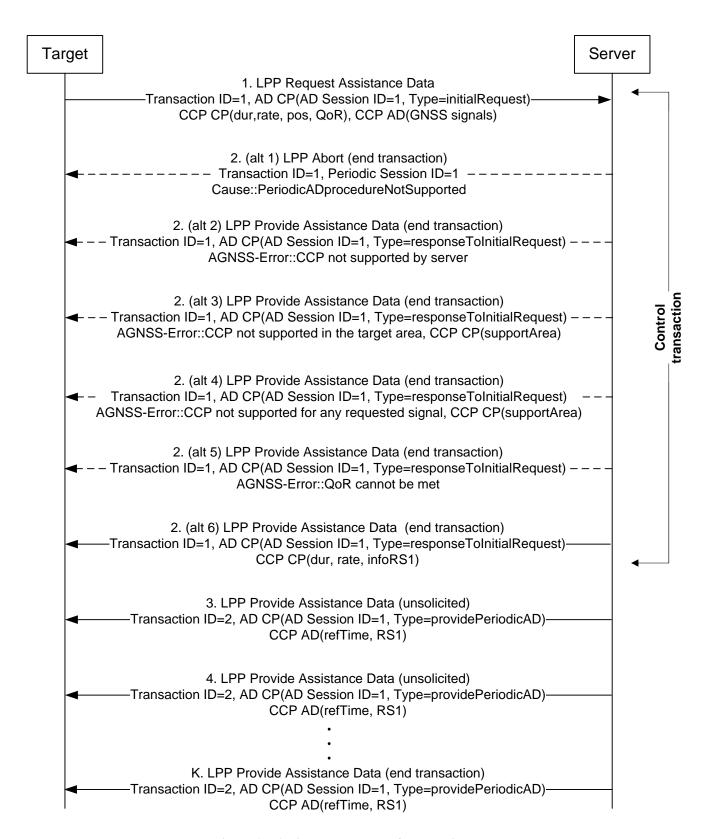


Figure 17: Assistance data transfer – nominal case

1. The target requests for the periodic AD and within that CCP assistance. The request contains the Periodic AD session ID in the AD control parameters (AD CP) and the requested duration, rate, QoR (quality-of-reference-

station) and the target position in the CCP-specific control parameters (CCP CP). Furthermore, the generic part of the AGNSS AD request carries the information for which GNSS signals the CCP AD is being requested.

The Periodic AD session ID (1 in this flow) in the AD CP allows for modifying the periodic AD session parameters (stopping, changing duration and rate of delivery) as well as changing reference stations within the CCP assistance session. The Periodic AD session ID binds the messaging associated with the single Periodic AD session together by making the Periodic AD session-related message exchange independent of the LPP transaction handling.

- 2. (alternative 1) In case the server does not support periodic AD, the server shall abort the ongoing procedure.
- 2. (alternative 2) In case the server does not support CCP assistance, the server shall send back LPP Provide Assistance Data with AGNSS error code "CCP not supported by server". The transaction gets terminated.
- 2. (alternative 3) In case the server does not support CCP assistance for the target area, the server shall send back LPP Provide Assistance Data with AGNSS error code "CCP not supported in the target area" as well as the CCP support area assistance. The transaction gets terminated.
- 2. (alternative 4) In case the server cannot provide the target with a CCP assistance for any requested GNSS signal, the server shall send back LPP Provide Assistance Data with AGNSS error code "CCP not supported for any requested signal". The transaction gets terminated.
- (alternative 5) In case the server cannot provide the target with a CCP assistance at the requested QoR, the server shall send back LPP Provide Assistance Data with AGNSS error code "QoR cannot be met". The transaction gets terminated.
- 2. (alternative 6) The server sends LPP Provide AD message with the AD CP as well as the CCP-specific control parameters (CCP CP) in the common part of the AGNSS AD. The AD CP carries the periodic AD session ID. In the CCP CP the server provides back at least the duration, rate and information on the reference station RS1 for which CCP AD will be provided. The duration and rate may or may not be the same as requested. In case multi-reference support is indicated (in the capabilities), the server may provide CCP AD also for multiple reference stations.
- 3. Server starts to provide periodic CCP AD to the target for RS1. The common CCP AD carries the reference time and the generic CCP AD the assistance for the GNSS signals and for the reference stations in use.
  - The actual CCP AD is provided to the target in a new transaction (ID=2). The AD session ID stays at ID=1.
- 4. The server continues to provide the target with periodic CCP AD.
- K. Periodic session terminates, when the duration of the session expires.

# D.1.2 CCP Assistance Data Transfer procedure – session abort by target/server

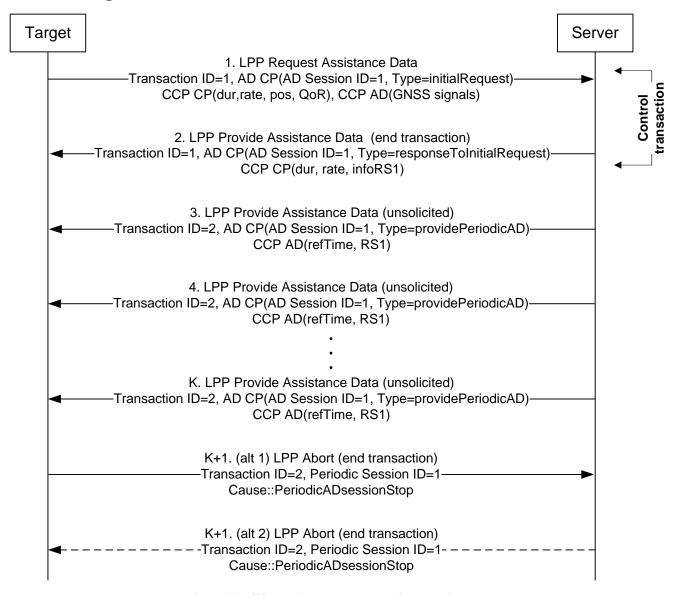


Figure 18: CCP assistance data transfer – session stop

- 1 4. As in the previous flow.
- K. The server continues to provide the target with periodic CCP AD.
- K+1. (alt 1) The target aborts the session prematurely.
- K+1. (alt 2) The server aborts the session prematurely.

# D.1.3 CCP Assistance Data Transfer procedure - session modification (target)

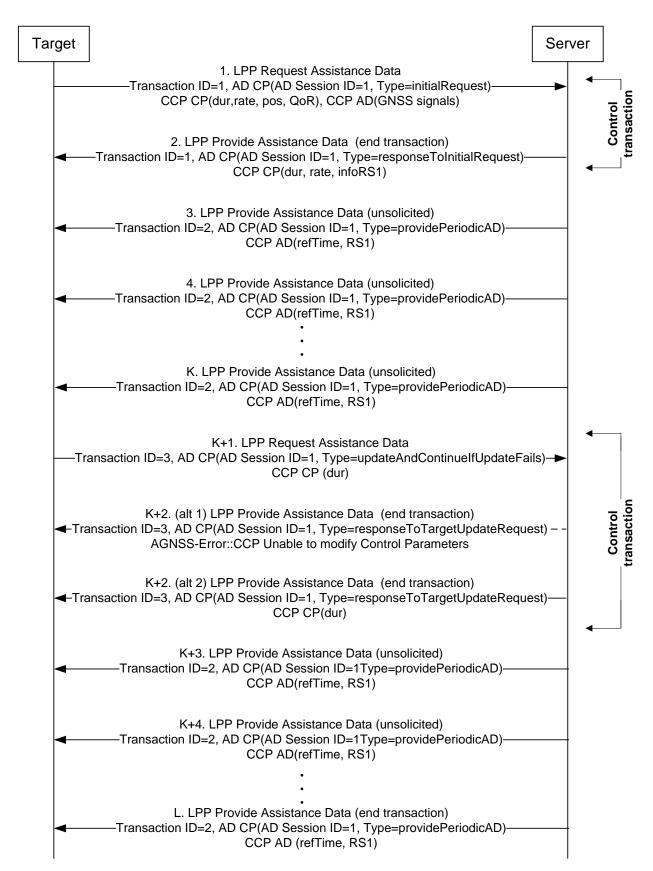


Figure 19: CCP assistance data transfer – session parameter modification (target)

- 1 K. As in the previous flow.
- K+1. The target requests the modification of the CCP CP (duration in this example). The request launches a new LPP transaction (ID=3), but the period AD session ID does not change (ID=1).
- K+2. (alt 1) In case the server is unable to modify the CCP CP, the server shall return the error code "Unable to modify control parameters".
  - Note that in case the target had indicated "updateAndAbortIfUpdateFails" the provision of AD would have been aborted by server without any further Provide AD (or Abort/Error) messages.
- K+2. (alt 2) The server sends LPP Provide AD message with the modified CCP Control Parameter (duration). The modified duration may or may not be the same as requested by the target.
- K+3. The server continues to provide the target with periodic CCP AD in the transaction with ID=2 and periodic session ID=1.
- K+4. The server continues to provide the target with periodic CCP AD in the transaction with ID=2 and periodic session ID=1.
- L. The session terminates, when the duration expires.

# D.1.4 CCP Assistance Data Transfer procedure - session modification (server)

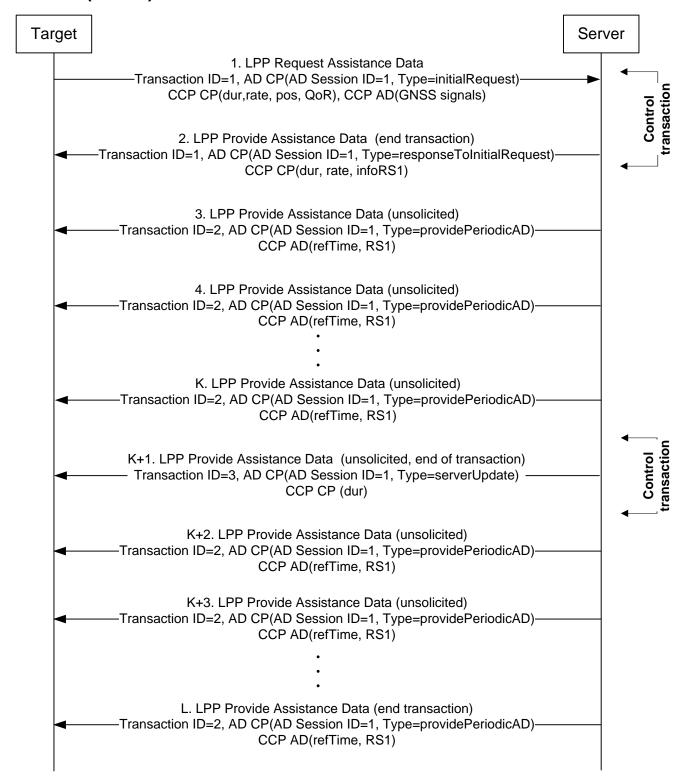



Figure 20: CCP assistance data transfer – session parameter modification (server)

1 - K. As in the previous flow.

- K+1. The server sends LPP Provide AD message with the new CCP Control Parameters (duration in this example). The new duration overrides the previous duration.
  - The new duration is provided in a new LPP transaction (ID=3), but the periodic AD session ID does not change (ID=1).
- K+2. The server continues to provide the target with periodic CCP AD in the transaction with ID=2 and periodic AD session ID=1.
- K+3. The server continues to provide the target with periodic CCP AD in the transaction with ID=2 and periodic AD session ID=1.
- L. The session terminates, when the duration expires.

## D.1.5 CCP Assistance Data Transfer procedure - change of reference station



#### Figure 21: CCP assistance data transfer - change of reference station

- 1 K. As in the previous flow
- K+1. The target provides its current location to the server in the new transaction with ID=3
- K+2. The target request for the neighbor list in the new transaction with ID=4
- K+3. (alternative 1) The server indicates that the neighbor list is not supported. The session continues, but the target does not obtain the neighbor list. Note that in the further steps shown it is assumed that the target did receive the neighbor list, i.e. the rest of the call flow assumes alternative 2 in the step K+3.

Note that in case the target had indicated "updateAndAbortIfUpdateFails" the provision of AD would have been aborted by server without any further Provide AD (or Abort/Error) messages.

- K+3. (alternative 2) The server provides the neighbor list
- K+4. The target request for CCP AD for the RS2 in the new transaction with ID=5
- K+5. The server provides the reference station information for the RS1 and RS2. This indicates that the server starts provide AD for the both reference stations.

Note that the call flow assumes that the AD update request is a successful one. See D.1.6 for a failure case.

K+6. The server provides CCP AD for RS1 and RS2

(target performs operations required to change the reference station)

- L. The server provides CCP AD for RS1 and RS2
- L+1. The target request for killing the CCP AD delivery for the RS1 in the new transaction with ID=6
- L+2. The server confirms the change by providing the RS information only for the RS2 in the CCP CP
- L+3. The server provides CCP AD for RS2 in the transaction with ID=2. The periodic AD session ID has stayed the same throughout the session.
- M. The periodic AD assistance session terminates, when the duration expires.

# D.1.6 CCP Assistance Data Transfer procedure - change of reference station (fail)

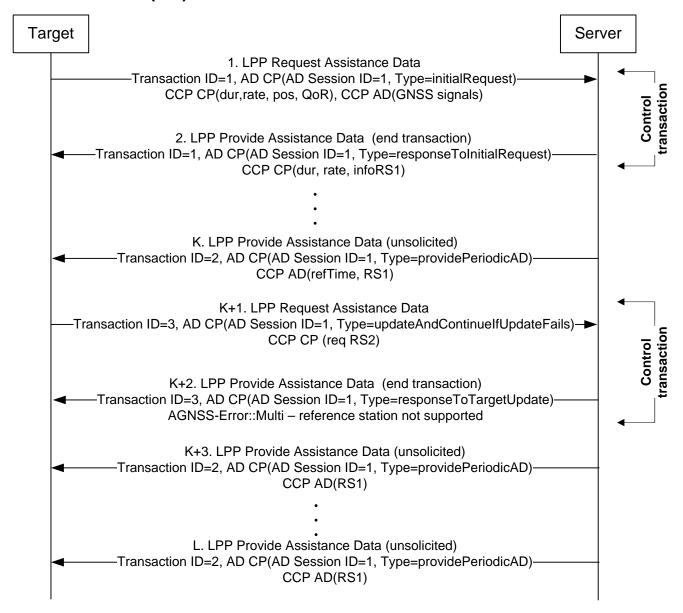


Figure 22: CCP assistance data transfer – failure in the change of reference station

- 1 K. As in the previous flow
- K+1. The target request for CCP AD for RS2 in the new transaction with ID=3

Note that the target might have requested for the neighbor list as in the previous case prior to this step.

In case the neighbor list is empty, the target may still request for another reference station based on position, i.e. the empty neighbor list does not indicate that the server is not capable of providing CPP AD for multiple reference stations.

K+2. The server responds with the AGNSS-Error "multi-reference station not supported" in LPP Provide AD indicating that the server cannot provide CCP AD for multiple reference stations at the same time.

Note that in case the target requested for the neighbor list and it was returned non-empty, the server may still be unable to provide CPP AD for multiple reference stations (see next step). In this case the target might decide to continue with the current reference station. Alternatively the target may abort the current session and start another CCP AD session based on the knowledge (from the neighbor list) that there are potential reference stations nearby.

Note that in case the target had indicated "updateAndAbortIfUpdateFails" the provision of AD would have been aborted by server without any further Provide AD (or Abort/Error) messages.

- K+3. The server continues to provide CCP AD for RS1 in the transaction with ID=1 and periodic AD session ID=1
- L. The periodic AD assistance session terminates, when the duration expires.

#### D.1.7 CCP Assistance Data Transfer procedure – unsolicited

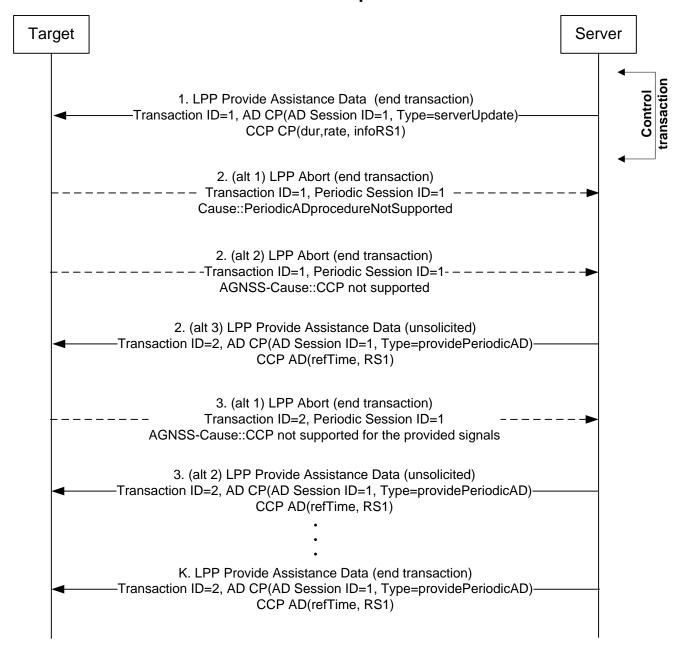


Figure 23: CCP assistance data transfer – unsolicited

- 1. The server sends LPP Provide AD message with the Periodic AD control parameters (AD CP) as well as the CCP-specific control parameters (CCP CP).
- 2. (alternative 1) The target aborts the session, because the target does not support periodic AD procedure.
- 2. (alternative 2) The target aborts the session, because the target does not support CCP AD.
- 2. (alternative 3) Server starts to provide periodic CCP AD to the target for RS1.
- 3. (alternative 1) The target aborts the session, because the target does not support CCP AD for the provided GNSSs/signals

- 3. (alternative 2) Server provides periodic CCP AD to the target for RS1
- K. Periodic session terminates, when the duration of the session expires.

### D.2 Periodic High Accuracy GNSS examples

#### D.2.1 Nominal case

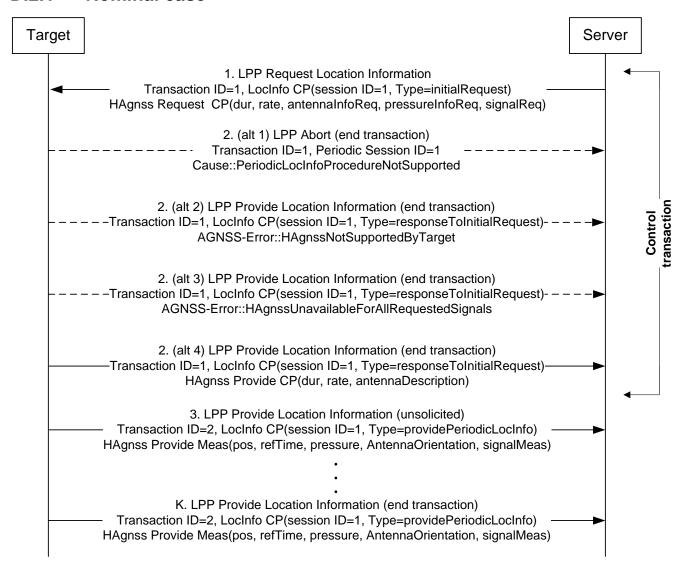


Figure 24: Periodic HA GNSS – nominal case

- 1. The server requests the periodic HA GNSS measurements from the target. The common part of the Location Information request carries the periodic session ID, which stays the same throughout the HA GNSS session.
  - The HA GNSS CP (Control Parameter) request carries the requested duration of the session, rate of the measurement deliveries, information if pressure information is to be provided and GNSS signals requested. Moreover, the request also defines if the antenna information is to be provided.
- 2. (alternative 1) In case the target does not support periodic Location Information delivery, the target shall abort the session by the cause "Periodic Location Information Procedure Not Supported".
- 2. (alternative 2) In case the target does not support HA GNSS, the target shall reply with the AGNSS Error "HA

- GNSS Not Supported By Target". The session gets terminated without further message exchange.
- 2. (alternative 3) In case the target does not support HA GNSS for any requested GNSS signal, the target shall reply with AGNSS Error "HA GNSS not unavailable for all requested signals". The session gets terminated without further message exchange.
- 2. (alternative 4) In case the target can support the request the HA GNSS CP provide IE carries the confirmation for the duration of the session and the rate of the message deliveries. The duration and rate may or may not be the same as requested. In case antenna description was requested and supported, it shall be provided in the provide CP.
- 3. The target starts to provide Periodic Location Information messages from the server to the target in a new (unsolicited) transaction with ID=2. The provide message carry at least the signal measurements. The pressure information is carried, if requested and supported. The position and reference time information is carried unless forbidden by the LPP proper AGNSS measurement control. The antenna orientation information is provided, if requested and supported.
- K. The session terminates, when the duration expires.

#### D.2.2 Server-side session modification

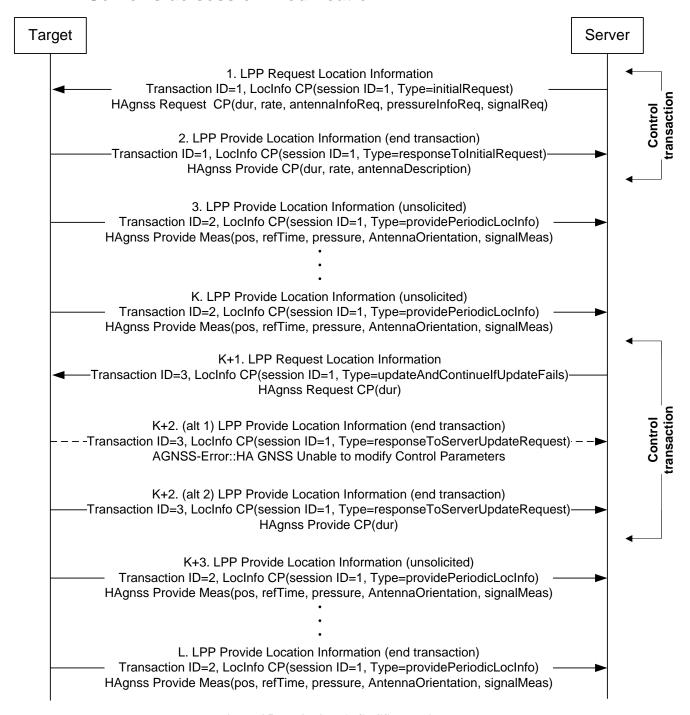


Figure 25: Periodic HA GNSS – nominal case

- 1 3. As in the previous flow.
- K. The target continues to provide periodic HA GNSS measurements to the server according to the control parameters.
- K+1. The server requests for a new duration for the periodic HA GNSS in HA GNSS CP Request. The request launches a new transaction with ID=3.
- K+2. (alternative 1) In case the target cannot update the HA GNSS CP, the target shall reply with the error code

- "Unable to Modify Control Parameters". The session continues without abruption, because the server indicated in the request "Continue If Update Fails". In case, however, the server indicated "Abort If Update Fails" then the target would have aborted the session without further messages to the server.
- K+2. (alternative 2) The target confirms the new duration in the HA GNSS CP Provide. The duration may or may not be the same as requested by the server.
- K+3. The target continues to provide HA GNSS measurements to the server in the transaction with ID=2 according to the updated control parameters.
- L. The session terminates, when the duration expires.

### D.2.3 Target/server-side abort

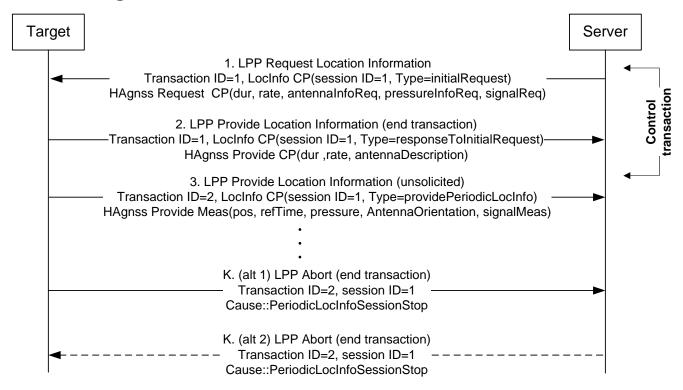


Figure 26: Periodic HA GNSS - abort

- 1 3. As in the previous flow.
- K. (alternative 1) The target aborts the session with the cause Periodic Location Information Session Stop
- K. (alternative 2) The server aborts the session with the cause Periodic Location Information Session Stop

### D.3 Periodic wide area ionosphere corrections procedure

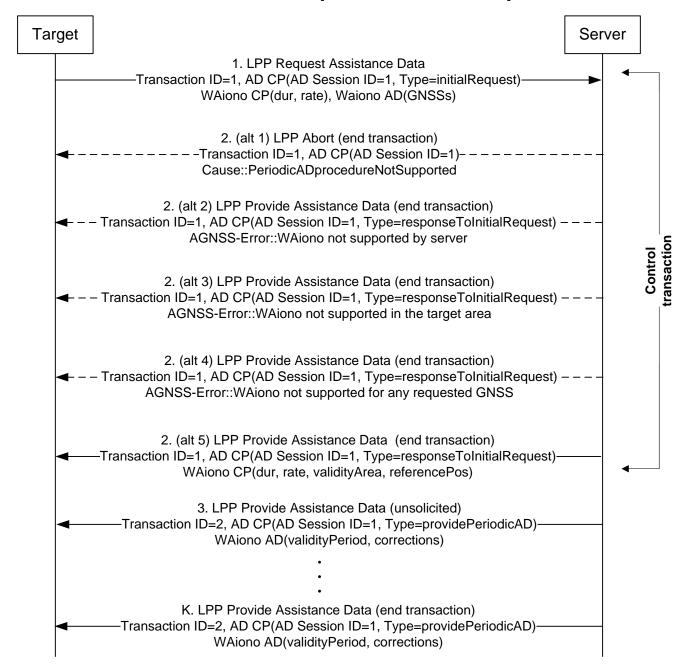


Figure 27: Periodic procedure in the context of wide area ionosphere surface corrections

- 1. The target requests for the periodic AD for WA Ionosphere Surface AD. The request contains the requested WA Iono Control Parameters (duration, rate) and the list of GNSSs for which the corrections are being requested for.
- 2. (alternative 1) In case the server does not support periodic AD, the server shall abort the ongoing procedure.
- 2. (alternative 2) In case the server does not support WA Ionosphere Surface assistance, the server shall send back LPPe Provide Assistance Data with AGNSS error code "WA iono not supported by server". The transaction gets terminated.
- 2. (alternative 3) In case the server does not support WA Ionosphere Surface assistance for the target area, the server

- shall send back LPPe Provide Assistance Data with AGNSS error code "WA iono not supported in the target area". The transaction gets terminated.
- 2. (alternative 4) In case the server cannot provide the target with WA Ionosphere Surface assistance for any requested GNSS, the server shall send back LPP Provide Assistance Data with AGNSS error code "WA iono not supported for any requested GNSS". The transaction gets terminated.
- 2. (alternative 5) The server sends LPP Provide AD message with the WA Iono Control. The first message carries the duration, rate, validity area and the model reference position. Note that the duration and/or rate may or may not be the same as requested by the target.
  - All the control parameters may be updated in a later phase either unsolicited by server or based on the target request using the periodic AD update procedure.
- 3. Server starts to provide periodic WA Ionosphere Surface AD to the target. The actual WA Ionosphere Surface AD is provided to the target in a new transaction (ID=2). The AD session ID stays at ID=1.
- K. Periodic session terminates, when the duration of the session expires.